Jeffery C. Allen Chair Idaho

Ed Schriever Idaho

Doug Grob Montana

Mike Milburn Montana



KC Golden Vice Chair Washington

Thomas L (Les) Purce Washington

> Ginny Burdick Oregon

Louie Pitt, Jr. Oregon

January 30, 2024

#### **MEMORANDUM**

TO: Fish and Wildlife Committee Members

FROM: Stacy Horton, Washington Policy Analyst/Biologist

**SUBJECT: Update on Northern Pike Predator Control Efforts** 

#### **BACKGROUND:**

Presenters: Chris Donley, Region 1 Fish Program Manager, Washington Department

of Fish and Wildlife, Marc Terrazas, Fisheries Biologist Spokane Tribe of Indians, Holly McLellan, Aquatic Invasive Species Manager, Confederated Tribes of the Colville Reservation, Joe Maroney, Director of Fishery and

Water Resources, Kalispel Tribe, Angelo Vitale, Fisheries Program Manager, Coeur d' Alene Tribe and Jon Firehammer, Research Monitoring

and Evaluation Specialist, Coeur d' Alene Tribe.

Summary: Fish and Wildlife managers from the Upper Columbia will provide the

Council with an update on efforts to control the non-native invasive

northern pike. Presenters will discuss the expansion of northern pike in the Basin, trend information on northern pike population numbers, a brief update on Rapid Response planning, efforts to prevent dispersal, and will

report on research data compiled by the Coeur d' Alene Tribe.

Relevance: Northern pike are known to be a voracious predator of salmonids, with

potential devastating impacts to ESA-listed salmon and steelhead if dispersal below Chief Joseph Dam occurs. Efforts to keep the northern pike confined above Grand Coulee Dam have been underway since they first took hold in Lake Roosevelt in 2011. Additional concerns exist about predation by northern pike on native fish like cutthroat trout, redband trout

and bull trout in Lake Roosevelt and Lake Coeur d'Alene.

Background: The 2014 Columbia River Basin Fish and Wildlife Program has a strategy for 'Non-native and Invasive Species' designed to evaluate potential adverse impacts from invasives, prevent their establishment and dispersal, supports their removal and eradication and finally calls for coordination with the region on efforts to track and monitor data on species distribution and movement. Education and outreach are an essential part of any successful suppression effort.

The <u>2020 Addendum</u> to the 2014 Columbia River Basin Fish and Wildlife Program calls on Bonneville, Corps of Engineers, Bureau of Reclamation, NOAA, state fish and wildlife agencies and Columbia Basin tribes to adequately sustain and support efforts to reduce, increase and revise predation efforts as necessary.

#### More Info:

Colville Tribes Northern Pike Reward Program Information Site https://www.cct-fnw.com/northern-pike

Northwest Power and Conservation Council Invasive Northern Pike webtool

This webtool displays information on the northern pike problem, management stories, provides monitoring data, and lets others know how to get involved.

https://pike.nwcouncil.org/

A Review of Predation Impacts and Management Effectiveness for the Columbia River Basin

COUNCIL DOCUMENT NUMBER: ISAB 2019-1

PUBLISHED DATE: MAY 3, 2019 https://www.nwcouncil.org/isab2019-1

# Upper Columbia River Basin Northern Pike Monitoring and Suppression Update









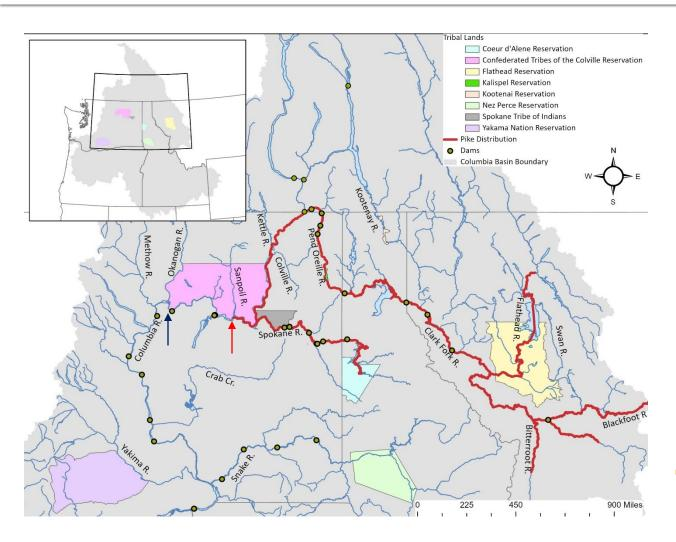


#### Presented by:

Holly McLellan and Shay Jasper (Confederated Tribes of the Colville Reservation)
Marc Terrazas and D.J. Sebastian (Spokane Tribe of Indians)
Joe Maroney and Nick Bean (Kalispel Tribe of Indians)
Chuck Lee and Tyler Parsons (Washington Department of Fish and Wildlife)

Presented to the Northwest Power and Conservation Council - February 6th, 2024

# Upper Columbia River Basin Northern Pike Distribution

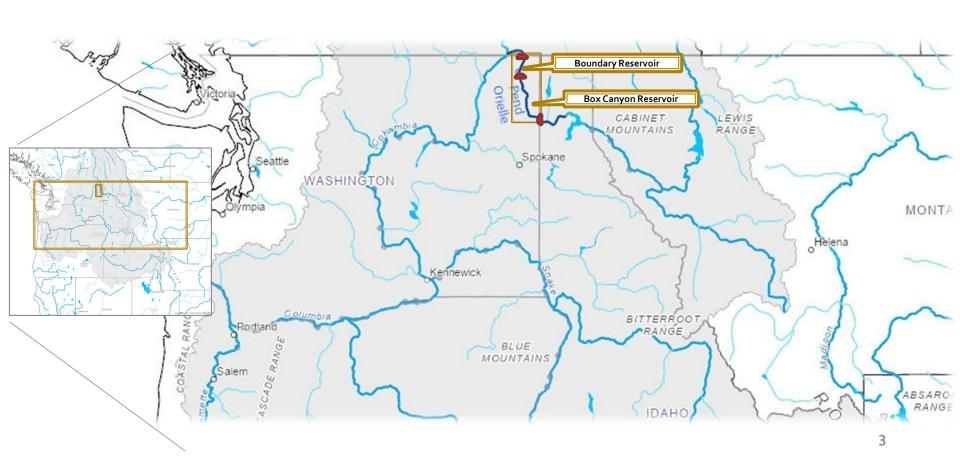


- Introductions in Montana in mid 1950's
- Establishment in Clark Fork and CDA systems in 1970's
- Established in Spokane River by 1979
- First observations in Pend Oreille River (WA) in 2004
- Established in mainstem upper Columbia River by 2010
- As of 2019, captured 10 km upstream of Grand Coulee Dam (70 km from Chief Joseph Dam)
- No further downstream detections yet



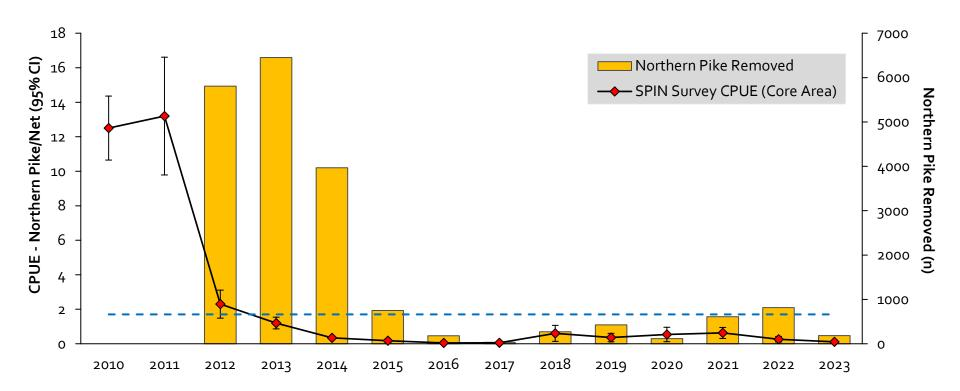
# **Northern Pike Suppression** Pend Oreille River, Washington Kalis





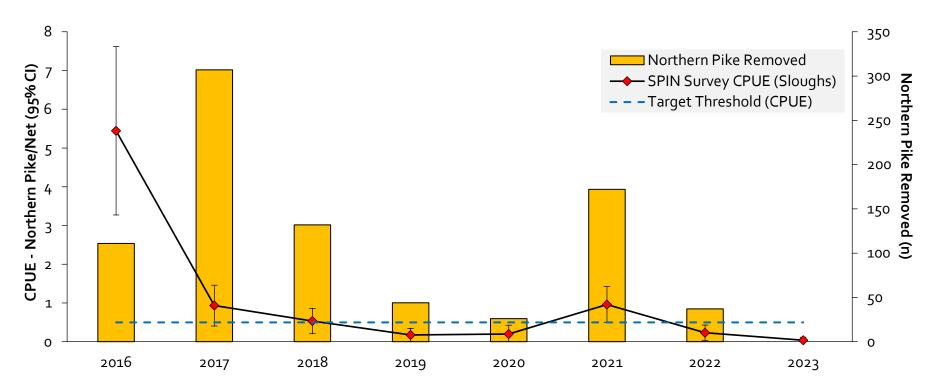
### **Box Canyon Reservoir**

- Since 2012, a total of 19,614 pike removed (6,915 nets)
- Majority removed in first 3 years (2012-14)
- Pre-Suppression (2010-11) SPIN CPUE very high
- Maintained low abundance with reduced effort (2016-on)
- >99% reduction in CPUE from 2011 to 2023 (core area)



## **Boundary Reservoir**

- Since 2016, a total of 829 pike removed (676 nets)
- 2017 1<sup>st</sup> year significant effort applied (2016 pilot)
- Reduced effort now required to maintain population
- >95% reduction in CPUE from 2016 to 2023



# Washington Department of Fish and Wildlife Northern Pike Suppression



### 2023 FDR Suppression

Effort: 614 Nets

Total NP: 171

CPUE: 0.28 NP/Net

Proportion Positive Catch:0.20

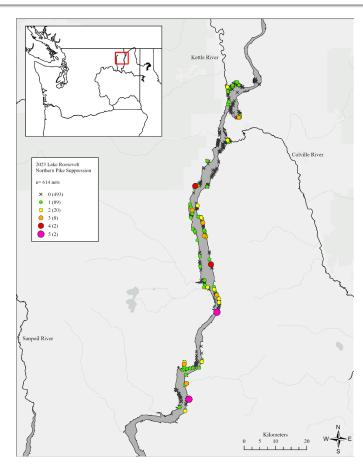
Mean TL: 485 mm; (19.1 in)

TL Range: 320-745 mm;
 (12.6–29.3 in)

Mean WT: 927 g (2.0 lbs)

WT: 150-3,100 g (0.3-6.8 lbs)

Sex Ratio: 1.1:1 (M:F)



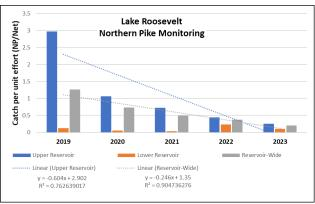
Year	Nets	NP	
2019	30	34	
2020	90	200	
2021	1,203	608	
	Seine	209	
2022	1,055 463		
2023	614	171	
Total	2,378	1,514	

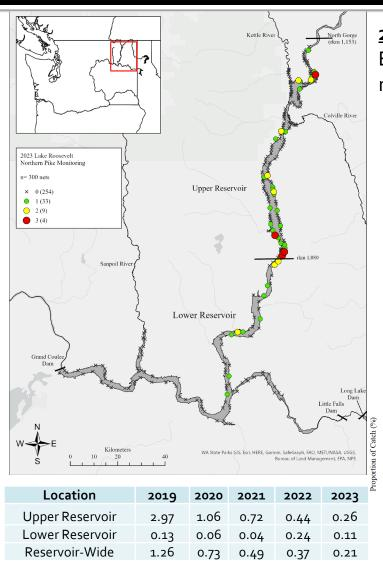


## Lake Roosevelt Northern Pike Monitoring

### **Monitoring Survey Design**

- Fall Season (first week of November)
- Geospatial Random-Tessellation Stratified (GRTS)
- Stratified
  - Upper Reservoir (200 nets)
  - Lower Reservoir (100 nets)
- Spatially Balanced
- Equal Probability
- Northern Pike Habitat
  - Slope 25%
  - Depth <50 ft</li>

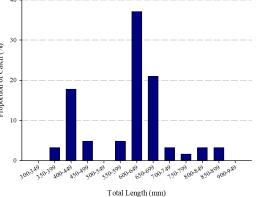




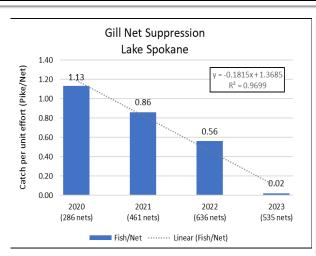
#### 2023

Effort = 300 Nets n = 63 Total Northern Pike

- 52 Upper Reservoir
- 11 Lower Reservoir
- Mean TL: 600 mm (23.6 in)
- TL Range 355-880 mm (14.0-34.6 in)
- Mean WT: 1,769 g (3.9 lbs)
- •WT: 330 6,220 g (0.7 13.7 lbs)
- Sex Ratio: 0.9:1.0 (M:F)



# Northern Pike Suppression at Lake Spokane



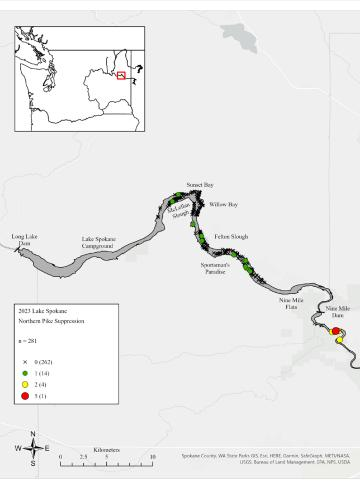
#### 2023 Lake Spokane

Efforts = 535 Nets N = 11 Northern Pike CPUE = 0.02 NP/Net

- Mean TL: 624 mm (24.6 in)
- TL Range: 472-754 mm (18.6-29.7 in)
- Mean WT: 1,964 g (4.3 lbs)
- WT Range 1,964 g (1.4-7.8 lbs)

#### 2020-2023

1,918 Nets Set 1,087 Northern Pike Removed





2023 Nine Mile Reservoir Effort = 12 Nets N = 16 Northern Pike CPUE = 1.33 NP/Net

- Mean TL: 784 mm (30.9 in)
- TL Range: 666-1,080 mm ( 26.2-42.5 in)
- Mean WT: 4,383 g (9.7 lbs)
- WT Range 2,190 10,580 g (4.8-23.3 lbs)

# WDFW 2024 Plans


- Spring Suppression at Lake Roosevelt (April-June)
- All Hands Suppression (May)
- Spring Suppression at Lake Spokane (March-June)
- Fall Monitoring at Lake Roosevelt (November)
- Develop GRTS monitoring survey at Lake Spokane
  - Implement Spring and Fall pilot to evaluate best season for monitoring






## Northern Pike Rapid Response

- Two Northern Pike Rapid Response plans have been developed
- Washington State Plan (finalized June 2023)
  - Over-arching state plan with specifics on ICS Command and Multi-agency Coordination
- Mid-Columbia reservoirs plan (finalized October 2022)
  - Designed to complement the State plan with specific details for the region
    - Example: specifically who will be called and who has funding and equipment to rapidly respond





# Spokane Tribe – Suppression



### **2023 FDR Suppression**

Effort: 898 Nets

Total NP: 234

CPUE: 0.26 NP/Net

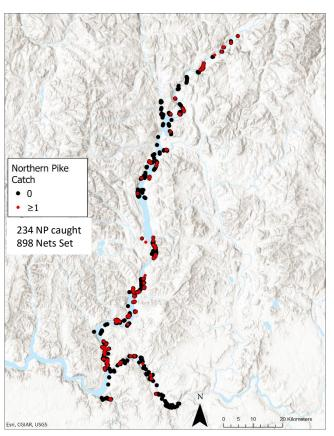
Proportion Positive

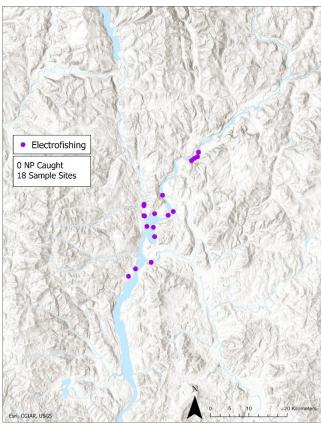
Catch: 0.197

TL: 289 - 834 mm (mean

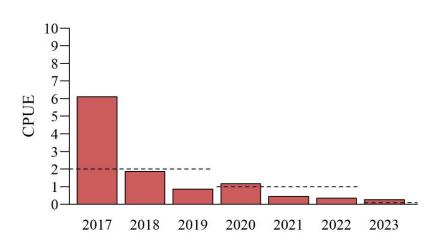
= 473 mm)

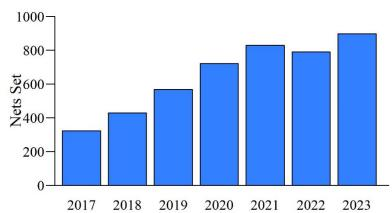
Sex Ratio: 1.3 : 1 (M:F)





# Spokane Tribe – Suppression





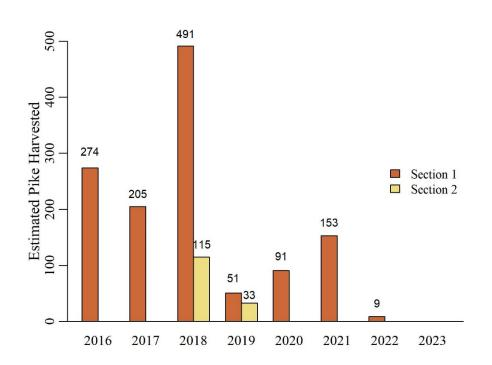






# **Angler Creel Survey**

- Consistent methodology since 2016
  - Access site and bus route surveys
  - Most pike in upper reservoir





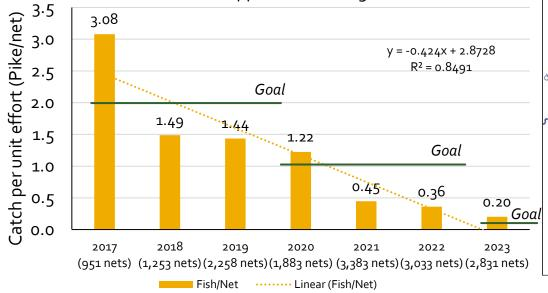
## **Promising News?**

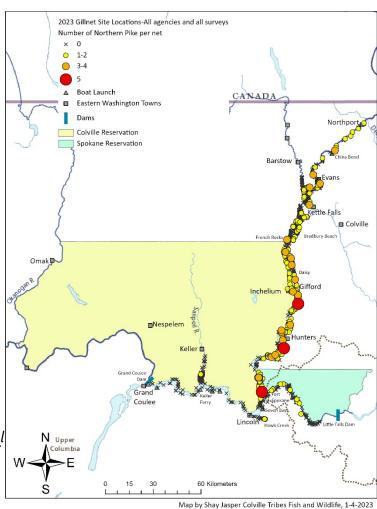
Since 2015, co-managers have removed 19,892 Northern Pike (Approx. 3,000 nets/yr by all agencies)

#### Suppression Goals 2017-2019 < 2 NP/Net ✓

2020-2022 < 1 NP/Net ✓ 2023-2025 0.0 NP/Net (< 4 pike/100 nets)

Gillnet Suppression\_All Agencies





This map includes 542 Pike captured in 2,572 nets

### Lake Roosevelt Suppression

All Hands on Deck Survey

### **Multiagency Effort**

Extra effort during pre-spawn period to remove fish before they spawn

Colville Tribes, Spokane Tribe, Kalispel Tribe, WDFW, Chelan PUD, Grant PUD, Bureau of Indian Affairs, National Park Service, Bureau of Reclamation

Dates	# Nets	# Pike	Pike/Net
May 6-9, 2019	475	448	0.94
COVID-2020			
April 25-May 6, 2021	642	207	0.32
April 25-May 7, 2022	671	272	0.40
April 24-May 5, 2023	595	169	0.28



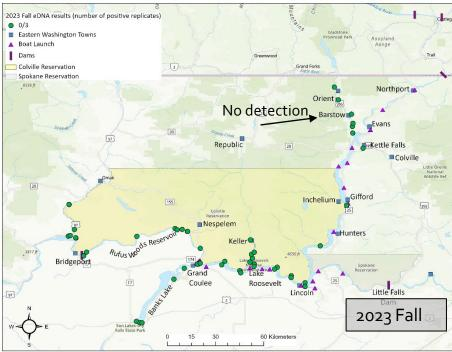
47 in and 27.78 lbs = 140,620 eggs



# **eDNA 2023**

- Monitor 50 sites in the upper Columbia for Pike eDNA
  - Area of cost savings also monitor 10 sites for invasive mussels
- Monitor Pike twice a year (June/September)
- WDFW AIS Team also monitor some of these sites
- Monitor for mussels monthly (June-Oct)





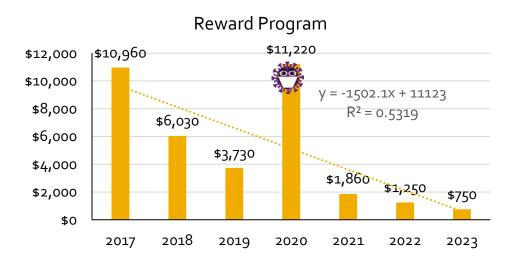
# Reward Program/Public Outreach

### Reward Program

- Program started in May 2017
- \$10/ Pike head (VISA cards)
  - Allowed 59 fish per angler per year
- Total payout to date \$35,800

### Public Outreach

- Similar signs posted at all boat launches in Roosevelt and Rufus Woods
- Participated in public outreach events
  - Water Festival Kettle Falls
  - Fishfest Spring Canyon



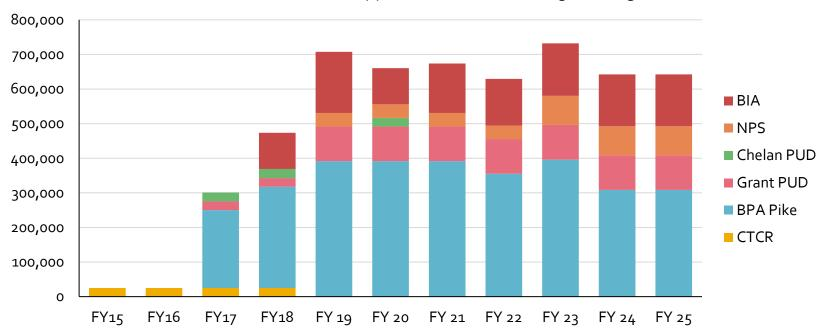




# Funding a program

- 2015-16: Took time to establish program and secure funding
  - Pike spread quickly during this period
- Thankful to numerous agencies that understood the dangers and supported us
- Since 2015: CTCR spent \$5.5 M combating the spread of N. Pike
- Mean annual CTCR program is \$600,000 to operate
- CTCR funding secured through 2025; beyond is unknown; need continued regional support

Colville Tribes Pike Suppression and Monitoring Funding



### **Lessons Learned**

- Coordination Teams
  - Northwest Regional Northern Pike Coordination Forum
  - Lake Roosevelt Technical Team
- Public Outreach very important
  - Reward Program (local communities are involved)
  - Youth activities (inform the younger generation)
  - Standard messaging (signs at boat launches, handouts)
  - Radio, newspaper and social media posts
- Collaborative research important to answer questions
  - Identified spawning locations
  - Removed 9,946 females, up to 442 million eggs
  - Developed a eDNA monitoring program with partners
  - Developed a DNA database with partners
  - Two Rapid Response Plans (mid-Columbia and Washington State)
  - 2024: adding acoustic tracking study and diet analysis
- We have been successful at protecting the Lake Roosevelt fishery and downstream fisheries
- We are prepared for new invasions if they occur in the future





## **Questions?**

### Many thanks to our many partners



































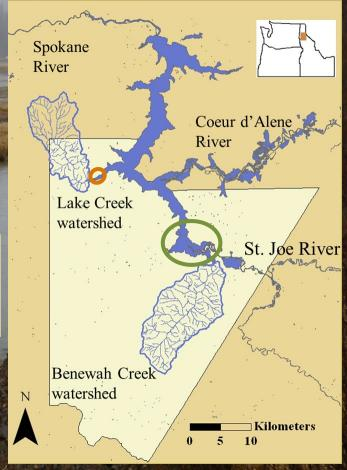




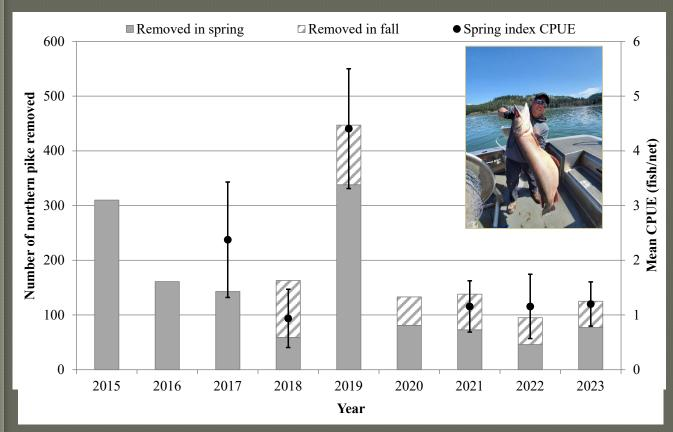
# Localized Northern Pike Suppression Efforts in the Coeur d'Alene Basin to Benefit Native Populations of Adfluvial Trout

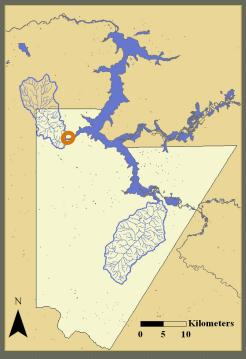
Coeur d'Alene Tribe Fish and Wildlife Program





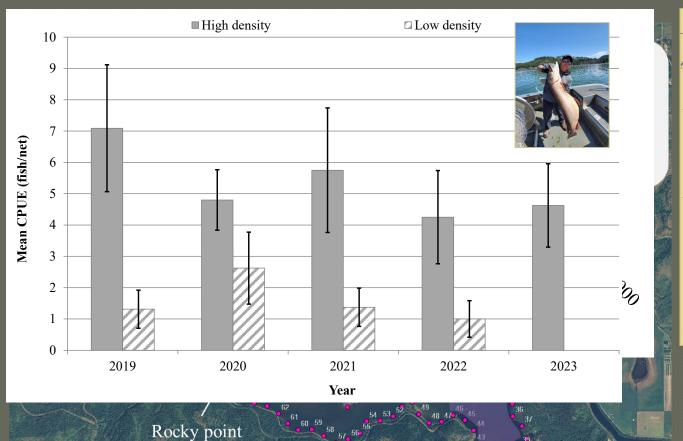
### Windy Bay suppression





- 1730 NP removed from 2015 to 2023
  - Spring index netting instituted in 2017
  - Fall suppression instituted in 2018

### Southern end suppression

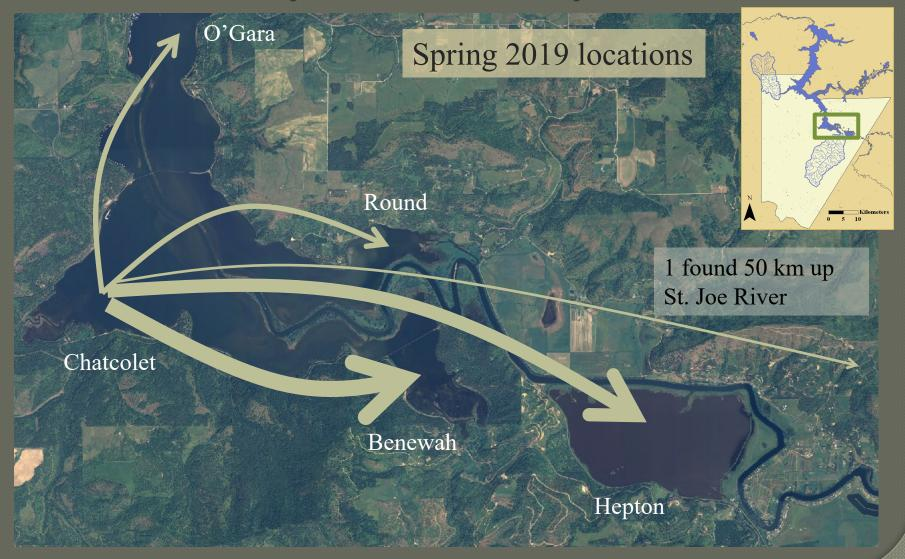




- 5528 NP removed from 2019 to 2023
  - Index netting conducted in fall

### St. Joe River suppression

- Informed by radio-telemetry



### St. Joe River suppression

