Appendix L



Yakima Subbasin Plan Inventory of Existing Activities

(http://clientzone.golder.com/YSBI)

The Inventory element in the Yakima Subbasin plan is intended to summarize fish and wildlife protection, restoration, and artificial production activities and programs within the subbasin that have occurred over the last five years or are about to be implemented.

The intent behind collecting this information is to capture programs/projects underway that relate to watershed planning, restoration, and protection of fish and wildlife habitats and species recovery. It will help in understanding what the objectives and strategies have been to date. The information will not only illustrate the past and current strategies within the subbasin but also the utility and success of those activities.

Below is a preview of the web-based form/survey. There are many questions and some might seem peripheral, but be assured that the data will be utilized. For example, we request budget information per year. This is done in order to use dollars as a proxy for effort expended in a specific geographic area. Please fill in as much of the survey as possible.

The preview of the web-based form is provided below so that you may collect the information you will need to complete the form before registering onto the website. Once you have the information you will need to complete the survey, please register and note your user name and password in a secure location. The address to the web-based survey is http://clientzone.golder.com/YSBI/Site/Login.asp

As you are filling out the web-based survey, please do not switch to any other page, as this will log you out of your session. Once you are done filling out your survey, make sure you are satisfied with your entries and then follow the directions on the screen. This will automatically send your information to the database. If you need to make any changes, please contact Julie Morgan.

Filling out the survey form is part 1. The second part deals with gathering geographic information of the project. Please see the instructions in the survey form below.

The Inventory will be updated as the Yakima Subbasin Plan gets updated. This iterative process will allow us to improve the form for future use. Please send comments about the form to julie.morgan@co.yakima.wa.us. Please also feel free to contact Julie Morgan at (509) 574-2390 if you need assistance in filling out the form.

Your cooperation is much appreciated.

DEADLINE: Monday, February 23, 2004

GENERAL (Basic Project Information

GENERAL (Basic Project Information)	
Project Identification:	(If BPA Project, enter assigned #, e.g. XXXXX.)
Project Name:	
General Description:	Please describe the project in a few words. A more complete project abstract will be entered below.
Primary Project Sponsor:	
Target Species or Habitat:	

CONTACTS

Project Manager:	Program Lead		Data Entry Person			
Name:	Name:	Name:		Name (if same fill in name only):		
Address:	Address:	Address:		Address:		
City:	City:	City:		City:		
State: ZIP:	State:	ZIP:	State:	ZIP:		
Phone:	Phone:		Phone:			
E-mail:	E-mail:		E-mail:			

FUNDING

FUNDING						
		Amount of Funding By Year				
	Name of Organization	1999	2000	2001	2002	2003
Primary Funder:		\$	\$	\$	\$	\$
Secondary Funder:		\$	\$	\$	\$	\$
Other Funder:		\$	\$	\$	\$	\$
Landowner Contribution in Kind:		\$	\$	\$	\$	\$

LOCATION

LOCATION

Exact location will be captured in a one on one session with the Yakima County GIS Department. Project managers may set up an appointment to capture this information by contacting **Cindy Kozma**, GIS Analyst for the County: via **e-mail** or at (509) 574-2994. She will be happy to meet you at your office or at the Yakima County Courthouse.

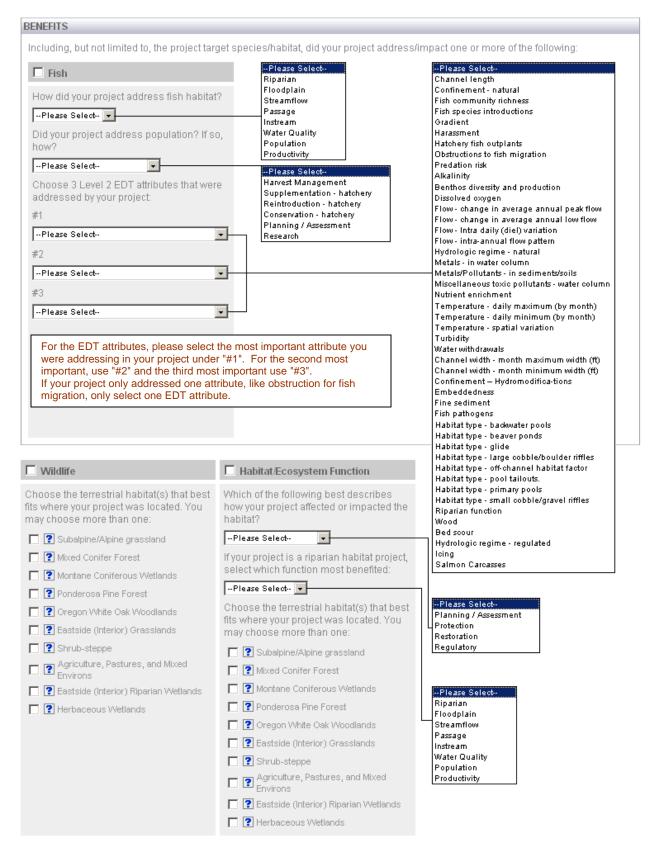
OR.

What will be most expedient is to email Cindy Kozma the GIS coverage for the project if one already exists. For each GIS coverage file you send to her, please put the project identification in the subject line, such as "02-1656" and a short title such as "Dry/Cabin Creek Fish Passage and Screening". We are looking for a general polygon shapefile that portrays the project boundaries.

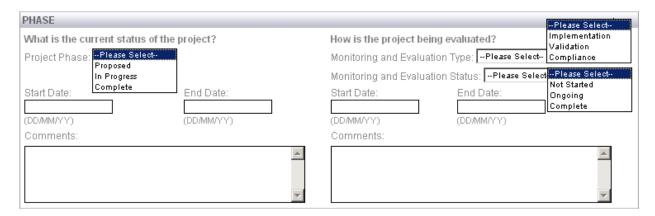
For those of you with multiple projects, some of your projects might have GIS layers that will work while other projects might not. Cindy will be happy to work with you to digitize location information for your specific projects without existing GIS layers. For analysis purposes, the location information needs to be captured in a GIS.

Please call Cindy Kozma (509) 574-2994 or Julie Morgan (509) 574-2390 with questions.

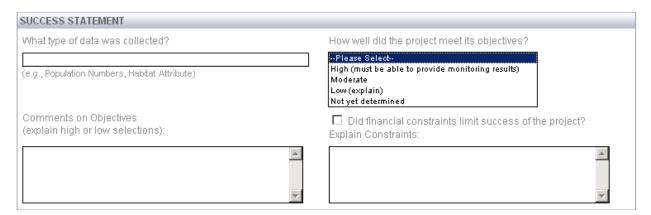
BENEFITS



PHASE



SUCCESS STATEMENT



OTHER

