UCUT Wildlife Monitoring and Evaluation Project (UWMEP): a Regional Approach for Assessing Ecological Restoration

James G. Hallett Eastern Washington University









The UWMEP objective

To implement a wildlife- and habitat-monitoring program to assess restoration activities across five tribal ownerships in northeastern Washington and northern Idaho.

The UWMEP will provide M&E for 4 BPA mitigation projects

Tribe	Project
Kalispel	Albeni Falls
Kootenai	Albeni Falls
Coeur d'Alene	Albeni Falls including Lake Creek Acquisition Hangman restoration
Spokane Tribe	STOI Wildlife Mitigation
Colville Confederated	CCT Wildlife Mitigation

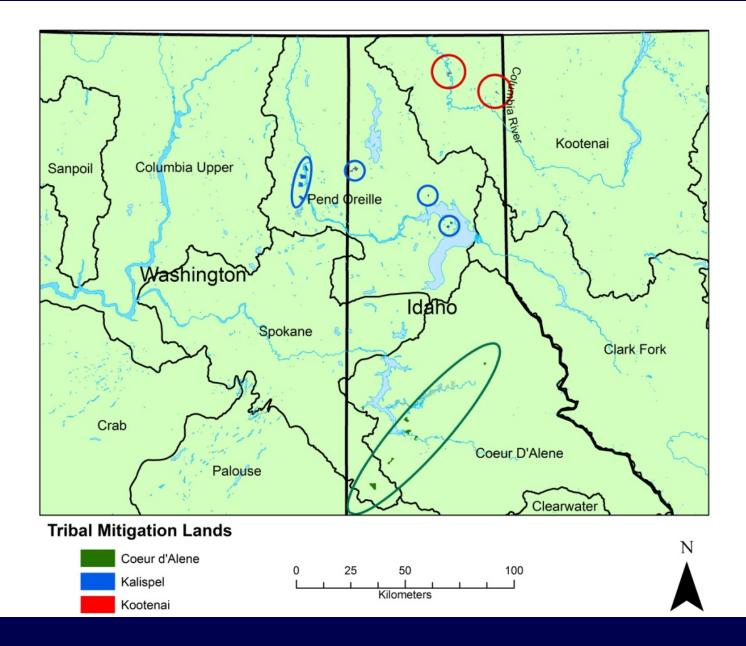
The UWMEP rationale

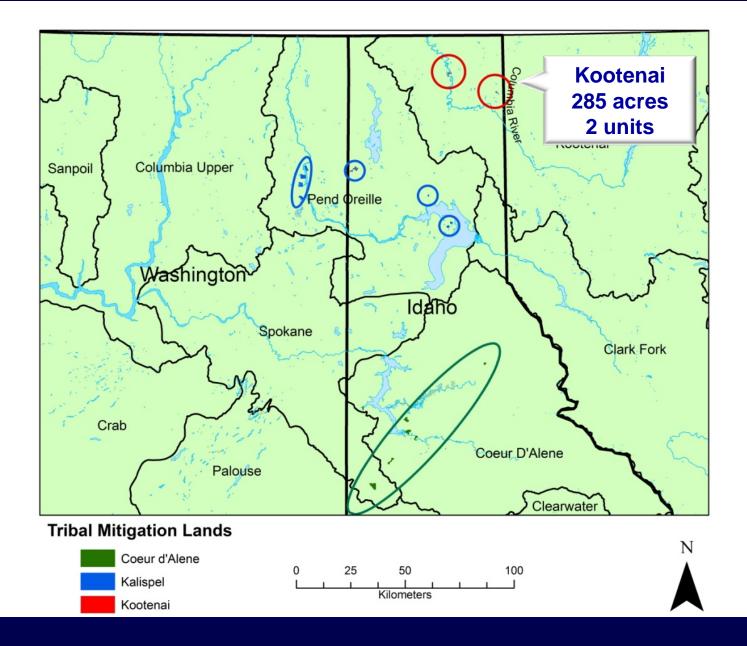
Provide consistent monitoring for mitigation lands in seven subbasins for the five UCUT Tribes

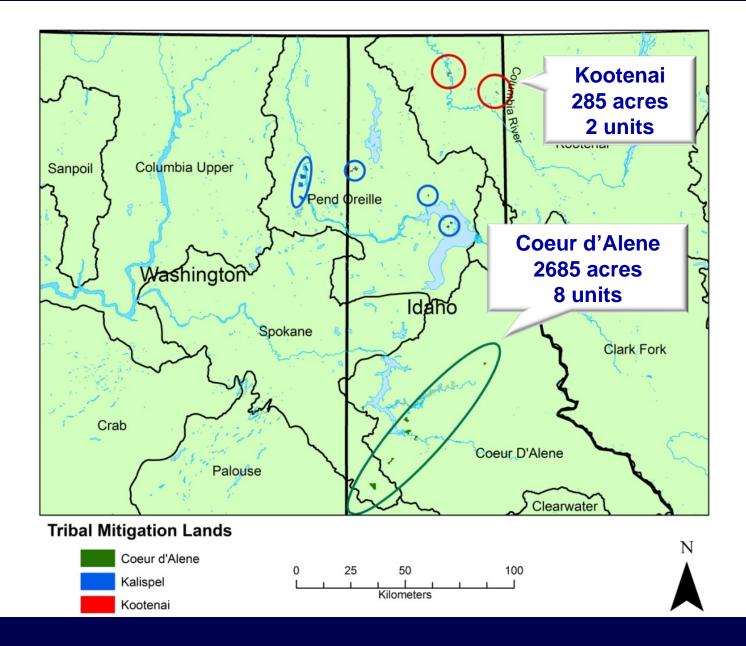
Increase access to monitoring data and products across ownerships

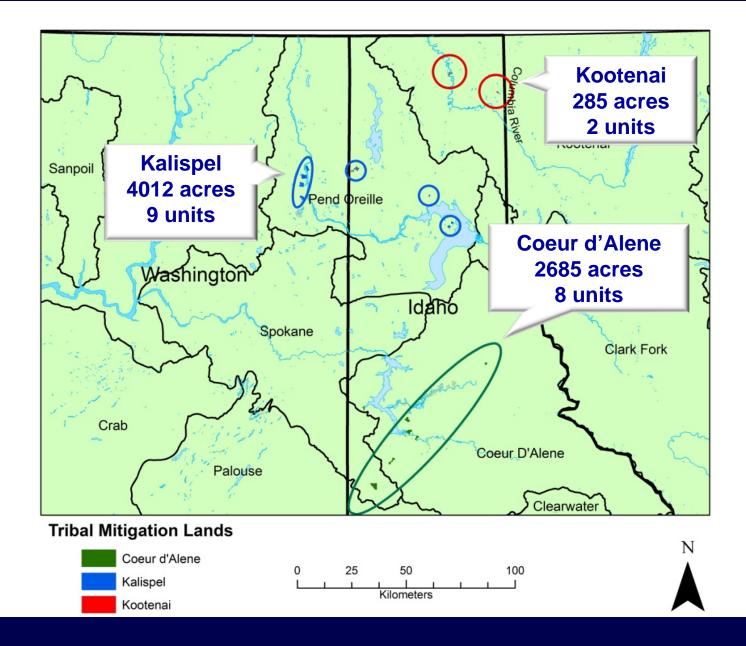
Provide independent evaluation of the results of restoration activities

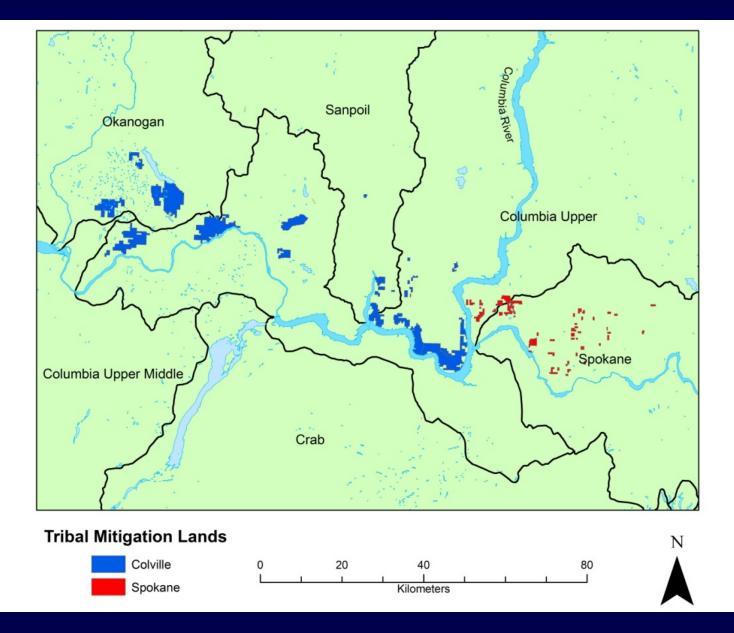
Become a model for regional wildlife M&E

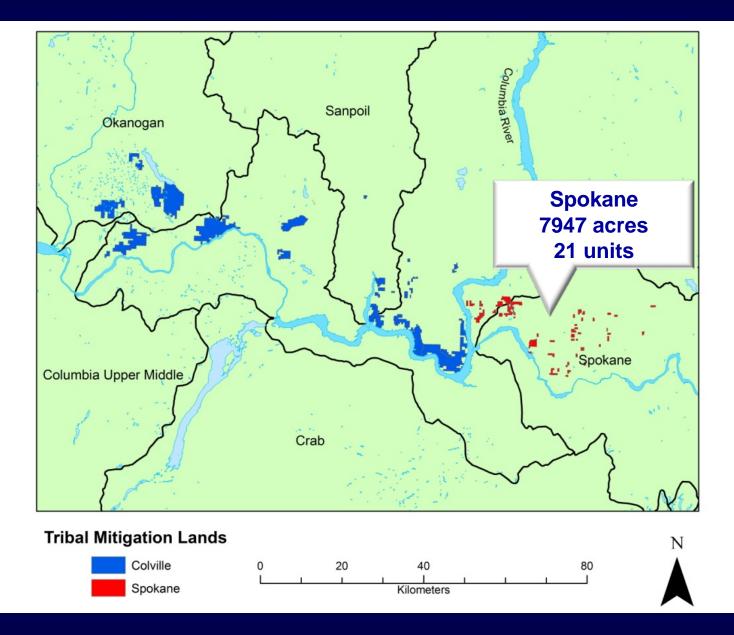


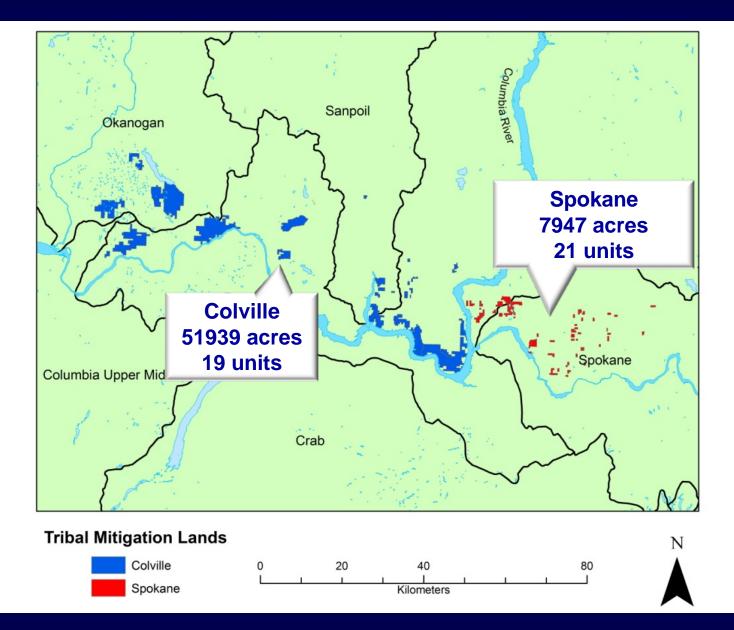












The M&E plan must be designed for the greater spatial extent

>74,000 acres are being managed on 60 units

Active and passive management

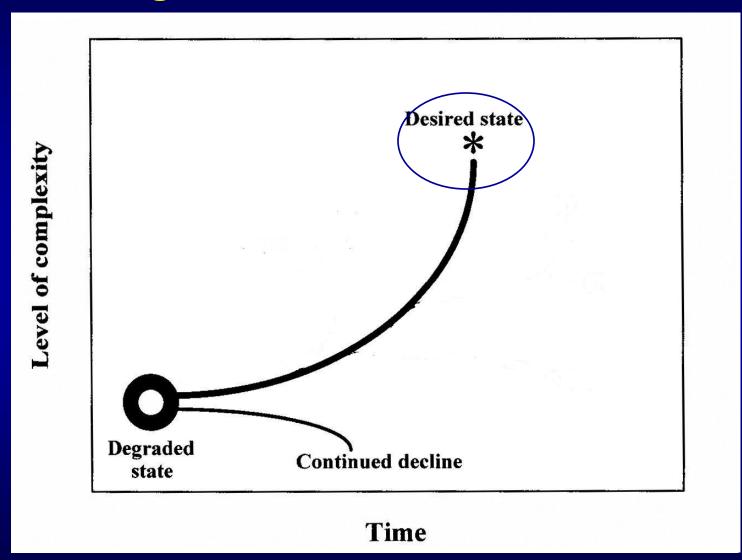
The M&E plan must be designed for the greater habitat diversity

Shrub- steppe	Grassland steppe	Conifer Woodland	Mixed Conifer	Riparian Forest	Riparian Shrub	Wetland Meadow	Emergent Wetland
23718	14658	4410	25084	1604	1800	2977	564
32%	20%	6%	34%	2%	2%	4%	1%

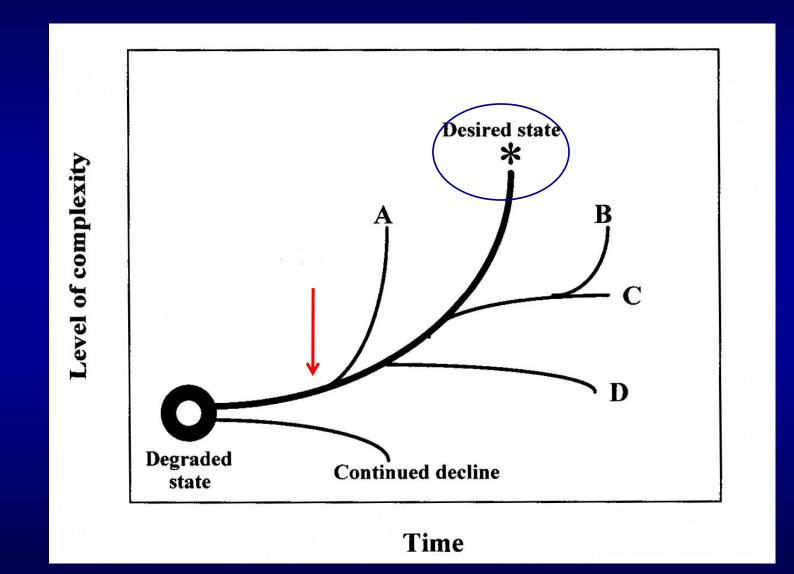
Ecological restoration is the process of assisting the recovery of an ecosystem that has been degraded, damaged, or destroyed.

Society for Ecological Restoration

We attempt to move an ecological system from a degraded state to a "desired state."



Restoration trajectories may vary



Some criteria for restoration success (Hobbs & Norton 1996; SER 2004)


- Composition and relative abundance of indigenous species characteristic of reference
- All functional groups required for continued development or maintenance are represented
- Physical environment can sustain these organisms

Monitoring for community change presents several problems to overcome





A reference or baseline condition must be determined

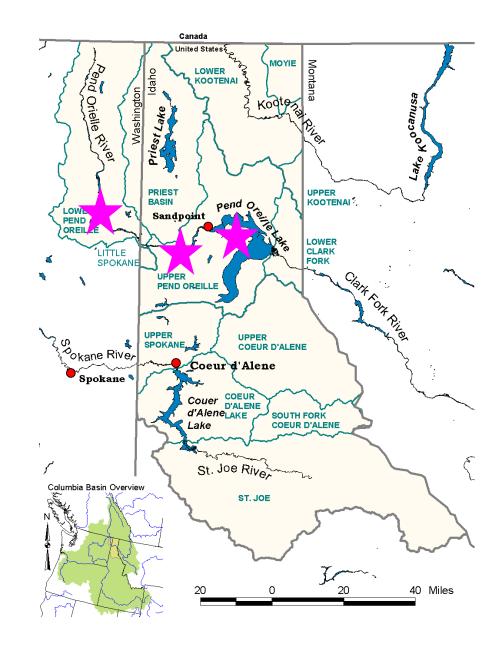


Annual variation must be incorporated



Limited sampling is unlikely to reveal all species in a habitat UWMEP will build on the Albeni Falls M&E plan

Mitigation properties of the Kalispel Tribe of Indians



4,000 acres have been purchased for mitigation



Water level management





1997

Flying Goose Ranch

4,000 acres have been purchased for mitigation







Control weeds

Restore native vegetation

Exclude grazing

Eight reference sites provide a baseline for comparison with mitigation sites

Riparian shrub



Wetland meadow



A stratified-random sample of 30 restoration sites were selected for comparison to reference





An initial sampling strategy was chosen

Reference sites monitored for 3 consecutive years to evaluate temporal variation

Restoration sites sampled once every 3 years to evaluate change

Habitat monitoring began in 2002



Shrub species and volume



Cover and diversity of grasses and herbs





Characterize both structure and species composition

Wildlife monitoring began in 2002





Larval amphibians

Small mammals





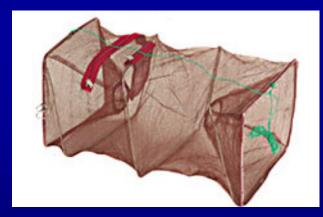
Costs prevent exhaustive monitoring

Larval amphibian monitoring

Trapping

5 minnow traps per station 10 nights per sample Spring and late summer samples to include early and late breeding species

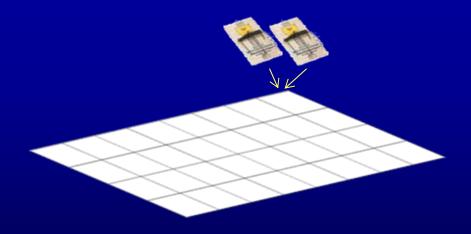




Small-mammal monitoring

Removal trapping
5 × 9 grid (12-m spacing)
2 traps per station
3 nights per site
June – August





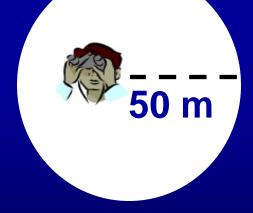
Bird monitoring

10 minute point-count bird surveys

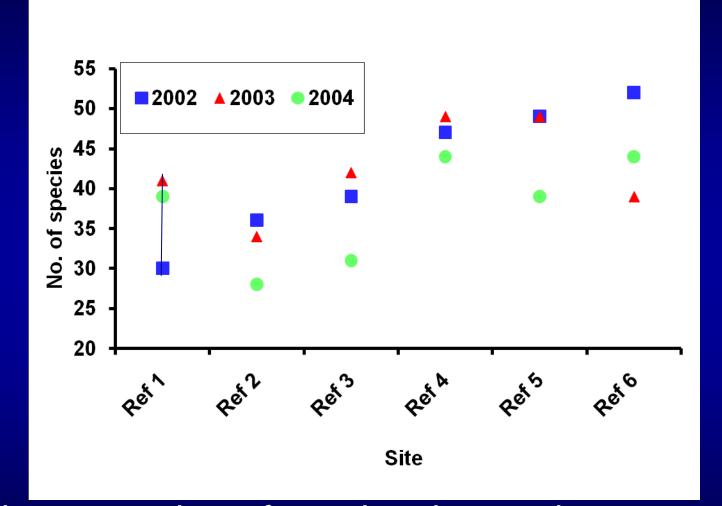
Breeding season - May to June

7 entries per site



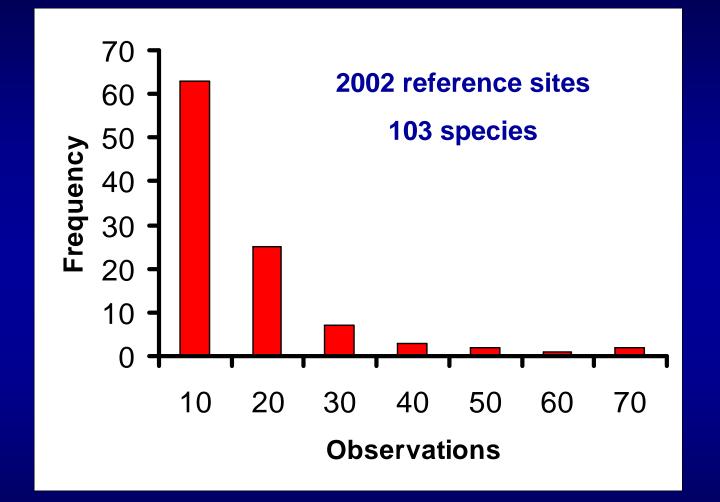


Species detection of birds varies between years



Maximum number of species detected per year varies by >25% for reference sites

Number of bird detections varies across species



A few species are observed frequently

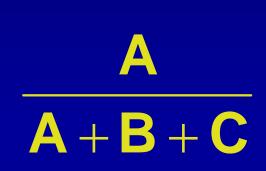
If we consider only the species present, we will underestimate the similarity between reference and restoration sites.

Solutions:

Develop sampling regimes to estimate missed species.

Apply new statistical tools that use information about relative abundance to estimate numbers of species that are *unseen*. Similarity measures are based on incidence (classic) or on relative abundance (probabilistic)

Classic Jaccard (incidence) A – Species shared in 2 sites B – Species unique to site 1 C – Species unique to site 2



Similarity measures are based on incidence (classic) or on relative abundance (probabilistic)

Chao-Jaccard (Probabilistic) Incorporate relative abundance Use data on rare species Estimate unseen species

Development in Chao et al. 2005. Ecology Letters.

Similarity measures are based on incidence (classic) or on relative abundance (probabilistic)

Chao-Jaccard (Probabilistic) Incorporate relative abundance Use data on rare species Estimate unseen species UVU+V-UV

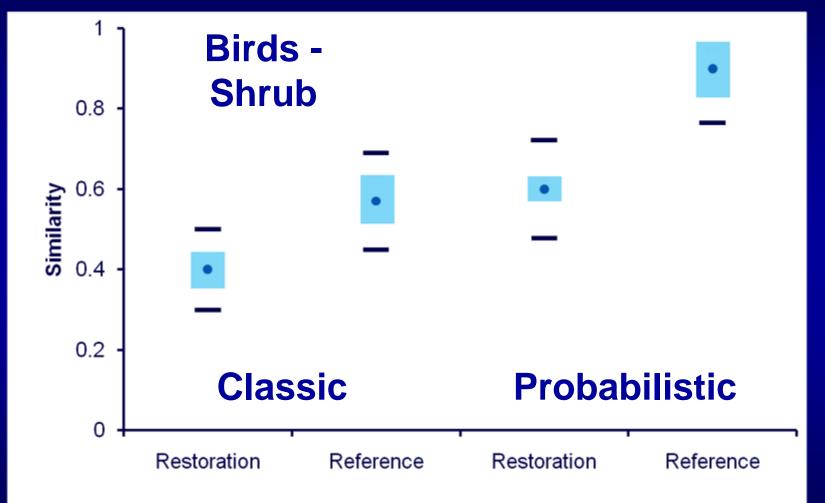
> U = total abundance of shared species at site 1 V = total abundance of shared species at site 2

Development in Chao et al. 2005. Ecology Letters.

Comparisons of restoration and reference vary with the similarity measure used

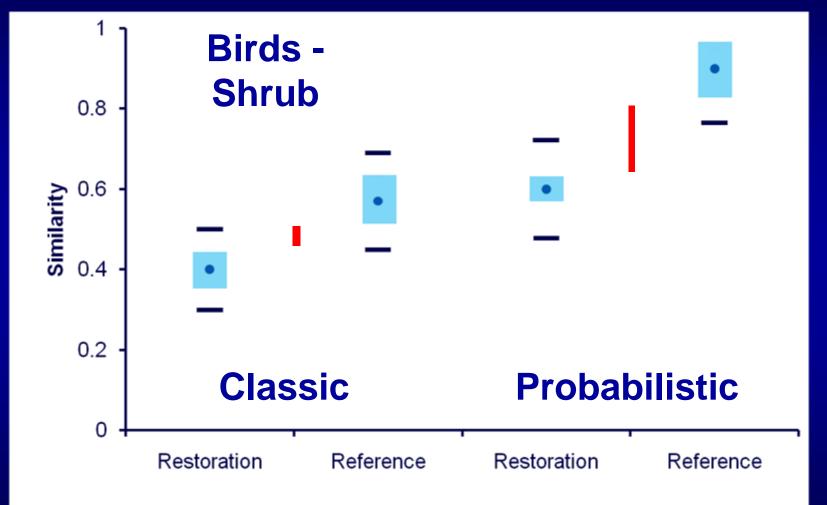


Comparisons of restoration and reference vary with the similarity measure used



Effect may not be detected for classic with many species

Comparisons of restoration and reference vary with the similarity measure used and habitat



Effect may not be detected for classic with many species

Several sampling issues are being addressed because of the increase in spatial scale

New reference habitats: Shrub-steppe Grassland steppe Dry pine forests Mixed conifer

Selection of sites to be monitored

Several sampling issues are being addressed

Time frame for sampling

Active or passive management

Reference requires estimates of annual variation (every year or every other year)

Final monitoring program will have to be adapted to fiscal and time constraints

Approach:

Complete selection of reference sites and conduct sampling (3-year period) to determine annual variation

Determine a sampling scheme that is logistically and fiscally feasible.

Develop web-based data entry system

UWMEP benefits

Consistent monitoring on a regional scale; protocols & personnel remain the same

Data and analytical tools shared across Tribes including web-based data access

A regional database will improve our abilities to evaluate different restoration activities. We can learn from both success and failure.

UWMEP benefits

University involvement:

Additional research opportunities
Increased dissemination of results
Laboratory and library facilities, and GIS and statistical tools
Cost-sharing reduces costs
Student involvement and training