Rhonda Whiting Chair Montana

Bruce A. Measure Montana

> James A. Yost Idaho

W. Bill Booth Idaho



Bill Bradbury Vice-Chair Oregon

Henry Lorenzen Oregon

> Tom Karier Washington

Phil Rockefeller Washington

September 26, 2012

MEMORANDUM

TO: Council Members

FROM: Lauren Casey

Montana Energy Policy Analyst

SUBJECT: Briefing on the transfer of Kerr Dam

The Confederated Salish and Kootenai Tribes (CSKT) have been the co-licensee for Kerr Dam since 1985. This relationship has been with PPL Montana since their acquisition of the dam in 1999. Under the terms of the FERC license, CSKT has the exclusive right to acquire the project from PPL Montana at "original cost less depreciation" in September 2015 and become the sole owner/operator.

Brian Lipscomb, the Director of the CSKT Department of Energy (created in 2010), will present to the Council on the history of the dam from the perspective of CSKT, the circumstances leading to this current opportunity, the status of negotiations, and any anticipated impacts to the region as a result in this anticipated change in ownership.

Kerr Dam facts:


- Located on the Flathead Indian Reservation, in the Upper Columbia River Basin,
- Regulates the top ten feet of Flathead Lake, 1.2 million acre feet of storage,
- Regulates the Lower Flathead River, outlet to Flathead Lake,
- Built in 1934,
- 200-foot-high by 381-foot-long concrete arch dam, over 500 long with gravity and earth fill augmentation dams,
- 184 MW generation capacity
- Average annual output of 1.1 million MWh

503-222-5161 800-452-5161 Fax: 503-820-2370

CSKT Department of Energy Brian Lipscomb, Director



Kerr Dam




- History of it's Development – CSKT Perspective
- •Circumstances leading to CSKT's acquisition opportunity
- Status of Acquisition
- •Regional Implications


Salish, Pend' Oreille, and Kootenai



- Furthest Inland Salish Speaking Tribes
- Southern Most band of Kootenai

 Reservation established by Hellgate Treaty of 1855 ~ Steven's Treaty



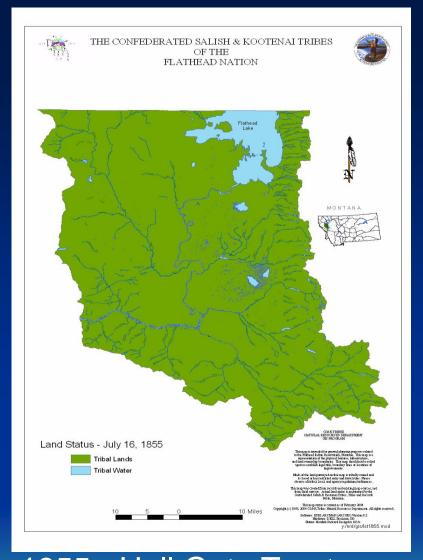


CSKT Resources Lost in Kerr Dam Construction

Impacts to River Resources

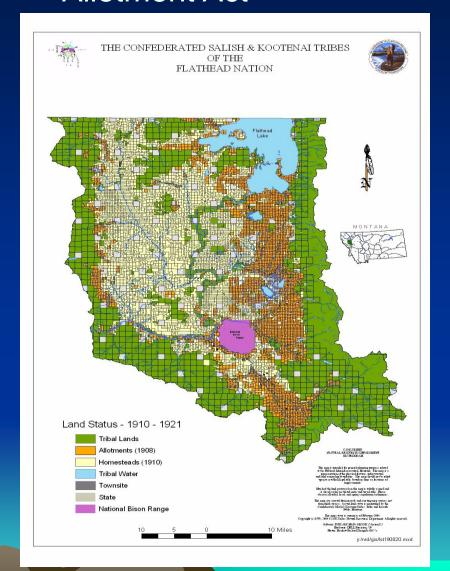
-River: Cultural, Physical

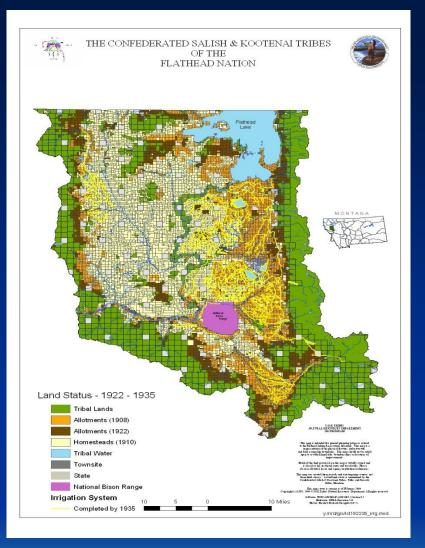
-Flathead Lake: Varial Zone



1855 - Hell Gate Treaty Flathead Indian Reservation

1904 - Flathead Allotment Act







1908 – Allotments, FIIP, Homesteads, Villa Sites

1934 – Indian Reorganization Act





The Flathead River in 1910: Powerhouse site and Newell Tunnel portal.



The river from the Tunnel Camp.

- •Electric Power Development on the FIR
- Newel Tunnel
- Flathead IndianIrrigation Project





Kerr Dam

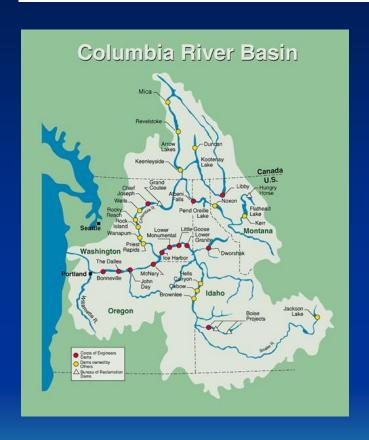
- •200 feet high
- •381 feet long
- •Generation Capacity of 196 MW
- •On average it produces 1.1 million Megawatt Hours of Energy per year
- •Controls top ten feet of Flathead Lake – 1.2 MAF



Second License - CSKT As Co-Licensee, Implementer of Mitigation, and Dam Owner

- 1970's Neyman Case Clarified Ownership of the South Half of Flathead lake
- 1976 CSKT Files Competing License Application
- 1985 Second License Issued with CSKT as Co-Licensee
- 1997 State of Montana Deregulates the Power Industry
- 1999 Mitigation Conditions Established
- 1999 Pennsylvania Power and Light Acquires Kerr Dam
- 2010 Process for CSKT to Acquire Begins

SX^wNQE?ELS L SUWECM / KSUKŁIŁMUMAŁ 'A·KAŁMUKWA'ITS, INCORPORATED Energy Keepers, Inc.



- Part of Columbia River Hydro System
 - Flood Control
 - Power Production
- Balance Resource Protection with Power Production
- Manage the Plant
- Market the Power
- Tribes Receive Revenue from Sale of Power
- Lake Level Operations