Draft Columbia Cascade Ecoprovince Wildlife Assessment and Inventory



Submitted by

Paul Ashley

and

Stacey H. Stovall

Table of Contents

Table of Contents	
List of Figures	
List of Tables	
1.0 Wildlife Assessment Framework	
1.1 Assessment Tools	
2.0 Physical Features	
2.1 Land Area	
2.2 Physiography	4
3.0 Socio-Political Features	
3.1 Land Ownership	
3.2 Land Use	
3.3 Protection Status	
3.4 Ecoregion Conservation Assessment Priorities and Public Land Ownership	
4.0 Ecological Features	
4.1 Vegetation	
4.1.1 Rare Plants	
4.1.2 Wildlife Habitats	
4.1.2.1 Changes in Wildlife Habitats	
4.1.2.2 Focal Wildlife Habitats	
4.1.2.2.1 Focal Wildlife Habitat Selection	
4.1.2.2.2 Focal Habitat Selection Justification	
4.1.2.2.2.1 Ponderosa Pine	
4.1.2.2.2.2 Shrubsteppe	
4.1.2.2.2.3 Eastside (Interior) Riparian Wetlands	
4.1.2.2.2.4 Habitats of Concern	
4.1.2.2.2.4.1 Agriculture	
4.1.2.2.2.4.2 Cliffs, Caves, and Talus Slopes	
4.1.2.2.3 Protection Status of Focal Wildlife Habitats	
4.1.2.2.4 Changes in Focal Wildlife Habitat Quantity and Distribution	25
4.1.2.2.5 Focal Wildlife Habitat Descriptions	
4.1.2.2.5.1 Ponderosa pine	
4.1.2.2.5.1.1 Historic	
4.1.2.2.5.1.2 Current	
4.1.2.2.5.1.3 Desired Future Condition	
4.1.2.2.5.2 Shrubsteppe	
4.1.2.2.5.2.1 Historic	
4.1.2.2.5.2.2 Current	
4.1.2.2.5.2.3 Desired Future Condition	
4.1.2.2.5.3 Eastside (Interior) Riparian Wetlands	
4.1.2.2.5.3.1 Historic	
4.1.2.2.5.3.2 Current	
4.1.2.2.5.3.3 Desired Future Condition	
4.1.2.2.5.4 Agriculture	
4.1.2.2.5.5 Caves, Cliffs and Talus Slopes	
4.2 Conservation Assessment by Vegetation Zone	
4.3 Factors Impacting Focal Habitats and Wildlife Species	
4.3.1 Livestock Grazing	
4.3.2 Agriculture	
4.3.3 Exotic Vegetation	67

4.3.4	Fire	69
4.3.5	Road Development	70
4.3.6	Hydropower Development	
4.3.7	Development/Urbanization	
4.3.8	Mining	71
4.3.9	Timber Harvest	72
4.3.10	Limiting Factors by Wildlife Habitat Type	72
4.3.10		
4.3.10	.2 Shrubsteppe	72
4.3.10	.3 Eastside (Interior) Riparian Wetlands	73
5.0 Biological	Features	74
5.1 Focal	Wildlife Species Selection and Rationale	74
5.2 Wildlife	e Species	76
6.0 Reference	PS	82
	essment Tools	
Appendix B: IBIS	Wildlife Habitat Types	110
	ent Change in Wildlife Habitat Types	
Appendix D: Rare	Plants	203
Appendix E: Wild	life Species of the Columbia Cascades Ecoprovince, Washington	212
	Il Species Information	
Appendix G: Cha	nges in Key Ecological Functions	391

List of Figures

Figure 1. The Columbia Cascade Ecoprovince, Washington (WDFW 2003)	1
Figure 2. Columbia Cascade Ecoprovince and subbasin wildlife planning organization	2
Figure 3. Land ownership of the Columbia Cascade Ecoprovince, Washington (IBIS 2003).	6
Figure 4. GAP management-protection status of lands within the Columbia Cascade	
Ecoprovince, Washington (IBIS 2003)	12
Figure 5. ECA and publicly owned lands in the Columbia Cascade Ecoprovince, Washington	n
(ECA 2003).	
Figure 6. Rare plant/community occurrence in the Columbia Cascade Ecoprovince, Washir	naton
(WNHP 2003).	
Figure 7. Historic wildlife habitat types of the Columbia Cascade Ecoprovince, Washington	(IBIS
2003)	
Figure 8. Current wildlife habitat types of the Columbia Cascade Ecoprovince, Washington	(IBIS
2003)	
Figure 9. Focal habitat and species selection process summary.	
Figure 10. Focal wildlife habitat types of the Columbia Cascade Ecoprovince, Washington	
2003)	
Figure 11. Historic ponderosa pine distribution in the Columbia Cascade Ecoprovince,	20
Washington (IBIS 2003)	27
Figure 12. Current ponderosa pine distribution in the Columbia Cascade Ecoprovince,	∠ 1
Washington (IBIS 2003)	27
Figure 13. Historic (potential) ponderosa pine vegetation zone in the Columbia Cascade	∠1
Ecoprovince, Washington (Cassidy 1997)	29
	29
Figure 14. Historic (potential) vegetation zones of the Columbia Cascade Ecoprovince,	36
Washington (Cassidy 1997)Figure 15. Historic shrubsteppe distribution in the Columbia Cascade Ecoprovince, Washin	30
(IBIS 2003)Figure 16. Current shrubsteppe distribution in the Columbia Cascade Ecoprovince, Washin	38
	38
1	
Figure 17. Current shrubsteppe vegetation zones and agricultural land use in the Columbia	
Cascade Ecoprovince, Washington (Cassidy 1997)	39
Figure 18. Historic (potential) three-tip sagebrush steppe vegetation zone in the Columbia	4.4
Cascade Ecoprovince, Washington (Cassidy 1997)	
Figure 19. Historic (potential) central arid steppe vegetation zone in the Columbia Cascade	
Ecoprovince, Washington (Cassidy 1997)	44
Figure 20. Historic (potential) big sagebrush/fescue vegetation zone in the Columbia Casca	
	48
Figure 21. Historic riparian wetland distribution in the Columbia Cascade Ecoprovince,	
Washington (IBIS 2003)	54
Figure 22. Historic riparian wetland distribution in the Columbia Cascade Ecoprovince,	
Washington (IBIS 2003)	
Figure 23. Pre-agricultural vegetation zones of the Columbia Cascade Ecoprovince, Washi	_
(Cassidy 1997)	61
Figure 24. Post-agricultural vegetation zones of the Columbia Cascade Ecoprovince,	
Washington (Cassidy 1997)	61
Figure 25. Vegetation zones in the Columbia Cascade Ecoprovince and adjacent lands,	
Washington (Cassidy 1997; TNC 2003).	62
Figure 26. ECA status lands in the Columbia Cascade Ecoprovince and adjacent lands,	
Washington (Cassidy 1997, TNC 2003)	63

iii

Figure 27. Percent change in mesic lowlands conifer-hardwood forests in the Columbia	
Cascade Ecoprovince, Washington (IBIS 2003)	186
Figure 28. Percent change in montane mixed conifer forests in the Columbia Cascade	
Ecoprovince, Washington (IBIS 2003)	187
Figure 29. Percent change in interior mixed conifer forests in the Columbia Cascade	
Ecoprovince, Washington (IBIS 2003)	188
Figure 30. Percent change in lodgepole pine forests in the Columbia Cascade Ecoprovince	
Washington (IBIS 2003)	189
Figure 31. Percent change in ponderosa pine and Oregon white oak forests in the Columbi	
Cascade Ecoprovince, Washington (IBIS 2003)	
Figure 32. Percent change in upland aspen forests in the Columbia Cascade Ecoprovince,	
Washington (IBIS 2003)	191
Figure 33. Percent change in subalpine parkland in the Columbia Cascade Ecoprovince,	
Washington (IBIS 2003)	192
Figure 34. Percent change in alpine grasslands and shrublands in the Columbia Cascade	
Ecoprovince, Washington (IBIS 2003)	103
Figure 35. Percent change in interior grasslands in the Columbia Cascade Ecoprovince,	100
Washington (IBIS 2003)	104
Figure 36. Percent change in shrubsteppe in the Columbia Cascade Ecoprovince, Washing	
(IBIS 2003)	105
` '	
Figure 37. Percent change in agriculture in the Columbia Cascade Ecoprovince, Washingto (IBIS 2003)	
Figure 38. Percent change in urban and mixed environs in the Columbia Cascade Ecoprov	
	197
Washington (IBIS 2003)Figure 39. Percent change in open water in the Columbia Cascade Ecoprovince, Washingt	
(IBIS 2003)Figure 40. Percent change in herbaceous wetlands in the Columbia Cascade Ecoprovince,	
Washington (IBIS 2003)	199
Figure 41. Percent change in montane coniferous wetlands in the Columbia Cascade	200
Ecoprovince, Washington (IBIS 2003).	200
Figure 42. Percent change in riparian wetlands in the Columbia Cascade Ecoprovince,	004
Washington (IBIS 2003)	201
Figure 43. Percent change in total functional diversity within the Columbia Cascade	000
Ecoprovince, Washington, (IBIS 2003)	202
Figure 44. Change in KEF 1.1.1.3 in the Columbia Cascade Ecoprovince, Washington (IBIS	
2003)	392
Figure 45. Change in KEF 1.1.1.4 in the Columbia Cascade Ecoprovince, Washington (IBIS	
2003)	
Figure 46. Change in KEF 1.1.1.9 in the Columbia Cascade Ecoprovince, Washington (IBIS	
2003)	394
Figure 47. Change in KEF 3.5 in the Columbia Cascade Ecoprovince, Washington (IBIS 20	03).
Figure 48. Change in KEF 3.6 in the Columbia Cascade Ecoprovince, Washington (IBIS 20	03).
	396
Figure 49. Change in KEF 3.9 in the Columbia Cascade Ecoprovince, Washington (IBIS 20	03).
Figure 50. Change in KEF 5.1 in the Columbia Cascade Ecoprovince, Washington (IBIS 20	
	วัดผ

List of Tables

Table 1. Subbasin lead entities for the Columbia Cascade Ecoprovince, Washington	2
Table 2. Subbasin size relative to the Columbia Cascade Ecoprovince and Washington State)
(IBIS 2003)	3
Table 3. Land ownership of the Columbia Cascade Ecoprovince, Washington (IBIS 2003)	7
Table 4. Examples of changes in species composition: increasing and decreasing species sir	
European-American settlement.	9
Table 5. Noxious weeds in the Columbia Cascade Ecoprovince, Washington, and their origin	_
(Callihan and Miller 1994).	9
Table 6. Protection status and acres for the Columbia Cascade Ecoprovince, Washington (IB	≀IS
0000)	
2003) Table 7. Wildlife habitat types within the Columbia Cascade Ecoprovince, Washington (IBIS	
	16
Table 8. Changes in wildlife habitat types in the Columbia Cascade Ecoprovince, Washington	
from circa 1850 (historic) to 1999 (current) (IBIS 2003).	
Table 9. Gap protection status of wildlife habitat types in the Columbia Cascade Ecoprovince	
Washington (IBIS 2003)	20
Table 10. Focal habitat selection matrix for the Columbia Cascade Ecoprovince, Washington	
Table 11. Protection status of ponderosa pine habitat in the Columbia Cascade Ecoprovince,	
Washington (IBIS 2003)	24
Table 12. Protection status of shrubsteppe habitat in the Columbia Cascade Ecoprovince (IB	
2003)	24
Table 13. Protection status of Eastside (Interior) Riparian Wetland habitat in the Columbia	
Cascade Ecoprovince (IBIS 2003)	25
Table 14. Changes in focal wildlife habitats between circa 1850 (historic) and 1999 (current) is	
the Columbia Cascade Ecoprovince, Washington (IBIS 2003)	
Table 15. Summary of potential effects of various land uses on riparian habitat elements nee	ded
by fish and wildlife (Knutson and Naef 1997).	57
Table 16. Wildlife habitat limiting factors analysis for the Columbia Cascade Ecoprovince,	
Washington (Source: NPPC 2002a-g).	65
Table 17. Habitat units lost due to hydropower development on the Lower Snake and Columb	oia
Rivers (NPPC 2000)	70
Table 18. Primary human-induced pressures on ecosystems (WRI 2000:19)	74
Table 19. Focal species selection matrix for the Columbia Cascade Ecoprovince, Washington	n.
	75
Table 20. Focal species selection rationale and habitat attributes for the Columbia Cascade	
Ecoprovince, Washington	77
Table 21. Species richness and associations for subbasins in the Columbia Cascade	
Ecoprovince, Washington (IBIS 2003)	81
Table 22. List of known occurrences of rare plants in the Columbia Cascade Ecoprovince,	• .
March 2003 (Washington Natural Heritage Program - www.dnr.wa.gov/nhp/)	204
Table 23. List of known high-quality or rare plant communities and wetland ecosystems of the	
Columbia Cascade Ecoprovince, March 2003 (Washington Natural Heritage Program -	_
	208
Table 24. Wildlife species occurrence and breeding status of the Columbia Cascade	200
	242
Ecoprovince, Washington (IBIS 2003)	Z 13
Table 25. Threatened and endangered species of the Columbia Cascade Ecoprovince,	222
Washington (IBIS 2003) Table 26. Partners in Flight species of the Columbia Cascade Ecoprovince, Washington (IBIS	
· · · · · · · · · · · · · · · · · · ·	
2003)	ZZ 4

1.0 Wildlife Assessment Framework

This section briefly describes the framework used to develop subbasin wildlife assessments for subbasin plans in Washington State. Appropriate federal, state, tribal, and local wildlife/land management entities were consulted and/or have partnered with the Washington Department of Fish and Wildlife (WDFW) to complete ecoprovince/subbasin plans. As lead wildlife agency in Washington State, WDFW is responsible for compiling wildlife assessment, inventory, and management information for the Columbia Cascade Ecoprovince, which includes the Entiat, Lake Chelan, Wenatchee, Methow, Okanogan, and the Upper Middle Mainstem of the Columbia River subbasins. Ecoprovince level planners chose to include the Crab subbasin in the assessment and inventory of wildlife resources due to the ecological similarities with the subbasins in the Columbia Cascade Ecoprovince. To avoid confusion, the term "Ecoprovince" refers collectively, therefore, to the Entiat, Lake Chelan, Wenatchee, Methow, Okanogan, Upper Middle Mainstem Columbia River, and Crab subbasins. These contiguous subbasins occupy the north central portion of Washington State east of the Cascade Mountains (Figure 1).

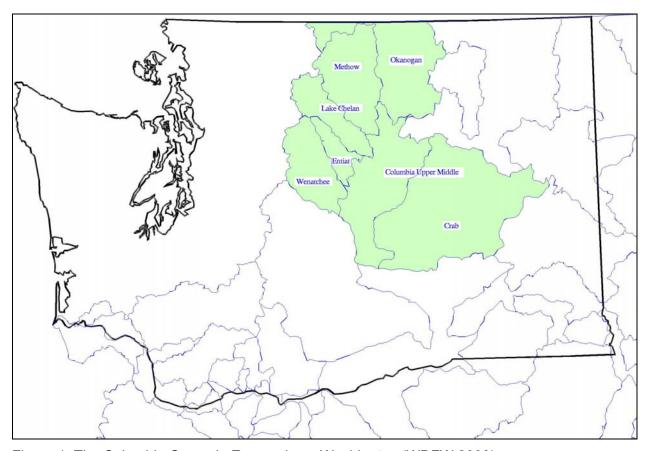


Figure 1. The Columbia Cascade Ecoprovince, Washington (WDFW 2003).

Ecoprovince subbasins share similar habitats, soils, wildlife populations, limiting factors, land uses, and physiographic/hydrologic features. Furthermore, water from streams and rivers within the Ecoprovince eventually converge with the Columbia River, further tying the subbasins together at the landscape level.

Wildlife conservation activities are usually conducted in a partial, fragmented way that emphasizes only a single species or a habitat type in a small geographic area. Advances in

conservation biology reveal a need for a holistic approach - protecting the full range of biological diversity at a landscape scale with attention to size and condition of core areas (or refugia), physical connections between core areas, and buffer zones surrounding core areas to ameliorate impacts from incompatible land uses. As most wildlife populations extend beyond subbasin or other political boundaries, this "conservation network" must contain habitat of sufficient quantity and quality to ensure long-term viability of wildlife species. Subbasin planners recognized the need for large-scale planning that would lead to effective and efficient conservation of wildlife resources.

In response to this need, Ecoprovince level planners created an approach to subbasin planning at two scales. The Ecoprovince scale emphasizes focal macro habitats and related strategies, goals, and objectives. The subbasin scale highlights species guilds, individual focal species, important micro habitats, and habitat linkages, as well as subbasin specific strategies, goals, and objectives that are not addressed at the Ecoprovince level. To facilitate this multi-faceted approach, Ecoprovince planners organized two interactive planning teams consisting of Ecoprovince level planners and subbasin level planners (Figure 2). Washington Department of Fish and Wildlife is the lead planning entity for the wildlife assessment at the Ecoprovince level. Subbasin lead entities are shown in Table 1. Subbasin level planners provide information to the Ecoprovince level planners on both the subbasin and landscape scale.

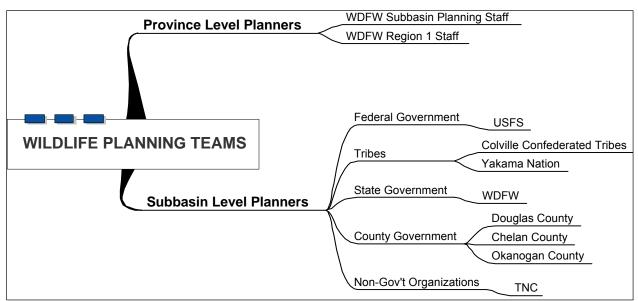


Figure 2. Columbia Cascade Ecoprovince and subbasin wildlife planning organization.

Table 1. Subbasin lead entities for the Columbia Cascade Ecoprovince, Washington.

Subbasin	Lead Entity
Entiat	Yakama Nation, Chelan County
Lake Chelan	WDFW, Chelan County
Wenatchee	Yakama Nation, Chelan County
Methow	Yakama Nation, Okanogan County
Okanogan	Colville Tribes, Okanogan County
Columbia Upper Middle	WDFW, Douglas County
Crab	WDFW

1.1 Assessment Tools

The wildlife assessment was developed from a variety of "tools" including subbasin summaries, the Interactive Biodiversity Information System (IBIS), WDFW Priority Habitats and Species (PHS) database, Washington GAP Analysis databases, Partners in Flight (PIF) information, National Wetland Inventory maps, Ecoregional Conservation Assessment (ECA) analyses, and input from local state, federal, and tribal wildlife managers. Specific information about these data sources is located in Appendix A.

Although IBIS is a useful assessment tool, it should be noted that the historic habitat maps have a minimum polygon size of 1 km² while current IBIS wildlife habitat maps have a minimum polygon size of 250 acres (T. O'Neil, NHI, personal communication, 2003). In either case, linear aquatic, riparian, wetland, subalpine, and alpine habitats are under represented as are small patchy habitats that occur at or near the canopy edge of forested habitats. It is also likely that micro habitats located in small patches or narrow corridors were not mapped at all. Other limitations of IBIS data are that these data do not reflect habitat quality, and key ecological correlates (KEC) are not associated with specific areas. As a result, a given habitat type may be accurately depicted on IBIS map products, but may be lacking quality and functionality. For example, IBIS data do not distinguish between shrub-steppe habitat dominated by introduced weed species and pristine shrub-steppe habitat.

Washington State GAP data was also used extensively throughout the wildlife assessment. The GAP generated acreage figures may differ from IBIS acreage figures as an artifact of using two different data sources. The differences, however, are relatively small (less than five percent) and will not impact planning and/or management decisions.

The ECA spatial analysis is a relatively new terrestrial habitat assessment tool developed by The Nature Conservancy and has not been completed in all areas within the greater Columbia River Basin. Where possible, however, WDFW integrated ECA outputs into ecoprovince/ subbasin plans. The major contribution of ECA is the spatial identification of priority areas where conservation strategies should be implemented. ECA products were reviewed and modified as needed by local wildlife area managers and subbasin planners.

2.0 Physical Features

2.1 Land Area

The Ecoprovince covers approximately 21.6 percent of Washington State (66,582 mi²) and, at an estimated 14,338 mi² (9,176,114 acres), is 62 percent larger than the state of Maryland. Of the seven subbasins in the Ecoprovince, the Crab subbasin is the largest, consisting of 3,159,030 acres (4,936 mi²) and comprising 34.4 percent of the entire Ecoprovince (Table 2). The Entiat subbasin is the smallest, making up only 3.2 percent of the Ecoprovince.

Table 2. Subbasin size relative to the Columbia Cascade Ecoprovince and Washington State (IBIS 2003).

Subbasin	Siz	ze	Percent of	Percent of
Subbasin	Acres	Mi ²	Province	State
Enitat	298,344	466	3.2	.7
Lake Chelan	599,905	937	6.5	1.4
Wenatchee	853,273	1,333	9.3	2.0
Methow	1,167,764	1,825	12.7	2.8
Okanogan	1,490,048	2,328	16.2	3.5
Columbia Upper Middle	1,607,711	2,512	17.5	3.8
Crab	3,159,030	4,936	34.4	7.4
Total (Ecoprovince)	9,176,114	14,338	100.0	21.6

2.2 Physiography

[Edit this section with appropriate information]

The Ecoprovince is within the Columbia Plateau, a vast area of arid and semi-arid landscape that begins in the rainshadow of the Cascade Mountains and extends east to cover most of the non-forested portions of eastern Oregon and Washington. The Columbia Plateau is characterized by a relatively uniform underlying geology dominated by thick flows of basalt lava that are punctuated in localized areas by volcanic ashflows and deposits of volcanic tuffs and rhyolite. The uniform bedrock of the Columbia Plateau has been faulted and uplifted, cut by rivers and eroded by wind, water, and glaciers to produce a diverse landscape that contains considerable topographic relief. Present within the landscape are desert mountain ranges, low rolling hills, riverine valleys, broad basins containing permanent lakes and seasonal playas, sand dunes, plateaus, and expansive plains. Many of the current features present in the region date only from the Pleistocene epoch or one million years before present. This is a relatively new landscape that is continuing to change and be altered by natural processes.

The Palouse bioregion (Bailey 1995) covers 3,953,600 mi² (16,000 km²) in west central Idaho, southeastern Washington, and northeastern Oregon between the western edge of the Rocky Mountains and the Columbia River basin. The region is characterized by a moderate climate and loess soils deposited on plateaus dissected by rivers deeply incised through layers of bedded basalt. The Palouse Prairie, composed primarily of interior grasslands, lies at the eastern edge of the Palouse bioregion, north of the Clearwater River. Here, where the loess hills are most developed, soils are often more than 39 inches (100 cm) deep. The depth and fertility of the soils make the region one of the world's most productive grain-growing areas (Williams 1991).

The highly productive loess dunes which characterize the region are Pleistocene in origin (Alt and Hyndman 1989). Having been deposited by southwest winds, the steepest slopes (up to 50 percent slope) face the northeast. The dune-like topography and northeastern orientation are important ecological features; the lee slopes are moist and cool, and level areas tend to be in the bottom lands. Due to their ontogeny, low-lying areas are often disconnected from stream systems and are thus seasonally saturated.

Geology on the west side of the Ecoprovince is a result of massive meltwater flooding during the last ice age which radically altered the geology and vegetation patterns over the entire Columbia Basin. The most spectacular meltwater floods were the Spokane Floods, also known Missoula floods for the glacial lake of their origin, or as Bretz floods, after J. Harlan Bretz, their discoverer. Bretz (1959) first discerned that the geology of Washington's aptly named channeled scablands must have been due to flooding, the origin of which was due to periodic failures of ice dams holding back 2,000 km² of water in glacial Lake Missoula (Waitt 1985).

The effect of the Spokane floods was profound. A network of meltwater channels was cut through bedrock hundreds of feet deep and as many miles long, reaching from the Idaho panhandle to the mouth of the Columbia and even into Oregon. The floods moved huge walls of rock and mud across the state, leaving behind a landscape of scoured bedrock, dry waterfalls, alluvial gravels the size of trucks, anomalous rock deposits left by rafted ice blocks, and ripple bars with 30-meter crests. Over the last 10,000 years, these flooded landscapes developed into unique plant communities, possibly even producing new species, such as *Hackelia hispida* var. *disjuncta* (Hitchcock *et al.* 1969; Gentry and Carr 1976), which only occurs in large meltwater coulees.

In some areas the flood sediments have been locally reworked by wind to form dune sands or loess deposits (Reidel *et al.* 1992). Another prominent soil feature which covers hundreds of square miles of central Washington and occurs in the northwest corner of the Ecoprovince is the regularly spaced low mounds of fine soil atop a matrix of scoured basalt, known as biscuit-swale topography. This type of patterned ground has many competing hypotheses to explain its origin, such as intensive frost action associated with a periglacial climate (Kaatz 1959).

Soils are a conspicuous component of shrubsteppe ecosystems and influence the composition of the vegetation community. The composition, texture, and depth of soils affect drainage, nutrient availability, and rooting depth and result in a variety of edaphic climax communities (Daubenmire 1970). Much of the interior Columbia Basin in eastern Washington is underlain by basaltic flows, and the soils vary from deep accumulations of loess-derived loams to shallow lithosols in areas where glacial floods scoured the loess from underlying basalt. Sandy soils cover extensive areas in the west central and southern parts of the basin, the result of glacial outwash and alluvial and wind-blown deposition (Daubenmire 1970; Wildung and Garland 1988). Results of a previous census of shrubsteppe birds in eastern Washington suggested that the abundance of some species might vary with soil type of the vegetation community (Dobler *et al.* 1996). If it exists, this relationship might prove a valuable asset to management, because soils are a mapable component of the landscape and could be incorporated into spatially explicit models of resource use and availability.

In this landscape, riparian and wetland habitats have special importance and provide significant distinction to the region. The Ecoprovince contains two very different types of river systems: one which has direct connections to the Pacific Ocean and in many instances still supports anadromous fish populations, and one that contains only internally drained streams and is one of the defining characteristics of the hydrographic Great Basin.

The natural history of the Columbia Basin led to the development of many, diverse communities typically dominated by shrubs or grasses that are specialized for living in harsh, dry climates on a variety of soils. Many other species have adapted to these conditions, including invasive species, which have fundamentally altered the function of the ecosystem. Arno and Hammerly (1984) identified a number of factors that help maintain the treeless character of these areas: wind speed and duration; soils and geology; temperature; snow; precipitation; soil moisture; frozen ground; light intensity and biotic factors such as the lack of thermal protection from tree cover, and the lack of a seed bank for new tree establishment. Of these, the authors postulated the strongest determinants of tree exclusion to be precipitation, insolation (excessive heating) and cold.

3.0 Socio-Political Features

3.1 Land Ownership

Ecoprovince land ownership is illustrated in Figure 3. Approximately 48 percent of the Ecoprovince is in federal, state, tribal and local government ownership, while the remaining 52 percent is privately owned (Table 3). The Colville Indian Reservation is approximately 341,333 acres and encompasses 21 percent and 1.8 percent of the total land base in the Okanogan and Upper Middle Mainstem Columbia River subbasins, respectively, or 4 percent of the Ecoprovince overall. The Lake Chelan subbasin is comprised of the highest percentage (86 percent) of federally owned lands in the Ecoprovince, while federal ownership in the Upper Middle Mainstem Columbia River subbasin makes up only 8 percent of subbasin.

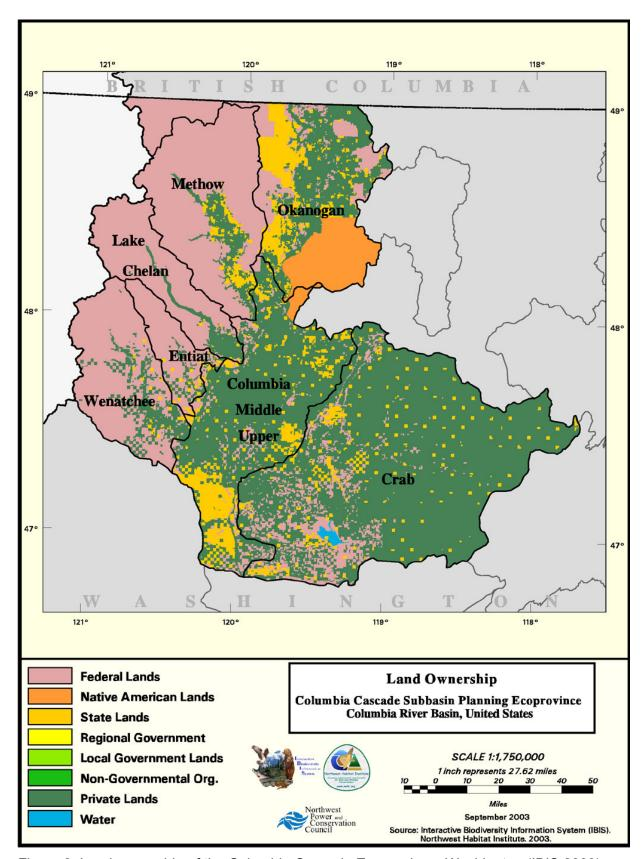


Figure 3. Land ownership of the Columbia Cascade Ecoprovince, Washington (IBIS 2003).

Table 3. Land ownership of the Columbia Cascade Ecoprovince, Washington (IBIS 2003).

Subbasin	Federal Lands ¹ (acres)	Tribal Lands (acres)	State Lands ² (acres)	Local Gov't Lands (acres	Private Lands (acres)	Total (acres)
Entiat	247,064	0	13,629	0	37,670	298,363
Lake Chelan	517,883	0	3,549	0	78,493	599,925
Wenatchee	682,295	0	11,836	0	159,182	853,313
Methow	985,234	0	55,836	0	126,724	1,167,794
Okanogan	400,496	311,826	261,598	0	516,159	1,490,079
Columbia Upper Middle	124,492	29,507	284,996	0	1,168,744	1,607,739
Crab	303,136	0	158,430	25	2,681,363	3,142,954
Total	3,260,599	341,334	789,873	25	4,768,335	9,160,166

¹ Includes lands owned by U.S. Forest Service, U.S. Fish and Wildlife Service, Bureau of Reclamation, and U.S. Army Corps of Engineers.

3.2 Land Use

This section is meant to describe broad changes in land use throughout the Ecoprovince from circa 1850 to today. A more detailed discussion of changes in wildlife habitats and factors impacting focal habitats and wildlife species (resulting from changes in land use) can be found in section 4.1.2.1 and section 4.3, respectively.

It is well known that the Ecoprovince has undergone extensive change over the past 125 years. The European-American settlement and land-use patterns differed dramatically from Native American practices. Native Americans lived in the river valleys, while European-Americans lived on the prairies. Native Americans were hunter-gatherers or low-impact agriculturists of native species; the European-Americans were high-impact agriculturists of introduced species.

Both biophysical and human changes have been closely associated with advances in agricultural technology. The conversion from perennial native grass, shrub, and forest vegetation to agriculture and the interactions between human cultures and environment influenced the extent and spatial pattern of landscape change, and therefore influenced wildlife population dynamics and viability.

Major changes in land use between 1901 and 1930 resulted from the intensification of agriculture. Farming became commercialized. Farming remained labor-intensive and still relied heavily on human and horse power. An organized harvesting/threshing team in the 1920s required 120 men and 320 mules and horses (Williams 1991). The quest for a less labor-intensive bushel of wheat continued, but combine use lagged behind other farming areas in the United States (Williams 1991). It was only when the Idaho Harvester Company in Moscow began to manufacture a smaller machine that widespread combine harvesting became feasible (Sisk 1998). Such improvements enabled farmers to use lands previously left for grazing and as "waste," but the steepest hills and hilltops were still left as pasture for cattle and horses.

The era between 1931 and 1970 was one of continued mechanization, and especially industrialization. With the development of each new technology, farming became less labor intensive, allowing fewer people to farm larger areas. Petroleum-based technology replaced

² Includes lands owned by WDFW, Washington State Parks, University, and Washington Department of Natural Resources.

horse and most human labor early in the era. By 1970, most farm workers used motorized equipment, which removed the need for pasture lands and provided equipment that could till even the steepest slopes. Fertilizers, introduced after World War II, increased crop production by 200 – 400 percent (Sisk 1998). Federal agricultural programs encouraged farmers to drain seasonally wet areas, allowing farming in flood plains and seasonally saturated soils. With the advent of industrial agriculture, the last significant refugia for native communities were plowed.

Since 1970, major changes have occurred in the composition of the rural population and land use. Rural population began to rise as more town and city residents sought rural suburban homesites. Some lands with highly erodible soils have been temporarily removed from crop production under the Federal Conservation Reserve Program (CRP). In ______ County alone, this program removed about _____ acres from agricultural production (citation), most planted with introduced perennial grasses. Within _____ County, an additional _____ acres have been included in WDFW's _____ Program. Ponds and plantings on the latter lands are designed to enhance nesting habitat for upland game birds. [Fill in relevant information]

Instead of living in the river canyons and foraging on the prairies, people now live on the prairies, cultivate the former wild meadows, and recreate in the river canyons. Local economies are based on extraction rather than subsistence. With each advance in agricultural technology, crop production has increased and more native vegetation has been converted to field or pasture. First the draining of wetlands, then equipment that enabled farming of steep slopes, then the introduction of chemicals; each effectively shrank remaining refugia for native flora and fauna. Grazing and farming introduced new species and imposed a different set of disturbance regimes on the landscape.

A broad-scale analysis lacks the spatial resolution necessary to detect changes in the number and composition of small patches, connectivity, and other fine-grained landscape patterns. Ecoprovince planners believe that the past abundance of riparian areas and the small patches of wetlands and shrubs once common in the Ecoprovince are vastly underestimated. The fine-scale topography of the Ecoprovince would have harbored wetlands of a size too small to be captured at the current scale. In addition, such changes were captured only over the last 90 years, 40 years after European-Americans began to settle the area.

Planners also believe small patches of brush, grass, and riparian vegetation was converted to agriculture, mostly from open shrublands and riparian areas. Most forest lands were logged, creating open forests with shrubs. Significant conversions of riparian areas to fields and pastures probably occurred between 1880 and 1940. Stringers of riparian vegetation shrunk to thin, broken tendrils, and shrub vegetation virtually disappeared. The cumulative effects of such changes are enormous. Alteration in the size, quality, and connectivity of habitats may have important consequences for wildlife species (Forman and Godron 1986; Soule 1986).

Many once-intermittent streams are now farmed; many perennial streams with large wet meadows adjacent to them are now intermittent or deeply incised, and the adjacent meadows are seeded to annual crops. Clean farming practices (field burning, herbicide use, and roadbed-to-roadbed farming) leave few fences and fewer fencerows, negatively impacting even those edge species which can flourish in agricultural areas (Ratti and Scott 1991).

With the virtual elimination of native habitats, species dependent on these habitats have declined or disappeared as well. Formerly abundant sharp-tailed grouse (*Tympanchus phasianellus*) occur only in highly fragmented, marginal, and disjunct populations (Kaiser 1961;

Burleigh 1972; Ratti and Scott 1991). The white-tailed jack rabbit (*Lepus townsendii*) and ferruginous hawk (*Buteo regalis*) have been nearly extirpated as breeding populations.

At the same time, new land uses offer habitats for a different suite of species (<u>Table 4</u>) [Edit as necessary]. Humans have intentionally introduced the gray partridge (*Perdix perdix*), ringnecked pheasant (*Phasianus colchicus*), and chukar (*Alectoris chukar*), species which generally fare well in agricultural landscapes. Grazing, agriculture, and accidents have introduced a variety of exotic plants, many of which are vigorous enough to earn the title "noxious weed" (<u>Table 5</u>) [Edit as necessary].

Table 4. Examples of changes in species composition: increasing and decreasing species since European-American settlement.

Dec	creasing	Increasing		
Common Name Scientific Name		Common Name	Scientific Name	
Sharp-tailed grouse	Pedioecetes phasianellus	Ring-necked pheasant	Phasianus colchicus	
Black-tailed jack rabbit	Lepus californicus	White-tailed jack rabbit	L. townsendii	
Mule deer	Odocoileus hemionus	White-tailed deer	O. virginianus	
Ferruginous hawk	Buteo regalis	European starling	Sturnus vulgaris	
Spotted frog	Rana pretiosa	Bullfrog	R. catesbeiana	

Table 5. Noxious weeds in the Columbia Cascade Ecoprovince, Washington, and their origin (Callihan and Miller 1994).

Common Name	Scientific Name	Origin
Field bindweed	Convolvulus arvensis	Eurasia
Scotchbroom	Cytisus scoparius	Europe
Buffalobur nightshade	Solanum rostratum	Native to the Great Plains of the U.S
Pepperweed whitetop	Cardaria draba	Europe
Common crupina	Crupina vulgaris	Eastern Mediterranean region
Jointed goatgrass	Aegilops cylindrica	Southern Europe and western Asia
Meadow hawkweed	Hieracium caespitosum	Europe
Orange hawkweed	Hieracium aurantiacum	Europe
Poison hemlock	Conium maculatum	Europe
Johnsongrass	Sorghum halepense	Mediterranean
White knapweed	Centaurea diffusa	Eurasia
Russian knapweed	Acroptilon repens	Southern Russia and Asia
Spotted knapweed	Centaurea bibersteinii	Europe
Purple loosestrife	Lythrum salicaria	Europe
Mat nardusgrass	Nardus stricta	Eastern Europe
Silverleaf nightshade	Solanum elaeagnifolium	Central United States
Puncturevine	Tribulus terrestris	Europe
Tansy ragwort	Senecio jacobaea	Eurasia
Rush skeletonweed	Chondrilla juncea	Eurasia
Wolf's milk	Euphorbia esula	Eurasia
Yellow star thistle	Centaurea solstitialis	Mediterranean and Asia
Canadian thistle	Cirsium arvense	Eurasia
Musk thistle	Carduus nutans	Eurasia
Scotch cottonthistle	Onopordum acanthium	Europe
Dalmatian toadflax	Linaria dalmatica	Mediterranean
Yellow toadflax	Linaria vulgaris	Europe

Conversion of agricultural lands to suburban homesites invites a second new suite of biodiversity onto the Ecoprovince. Suburbanization of agricultural lands does not necessarily favor native species. Rapid colonization by an exotic bullfrog (*Rana catesbeiana*) may compete with and/or eat native amphibians, including the sensitive spotted frog (*Rana pretiosa*). The

brown-headed cowbird (*Molothrus ater*) and European starling (*Sturnus vulgaris*) have taken advantage of the new habitats and moved into the area. The black-tailed jack rabbit (*Lepus californicus*) has largely displaced the white-tailed jack rabbit (Tisdale 1961; Johnson and Cassidy 1997).

Changes in biodiversity in the canyonlands follow a parallel track, though from slightly different causes. Due to steep slopes and infertile soils, the canyonlands have been used for grazing instead of farming (Tisdale 1986). Intense grazing and other disturbances have resulted in irreversible changes, with the native grasses being largely replaced by nonnative annual brome grasses and noxious weeds.

Breaking of the original perennial grass cover left the soil vulnerable to erosion by wind and water. Commercial farming practices exacerbated these problems. Summer fallow leaves the soils with poor surface protection during the winter; burning crop residues leave the soil with less organic binding material; and heavier, more powerful farming equipment pulverizes the soil, leaving it more vulnerable to wind and water erosion (Kaiser 1961).

Erosion measurements and control efforts began in the early 1930s. Soil loss by water erosion in the _____ subbasin [Fill in appropriate information] was most severe in the heavily farmed areas of ____ County, [Fill in appropriate information] where soil losses of _____ tons/acre/year [Fill in appropriate information] were mapped (Citation).

Intensification of agriculture has affected both water quantity and quality as well. Replacing perennial grasses with annual crops resulted in more overland flow and less infiltration, which translates at a watershed level to higher peak flows that subside more quickly than in the past. The result is more intense erosion and loss of perennial prairie streams.

Changes in vegetation and settlement pattern have changed the frequency, size, and pattern of the Ecoprovince's two major disturbances: fires and floods. European-American settlers used fire to clear land for settlement and grazing. Since then, forest fires have become less common because of fire suppression, human settlement, the presence of roads which act as fire breaks, and the conversion of grass and forests to cropland (Morgan *et al.* 1996). One result of the lower fire frequency has been increasing tree density on forested lands and encroachment of shrubs and trees into previously open areas. Consequently, when fires occur in forests they are more likely to result in mixed severity or stand-replacing events instead of the low severity fires of the past. Fires are still frequent in canyons, though today, fires give exotic annual grasses an edge over native species in burned areas.

Flooding on the major rivers has been curtailed in the region by large hydroelectric projects on the Columbia River. Changes in hydrology, such as drainage tiles placed under seasonally wet areas to allow agricultural production, removal of riparian vegetation, channeling of streams, and building in flood plains, contribute to more severe localized flood events during winter and spring.

3.3 Protection Status

The Northwest Habitat Institute relied on Washington State Gap Analysis data to determine how concentrations of species overlap with the occurrence of protected areas. Locations where species concentrations lie outside protected areas constitute a "gap" in the conservation protection scheme of the area. One limitation of the GAP analysis approach is the need for accurate information on the geographic distribution of each component species. The "GAP status" is the classification scheme or category that describes the relative degree of

management or protection of specific geographic areas for the purpose of maintaining biodiversity. The goal is to assign each mapped land unit with categories of management or protection status, ranging from 1 (highest protection for maintenance of biodiversity) to 4 (no or unknown amount of protection. Protection status categories are further defined below.

<u>Status 1 (High Protection)</u>: An area having permanent protection from conversion of natural land cover and a mandated management plan in operation to maintain a natural state within which disturbance events of natural type are allowed to proceed without interference or are mimicked through management. Wilderness areas garner this status. Approximately 12 percent of the Ecoprovince is within this category.

<u>Status 2 (Medium Protection)</u>: An area having permanent protection from conversion of natural land cover and a mandated management plan in operation to maintain a primarily natural state, but which may receive use or management practices that degrade the quality of the existing natural state. An estimated 3 percent of the lands within the Ecoprovince are in this category.

<u>Status 3 (Low Protection)</u>: An area having permanent protection from conversion of natural land cover for the majority of the area, but subjective to uses of either a broad, low intensity type or localized intense type. It also confers protection to federally listed endangered and threatened species throughout the area. Lands owned by WDFW within the Ecoprovince fall within medium and low protection status. Twenty-seven percent of the lands within the Ecoprovince are in this category.

<u>Status 4 (No or Unknown Protection)</u>: Lack of irrevocable easement or mandate to prevent conversion of natural habitat types to anthropogenic habitat types and allow for intensive use throughout the tract, or existence of such activity is unknown. This category includes the majority (58 percent) of the land base within the Ecoprovince.

The protection status and amount of land within each subbasin are described in <u>Table 6</u> and illustrated in <u>Figure 4</u>.

Table 6. Protection status and acres for the Columbia Cascade Ecoprovince, Washington (IBIS 2003).

Subbasin	Status 1: High Protection	Status 2: Medium Protection	Status 3: Low Protection	Status 4: No Protection	Total (Subbasin)
Entiat	25,130	3,926	221,978	47,329	298,363
Lake Chelan	277,480	63,069	195,607	63,769	599,925
Wenatchee	312,670	1,611	361,418	177,614	853,312
Methow	317,865	14,078	706,058	129,794	1,167,794
Okanogan	199,143	12,798	438,793	839,345	1,490,079
Columbia Upper Middle	0	109,523	312,766	1,185,451	1,607,739
Crab	0	70,861	215,073	2,873,120	3,159,053
Total (Ecoprovince)	1,132,287	275,866	2,451,692	5,316,420	9,176,265

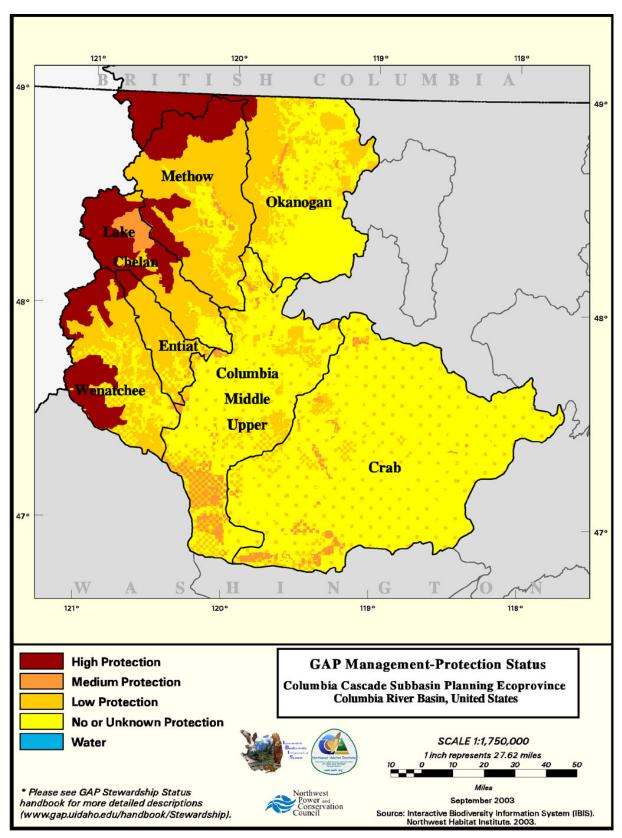


Figure 4. GAP management-protection status of lands within the Columbia Cascade Ecoprovince, Washington (IBIS 2003).

- 3.4 Ecoregion Conservation Assessment Priorities and Public Land Ownership The WDFW and The Nature Conservancy (TNC) have identified and prioritized critical wildlife habitats throughout eastern Washington using the Ecoregion Conservation Assessment (ECA) process. The primary distinction between ECA classes in the wildlife assessment is the amount of risk potential associated with those habitats. This relatively new "tool" will be used by Ecoprovince/subbasin planners, in conjunction with EDT and IBIS information to identify critical wildlife/fish habitats and needs throughout the entire Ecoprovince and to develop strategies to address Ecoprovince/subbasin limiting factors and management goals (for further discussion on ECA, see Appendix A). The Ecoregional Conservation Assessment classifications include:
 - > Class 1: Key habitats mostly under private ownership (high risk potential)
 - > Class 2: Key habitats on public lands (low to medium risk depending on ownership)
 - > Class 3: Unclassified/unspecified land elements (mainly agricultural lands)

An integral part of any land protection or prioritization process is to identify those lands already under public ownership and, thus, likely afforded some protection. The ECA analysis has been completed for the Upper Middle Mainstem Columbia River and Crab subbasins, but is not yet complete for the Columbia Cascade Ecoprovince (Figure 5).

4.0 Ecological Features

4.1 Vegetation

Ecoprovince rare plant information, wildlife habitat descriptions, and changes in habitat distribution, abundance and condition are summarized in the following sections. Landscape level vegetation information is derived from the Washington GAP Analysis Project (Cassidy 1997) and IBIS data (2003).

The eastern Cascade forests are bioregionally outstanding and are endangered (Ricketts *et al.* 1999:231). Vegetation is highly variable throughout the Ecoprovince and is influenced primarily by edaphic processes and disturbance regimes (Franklin and Dyrness 1973). Several ecotones exist, particularly along the Cascade crest where western Cascade forest types overlap with eastern Cascade forests (e.g., the Wenatchee National Forest in Washington has conifer species present on both sides of the Cascade) and along the lower timberline where forest species mix with shrub and shrubsteppe communities (Franklin and Dyrness 1973).

The natural vegetation of the region is a complex mosaic of shrublands, grasslands, and coniferous forests (Küchler 1966; Franklin and Dyrness 1973; Bailey 1995). The dominant forest type along the eastern slopes of the Cascade is ponderosa pine (*Pinus ponderosa*) (Franklin and Dyrness 1973). Within forested landscapes, species composition (forest type) varies along environmental gradients defined by physical factors such as temperature and moisture (DellaSala *et al.* 1996). Topographic-moisture gradients (e.g., from sheltered valleys to exposed ridges) and soil conditions further determine the distribution of vegetation types. Fire resistance among different communities varies considerably (Habeck and Mutch 1973).

4.1.1 Rare Plants

The Ecoprovince contains several rare plant occurrences and high-quality plant communities, the approximate locations of which are illustrated in <u>Figure 6</u>. An estimated 44 percent of the rare plant communities in the Ecoprovince are associated with upland forested habitats, 19 percent with shrub-steppe habitat, 15 percent with grassland habitat, 8 percent with riparian habitat, and 14 percent with wetland habitat. For a detailed list of known rare plant occurrences and high quality/rare plant communities in the Ecoprovince, see Appendix D.

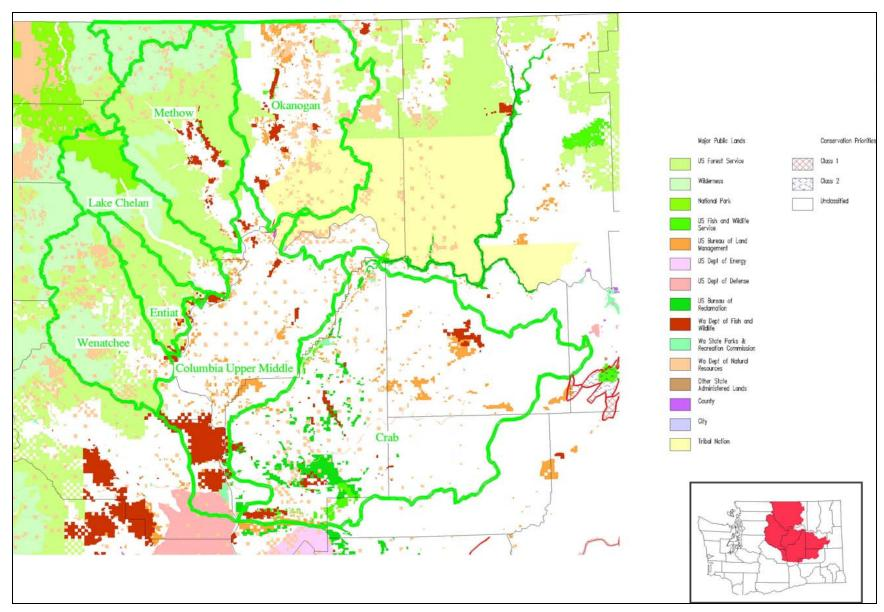


Figure 5. ECA and publicly owned lands in the Columbia Cascade Ecoprovince, Washington (ECA 2003).

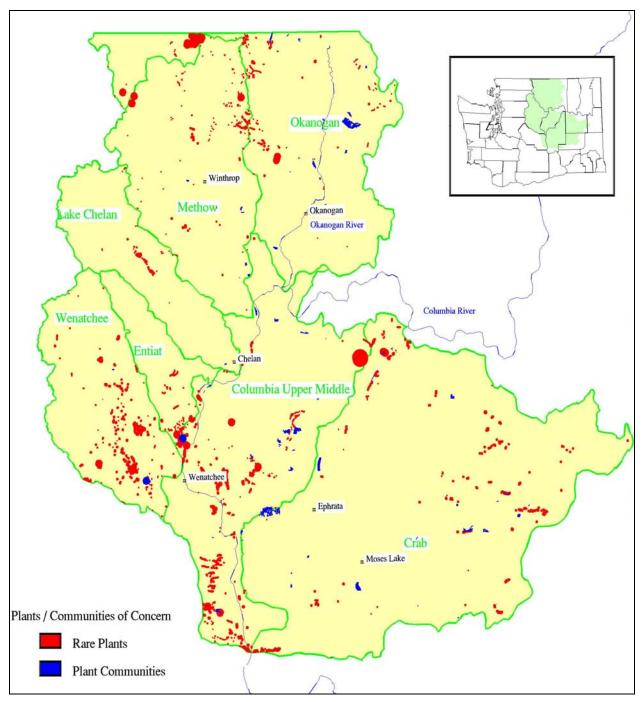


Figure 6. Rare plant/community occurrence in the Columbia Cascade Ecoprovince, Washington (WNHP 2003).

4.1.2 Wildlife Habitats

The Ecoprovince consists of seventeen wildlife habitat types, which are briefly described in Table 7. Detailed descriptions of these habitat types can be found in Appendix B. Historic and current wildlife habitat distribution is illustrated in Figure 7 and Figure 8.

Table 7. Wildlife habitat types within the Columbia Cascade Ecoprovince, Washington (IBIS 2003).

Habitat Type	Brief Description
Westside Lowlands Conifer- Hardwood Forest	One or more of the following are dominant: Douglas-fir, western hemlock, western redcedar (<i>Thuja plicata</i>), Sitka spruce (<i>Picea sitchensis</i>), red alder (<i>Alnus rubra</i>).
Montane Mixed Conifer Forest	Coniferous forest of mid-to upper montane sites with persistent snow pack; several species of conifer; understory typically shrubdominated.
Eastside (Interior) Mixed Conifer Forest	Coniferous forests and woodlands; Douglas-fir commonly present, up to eight other conifer species present; understory shrub and grass/forb layers typical; mid-montane.
Lodgepole Pine Forest and Woodlands	Lodgepole pine dominated woodlands and forests; understory various; mid- to high elevations.
Ponderosa Pine and Interior White Oak Forest and Woodland	Ponderosa pine dominated woodland or savannah, often with Douglas-fir; shrub, forb, or grass understory; lower elevation forest above steppe, shrub-steppe.
Upland Aspen Forest	Quaking aspen (<i>Populus tremuloides</i>) is the characteristic and dominant tree in this habitat.
Subalpine Parkland	Whitebark pine (<i>P. albicaulis</i>) is found primarily in the eastern Cascade Mountains, Okanogan Highlands, and Blue Mountains.
Alpine Grasslands and Shrublands	Grassland, dwarf-shrubland, or forb dominated, occasionally with patches of dwarfed trees.
Eastside (Interior) Grasslands	Dominated by short to medium height native bunchgrass with forbs, cryptogam crust.
Shrubsteppe	Sagebrush and/or bitterbrush dominated; bunchgrass understory with forbs, cryptogam crust.
Agriculture, Pasture, and Mixed Environs	Cropland, orchards, vineyards, nurseries, pastures, and grasslands modified by heavy grazing; associated structures.
Urban and Mixed Environs	High, medium, and low (10-29 percent impervious ground) density development.
Lakes, Rivers, Ponds, Reservoirs	Natural and human-made open water habitats.
Herbaceous Wetlands	Emergent herbaceous wetlands with grasses, sedges, bulrushes, or forbs; aquatic beds with pondweeds, pond lily, other aquatic plant species; sea level to upper montane.
Montane Coniferous Wetlands	Forest or woodland dominated by evergreen conifers; deciduous trees may be co-dominant; understory dominated by shrubs, forbs, or graminoids; mid- to upper montane.
Eastside (Interior) Riparian Wetlands	Shrublands, woodlands and forest, less commonly grasslands; often multi-layered canopy with shrubs, graminoids, forbs below.

4.1.2.1 Changes in Wildlife Habitats

Dramatic changes in wildlife habitat have occurred throughout the Ecoprovince since pre-European settlement (circa 1850). The most significant habitat change throughout the Ecoprovince is the loss of once abundant shrubsteppe habitat (<u>Figure 7</u> and <u>Figure 8</u>). Quantitative and distribution changes in all Ecoprovince wildlife habitat types are further described in <u>Table 8</u> and the maps illustrating these changes are included in <u>Appendix C</u>. The protection status of all Ecoprovince wildlife habitat types is shown in <u>Table 9</u>.

4.1.2.2 Focal Wildlife Habitats

4.1.2.2.1 Focal Wildlife Habitat Selection

To ensure that species dependent on given habitats remain viable, Haufler (2002) advocated comparing the current availability of the habitat against its historic availability. For more

information on historic and current focal wildlife habitat availability, see <u>Table 14</u> and <u>section 4.1.2.2.4</u>. According to Haufler, this "coarse filter" habitat assessment can be used to quickly evaluate the relative status of a given habitat and its suite of obligate species. To ensure that "nothing drops through the cracks," Haufler also advocated combining the coarse filter habitat analysis with a single species or "fine filter" analysis of one or more obligate species to further ensure that species viability for the suite of species is maintained. For a more detailed discussion of focal wildlife species selection and rationale, see <u>section 5.1</u>.

The following four key principles/assumptions were used to guide selection of focal habitats (see Figure 9 for an illustration of the focal habitat/species selection process):

- > Focal habitats were identified by WDFW at the Ecoprovince level and reviewed/modified at the subbasin level.
- > Focal habitats can be used to evaluate ecosystem health and establish management priorities at the Ecoprovince level (course filter).
- > Focal species/guilds can be used to represent focal habitats and to infer and/or measure response to changing habitat conditions at the subbasin level (fine filter).
- > Focal species/guilds were selected at the subbasin level.

To identify focal macro habitat types within the Ecoprovince, Ecoprovince planners used the assessment tools to develop a habitat selection matrix based on various criteria, including ecological, spatial, and cultural factors. As a result, subbasin planners selected four focal wildlife habitat types of the sixteen that occur within the Ecoprovince (<u>Table 10</u>). Ecoprovince focal habitats include ponderosa pine, shrubsteppe, and eastside (interior) riparian wetlands. For an illustration of where the focal wildlife habitat types occur in the Ecoprovince, see <u>Figure 10</u>.

4.1.2.2.2 Focal Habitat Selection Justification 4.1.2.2.2.1 Ponderosa Pine

The justification for Ponderosa pine as a focal habitat is the extensive loss and degradation of forests characteristic of this type, and the fact that several highly associated bird species have declining populations and are species of concern. Declines of ponderosa pine forest are among the most widespread and strongest declines among habitat types in an analysis of source habitats for terrestrial vertebrates in the Interior Columbia Basin (Wisdom *et al.* in press). In

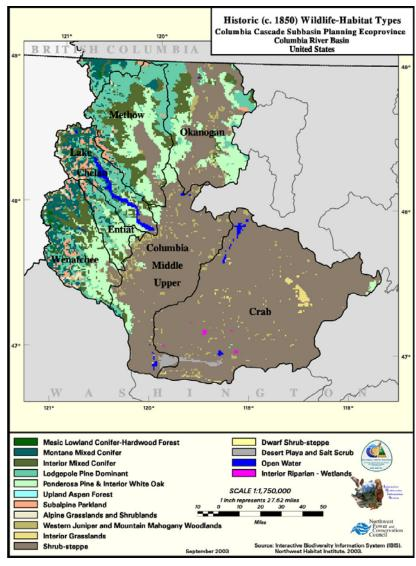


Figure 7. Historic wildlife habitat types of the Columbia Cascade Ecoprovince, Washington (IBIS 2003).

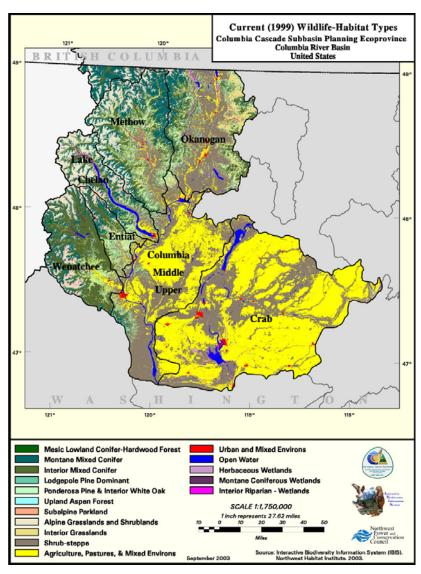


Figure 8. Current wildlife habitat types of the Columbia Cascade Ecoprovince, Washington (IBIS 2003).

Table 8. Changes in wildlife habitat types in the Columbia Cascade Ecoprovince, Washington, from circa 1850 (historic) to 1999 (current) (IBIS 2003).

Table 6. Chai	inges in whalle hai			Oldinbia C	0 7 0	0 0 0	CC, VVa		i, ii Oilii Ci				unent) (1012 500	S /s	000	~ v
Subbasin	Status	Westside Lowlands Conifer-Hardwood Forest	Montane Mixed Conifer Forest	Eastside (Interior) Mixed Conifer Forest	Lodgepole Pine Forest and Woodlands	Ponderosa Pine Forest and Woodlands	Upland Aspen Forest	Subalpine Parkland	Alpine Grasslands and Shrublands	Eastside (Interior) Grasslands	Shrubsteppe	Agriculture, Pastures, and Mixed Environs	Urban and Mixed Environs	Open Water - Lakes, Rivers, and Streams	Herbaceous	Montane Coniferous Wetlands	Eastside (Interior) Riparian-Wetlands
	Historic	0	21,475	38,530	81,319	124,412	0	12,653	1,331	7,014	5,229	0	0	0	0	0	0
Entiat	Current	0	53,049	58,771	4,929	62,160	0	15,414	22,446	36,905	36,353	6,214	171	1,031	0	855	50
	Change (acres)	0	31,574	20,241	-76,390	-62,252	0	2,761	21,115	29,891	31,124	6,214	171	1,031	0	855	50
	Change (percent)	0	60	34	-94	-50	0	18	94	81	86	100	100	100	0	100	100
	Historic	0	124,964	97,474	140,176	61,398	2,718	61,554	18,667	19,425	9,455	0	0	58,564	0	0	0
Lake Chelan	Current	0	106,147	108,858	5,545	45,773	84	16,748	180,491	26,525	48,064	18,020	1,991	36,205	74	984	4,396
Lano Gridian	Change (acres)	0	-18,817	11,384	-134,631	-15,625	-2,634	-44,806	161,824	7,100	38,609	18,020	1,991	-22,359	74	984	4,396
	Change (percent)	0	-15	10	-96	-25	-97	-73	90	27	80	100	100	-38	100	100	100
	Historic	11,506	200,452	175,441	116,612	212,425	741	63,649	20,419	28,459	9,160	0	0	1,483	0	0	0
Wenatchee	Current	1,362	151,327	397,818	3,447	54,770	0	35,398	106,902	31,988	25,436	26,937	1,782	8,218	0	7,854	41
Wenatonee	Change (acres)	-10,144	-49,125	222,377	-113,165	-157,655	-741	-28,251	86,483	3,529	16,276	26,937	1,782	6,735	0	7,854	41
	Change (percent)	-88	-25	56	-97	-74	-100	-44	81	11	64	100	100	82	0	100	100
	Historic	132	39,296	315,991	340,491	278,926	494	32,904	7,825	106,868	39,082	0	0	0	0	0	0
Methow	Current	0	303,125	239,768	2,813	148,922	4,533	17,741	191,843	68,775	151,685	24,650	1,261	4,297	234	5,600	2,523
	Change (acres)	-132	263,829	-76,223	-337,678	-130,004	4,039	-15,163	184,018	-38,093	112,603	24,650	1,261	4,297	234	5,600	2,523
	Change (percent)	-100	87	-24	-99	-47	89	-46	96	-36	74	100	100	100	100	100	100
	Historic	5,020	67,807	141,313	271,379	329,892	0	18,272	1,485	466,375	139,011	0	0	741	0	0	0
Okanogan	Current	0	190,660	236,300	2,635	135,674	11,079	7,542	60,670	147,219	578,231	74,338	4,341	19,569	10,912	5,882	5,008
Okanogan	Change (acres)	-5,020	122,853	94,987	-268,744	-194,218	11,079	-10,730	59,185	-319,156	439,220	74,338	4,341	18,828	10,912	5,882	5,008
	Change (percent)	-100	64	40	-99	-59	100	-59	98	-68	76	100	100	96	100	100	100
	Historic	0	2,051	16,244	9,148	97,458	0	241	0	117,065	1,241,382	0	0	7,166	0	0	0
Columbia	Current	0	11,045	21,049	750	53,815	30	1,188	306	12,764	760,605	692,984	8,084	41,682	2,102	313	1,000
Upper Middle	Change (acres)	0	8,994	4,805	-8,398	-43,643	30	947	306	-104,301	-480,777	692,984	8,084	34,516	2,102	313	1,000
	Change (percent)	0	81	23	-92	-45	100	80	100	-89	-39	100	100	83	100	100	100
	Historic	0	0	0	0	11,512	988	0	0	48,141	3,002,222	0	0	18,593	0	0	5,931
Crab	Current	0	0	0	0	4,606	0	0	0	2,159	1,008,920	2,009,053	22,352	80,950	22,986	3,507	4,501
Siab	Change (acres)	0	0	0	0	-6,906	-988	0	0	-45,982	-1,993,302	2,009,053	22,352	62,357	22,986	3,507	-1,430
	Change (percent)	0	0	0	0	-60	-100	0	0	-96	-66	100	100	77	100	100	-32
	Historic	16,658	456,045	784,993	959,125	1,116,023	4,941	189,273	49,727	793,347	4,445,541	0	0	86,547	0	0	5,931
Total	Current	1,362	815,353	1,062,564	20,119	505,720	15,726	94,031	562,658	326,335	2,609,294	2,852,196	39,982	191,952	36,308	24,995	17,519
I Jiai	Change (acres)	-15,296	359,308	277,571	-939,006	-610,303	10,785	-95,242	512,931	-467,012	-1,836,247	2,852,196	39,982	105,405	36,308	24,995	11,588
	Change (percent)	-92	44	26	-98	-55	69	-50	91	-59	-41	100	100	55	100	100	66

Table 9. Gap protection status of wildlife habitat types in the Columbia Cascade Ecoprovince, Washington (IBIS 2003).

Table 0. Cup	Proteotion status	1		, p = =				p ,		ton (ibio 2	/.						
Subbasin	GAP Status	Montane Mixed Conifer Forest	Interior Mixed Conifer Forest	Lodgepole Pine Forest	Ponderosa Pine Forest	Upland Aspen Forest	Subalpine Parkland	Alpine Grasslands and Shrublands	Interior Grasslands	Shrubsteppe	Agriculture, Pasture, and Mixed Environs	Urban and Mixed Environs	Lakes, Rivers, Ponds, and Reservoirs	Herbaceous Wetlands	Montane Coniferous Wetlands	Interior Riparian Wetlands	Total Acres
	High Protection	7,802	2,707	0	11	0	4,022	10,369	0	0	0	0	82	0	137	0	25,130
Fintint	Medium Protection	0	207	0	544	0	0	0	151	2,333	691	0	0	0	0	0	3,926
Entiat	Low Protection	43,746	53,284	5,867	43,243	0	11,669	11,938	32,163	17,078	2,098	0	185	3	687	17	221,978
	No Protection	7	6,246	585	12,004	0	12	41	8,394	13,585	5,047	172	682	23	454	77	47,329
	High Protection	53,113	49,589	4,448	7,557	504	12,249	131,308	9,845	2,452	0	0	3,814	0	1,113	1,488	277,480
Lake Chalen	Medium Protection	11,386	15,994	1,373	4,175	125	1,100	18,923	3,100	1,034	94	0	2,774	0	206	2,785	63,069
Lake Chelan	Low Protection	39,249	39,954	1,876	28,034	40	7,654	24,144	16,174	22,020	706	0	15,169	1	247	339	195,607
	No Protection	0	2,156	0	5,714	0	0	0	1,394	19,534	17,769	1,967	14,650	91	21	473	63,769
	High Protection	97,859	78,216	1,337	673	0	29,243	92,836	8,517	0	13	0	2,077	0	1,482	11	312,670
Wenatchee	Medium Protection	15	240	6	225	0	46	3	32	990	31	0	22	0	0	0	1,611
vvenatchee	Low Protection	44,286	235,841	1,942	24,632	0	5,673	13,602	18,437	6,537	4,322	0	831	10	4,336	4	361,418
	No Protection	7,107	74,933	1,009	26,390	0	1,052	2,388	11,410	16,703	26,337	1,740	5,226	30	3,116	125	177,614
	High Protection	131,719	29,547	2,334	5,154	1,529	15,373	120,519	8,502	42	413	0	888	0	1,844	0	317,865
Methow	Medium Protection	64	973	0	1,381	52	7	1,259	876	8,274	711	0	158	75	79	168	14,078
WELTIOW	Low Protection	158,266	193,934	6,519	119,447	9,714	9,594	67,596	62,988	65,683	8,006	5	548	30	3,294	433	706,058
	No Protection	29	3,987	3	13,846	358	19	6	4,362	73,655	22,870	1,208	2,876	632	2,311	3,632	129,794
	High Protection	118,057	12,209	538	107	692	8,027	54,693	446	668	90	0	520	19	3,060	17	199,143
Okanogan	Medium Protection	0	756	0	1,796	96	0	0	245	7,863	755	29	275	72	623	288	12,798
Okanogan	Low Protection	63,645	131,657	4,398	66,870	8,888	2,519	6,369	40,090	98,945	11,959	17	918	372	1,092	1,054	438,793
	No Protection	1,196	74,625	624	72,049	10,055	3	59	110,505	455,542	69,153	4,156	17,975	12,518	2,320	8,565	839,345
	High Protection	0	0	0	0	0	0	0	0	0	0	0	0	0	0	0	0
Columbia Upper Middle	Medium Protection	3,999	3,528	646	5,125	0	449	74	1,226	84,311	7,407	0	2,403	65	17	274	109,523
opper imagic	Low Protection	5,476	10,138	351	21,535	222	681	331	4,401	168,500	98,311	210	1,433	410	117	649	312,766
	No Protection	1,020	10,722	47	24,124	71	53	22	8,772	500,251	588,209	7,815	38,057	3,040	273	2,975	1,185,451
	High Protection	0	0	0	0	0	0	0	0	0	0	0	0	0	0	0	0
Crab	Medium Protection	0	6	0	22	0	0	0	0	52,173	8,271	180	5,636	3,264	0	1,310	70,861
Grab	Low Protection	0	0	0	459	0	0	0	317	102,477	102,651	982	4,683	2,329	172	1,005	215,073
	No Protection	0	9	0	4,166	0	0	0	2,810	836,870	1,899,221	20,850	72,917	23,038	3,320	9,920	2,873,120
	High Protection	408,550	172,269	8,658	13,502	2,725	68,914	409,725	27,309	3,163	516	0	7,382	19	7,635	1,516	1,132,287
Total	Medium Protection	15,464	21,698	2,025	13,247	273	1,602	20,259	5,630	104,806	9,689	29	5,631	213	925	3,515	205,005
lotai	Low Protection	354,668	664,808	20,953	303,759	18,864	37,790	123,981	174,251	378,763	125,401	233	19,083	826	9,775	2,497	2,236,620
	No Protection	9,359	172,669	2,268	154,127	10,484	1,139	2,516	144,836	1,079,269	729,385	17,059	79,466	16,334	8,495	15,848	2,443,301

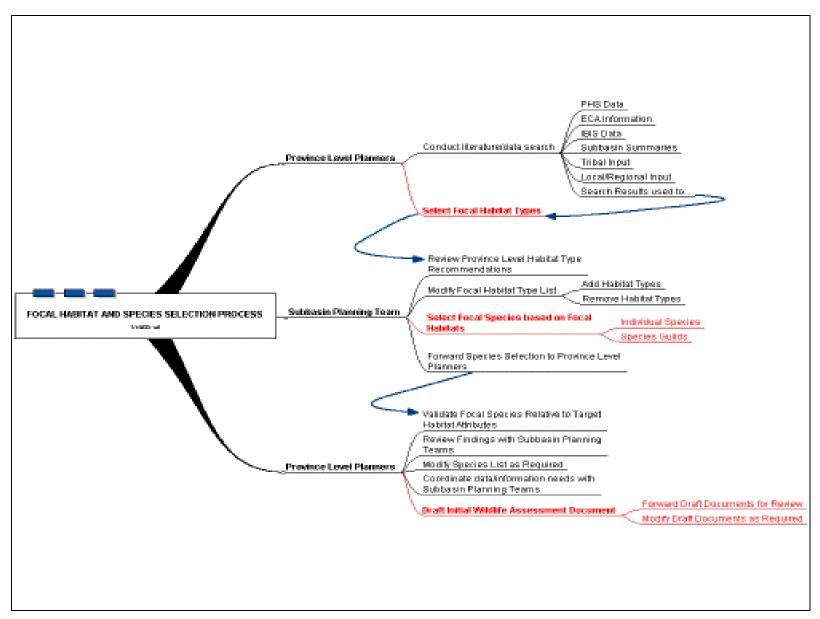


Figure 9. Focal habitat and species selection process summary.

Table 10. Focal habitat selection matrix for the Columbia Cascade Ecoprovince, Washington.

	Criteria									
Habitat Type	PHS Data	ECA Data	IBIS Data	Culturally Significant	Present in all Subbasins	Listed in Subbasin Summaries	Present in macro quantities ¹			
Ponderosa Pine	No	No	Yes	Yes	Yes	Yes	No			
Shrub-steppe	Yes	Yes	Yes	Yes	Yes	Yes	Yes			
Eastside (Interior) Riparian Wetlands	Yes	Yes	Yes	Yes	Yes	Yes	No			
Agriculture ²	No	No	Yes	No	Yes	Yes	No			

¹ Habitat types historically comprising more than five percent of the Province land base. This does not diminish the importance of various micro habitats.

addition to the overall loss of this forest type, two features, snags and old-forest conditions, have been diminished appreciably and resulted in declines of bird species highly associated with these conditions or features (Hillis *et al.* 2001).

4.1.2.2.2.2 Shrubsteppe

Shrubsteppe was selected as a focal habitat because changes in land use over the past century have resulted in the loss of over half of Washington's shrubsteppe habitat (Dobler *et al.* 1996). Shrubsteppe communities support a wide diversity of wildlife. The loss of once extensive shrubsteppe communities has reduced substantially the habitat available to a wide range of shrubsteppe-associated wildlife, including several birds found only in this community type (Quigley and Arbelbide 1997; Saab and Rich 1997). More than 100 bird species forage and nest in sagebrush communities, and at least four of them (sage grouse, sage thrasher, sage sparrow, and Brewer's sparrow) are obligates, or almost entirely dependent upon sagebrush (Braun *et al.* 1976). In a recent analysis of birds at risk within the interior Columbia Basin, the majority of species identified as of high management concern were shrubsteppe species (Vander Haegen *et al.* 1999). Moreover, over half these species have experienced long-term population declines according to the Breeding Bird Survey (Saab and Rich 1997).

4.1.2.2.2.3 Eastside (Interior) Riparian Wetlands

Riparian wetlands was selected as a focal habitat because its protection, compared to other habitat types, may yield the greatest gains for fish and wildlife while involving the least amount of area (Knutson and Naef 1997). Riparian habitat:

- > covers a relatively small area yet it supports a higher diversity and abundance of fish and wildlife than any other habitat;
- > provides important fish and wildlife breeding habitat, seasonal ranges, and movement corridors;
- > is highly vulnerable to alteration; and
- > has important social values, including water purification, flood control, recreation, and aesthetics.

4.1.2.2.2.4 Habitats of Concern 4.1.2.2.2.4.1 Agriculture

Agriculture is the dominant land use throughout the Ecoprovince and is a result of the conversion of other native wildlife habitat types. Therefore, this assessment treats

² Agriculture is not a focal habitat; it is a habitat of concern. Because agricultural habitat is a result of the conversion of other native wildlife habitat types, planners chose to discuss agricultural land use within the text rather than prioritizing it as a focal wildlife habitat type. Therefore, specific focal species were not selected to represent this habitat type.

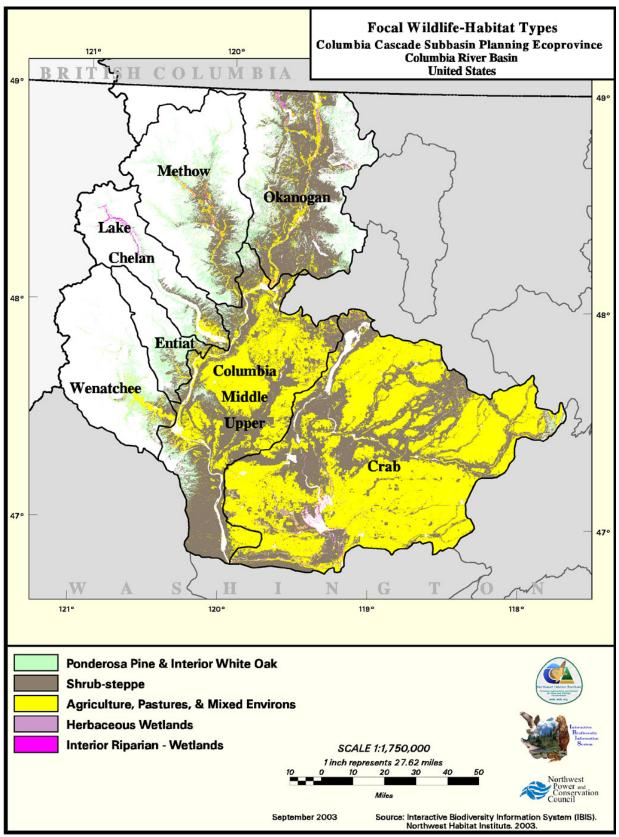


Figure 10. Focal wildlife habitat types of the Columbia Cascade Ecoprovince, Washington (IBIS 2003).

agriculture in that context rather than as a focal wildlife habitat.

4.1.2.2.2.4.2 Cliffs, Caves, and Talus Slopes

Cliffs, caves, and talus slopes are not a focal wildlife habitat type. Cliffs, caves, and talus slopes occur across numerous habitat types; therefore, specific focal species were not selected to represent this unique micro habitat type.

4.1.2.2.3 Protection Status of Focal Wildlife Habitats

The protection status of focal wildlife habitats is depicted in <u>Table 11</u> through <u>Table 13</u>. With the exception of CRP lands, which could be classified as having low protection status in some cases, agricultural lands have no protection. Therefore, the table for the agriculture habitat type was omitted. Approximately 5 percent of the remaining ponderosa pine habitat is in the high/medium protection category. Similarly, approximately 6.2 percent of the remaining shrubsteppe is in the high/medium protection class. An estimated 17.8 percent of riparian wetland habitat in the Columbia Cascade Ecoprovince is in the high/medium protection class. Clearly, the vast majority of these focal wildlife habitats has either low protection or no protection and is therefore subject to further degradation and/or conversion to other uses. Further habitat loss and/or degradation will negatively impact habitat dependant obligate wildlife species.

Table 11. Protection status of ponderosa pine habitat in the Columbia Cascade Ecoprovince, Washington (IBIS 2003).

	Status: Ponderosa Pine								
Subbasin	Status 1: High Protection	Status 2: Medium Protection	Status 3: Low Protection	Status 4: No Protection	Total (Subbasin)				
Entiat	11	544	43,243	12,004	55,802				
Lake Chelan	7,557	4,175	28,034	5,714	45,480				
Wenatchee	673	225	24,632	26,390	51,920				
Methow	5,154	1,381	119,447	13,846	139,828				
Okanogan	107	1,796	66,870	72,049	140,822				
Columbia Upper Middle	0	5,125	21,535	24,124	50,784				
Crab	0	22	459	4,166	4,647				
Total (Ecoprovince)	13,502	13,268	304,220	158,293	489,283				

Table 12. Protection status of shrubsteppe habitat in the Columbia Cascade Ecoprovince (IBIS 2003).

	Status: Shrubsteppe							
Subbasin	Status 1: High Protection	Status 2: Medium Protection	Status 3: Low Protection	Status 4: No Protection	Total (Subbasin)			
Entiat	0	2,333	17,078	13,585	32,996			
Lake Chelan	2,452	1,034	22,020	19,534	45,040			
Wenatchee	0	990	6,537	16,703	24,230			
Methow	42	8,274	65,683	73,655	147,654			
Okanogan	668	7,863	98,945	455,542	563,018			
Columbia Upper Middle	0	84,311	168,500	500,251	753,062			
Crab	0	52,173	102,477	836,870	991,520			
Total (Ecoprovince)	3,162	156,978	481,240	1,916,140	2,557,520			

Table 13. Protection status of Eastside (Interior) Riparian Wetland habitat in the Columbia Cascade Ecoprovince (IBIS 2003).

	Status: Eastside (Interior) Riparian Wetlands							
Subbasin	Status 1: High Protection	Status 2: Medium Protection	Status 3: Low Protection	Status 4: No Protection	Total (Subbasin)			
Entiat	0	0	17	77	94			
Lake Chelan	1,488	2,785	339	473	5,085			
Wenatchee	11	0	4	125	140			
Methow	0	168	433	3,632	4,233			
Okanogan	17	288	1,054	8,565	9,924			
Columbia Upper Middle	0	274	649	2,975	3,898			
Crab	0	1,310	1,005	9,920	12,235			
Total (Ecoprovince)	1,516	4,825	3,501	25,767	35,609			

4.1.2.2.4 Changes in Focal Wildlife Habitat Quantity and Distribution

Changes in focal habitat distribution at the Ecoprovince level are depicted in <u>Table 14</u>. Forest succession, logging, and development account for 55 percent of the total change (loss) in Ponderosa pine habitat (IBIS 2003). Similarly, agricultural conversion accounts for 41 percent of the total change (loss) in shrubsteppe habitat (IBIS 2003). Focal wildlife habitats at the subbasin level have experienced similar changes and are included in **\(\delta\text{bold}\)\) in <u>Table 8</u>**. Maps comparing changes for all historic habitats are located in <u>Appendix C</u>.

Table 14. Changes in focal wildlife habitats between circa 1850 (historic) and 1999 (current) in the Columbia Cascade Ecoprovince, Washington (IBIS 2003).

Focal Habitat Type	Historic Acres	Current Acres	Percent Change
Ponderosa pine	1,116,023	505,720	-55
Shrub-steppe	4,445,541	2,609,294	-41
Eastside (Interior) Riparian Wetlands	17,519	11,588	+66
Total	5,579,083	3,126,602	-30

The IBIS riparian habitat data are incomplete. Therefore, riparian wetlands are not well represented on IBIS maps. Accurate habitat type maps, especially those detailing wetland habitats, are needed to improve assessment quality and support management strategies and actions. Provincial wildlife managers, however, believe that significant physical and functional losses have occurred to these important riparian habitats from dam construction and inundation, agricultural development, and livestock grazing.

4.1.2.2.5 Focal Wildlife Habitat Descriptions

This section contains historic information, current conditions, and desired future/management conditions for each focal habitat. Historic status descriptions are derived primarily from Washington GAP data and, to a lesser extent, Daubenmire (1970), Daubenmire and Daubenmire (1968), IBIS (2003), and other contributors. The ponderosa pine, shrubsteppe, and interior grassland focal wildlife habitat types have been subdivided into vegetation zones where possible. Riparian habitats were not subdivided due to minimal information pertaining to those habitats within this Ecoprovince.

The purpose of delineating vegetation zones within broader course filter habitat types is to use vegetation zones as a *fine filter* assessment tool in order to:

aid subbasin planners in identifying and prioritizing critical habitat protection and restoration needs, and be develop strategies to protect and enhance wildlife populations within the Ecoprovince. For example, general Ecoprovince/subbasin strategies, goals, and objectives could be developed, in part, based on focal habitats. These strategies, goals, and objectives could be further refined, and/or areas needing protection and enhancement could be identified and prioritized by comparing the overlap between vegetation zones, ecoregion conservation assessment data (ECA), EDT, IBIS, and local level input.

4.1.2.2.5.1 Ponderosa pine 4.1.2.2.5.1.1 Historic

Prior to European settlement, a wide variety of disturbances characterized the Ecoprovince, ranging from frequent small-scale and localized events such as treefall gaps to rare, large-scale events such as stand-replacing fires and epizootic outbreaks (DellaSala et al. 1995, 1996). Such disturbances resulted in a dynamic equilibrium between patch creation and loss (Everett et al. 1994). This active disturbance regime has resulted in a larger proportion of younger seral stages than in areas west of the Cascade Mountains (Heil 1992). However, the low-elevation forests, which experienced frequent low-intensity fires, were predominantly (up to 90 percent) old growth ponderosa pine (Henjum et al. 1994). In general, forest ecosystems in this region are adapted to more frequent fire disturbances than mesic westside forests. Fire cycles range from periodic (5-15 years) surface fires in dry and warm ponderosa pine and Douglas-fir types, to infrequent (more than 100 years and up to 900+ years) stand-replacement crown fires (greater than 100 km²) in mesic and cool western redcedar (*Thuja plicata*), western hemlock, and cedar/spruce forest types (Agee 1993:13). Such disturbances played a crucial role in maintaining inland forest structure, species composition, and ecosystem processes (e.g., species interactions, epizootics, plant species adaptations to fire, nutrient cycling, succession; DellaSala et al. 1995, 1996). A new anthropogenic regional landscape mosaic has now replaced this dynamic equilibrium that was once maintained by natural forces. Logging and fire suppression have shifted disturbance regimes and landscape dynamics to less frequent and more intense fires, and frequent and large-scale anthropogenic disturbances have disrupted natural processes and led to declines in various ecosystem types and species (Henjum et al. 1994; DellaSala et al. 1996).

Changes in the distribution of ponderosa pine habitat from circa 1850 (historic) to 1999 (current) are illustrated in <u>Figure 11</u> and <u>Figure 12</u>.

4.1.2.2.5.1.2 Current

General: The ponderosa pine zone covers 3.7 million acres in Washington and is one of the most widespread zones of the western states. This dry forest zone between unforested steppe and higher-elevation, closed forests corresponds to Merriam's Arid Transition zone.

The forests of eastern Washington have experienced dramatic changes in the past 50 years (Henjum *et al.* 1994 in Ricketts *et al.* 1999; DellaSala *et al.* 1995, 1996 in Ricketts *et al.* 1999). A new anthropogenic regional landscape mosaic has now replaced the dynamic equilibrium that was once maintained by natural forces. Logging and fire suppression have shifted disturbance regimes and landscape dynamics to less frequent and more intense fires, and frequent and large-scale anthropogenic disturbances have disrupted natural processes and led to declines in various ecosystem types and species (Henjum *et al.* 1994 in Ricketts *et al.* 1999; DellaSala *et al.* 1996 in Ricketts *et al.* 1999).

Ponderosa pine has many fire resistant characteristics. Seedlings and saplings are often able to withstand fire. Pole-sized and larger trees are protected from the high temperatures of fire by thick, insulative bark, and meristems are protected by the surrounding needles and bud scales.

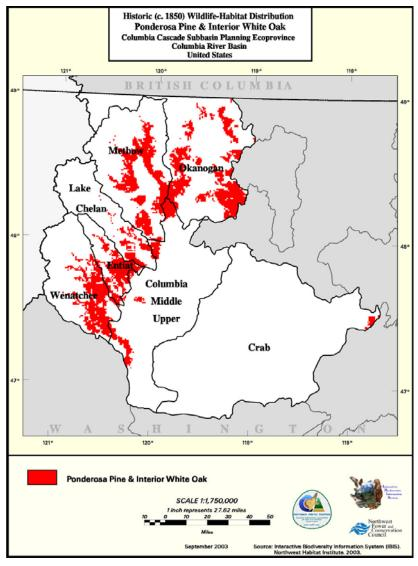


Figure 11. Historic ponderosa pine distribution in the Columbia Cascade Ecoprovince, Washington (IBIS 2003).

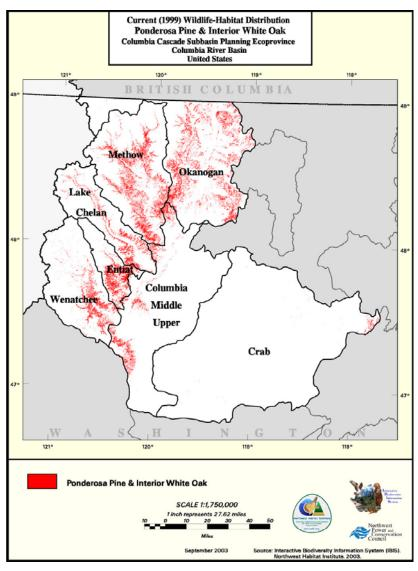


Figure 12. Current ponderosa pine distribution in the Columbia Cascade Ecoprovince, Washington (IBIS 2003).

Other aspects of the pine's growth patterns help in temperature resistance. Lower branches fall off the trunk of the tree, and fire caused by the fuels in the understory will usually not reach the upper branches. Ponderosa pine is more vulnerable to fire at more mesic sites where other conifers such as Douglas fir (*Pseudotsuga menziesii*) and grand fir (*Abies grandis*) form dense understories that can carry fire upward to the overstory. Ponderosa pine seedlings germinate more rapidly when a fire has cleared the grass and the forest floor of litter, leaving only mineral rich soil.

Old-growth stands of ponderosa pine have been harvested, and fire suppression and encroachment of other species has resulted in denser thickets of fir-dominated forest where ponderosa pine used to occur. Estimates of the extent of alteration vary. Estimates are that 75 to 90 percent of remaining patches in the region are too small (less than 0.15 mi²) to conserve late seral/old growth dependent species or processes (Henjum *et al.* 1994 in Ricketts *et al.* 1999). Fire suppression has lead to a buildup of fuels that, in turn, increase the likelihood of stand-replacing fires. Heavy grazing, in contrast to fire, removes the grass cover and tends to favor shrub and conifer species. Fire suppression combined with grazing creates conditions that support cloning of oak and invasion by conifers.

Fragmentation has been extensive in the region, particularly in the southern portion because of agriculture and clearcut logging (Henjum *et al.* 1994 in Ricketts *et al.* 1999). Few blocks greater than 8 mi² remain. Habitat for white-headed woodpecker, a species dependent on late-seral ponderosa pine forest, has declined by at least 60 percent from historical to current periods, and been completely eliminated in at least 40 percent of the watersheds within the Interior Columbia Basin (Wisdom *et al.* in press).

Ponderosa pine is shade intolerant and grows most rapidly in near full sunlight (Franklin and Dyrness 1973). Logging is usually done by a selection-cut method. Older trees are taken first, leaving younger, more vigorous trees as growing stock. This effectively regresses succession to earlier seral stages and eliminates climax, or old growth, conditions. Logging also impacts understory species by machine trampling or burial by slash. Clearcutting generally results in dominance by understory species present before logging, with invading species playing only a minor role in post logging succession.

Currently, much of this habitat has a younger tree cohort of more shade-tolerant species that gives the habitat a more closed, multi-layered canopy. For example, this habitat includes previously natural fire-maintained stands in which grand fir can eventually become the canopy dominant. Large late-seral ponderosa pine, Douglas-fir, and Oregon white oak are harvested in much of this habitat. Under most management regimes, typical tree size decreases and tree density increases in this habitat. Ponderosa pine-Oregon white oak habitat is now denser than in the past and may contain more shrubs than in pre-settlement habitats. In some areas, new woodlands have been created by patchy tree establishment at the forest-steppe boundary.

The ponderosa pine zone generally lies between 2,000 and 5,000 feet, but its occurrence at any particular location is strongly influenced by aspect and soil type (Cassidy 1997). In some places, the change from steppe to closed forest occurs without the transitional ponderosa pine zone, for example, at locations along the east slopes of the north and central Cascade. More commonly, the aspect dependence of this zone creates a complex inter-digitization between the steppe and ponderosa pine stands, so that disjunct steep zone fragments occur on south-facing slopes deep within forest while ponderosa pine woodlands reach well into the steppe along drainages and north slopes.

Draft 28

A similar process occurs between the ponderosa pine zone and the higher-elevation closed forest zones. Also common are mosaics created by soil type in which ponderosa pine stands on coarse-textured soil are interspersed with steppe communities on finer soil. Because of variations in complexity of soil types and topography, the ponderosa pine belt in Washington varies from a discontinuous zone, especially in the northeast Cascade and east central Cascade, to a broad, relatively unbroken transition zone above steppe, as in northeastern Washington and along the southeast Cascade slopes (Figure 13).

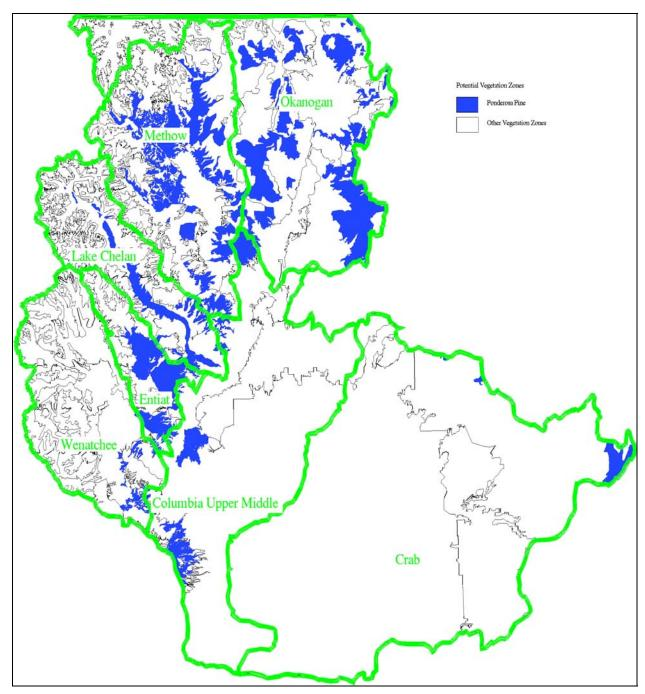


Figure 13. Historic (potential) ponderosa pine vegetation zone in the Columbia Cascade Ecoprovince, Washington (Cassidy 1997).

Draft 29

[Note that there is an error in the mapping coverage of Lake Chelan, i.e., the lake is displayed as ponderosa pine rather than open water. We hope to have this corrected for the final draft]

Climax Vegetation:

Ponderosa pine forms climax stands that border grasslands and is also a common member in many other forested communities (Steele *et al.* 1981). Ponderosa pine is a drought tolerant tree that usually occupies the transition zone between grassland and forest. Climax stands are characteristically warm and dry, and occupy lower elevations throughout their range. Key understory associates in climax stands typically include grasses such as bluebunch wheatgrass (*Pseudoroegneria spicata*) and Idaho fescue (*Festuca idahoensis*), and shrubs such as bitterbrush (*Purshia tridentata*) and common snowberry (*Symphoricarpus albus*). Ponderosa pine associations can be separated into three shrub-dominated and three grass-dominated habitat types.

Successional and climax tree communities are inseparable in this zone because frequent disturbance by fire is necessary for the maintenance of open woodlands and savanna. The high fire frequency maintains an arrested seral stage in which the major seral tree, ponderosa pine, is the "climax" dominant because other trees are unable to reach maturity. The ponderosa pine zone is most narrowly defined as the zone in which ponderosa pine is virtually the only tree. Our more broadly defined zone encompassed most warm, open-canopy forest between steppe and closed forest, thus it includes stands where other trees, particularly Douglas-fir, may be codominant with ponderosa pine.

Throughout most of the zone, ponderosa pine is the sole dominant in all successional stages. At the upper elevation limits of the zone, on north-facing slopes, in locally mesic sites, or after long-term fire suppression, other tree species (Douglas-fir, grand fir, western larch, lodgepole pine, western juniper, or Garry oak) may occur. At the upper-elevation limits of the zone, in areas where the ponderosa pine belt is highly discontinuous, and in cooler parts on the zone, Douglas-fir, and occasionally western larch, lodgepole pine, and grand fir become increasingly significant. In Yakima and Klickitat Counties, Garry oak may be present, especially in drainages. Lodgepole pine is common in the northeast Cascade and northeastern Washington.

The major defining structural feature of this zone is open-canopy forest or a patchy mix of open forest, closed forest, and meadows. On flat terrain, trees may be evenly spaced. On hilly terrain, the more common pattern is a mix of dry meadows and hillsides, tree clumps, closed forest in sheltered canyons and north-facing slopes, shrub patches, open forest with an understory of grass and open forest with an understory of shrubs. Without fire suppression, the common belief is that the forest would be less heterogeneous and more savanna-like with larger, more widely spaced trees and fewer shrubs (but see Daubenmire and Daubenmire 1968 for a dissenting opinion). Natural fire frequency is very high, with cool ground fires believed to normally occur at 8 to 20 year intervals by one estimate and 5 to 30 year intervals by another. Ponderosa pine trees are killed by fire when young, but older trees survive cool ground fires. Fire suppression favors the replacement of the fire-resistant ponderosa pine by the less tolerant Douglas-fir and grand fir.

Understory associations are broadly differentiable into a mesic shrub group and a xeric grass/shrub group. Soil type appears to be the major determining factor separating these groups.

Draft 30

The mesic shrub group usually occurs on deeper, heavier-textured, more fertile soils than the xeric grass/shrub group. Understories of the mesic shrub associations are usually dominated by snowberry or ninebark. The snowberry association is widespread. The ninebark association, the most mesic of the ponderosa pine associations, is rare outside of northeastern Washington. Where it occurs outside of the northeast (and perhaps in the northeast as well), it appears to be a seral association of the Douglas-fir zone.

The xeric grass/shrub associations usually occur on stony, coarse-textured or rocky soils. They have an understory dominated by bluebunch wheatgrass, Idaho fescue, needle and thread grass, bitterbrush, or combinations of these species. Bluebunch wheatgrass and Idaho fescue associations are common throughout Washington. Needle and thread grass associations occur on sandy soils. The bitterbrush association, which has a shrub layer dominated by bitterbrush over a xeric grass layer, is most common along the east slope of the Cascade.

Disturbance:

Heavy grazing of ponderosa pine stands in the mesic shrub habitat type tends to lead to swards of Canada bluegrass (*Poa pratensis*) and Kentucky bluegrass (*Poa compressa*). Heavy grazing of the xeric grass/shrub habitat types tends to lead to replacement of native understory species by introduced annuals, especially cheatgrass (*Bromus tectorum*). Four exotic *Centaurea* species are spreading rapidly through the ponderosa pine zone and threatening to replace cheatgrass as the dominant increaser after grazing. Dense cheatgrass stands eventually change the fire regime of these stands resulting often in stand replacing, catastrophic fires.

Along with anthropogenic disturbances and weed infestations, diseases and insects impact and define ponderosa pine sites. Parasites, root diseases, rusts, trunk decays, and needle and twig blights cause significant damage. Dwarf mistletoe causes the most damage. A major root disease of pine is caused by white stringy root rot (Fomes annosus) and is often found in concert with bark beetle infestations. Western gall rust (Endocronartium harknessii), limb rust (Peridermium filamentosum), and comandra blister rust (Cronartium comandrae) cause damage only in localized areas. Various silvicultural treatments can minimize damage caused by dwarf mistletoe. Clearcutting is used only if regeneration is not a problem. The pruning of branches and witches brooms, fertilization, watering, and the planting of nonsusceptible species also aid in combating dwarf mistletoe (Hawksworth et al. 1988 in Howard 2001).

Similarly, approximately 200 insect species may impact ponderosa pine from its cone stage to maturity (Schmid 1988 in Howard 2001). The effects of insect damage are decreased seed and seedling production, reforestation failures or delays, and reduction of potential timber productivity (Schmid 1988 in Howard 2001). Several insect species destroy seeds before they germinate, the most damaging being the ponderosa pine cone beetle (Conophthorus ponderosae) and the pine seed chalcid (Megastigmus albifrons). Seedlings and saplings are deformed by tip moths (Rhyacionia bushnelli), shoot borers (Eucosma sonomana), and budworms (Choristoneura lambertiana). Two major lepidopteran pests, the pine butterfly (Neophasia menapia) and Pandora moth (Coloradia pandora), severely defoliate their hosts causing growth reductions. Extensive mortality in defoliated stands usually results from simultaneous infestations by bark beetles. Bark beetles, primarily of the genus Dendroctonus and Ips, kill thousands of pines annually and are the major mortality factor in commercial saw timber stands (Schmid 1988 in Howard 2001).

Edaphic and other special communities:

<u>Wetlands</u>: Quaking aspen stands occur on moist sites, riparian areas, and deep rich soils. Black cottonwood occurs along rivers and on gravel terraces. <u>Topographic and topoedaphic</u>: In cooler

sites on northern slopes or on other favorable microsites, closed-canopy Douglas-fir-dominated communities may form. Steppe communities similar to those in adjacent steppe zones often occur in patches among ponderosa pine woodlands. An apparently unique steppe-like Idaho fescue/Wyeth buckwheat (*Festuca idahoensis/Eriogonum heracleoides*) association occurs in a matrix with ponderosa pine woodlands in the Okanogan Highlands.

Land Use and Land Cover:

Development - 2.24 percent (High-density - 0.71 percent; Mid-density - 1.05 percent; Low-density - 0.35 percent; Mixed/unknown density - 0.13 percent).

Agriculture - 9.70 percent (Irrigated - 1.92 percent; Non-irrigated - 0.89 percent; Mixed unknown irrigation status - 6.88 percent). Pastures, grain fields and orchards along the larger rivers are probably the major crop types. Most fields are relatively small compared to the agricultural fields in the Columbia Basin.

Open water wetlands - 3.76 percent (Open water - 3.23 percent; Marsh - 0.03 percent; Riparian - 0.50 percent). The disproportionately high open water cover is due to the presence of several large rivers that flow through the zone, notably sections of the Columbia River. Numerous small lakes and marshes occur scattered through the zone.

Non-forested - 20.84 percent (Grassland - 5.08 percent; Shrub savanna - 4.99 percent; Shrubland- 5.07 percent; Tree savanna - 1.47 percent; Unknown mixed type - 4.22 percent. Alternately: Created by fire or logging disturbance - 7.19 percent; Apparently natural meadows and steppe vegetation - 0.75 percent; Unknown disturbance status - 12.90 percent).

Hardwood forest - 0.15 percent. These are primarily Garry oak stands near the oak zone. Other hardwoods may also form small stands, usually along drainages.

Mixed hardwood/conifer forest - 0.95 percent. These are usually conifers and hardwoods along drainages. Conifer species include ponderosa pine, Douglas-fir, and lodgepole pine. Typical hardwoods are quaking aspen, black cottonwood, and willows. Garry oak is common along the southeast Cascade.

Conifer forest – 62.31 percent (Open-canopy – 52.40 percent; Closed-canopy – 9.30 percent; Mixed/unknown canopy closure - 0.62 percent). Open-canopy conifer forest, the defining feature of this zone, covers slightly more than half the area of the zone. Open-canopy forests are dominated by ponderosa pine over most of the zone. At the higher-elevations and in northern parts of the zone, Douglas-fir may be codominant or dominant. Closed-canopy forests are usually a mix of Douglas-fir and ponderosa pine, with lesser amounts of western larch and lodgepole pine.

Conservation Status of the Ponderosa Pine Vegetation Zone (Cassidy 1997): Conservation Status I - The largest blocks of land in this category within the Ecoprovince are the Lake Chelan-Sawtooth Wilderness, and Pasayten Wilderness. Small fragments lie in the Glacier Peak Wilderness and William O. Douglas Wilderness.

Conservation Status 2 - The major lands in this category are the Lake Chelan National Recreation Area (Chelan County), L.T. Murray Wildlife Area (Kittitas County), Quilomene Wildlife Area (Kittitas County), Colockum Wildlife Area (Kittitas County), and Sinlahekin Wildlife Area (Okanogan County). Small pieces of the zone occur in the Methow Wildlife Area (Okanogan County), and Entiat and Swakane Wildlife Areas (Chelan County).

Conservation Status 3 - The largest blocks of land in this category are in the Wenatchee, Okanogan, and Colville National Forests. The WDNR owns lands which form moderately large contiguous areas in Okanogan County in addition to regularly spaced section blocks throughout the zone. Several of the Status 2 WDFW lands (especially the Oak Creek, Quilomene, and Colockum Wildlife Areas) are composed of section blocks in a checkerboard pattern with WDNR and National Forest sections.

Conservation Status 4 - About two-thirds of Status 4 lands are privately owned and about one-third is on Indian Reservations.

The following intact blocks of late seral/old growth habitat were identified in Ricketts *et al.* 1999:232 [Please edit if these areas are not in the Ecoprovince]:

- Gearhart Mt. Wilderness and surrounding intact forest areas
- Oak Creek Washington State Recreation Area central Washington
- Lake Murry Washington State Recreation Area central Washington
- Indian Heaven Wilderness Area, Gifford Pinchot National Forest south-central Washington
- Mt. Adams Wilderness Area, Gifford Pinchot National Forest south-central Washington
- William O. Douglas Wilderness Area, Wenatchee National Forest central Washington
- Norse Peak Wilderness Area, Wenatchee National Forest central Washington

Land Management Considerations (Cassidy 1997):

The oak and ponderosa pine zones, the major transition zones between steppe and closed forest in Washington, are the east-side forest zones with the poorest protection status. Both zones have similarly low percentages of their area (3 to 4 percent) on Status 1 and 2 lands, but the ponderosa pine zone is better represented on Status 3 lands, which allows more flexibility for future land management options. Both zones present some similar problems in biodiversity management. Both tend to be intermingled in a complex pattern with steppe and higher-elevation closed forest and support species that depend on the interface between steppe and forest, so management policies in neighboring higher- and lower-elevation zones have a greater effect on these zones than on most zones. Because frequent fire is important in maintaining the pine woodlands and savanna that characterize this zone, biodiversity management of the zone must also consider the problem of fire management where houses and farms are scattered within dry woodlands.

The pattern of land ownership of the ponderosa pine zone varies considerably across the State. In the Northeast Cascade and East Central Cascade regions, where the ponderosa pine zone is a broken string of large patches, Conservation Status 3 lands are the rule. These Status 3 lands are mostly formed from blocks of the Okanogan or Wenatchee National Forests or blocks of WDNR land. Status 2 lands are either Wildlife Areas or the lowest elevations of Wilderness and National Recreation Areas. Uphill, in the Douglas-fir zone, Status 3 lands, mostly National Forest, are even more predominant. Downhill, in the three-tip sage or central arid steppe zone, most land is privately owned except for a few places where Wildlife Areas form a narrow buffer between ponderosa pine forests and private lands.

In the Northeast and Okanogan Highlands regions, the ponderosa pine zone is broader and more continuous than elsewhere in the State. Status 4 lands are the rule. The Colville Tribe owns much of the zone in southern Okanogan County. Private lands, occupying most of the remainder, are interspersed with regularly-spaced WDNR section blocks. The lower elevations of the Colville and Okanogan National Forests lie on this zone in northern Okanogan County. Status 2 lands in these regions are scattered.

Management strategies for the ponderosa pine zone in these regions must consider the needs of private and tribal landowners and the management of higher-elevation forest zones. Potential improvement of biodiversity protection on public lands in this zone depends primarily on management policies of the National Forests and the WDNR, but the relative influence of those owners varies across the zone. National Forests are most prominent in the northeast Cascade and east central Cascade. This zone is also a large component of the major east-side Tribal lands (the Yakama and Colville Indian Reservations), and the management policies of these tribes will greatly influence biodiversity protection of the zone.

Status and Trends:

Quigley and Arbelbide (1997) concluded that the interior ponderosa pine habitat type is significantly less in extent than pre-1900 and that the Oregon white oak habitat type is greater in extent than pre-1900. They included much of this habitat in their dry forest potential vegetation group, which they concluded has departed from natural succession and disturbance conditions. The greatest structural change in this habitat is the reduced extent of the late-seral, single-layer condition. This habitat is generally degraded because of increased exotic plants and decreased native bunchgrasses. One third of Pacific Northwest Oregon white oak, ponderosa pine, and dry Douglas-fir or grand fir community types listed in the National Vegetation Classification are considered imperiled or critically imperiled.

[Any data to add such as percent canopy closure, no. and size of snags, tree density?]

4.1.2.2.5.1.3 Desired Future Condition

Recognizing that extant ponderosa pine habitat within the Ecoprovince currently covers a wide range of seral conditions, Ecoprovince planners identified three general ecological/management conditions that, if met, will provide suitable habitat for multiple wildlife species at the Ecoprovince scale within the ponderosa pine habitat type (Appendix E, <u>Table 29</u>). These ecological conditions correspond to life requisites represented by a species' assemblage that includes white-headed woodpecker (*Picoides albolarvatus*), flammulated owl (*Otus flammeolus*), pygmy nuthatch (*Sitta pygmaea*), and gray flycatcher (*Empidonax wrightii*). Species information (life requisites, distribution, status and trends) is included in <u>Appendix F</u>. These species may also serve as a performance measure to monitor and evaluate the results of implementing future management strategies and actions.

Ecoprovince wildlife/land managers will review the conditions described below to plan and, where appropriate, guide future enhancement/protection actions on ponderosa pine habitats. Specific desired future conditions, however, are identified and developed within the context of individual management plans at the subbasin level.

Condition 1a – mature ponderosa pine forest: The white-headed woodpecker represents species that require/prefer large patches (>350 acres) of open mature/old growth ponderosa pine stands with canopy closures between 10 - 50 percent and snags (a partially collapsed, dead tree) and stumps for nesting (nesting stumps and snags > 31 inches DBH). Abundant white-headed woodpecker populations can be present on burned or cut forest with residual large diameter live and dead trees and understory vegetation that is usually very sparse. Openness however, is not as important as the presence of mature or veteran cone producing pines within a stand (Milne and Hejl 1989).

<u>Condition 1b</u> – mature ponderosa pine forest: The pygmy nuthatch represents species that require heterogeneous stands of ponderosa pine with a mixture of well-spaced, old pines and vigorous trees of intermediate age and those species that depend on snags for nesting and

roosting, high canopy density, and large diameter (greater than 18 inches DBH) trees characteristic of mature undisturbed forests. Connectivity between suitable habitats is important for species, such as pygmy nuthatch, whose movement and dispersal patterns are limited to their natal territories.

<u>Condition 2</u> – multiple-canopy ponderosa pine mosaic: Flammulated owls represent wildlife species that occupy ponderosa pine sites that are comprised of multiple-canopy, mature ponderosa pine stands or mixed ponderosa pine/Douglas-fir forest interspersed with grassy openings and dense thickets. Flammulated owls nest in habitat types with low to intermediate canopy closure (Zeiner *et al.* 1990), two layered canopies, tree density of 508 trees/acre (9-foot spacing), basal area of 250 ft.²/acre (McCallum 1994), and snags >20 inches DBH 3-39 ft. tall (Zeiner *et al.* 1990). Food requirements are met by the presence of at least one snag >12 inches DBH/10 acres and 8 trees/acre > 21 inches DBH.

[Please clarify whether gray flycatcher is an appropriate indicator species for ponderosa pine habitat (see the following):

"Breeding: Arid woodland and brushy areas (AOU 1998). Most commonly associated with pinyon-juniper woodland. In western Great Basin, nests in tall big sagebrush shrublands (Ryser 1985). Less frequently found in open ponderosa pine or pine-oak woodland. Usually builds nest in fork or branch of a shrub or juniper (Ehrlich et al. 1988). Non-Breeding: In migration and winter also in arid scrub, riparian woodland, and mesquite (AOU 1998). See also Sterling (1999).

Threats: Would be vulnerable to land clearing, but generally found in very arid environments that are not usually converted to agriculture (USFS 1994). Clearing of pinyon-juniper for mining of coal and oil shale deposits or in favor of grassland for livestock grazing, or widespread harvesting of pinyon-juniper could be detrimental (O'Meara et al. 1981 in Sterling 1999). Chipmunks and jays have been observed destroying nests. Other mortality factors unknown.

Restoration Potential: Still a common species in appropriate habitat. Preferred habitat is widespread. Would likely respond positively to restoration of pinyon-juniper and tall sagebrush habitats."]

[To be further developed after input from larger wildlife work group]

4.1.2.2.5.2 Shrubsteppe 4.1.2.2.5.2.1 Historic

Shrubsteppe occurred primarily in the eastern areas of the Ecoprovince and included three shrub-dominated steppe vegetation zones: three-tipped sage, central arid, and big sage/fescue (Cassidy 1997) (Figure 14). Similarly, Daubenmire (1970) identified three primary habitat types within the ecosystem, including:

- 1. Artemesia tripartita Festuca idahoensis (three-tip sage Idaho fescue)
- 2. Artemesia tridentata Agropyron spicatum (big sagebrush bluebunch wheatgrass)
- 3. Artemesia tridentata Festuca idahoensis (big sagebrush Idaho fescue)

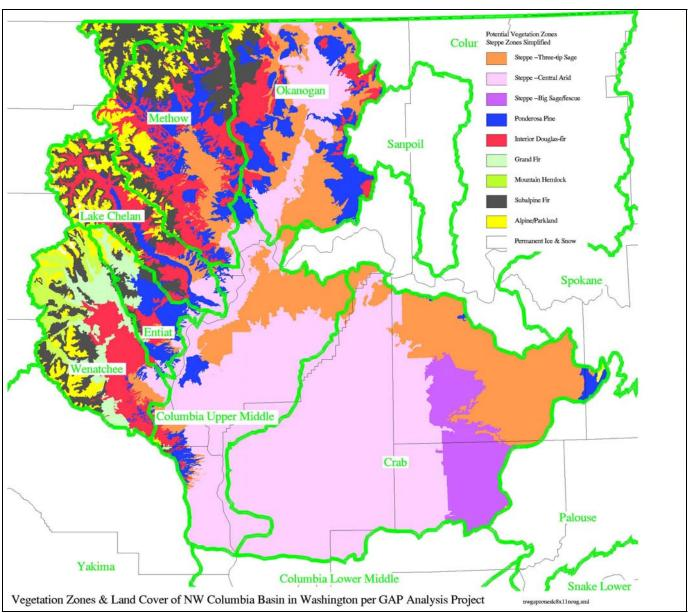


Figure 14. Historic (potential) vegetation zones of the Columbia Cascade Ecoprovince, Washington (Cassidy 1997).

The sage dominated shrublands occurred primarily in the eastern half of the Ecoprovince, and to the largest extent in the Okanogan, Upper Middle Mainstem, and Crab subbasins. Shrublands were historically co-dominated by shrubs and perennial bunchgrasses with a microbiotic crust of lichens and mosses on the surface of the soil. Dominant shrubs were sagebrush of several species and subspecies: basin, Wyoming, and mountain big sagebrush; low sagebrush; and early, rigid, and three-tip. Bitterbrush also was important in many shrubsteppe communities. Bunchgrasses were largely dominated by four species: bluebunch wheatgrass, Idaho fescue, needle and thread grass, and Sandberg's bluegrass. Soils, climate and topography acted to separate out distinct plant communities that paired sagebrush species with specific bunchgrasses across the landscape. Within the shrubsteppe landscape there also were alkaline basins, many of which contained large lakes during wetter pluvial times, where extensive salt desert scrub communities occur. This characteristic Great Basin vegetation contained numerous shrubs in the shadscale group including greasewood which has wide ecological amplitude, being equally at home in seasonally flooded playas and on dunes or dry hillsides.

Shrublands that were located in areas of deep soil have largely been converted to agriculture leaving shrublands intact on shallow lithosols soil. Floristic quality, however, has generally been impacted by decades of heavy grazing, introduced vegetation, wild fires, and other anthropogenic disturbances. Changes in the distribution of shrubsteppe habitat from circa 1850 (historic) to 1999 (current) are illustrated in <u>Figure 15</u> and <u>Figure 16</u>.

4.1.2.2.5.2.2 Current

The greatest changes in shrubsteppe habitat from historic conditions are the reduction of bunchgrass cover in the understory and an increase in sagebrush cover. Soil compaction is also a significant factor in heavily grazed lands affecting water percolation, runoff and soil nutrient content. A long history of grazing, fire, and invasion by exotic vegetation has altered the composition of the plant community within much of the extant shrubsteppe in this region

(Quigley and Arbelbide 1997; Knick 1999), and it is difficult to find stands which are still in relatively natural condition. Shrubsteppe communities are important wildlife habitats as they provide structural diversity and varying plant communities amidst, what is today a largely agricultural landscape (Figure 17).

The loss of once extensive shrubsteppe communities has reduced substantially the habitat available to a wide range of shrubsteppe-associated wildlife, including several birds found only in this community type (Quigley and Arbelbide 1997; Saab and Rich 1997). Sage sparrows, Brewer's sparrows, sage thrashers, and sage grouse are considered shrubsteppe obligates, and numerous other species are associated primarily with shrubsteppe at a regional scale (Appendix E, <u>Table 30</u>). In a recent analysis of birds at risk within the interior Columbia Basin, the majority of species identified as of high management concern were shrubsteppe species. Moreover, according to the North American Breeding Bird Survey, over half these species have experienced long-term population declines (Saab and Rich 1997).

Today, shrubsteppe habitat is common across the Columbia Plateau of Washington, and it extends up into the cold, dry environments of surrounding mountains. Characteristic and dominant mid-tall shrubs in the shrubsteppe habitat include all 3 subspecies of big sagebrush, basin (*Artemisia tridentata* ssp. *tridentata*), Wyoming (*A. t.* ssp. *wyomingensis*) or mountain (*A t.* ssp. *vaseyana*), antelope bitterbrush (*Purshia tridentata*), and two shorter sagebrushes, silver (*A. cana*) and three-tip (*A. tripartita*) (Daubenmire 1970). Each of these species can be the only. shrub or appear in complex seral conditions with other shrubs. Common shrub complexes are

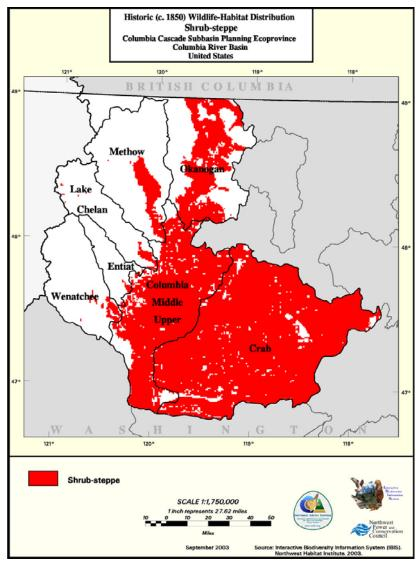


Figure 15. Historic shrubsteppe distribution in the Columbia Cascade Ecoprovince, Washington (IBIS 2003).

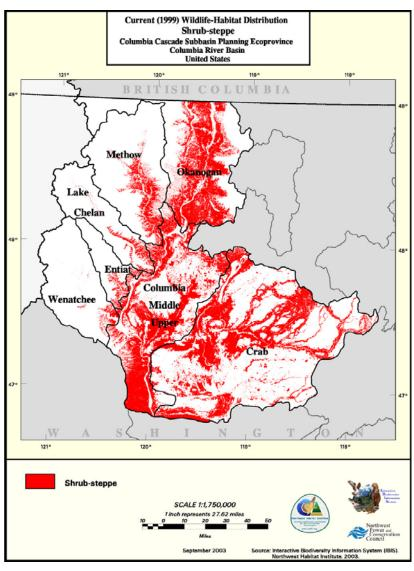


Figure 16. Current shrubsteppe distribution in the Columbia Cascade Ecoprovince, Washington (IBIS 2003).

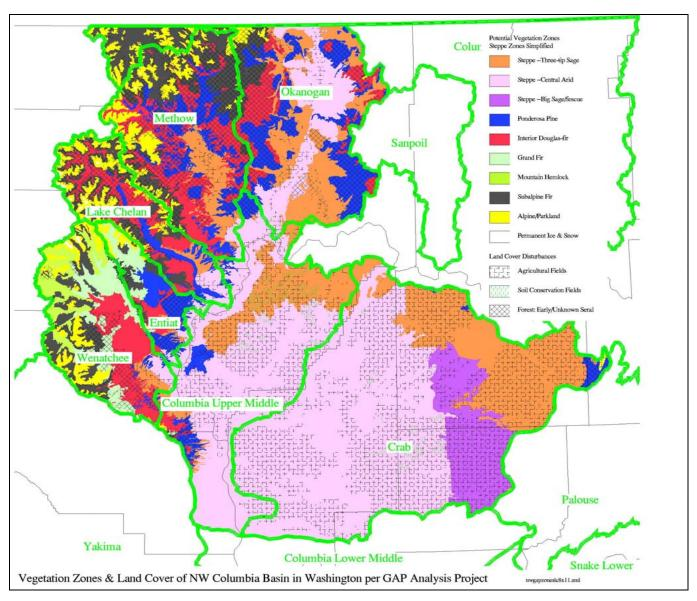


Figure 17. Current shrubsteppe vegetation zones and agricultural land use in the Columbia Cascade Ecoprovince, Washington (Cassidy 1997).

bitterbrush and Wyoming big sagebrush, bitterbrush and three-tip sagebrush, Wyoming big sagebrush and three-tip sagebrush, and mountain big sagebrush and silver sagebrush.

Wyoming and mountain big sagebrush can codominate areas with tobacco brush (*Ceanothus velutinus*). Rabbitbrush (*Chrysothamnus viscidiflorus*) and short-spine horsebrush (*Tetradymia spinosa*) are common associates and often dominate sites after disturbance. Big sagebrush occurs with the shorter stiff sagebrush (*A. rigida*) or low sagebrush (*A. arbuscula*) on shallow soils or high elevation sites. Many sandy areas are shrub-free or are open to patchy shrublands of bitterbrush and/or rabbitbrush. Silver sagebrush is the dominant and characteristic shrub along the edges of stream courses, moist meadows, and ponds. Silver sagebrush and rabbitbrush are associates in disturbed areas.

4.1.2.2.5.2.2.1 Three-tip Sage Vegetation Zone

The three-tip sage zone (*Artemisia tripartita*), the second largest steppe zone in Washington, covers over 2.4 million acres on the northern margins of the Columbia Basin and in parts of the east slope of the Cascade (Cassidy 1997). This vegetation zone occurs most predominantly in the Crab, Upper Middle Mainstem Columbia River, Okanogan, and Methow subbasins (<u>Figure 18</u>).

Climax Vegetation:

The characteristic undisturbed vegetation of this zone forms a continuous herbaceous layer with a taller discontinuous layer of three-tip sage. Big sagebrush is confined to disturbed sites. Snowberry (*Symphoricarpos albus*) and bitterbrush are rare (Daubenmire 1970). Three-tip sage looks very much like big sagebrush but is about half as tall, so the sagebrush component of this zone is less visually imposing than in zones where big sagebrush is the dominant shrub.

This zone is large, and the variability in herbaceous dominants reflects its broad precipitation range. The most mesic sites are dominated by Idaho fescue with lesser amounts of bluebunch wheatgrass, threadleaf sedge (*Carex filifolia*), Sandberg bluegrass (*Poa sandbergii*), and needle and thread (*Stipa occidentalis*). On the drier end of the spectrum, bluebunch wheatgrass and Sandberg bluegrass tend to be the dominants, though Idaho fescue usually remains in significant amounts. Forbs are diverse and include many perennials common to other meadow steppe zones. The average shrub cover is about 12 percent and ranges from near 0 percent to greater than 30 percent. Consequently, the native vegetation generally falls under the definition of a grassland (less than 10 percent shrub cover) or shrub savanna (10 to 25 percent shrub cover). Shrublands are mostly limited to ravines and draws, and extensive shrublands are uncommon (Franklin and Dyrness 1973).

Disturbance:

Fire has relatively little effect on native vegetation in this zone, since three-tip sagebrush and the dominant graminoids resprout after burning. Three-tip sagebrush does not appear to be much affected by grazing, but the perennial graminoids decrease and are eventually replaced by cheatgrass (*Bromus tectorum*), plantain (*Plantago* spp.), big bluegrass (*Poa secunda*), and/or gray rabbitbrush (*Chrysothamnus nauseosus*). In recent years, diffuse knapweed (*Centaurea diffusa*) has spread through this zone and threatens to replace other exotics as the chief increaser after grazing (Roche and Roche 1998). A 1981 assessment of rangelands rated most of this zone in fair range condition, with smaller amounts in good and poor range condition; however, ecological condition is generally worse than range condition (Harris and Chaney 1984).

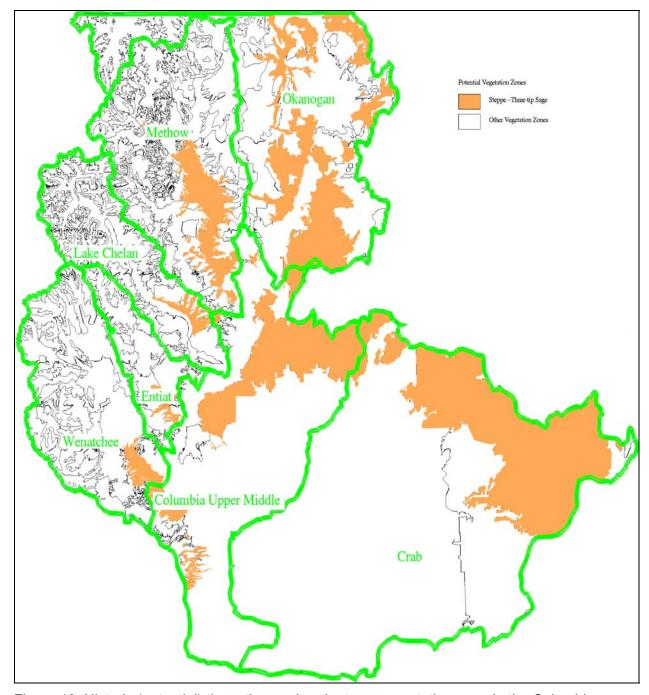


Figure 18. Historic (potential) three-tip sagebrush steppe vegetation zone in the Columbia Cascade Ecoprovince, Washington (Cassidy 1997).

Edaphic and other Special Communities:

<u>Wetlands</u>: Riparian habitats are dominated by black cottonwood (*Populus trichocarpa*) and white alder (*Alnus rhombifolia*). <u>Others</u>: At the margins of the zone and in sheltered ravines, ponderosa pine woodlands may occur.

Land Use and Land Cover:

Agriculture – Approximately 39.26 percent of this entire vegetation zone is in agriculture (irrigated – 2.1 percent; non-irrigated - 35.90 percent; mixed irrigation status - 1.02 percent). The irrigated fields include pastures, row crops, and orchards (Cassidy 1997).

Open water/wetlands – Less than 3 percent of the entire vegetation zone is composed of open water/wetlands (open water - 0.97 percent; riparian - 1.12 percent; marshes and small ponds – 0.42 percent). Open water and wetlands that lie within this vegetation zone are composed primarily of shallow perennial/ephemeral ponds, lakes, and perennial streams. [Identify major water bodies/streams, etc.]

Non-forested - The largest proportion (51.58 percent) of this zone is non-forested, as most of the Methow Valley, Okanogan Valley, and the east Cascade foothills have remained in steppe.

Conservation Status of the Three-Tip Sage Vegetation Zone (Cassidy 1997): Conservation Status I - None

Conservation Status 2 - Status 2 lands in this zone within the Ecoprovince are primarily Wildlife Areas managed or owned by the WDFW. The Sinlahekin Wildlife Area (Okanogan County) follows the Sinlahekin Valley between private lands and WDNR lands and touches the Okanogan National Forest at its southern end. The Methow Wildlife Area (Okanogan County), which occurs as scattered tracts on the perimeter of the Methow Valley, also accounts for much of the Status 2 land. Most tracts of the Methow Wildlife Area are situated between the Okanogan National Forest and private land. Smaller amounts of Status 2 lands lie in the L. T. Murray Wildlife Area and the Colockum Wildlife Area. Both these areas are large and encompass parts of several zones, so the connectivity of the three-tip sage zone with neighboring zones in the vicinity is high. Both Wildlife Areas are composed of checker-board section blocks alternating with WDNR section blocks. The Coulee Dam National Recreation Area (with segments in Okanogan, Grant, Lincoln, and Ferry Counties) is situated along the banks of the Columbia River. It includes riparian areas and some steppe. The Northrup Canyon State Park and the adjacent Banks Lake Wildlife Area (both in northern Grant County) are other large Status 2 lands that include riparian and steppe vegetation. The remaining Status 2 lands are smaller and more isolated. They include the Tunk Valley Wildlife Area (Okanogan County), the Central Ferry Wildlife Area (Douglas County), and the Foster Creek Wildlife Area (Douglas County).

Conservation Status 3 - Status 3 lands are mostly owned by the WDNR, followed by the USFS, then the BLM. In Douglas and Okanogan Counties, WDNR lands are consolidated and form nearly continuous blocks that cover township/range sized areas. A several square mile piece of the Wenatchee National Forest in Chelan County north of Lake Chelan is a substantial part of the Status 3 lands. BLM lands are mostly in Okanogan, northern Grant, and southeastern Chelan Counties.

Conservation Status 4 – The Colville Indian Reservation covers part of the zone in Okanogan County.

Management Considerations:

With only 1.2 percent of this entire zone in conservation status 2, its representation on reserves is low compared to the rest of the state, but better than most other steppe zones. Although this vegetation zone is severely impacted in this Ecoprovince, many of the status 2 lands elsewhere in this zone are in moderately large contiguous or nearly contiguous blocks and/or adjacent to

undeveloped state or National Forest lands (e.g., the Sinlahekin, Methow, L.T. Murray, and Colockum Wildlife Areas). Many of the status 3 lands are also in large blocks and adjacent to other status 2 or 3 lands (e.g., the pieces within the Wenatchee National Forest and the WDNR section blocks checker-boarded within wildlife areas). Few of the status 2 lands are on the deep loess of Douglas, Lincoln, Whitman, and Adams Counties where the best agricultural land occurs. The areas with the greatest management emphasis on biodiversity are mostly in the Okanogan and Methow Valleys and the central Cascade foothills.

Focusing biodiversity management efforts on the best agricultural sections of this zone is likely to be expensive because of the high economic value of these lands. However, restoration of fauna associated with deep soil sites or lush grasslands (e.g., the sharp-tailed grouse) may require the expense. The thinly soiled channeled scablands and areas of glacial scouring and deposition among valuable farmland in Adams, Whitman, Lincoln Counties have less agricultural value. These lands have largely escaped cultivation, provide wildlife corridors across the Columbia Basin, and contain ponds valuable for wildlife. Northern Douglas County has small oases of deeper soil sites that have escaped cultivation because of uneven topography and large boulders stranded by glaciers and floods. These oases may be serving as refuges for plants and animals in the zone, and the associated topography may reduce the value of the land for farming (Cassidy 1997).

Compared to the other steppe zones, the three-tip sage zone has the second highest percentage of its area as status 3 lands. Many of the status 3 tracts occur as relatively large contiguous blocks (e.g., the WDNR lands in northern Douglas County) or are interspersed with status 2 lands. Thus, status 3 land managers, particularly the WDNR, will have a major influence on future biodiversity management in this-zone.

4.1.2.2.5.2.2.2 Central Arid Steppe Vegetation Zone

General:

The 7.4 million acres of the central arid steppe vegetation zone account for half of the 14.8 million acres of steppe zones in Washington and 18 percent of the 42 million acres in the state. Of the steppe zones that occur in Washington, the central arid steppe is the most widespread outside of Washington; it occurs in southern Idaho, central Oregon, the northern Great Basin in Utah, and parts of Montana (Cassidy 1997).

The central arid steppe vegetation zone is the dominant vegetation type in the entire Ecoprovince. This vegetation zone occurs most extensively in the Crab, Upper Middle Mainstem Columbia River, and Okanogan subbasin (<u>Figure 19</u>). Lesser amounts of this vegetation zone occurred in the remaining subbasins in the Ecoprovince.

Climax Vegetation:

The characteristic climax vegetation is dominated by big sagebrush, bluebunch wheatgrass, and Sandberg bluegrass (Daubenmire 1970). Other grass species occur in much smaller amounts, including needle and thread, Thurbers needlegrass (*S. thurberiana*), Cusick's bluegrass (*Poa cusickii*), and/or bottlebrush squirreltail grass (*Sitanion* hystrix). Forbs play a minor role. A cryptogamic crust of lichens and mosses grows between the dominant bunchgrasses and shrubs. Without disturbance, particularly trampling by livestock, the cryptogamic crust often completely covers the space between vascular plants. Most plants respond to the summer dry period by flowering by June, followed by senescence of their above-ground parts. Some of the taller shrubs with deep roots are able to utilize deeper water supplies and remain photosynthetically active through the summer. Big sagebrush, the latest bloomer, flowers in October near the beginning of the fall rainy season.

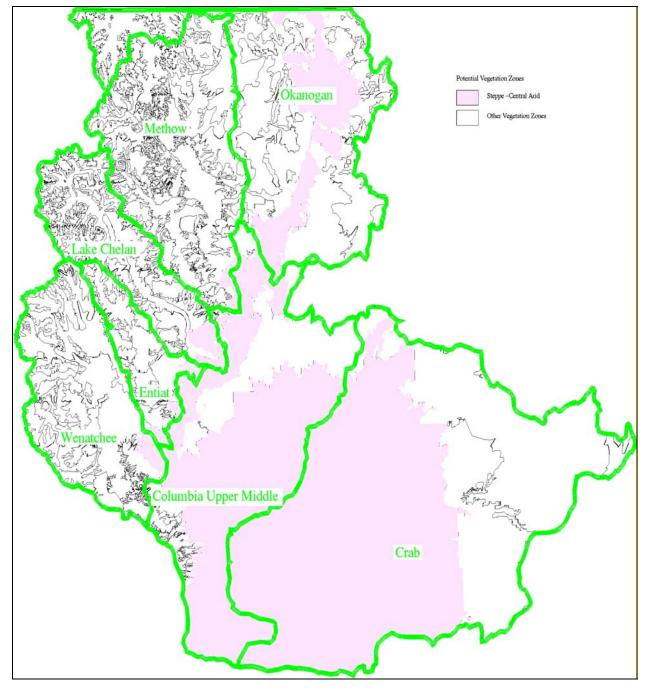


Figure 19. Historic (potential) central arid steppe vegetation zone in the Columbia Cascade Ecoprovince, Washington (Cassidy 1997).

This big sagebrush/bluebunch wheatgrass association is often perceived and described as shrubland. Big sagebrush is indeed prominent because of its height, but in the absence of grazing and fire suppression it rarely covers enough area to create a true shrubland (i.e., one with greater than 25 percent shrub cover). Shrub cover is generally between 5 and 20 percent, so most stands are more correctly described as shrub savanna (10 to 25 percent shrub cover) or, less often, as grasslands (less than 10 percent shrub cover). True shrublands in the Columbia Basin are generally confined to ravines and draws and areas of fire suppression and

overgrazing. At the hottest, driest, and lowest elevations (in the Hanford basin area), however, big sagebrush/Sandberg bluegrass communities may form true shrublands that are apparently natural. Cheatgrass, an introduced annual, is so well adapted to the climate of this zone that, once established, it can apparently persist indefinitely as a dominant of climax communities in the absence of further disturbance. Big sagebrush/cheatgrass shrub savanna associations on the Hanford Nuclear Reservation have persisted in the absence of grazing or cultivation for decades and are apparently stable.

Disturbance:

Big sagebrush is killed by fire, leaving the relatively unaffected grasses as dominants (Daubenmire 1975). Cattle and horses preferentially graze Cusick's bluegrass followed by Bluebunch wheatgrass, then other grasses. They avoid big sagebrush, which tends to increase with grazing unless livestock density is so high that its branches are broken. In areas with a history of heavy grazing and fire suppression, true shrublands are common and may even be the predominant cover on non-agricultural land. Most of the native grasses and forbs are poorly adapted to heavy grazing and trampling by livestock. Grazing eventually leads to replacement of the bunchgrasses with cheatgrass, Nuttall's fescue (*Festuca microstachys*), eight flowered fescue (*F. octofiora*), and Indian wheat (*Plantago patagonica*) (Harris and Chaney 1984).

Cultivated and abandoned fields are initially dominated by Russian thistle (*Salsola kali*) and tumble mustard (*Sisymbrium altissimum*). These tumbleweeds are eventually crowded out by cheatgrass (Mack 1986). Cheatgrass swards can also change the intensity and frequency of fires (from cool, infrequent fires to hot, frequent ones) such that natives are excluded from becoming re-established when grazing is removed. In recent years, several knapweeds (*Centaurea spp.*), have become increasingly widespread. Russian star thistle (*Centaurea repens*) is particularly widespread, especially along and near major watercourses (Roche and Roche 1988 in Cassidy 1997). A 1981 assessment of range conditions rated most of rangelands in this zone in poor to fair range condition except land on the Yakima Training Center (Department of Defense) and the Fitzner/Eberhardt Arid Lands Ecology Reserve (Hanford Nuclear Reservation, Department of Energy), which were in good to excellent range condition (but ecological condition is usually worse than range condition).

Edaphic and other Special Communities:

This large zone encompasses numerous habitats influenced by edaphic and topographic factors that support floral associations different from the characteristic big sagebrush/bluebunch wheatgrass association. Sand: Sandy soils support needle-and-thread communities with codominants of big sagebrush, bitterbrush, Sandberg bluegrass, and/or three-tip sagebrush. Indian ricegrass (Oryzopsis hymenoides) is locally common in sandy areas. Drifting sand communities along the Columbia River in the Priest Rapids area include gray cryptantha (Cryptantha leucophaea), turpentine cymopterus (Cymopterus terebinthinus), and white abronia (Abronia mellifera) (Mastroquiseppe and Gill 1983). Lithosols: Shallow soil supports communities dominated by buckwheat species, Sandberg bluegrass, and rigid sagebrush. Saline/alkaline: Extensive playas like those found in desert regions further south are not found in Washington State, but small saline or alkaline areas are scattered through the Basin. Saline and alkaline soils most commonly support saltgrass communities, with codominants ryegrass and/or greasewood (Sarcobatus vermiculatus). Spiny hopsage (Atriplex spinosa) communities are locally common but their soil association is poorly understood (Franklin and Dyrness 1973). Wetlands: Natural springs support a variety of lush communities that are very important to wildlife in this dry zone. Species composition is variable, but species commonly encountered are mock orange (Philadelphus Lewisii), yellow monkey flower (Mimulus guttatus), swamp willowherb (Epilobium palustre), common chokecherry, smooth sumac, woods rose (Rosa Woodsii),

willows, serviceberry (*Amelanchier alnifolia*), and black cottonwood. Rocky Mountain juniper dominates a few springs and washes near the Columbia River, but is otherwise rare in the central arid steppe. Irrigation has vastly increased the amount of marshy and riparian vegetation. Cattail (*Typha* spp.) communities grow in ditches alongside irrigated fields. Russian olive (*Eleagnus angustifolia*), originally introduced to enhance wildlife habitat, has become the dominant riparian tree throughout much of the Basin (Franklin and Dyrness 1973). Topographic: North-facing slopes often support different climax communities. Three-tip sagebrush/Idaho fescue and three-tip sagebrush/bluebunch wheatgrass communities, sometimes mixed with big sagebrush, are commonly found of north-facing slopes above 1,500 feet. Bitterbrush is often mixed with big sagebrush near the western edge of the zone. On north-facing slopes at the western edge of the zone, bitterbrush, big sagebrush, and three-tip sagebrush, may occur together.

Land Use and Land Cover:

Bare ground - 0.09 percent. These are mostly basalt cliffs; rarely extensive sand dunes. (Most sand dunes have a sufficient amount of vegetation that they fall into the "non-forested, sparse cover" class.) To a ground-based observer, basalt cliffs are a prominent feature of the Columbia Basin. They are also an important wildlife habitat feature.

Agriculture - At least 45.49 percent of the entire vegetation zone is in agriculture (Irrigated - 27.34 percent; Non-irrigated - 17.65 percent; Mixed irrigation status - 0.50 percent). This steppe zone is the only one in which irrigated agriculture exceeds non-irrigated agriculture. Irrigated fields along the Columbia River are often dominated by orchards and vineyards. Fields in the center of the Basin are often row crop circles of a quarter mile to a mile in diameter. Non-irrigated fields are on deeper soil in northern Grant and Douglas Counties. Winter wheat and other small grains are the most common non-irrigated crops.

Open water/wetlands - Approximately 4.62 percent of the entire vegetation zone is in open water/wetland habitats (open water - 2.78 percent; marshes, small ponds, irrigation canals - 0.68 percent; riparian - 1.17 percent). Open water includes the surface of the major rivers (the Columbia and Okanogan) and several lakes. IBIS data (2003) suggests that there is considerably less open water/wetlands in this Ecoprovince.

Conservation Status of the Central Arid Steppe Vegetation Zone (Cassidy 1997): Conservation Status I - None

Conservation Status 2 - Status 2 lands include: Osoyoos Lake State Veterans Memorial Park, Indian Dam Wildlife Area, several small TNC parcels (Okanogan County); Wells Wildlife Area, Central Ferry Wildlife Area, Rock Island State Park (Douglas County); a mall part of the Coulee Dam National Recreation Area (near Coulee Dam city); Chelan Butte Wildlife Area, Entiat Wildlife Area, and Swakane Wildlife Area (Chelan County); Sun Lakes State Park, Lenore Lake Wildlife Area, Steamboat Rock State Park, Stratford Wildlife Area, the numerous scattered units of the North Columbia Basin Wildlife Area (Grant County); Colockum Wildlife Area, Quilomene Wildlife Area, Schaake Wildlife Area, Gingko State Park (Kittitas County); L. T. Murray Wildlife Area (Yakima, Kittitas Counties); and the Columbia National Wildlife Refuge (scattered parcels in Grant and Adams Counties).

These numerous Status 2 lands are scattered within the zone, but the largest contiguous tracts lie at the base of the east central Cascade and in the center of the Basin.

Conservation Status 3 - These lands are predominantly WDNR Trust lands, followed by lesser amounts of BLM and USFS lands. WDNR lands are mostly regularly spaced section blocks. Some of the WDNR lands have been consolidated into larger clusters, such as those in southern Douglas and northern Grant Counties, or are intermixed in a checkerboard pattern with Wildlife Areas and National Wildlife Refuges. The largest tracts are in northern Okanogan County, southern Douglas County, and in southern Grant County. USFS lands are composed of lower-elevation pieces of the Wenatchee National Forest in Chelan County and the Okanogan National Forest north of State Route 20.

Conservation Status 4 - Lands in this category are predominantly privately owned within this Ecoprovince.

Management Considerations:

This zone has the second lowest proportion (84.9 percent) of status 4 lands among the steppe zones. The conservation status of this zone is further enhanced by the size and connectivity of many of the status 2 land and the de facto conservation status some of its larger status 4 Federal lands.

A long-term management priority is the need for creation and/or maintenance of the connections between steppe within this zone and steppe and forest adjacent to this zone. The Columbia River splits the Columbia Basin into an east and west side, and forms a natural barrier to many animal species. Status 2 lands on the west side are generally well-connected to one another by other Status 2 lands, Status 3 lands, or relatively undeveloped Status 4 lands

Another important management consideration is maintenance of the continuity of the major riparian areas and protection of the link between riparian wetlands and adjacent steppe. The big rivers and streams of the central arid steppe vegetation zone are critical to wildlife in this zone of low rainfall. Besides the obvious presence of water, these rivers are associated with many important wildlife habitat features. Cliffs provide roosts for some bat species and nest sites for some bird species. Cliff-dwelling bats and birds forage in the adjacent steppe and over the river. The cliffs are in little danger of development, but cliff-dwelling animals may be affected by habitat alteration of the surrounding steppe and the riparian strip. Species that rely on the combination of sheer cliffs and large rivers have no alternate refuge.

4.1.2.2.5.2.2.3 Big Sagebrush/Fescue Vegetation Zone

General:

This vegetation zone is transitional between the central arid steppe zone and neighboring meadow steppe zones (the Palouse and three-tip sage zones). The zone covers the central parts of Adams and Lincoln Counties and the central portion of the Crab subbasin (Figure 20). Its annual precipitation of 12 inches is similar to that of the central arid steppe zone but its higher elevation and cooler temperatures increase the effective precipitation (Cassidy 1997).

Climax Vegetation:

Native vegetation is similar to that of the central arid steppe zone, except that Idaho fescue joins bluebunch wheatgrass as a co-dominant bunchgrass. A cryptogamic crust of mosses and lichens covers the ground between the vascular plants (Daubenmire 1970, Franklin and Dyrness 1973).

Disturbance:

Most of the native bunchgrasses and forbs are poorly adapted to heavy grazing and trampling by livestock. Grazing tends to lead to increasing dominance by cheatgrass. Several exotic

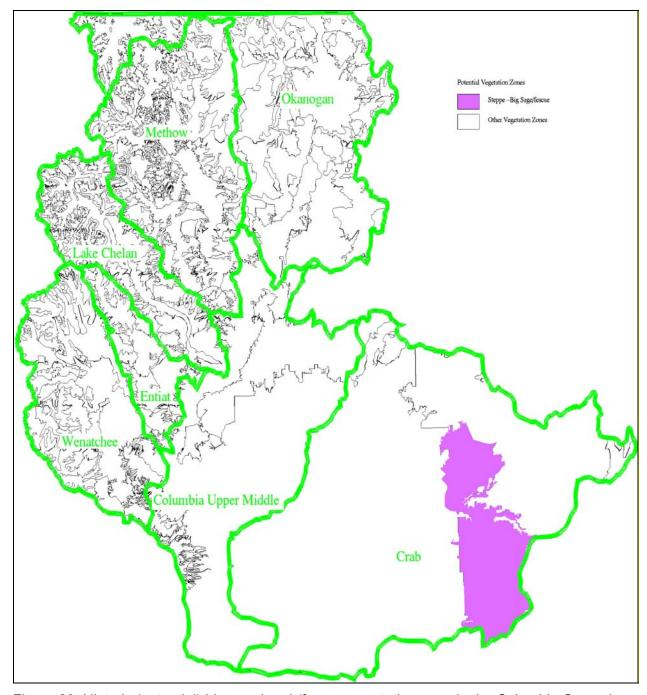


Figure 20. Historic (potential) big sagebrush/fescue vegetation zone in the Columbia Cascade Ecoprovince, Washington (Cassidy 1997).

knapweed species have become more common in recent years (Harris and Chaney 1984). A 1981 survey estimated most of the remaining rangeland to be in generally poor to fair range condition (but ecological condition is generally worse than range condition).

Edaphic and other Special Communities:

<u>Lithosols</u>: Several old flood channels (the channeled scablands) cut through the deep loess. Communities of Sandberg bluegrass, rigid sagebrush, and buckwheat form on the shallowest

soils (Daubenmire 1970). <u>Saline/alkaline</u>: Poorly drained saline or alkaline soils support communities dominated by saltgrass, sometimes with wildrye or greasewood codominants (Daubenmire 1970).

Current Land Use and Land Cover:

Agriculture – Over 75 percent of the entire vegetation zone is in agriculture (Irrigated - 5.18 percent; Non-irrigated - 69.86 percent; Mixed irrigation status -0.07 percent). Most sites on loess soil have been sown to winter wheat. Irrigated pastures and some crops are mostly along valleys, especially along Crab Creek, Lake Creek and near Lind.

Open water/wetlands – Less than one percent of this vegetation zone is in open water/wetland habitat (0.59 percent) (Open water - 0.14 percent; Marshes, small ponds - 0.05 percent; Riparian - 0.40 percent). The open water is primarily in the form of channeled scabland lakes and ponds. Wetlands are mostly narrow riparian strips along drainages.

Non-forested – Slightly more than 24 percent of the vegetation zone is composed of non-forested areas (Grasslands - 21.48 percent; Shrub savanna - 2.53 percent). Most of the non-forested vegetation of this zone occurs in the channeled scablands in the northern part of the zone in Lincoln County. Virtually none of the zone within the Ecoprovince (Adams County) is left uncultivated.

Conservation Status of the Big Sage/Fescue Steppe Vegetation Zone (Cassidy 1997): Conservation Status I - None

Conservation Status 2 - The sole parcel of land in Conservation Status 2 is owned by The Nature Conservancy and is situated in Rocky Coulee in northern Adams County (no status 2 lands occur in this vegetation zone within the Ecoprovince).

Conservation Status 3 - These lands consist almost entirely of regularly spaced section blocks owned by the WDNR. They are usually leased and either plowed or grazed. A very small amount of land is owned by the BLM.

Conservation Status 4 - All private (Cassidy 1997).

Management Considerations:

A greater proportion of this vegetation zone than any other steppe zone, except the Palouse, has been converted to agriculture. It ranks second (after the Palouse) among steppe zones in the proportion of its area in private ownership. The single Status 2 parcel, a plot owned by TNC, is isolated from any other conservation Status 2 land by many miles of private land. Wildlife corridors are primarily along the uncultivated coulees in Lincoln County. These coulees link the three-tip sage vegetation zone with the central arid steppe vegetation zone.

After Palouse steppe, native communities in the big sage/fescue vegetation zone, especially on deep soil sites, are more at risk of being completely lost than any others in the state. Since the WDNR is the major public land owner in the zone, any improvement of biodiversity protection on deep soil sites will depend heavily on WDNR land management policies (Cassidy 1997). Clearly, this vegetation zone warrants additional protection measures.

Status and Trends:

Alteration of fire regimes, fragmentation, livestock grazing, and the addition of more than 800 exotic plant species have changed the character of shrubsteppe habitat. It is difficult to find stands which are still in relatively natural condition. The greatest changes from historic

conditions are the reduction of bunchgrass cover in the understory and an increase in sagebrush and rabbitbrush cover. Soil compaction is also a significant factor in heavily grazed lands affecting water percolation, runoff and soil nutrient content.

In some areas, western juniper woodlands have greatly expanded their range, now occupying much more of the sagebrush ecosystem than in pre-European settlement times. The reasons for the expansion are complex and include interactions between climate change and changing land use, but fire suppression and grazing have played a prominent role in this dramatic shift in structure and dominant vegetation.

Quigley and Arbelbide (1997) concluded that big sagebrush and mountain sagebrush cover types are significantly smaller in area than before 1900, and that bitterbrush/bluebunch wheatgrass cover type is similar to the pre-1900 extent. They concluded that basin big sagebrush and big sagebrush-warm potential vegetation type's successional pathways are altered, that some pathways of antelope bitterbrush are altered, and that most pathways for big sagebrush-cool are unaltered. Overall this habitat has seen an increase in exotic plant importance and a decrease in native bunchgrasses. More than half of the Pacific Northwest shrubsteppe habitat community types listed in the National Vegetation Classification are considered imperiled or critically imperiled (Anderson *et al.* 1998).

[Any data to add such as shrub height, shrub density, percent non-native herbaceous vegetation, shrub composition?]

4.1.2.2.5.2.3 Desired Future Condition 4.1.2.2.5.2.3.1 Shrub dominated Shrubsteppe

The general recommended future condition of sagebrush dominated shrubsteppe habitat includes expansive areas of high quality sagebrush with a diverse understory of native grasses and forbs (non-native herbaceous vegetation less than 10 percent). More specific desired conditions include large unfragmented multi-structured patches of sagebrush with shrub cover varying between 10 and 30 percent. Good-condition shrubsteppe habitat has very little exposed bare ground, and supports mosses and lichens (cryptogammic crust) that carpet the area between taller plants. Similarly, subbasin land managers will manage diverse shrubsteppe habitats to protect and enhance desirable shrub species such as bitterbrush while limiting the spread of noxious weeds and increaser native shrub species such as rabbitbrush.

Ecoprovince planners have identified general ecological/management conditions that, if met, will provide suitable habitat for multiple wildlife species at the Ecoprovince scale within the shrubsteppe habitat type (Appendix E, <u>Table 30</u>). Mule deer (*Odocoileus hemionus hemionus*), Brewer's sparrow (*Spizella breweri*), sage thrasher (*Oreoscoptes montanus*), sage grouse (*Centrocercus urophasianus*), and pygmy rabbit (*Brachylagus idahoensis*) were selected to represent the range of habitat conditions required by wildlife species that utilize sagebrush dominated shrubsteppe (shrubland) habitat within the Ecoprovince. Species information (life requisites, distribution, abundance, status and trends) is included in <u>Appendix F</u>. These wildlife species may also serve as a performance measure to monitor and evaluate the results of implementing future management strategies and actions.

Subbasin wildlife/land managers will review the conditions described below to plan and, where appropriate, guide future enhancement/protection actions on shrubsteppe habitats. Specific desired future conditions, however, are identified and developed within the context of individual management plans at the subbasin level.

Condition 1 – Sagebrush dominated shrubsteppe habitat: Sage thrasher was selected to represent shrubsteppe obligate wildlife species that require sagebrush dominated shrubsteppe habitats and that are dependent upon areas of tall sagebrush within large tracts of shrubsteppe habitat (Knick and Rotenberry 1995; Paige and Ritter 1999; Vander Haegen *et al.* 2001). Suitable habitat includes 5 to 20 percent sagebrush cover greater than 2.5 feet in height, 5 to 20 percent native herbaceous cover, and less than 10 percent non-native herbaceous cover.

Similarly, the Brewer's sparrow was selected to represent wildlife species that require sagebrush dominated sites. Brewer's sparrow prefers a patchy distribution of sagebrush clumps, 10-30 percent cover (Altman and Holmes 2000), lower sagebrush height (between 20 and 28 inches), (Wiens and Rotenberry 1981), 10 to 20 percent native grass cover (Dobler 1994), less than 10 percent non-native herbaceous cover, and bare ground greater than 20 percent (Altman and Holmes 2000). It should be noted, however, that Johnsgard and Rickard (1957) reported that shrublands comprised of snowberry, hawthorne, chokecherry, serviceberry, bitterbrush, and rabbitbrush were also used by Brewer's sparrows for nesting in southeast Washington. Specific, quantifiable habitat attribute information for this mixed shrub landscape could not be found.

<u>Condition 2</u> – Diverse shrubsteppe habitat: Mule deer were selected to represent species that require and prefer diverse, dense (30 to 60 percent shrub cover less than 5 feet tall) shrubsteppe habitats (Ashley *et al.* 1999) comprised of bitterbrush, big sagebrush, rabbitbrush, and other shrub species (Leckenby 1969; Kufeld *et al.* 1973; Sheehy 1975; Jackson 1990) with a palatable herbaceous understory exceeding 30 percent cover (Ashley *et al.* 1999).

[Add conditions for pygmy rabbit and sage grouse]

4.1.2.2.3.2.3.2 Steppe/Grassland dominated Shrubsteppe The general recommended future condition of steppe/grassland dominated shrubsteppe habitat includes contiguous tracts of native bunchgrass and forb plant communities with less than five percent shrub cover and less than ten percent exotic vegetation. In xeric, brittle environments and sites dominated by shallow lithosols soils, areas between bunchgrass culms should support mosses and lichens (cryptogamic crust). In contrast, more mesic (greater than12 inches annual precipitation), deep soiled sites could sustain dense (greater than 75 percent cover) stands of native grasses and forbs (conclusions drawn from Daubenmire 1970).

Grasshopper sparrow (*Ammodramus savannarum*) and sharp-tailed grouse (*Tympanuchus phasianellus*) were chosen to represent the range of habitat conditions required by steppe/grassland obligate wildlife species. Ecoprovince wildlife/land managers recommend the following range of conditions:

- > Greater than 40 percent native bunchgrass cover
- > 10 to 30 percent native forb cover
- > Herbaceous vegetation greater than 10 inches in height
- Visual obstruction readings (VOR) of at least 6 inches
- > Less than 10 percent native non-deciduous shrub cover
- Less than 10 percent noxious weed cover
- Multi-structured fruit/bud/catkin-producing deciduous trees and shrubs dispersed throughout the landscape (10 to 40 percent of the total area), or within 1 mile of sharptailed grouse nesting/broodrearing habitats

4.1.2.2.5.3 Eastside (Interior) Riparian Wetlands 4.1.2.2.5.3.1 Historic

Prior to 1850, riparian habitats were found at all elevations and on all stream gradients; they were the lifeblood for most wildlife species with up to 80 percent of all wildlife species dependent upon these areas at some time in their lifecycle (Thomas 1979). Many riparian habitats were maintained by beaver activity which was prominent throughout the west. Beaver-dammed streams created pools that harbored fish and other species; their dams also reduced flooding and diversified and broadened the riparian habitat. The other important ecological process which affected riparian areas was natural flooding that redistributed sediments and established new sites for riparian vegetation to become established.

Riparian vegetation was restricted in the arid Intermountain West, but was nonetheless fairly diverse. It was characterized by a mosaic of plant communities occurring at irregular intervals along streams and dominated singularly or in some combination by grass-forbs, shrub thickets, and mature forests with tall deciduous trees. Common shrubs and trees in riparian zones included several species of willows, red-osier dogwood, hackberry, mountain alder, Wood's rose, snowberry, currant, black cottonwood, water birch, paper birch, aspen, peachleaf willow, and mountain alder. Herbaceous understories were very diverse, but typically included several species of sedges along with many dicot species.

Riparian areas have been extensively impacted within the Columbia Plateau such that undisturbed riparian systems are rare (Knutson and Naef 1997). Impacts have been greatest at low elevations and in valleys where agricultural conversion, altered stream channel morphology, and water withdrawal have played significant roles in changing the character of streams and associated riparian areas. Losses in lower elevations include large areas once dominated by cottonwoods that contributed considerable structure to riparian habitats. In higher elevations, stream degradation occurred with the trapping of beaver in the early 1800s, which began the gradual unraveling of stream function that was greatly accelerated with the introduction of livestock grazing. Woody vegetation has been extensively suppressed by grazing in some areas, many of which continue to be grazed. Herbaceous vegetation has also been highly altered with the introduction of Kentucky bluegrass that has spread to many riparian areas, forming a sod at the exclusion of other herbaceous species. The implications of riparian area degradation and alteration are wide ranging for bird populations which utilize these habitats for nesting, foraging and resting. Secondary effects which have impacted insect fauna have reduced or altered potential foods for birds as well.

Within the past 100 years, an estimated 95 percent of this habitat has been altered, degraded, or destroyed by a wide range of human activities including river channelization, unmanaged livestock grazing, clearing for agriculture, water impoundments, urbanization, timber harvest, exotic plant invasion, recreational impacts, groundwater pumping, and fire (Krueper Unknown). Together, these activities have dramatically altered the structural and functional integrity of western riparian habitats (Johnson *et al.* 1977; Dobyns 1981; Bock *et al.* 1993; Krueper 1993; Fleischner 1994; Horning 1994; Ohmart 1994, 1995; Cooperrider and Wilcove 1995; Krueper 1996). At present, natural riparian communities persist only as isolated remnants of once vast, interconnected webs of rivers, streams, marshes, and vegetated washes.

Quigley and Arbelbide (1997) concluded that the cottonwood-willow cover type covers significantly less in area now than before 1900 in the Inland Pacific Northwest. The authors concluded that although riparian shrubland occupied only 2 percent of the landscape, they estimated it to have declined to 0.5 percent of the landscape. Approximately 40 percent of riparian shrublands occurred above 3,280 feet msl prior to 1900; now nearly 80 percent is found

above that elevation. This change reflects losses to agricultural development, road development, dams, and other flood-control activities. The current riparian shrublands contain many exotic plant species and generally are less productive than historically. Quigley and Arbelbide (1997) found that riparian woodland was always rare and the change in extent from the past is substantial.

The IBIS riparian habitat data are incomplete; therefore, riparian floodplain habitats are not well represented on IBIS maps (accurate habitat type maps, especially those detailing riparian/wetland habitats, are needed to improve assessment quality and support management strategies/actions). Subbasin wildlife managers, however, believe that significant physical and functional losses have occurred to these important riparian habitats from hydroelectric facility construction and inundation, agricultural development, and livestock grazing. Changes in the distribution of riparian habitat from circa 1850 (historic) to 1999 (current) are illustrated in Figure 21 and Figure 22.

4.1.2.2.5.3.2 Current

General:

Riparian and wetland habitats dominated by woody plants are found throughout eastern Washington. Mountain alder-willow riparian shrublands are major habitats in the forested zones of eastern Washington. Eastside lowland willow and other riparian shrublands are the major riparian types throughout eastern Washington at lower elevations. Black cottonwood riparian habitats occur throughout eastern Washington at low to middle elevations. Quaking aspen wetlands and riparian habitats are widespread but rarely a major component throughout eastern Washington. Ponderosa pine-Douglas-fir riparian habitat occurs only around the periphery of the Columbia Basin in Washington and up into lower montane forests.

Riparian habitats appear along perennial and intermittent rivers and streams. This habitat also appears in impounded wetlands and along lakes and ponds. Their associated streams flow along low to high gradients. The riparian and wetland forests are usually in fairly narrow bands along the moving water that follows a corridor along montane or valley streams. The most typical stand is limited to 100-200 feet from streams. Riparian forests also appear on sites subject to temporary flooding during spring runoff. Irrigation of streamsides and toe slopes provides more water than precipitation and is important in the development of this habitat, particularly in drier climatic regions. Hydrogeomorphic surfaces along streams supporting this habitat have seasonally to temporarily flooded hydrologic regimes. Eastside riparian and wetland habitats are found from 100 to 9,500 feet msl.

Eastside riparian and wetland habitat structure includes shrublands, woodlands, and forest communities. Stands are closed to open canopies and often multi-layered. A typical riparian habitat would be a mosaic of forest, woodland, and shrubland patches along a stream course. The tree layer can be dominated by broadleaf, conifer, or mixed canopies. Tall shrub layers, with and without trees, are deciduous and often nearly completely closed thickets. These woody riparian habitats have an undergrowth of low shrubs or dense patches of grasses, sedges, or forbs. Tall shrub communities (20-98 feet, occasionally tall enough to be considered woodlands or forests) can be interspersed with sedge meadows or moist, forb-rich grasslands. Intermittently flooded riparian habitat has ground cover composed of steppe grasses and forbs. Rocks and boulders may be a prominent feature in this habitat.



Figure 21. Historic riparian wetland distribution in the Columbia Cascade Ecoprovince, Washington (IBIS 2003).



Figure 22. Historic riparian wetland distribution in the Columbia Cascade Ecoprovince, Washington (IBIS 2003).

Vegetation:

Information found in the IBIS (2003) database suggests that black cottonwood (*Populus balsamifera* ssp. *trichocarpa*), quaking aspen (*P. tremuloides*), white alder (*Alnus rhombifolia*), peachleaf willow (*Salix amygdaloides*) and, in northeast Washington, paper birch (*Betula papyrifera*) are dominant and characteristic tall deciduous trees. Water birch (*B. occidentalis*), shining willow (*Salix lucida* ssp. *caudata*) and, rarely, mountain alder (*Alnus incana*) are codominant to dominant mid-size deciduous trees. Each can be the sole dominant in stands. Conifers can occur in this habitat, rarely in abundance, more often as individual trees. The exception is ponderosa pine (*Pinus ponderosa*) and Douglas-fir (*Pseudotsuga menziesii*) that characterize a conifer-riparian habitat in portions of the shrubsteppe zones.

A wide variety of shrubs is found in association with forest/woodland versions of this habitat. Red-osier dogwood (*Cornus sericea*), mountain alder, gooseberry (*Ribes* spp.), rose (*Rosa* spp.), common snowberry (*Symphoricarpos albus*) and Drummonds willow (*Salix drummondii*) are important shrubs in this habitat. Bog birch (*B. nana*) and Douglas spiraea (*Spiraea douglasii*) can occur in wetter stands. Red-osier dogwood and common snowberry are shade-tolerant and dominate stand interiors, while these and other shrubs occur along forest or woodland edges and openings. Mountain alder is frequently a prominent shrub, especially at middle elevations. Tall shrubs (or small trees) often growing under or with white alder include chokecherry (*Prunus virginiana*), water birch, shining willow, and netleaf hackberry (*Celtis reticulata*).

Shrub-dominated communities contain most of the species associated with tree communities. Willow species (*Salix bebbiana*, *S. boothii*, *S. exigua*, *S geyeriana*, or *S. lemmonii*) dominate many sites. Mountain alder can be dominant and is at least codominant at many sites. Chokecherry, water birch, serviceberry (*Amelanchier alnifolia*), black hawthorn (*Crataegus douglasii*), and red-osier dogwood can also be codominant to dominant. Shorter shrubs, Woods rose, spiraea, snowberry, and gooseberry are usually present in the undergrowth.

The herb layer is highly variable and is composed of an assortment of graminoids and broadleaf herbs. Native grasses (Calamagrostis canadensis, Elymus glaucus, Glyceria spp., and Agrostis spp.) and sedges (Carex aquatilis, C. angustata, C. lanuginosa, C. lasiocarpa, C. nebrascensis, C. microptera, and C. utriculata) are significant in many habitats. Kentucky bluegrass (Poa pratensis) can be abundant where heavily grazed in the past. Other weedy grasses, such as orchard grass (Dactylis glomerata), reed canarygrass (Phalaris arundinacea), timothy (Phleum pratense), bluegrass (Poa bulbosa, P. compressa), and tall fescue (Festuca arundinacea) often dominate disturbed areas. A short list of the great variety of forbs that grow in this habitat includes Columbian monkshood (Aconitum columbianum), alpine leafybract aster (Aster foliaceus), ladyfern (Athyrium filix-femina), field horsetail (Equisetum arvense), cow parsnip (Heracleum maximum), skunkcabbage (Lysichiton americanus), arrowleaf groundsel (Senecio triangularis), stinging nettle (Urtica dioica), California false hellebore (Veratrum californicum), American speedwell (Veronica americana), and pioneer violet (Viola glabella). Disturbance: This habitat is tightly associated with stream dynamics and hydrology. Flood cycles occur within 20-30 years in most riparian shrublands although flood regimes vary among stream types. Fires recur typically every 25-50 years but fire can be nearly absent in colder regions or on topographically protected streams. Rafted ice and logs in freshets may cause considerable damage to tree boles in mountain habitats. Beavers crop younger cottonwood and willows and frequently dam side channels in these stands. These forests and woodlands require various flooding regimes and specific substrate conditions for reestablishment. Grazing and trampling is a major influence in altering structure, composition, and function of this habitat; some portions are very sensitive to heavy grazing.

Natural systems evolve and become adapted to a particular rate of natural disturbances over long periods. Land uses alter stream channel processes and disturbance regimes that affect aquatic and riparian habitat. Human-induced disturbances are often of greater magnitude and/or frequency compared to natural disturbances. These higher rates may reduce the ability of riparian and stream systems and the fish and wildlife populations to sustain themselves at the same productive level as in areas with natural rates of disturbance.

Other characteristics also make riparian habitats vulnerable to degradation by human-induced disturbances. Their small size, topographic location, and linear shape make them prone to disturbances when adjacent uplands are altered. The unique microclimate of riparian and associated aquatic areas supports some vegetation, fish, and wildlife that have relatively narrow environmental tolerances. This microclimate is easily affected by vegetation removal within or adjacent to the riparian area, thereby changing the habitat suitability for sensitive species.

Succession and Stand Dynamics:

Riparian vegetation undergoes "typical" stand development that is strongly controlled by the site's initial conditions following flooding and shifts in hydrology. The initial condition of any hydrogeomorphic surface is a sum of the plants that survived the disturbance, plants that can get to the site, and the amount of unoccupied habitat available for invasions. Subsequent or repeated floods or other influences on the initial vegetation select species that can survive or grow in particular life forms. A typical woody riparian habitat dynamic is the invasion of woody and herbaceous plants onto a new alluvial bar away from the main channel. If the bar is not scoured in 20 years, a tall shrub and small deciduous tree stand will develop. Approximately 30 years without disturbance or change in hydrology will allow trees to overtop shrubs and form woodland. Another 50 years without disturbance will allow conifers to invade and in another 50 years a mixed hardwood-conifer stand will develop. Many deciduous tall shrubs and trees cannot be invaded by conifers. Each stage can be reinitiated, held in place, or shunted into different vegetation by changes in stream or wetland hydrology, fire, grazing, or an interaction of those factors.

Conservation Status of Eastside (Interior) Riparian-Wetlands:

Specific conservation status of riparian wetlands is unknown, but assumed to be the same as the protection status afforded to adjacent vegetation zones.

Management and Anthropogenic Impacts:

Changes in riparian habitat resulting from inappropriate land use can be obvious, such as removal of vegetation by dam construction, roads, logging, or they can be subtle, such as removing beavers from a watershed, removing large woody debris, or construction of a weir dam for fish habitat (<u>Table 15</u>). In general, excessive livestock or native ungulate use leads to less woody cover and an increase in sod-forming grasses particularly on fine-textured soils. Undesirable forb species, such as stinging nettle and horsetail, increase with livestock use.

Status and Trends:

Quigley and Arbelbide (1997) concluded that the cottonwood-willow cover type covers significantly less in area now than before 1900 in the Inland Pacific Northwest. The authors concluded that although riparian shrubland was a minor part of the landscape, occupying 2 percent, they estimated it to have declined to 0.5 percent of the landscape. Approximately 40 percent of riparian shrublands occurred above 3,280 feet msl pre-1900; now nearly 80 percent is found above that elevation. This change reflects losses to agricultural development, road development, dams, and other flood control activities. The current riparian shrublands contain many exotic plant species and generally are less productive than historically.

Table 15. Summary of potential effects of various land uses on riparian habitat elements needed by fish and wildlife (Knutson and Naef 1997).

Potential Changes in Riparian Elements	Land Use												
Needed by Fish and Wildlife	Forest Practices	Agriculture	Unmanaged Grazing	Urban- ization	Dams	Recreation	Roads						
Riparian Habitat													
Altered microclimate	Х	Х	Х	Χ		Х	Х						
Reduction of large woody debris	Х	X	Х	Х	Х	Х	Х						
Habitat loss/fragmentation	X	X	X	Χ	Х	X	Х						
Removal of riparian vegetation	Х	х	Х	Х	Х	Х	Х						
Reduction of vegetation regeneration	Х	X	Х	Х	Х	Х	Х						
Soil compaction/ deformation	Х	X	Х	Х		Х	Х						
Loss of habitat connectivity	Х	Х	Х	Х		Х	Х						
Reduction of structural and functional diversity	Х	X	Х	Х		Х	Х						
Stream Banks and Chan	nel X	X	X	Х	I	Х	X						
Increased stream bank erosion	X	X	X	X	Х	X	X						
Stream channel changes	Х	Х	Х	X	X	Х	Х						
Stream channelization	X	X	Λ	X									
Loss of fish passage	X	X	Х	X	X		X						
Loss of large woody debris	X	X	X	X	X	Х	X						
Reduction of structural and functional diversity	Х	Х	Х	Х	Х		Х						
Hydrology and Water Qu	ality												
Changes in basin hydrology	×	X		X	Х		X						
Reduced water velocity	Х	Х	Х	X	Х								
Increased surface water flows	Х	×	Х	Х		Х	Х						
Reduction of water storage capacity	Х	Х	Х	Х			Х						
Water withdrawal		Х		Χ	Х	Х							
Increased sedimentation	Х	Х	Х	Χ	Х	X	Х						
Increased stream temperatures	Х	Х	Х	Х	Х	Х	Х						
Water contamination	Х	Х	Х	Х		Х	Х						

[Any data to add such as percent canopy cover, percent hydrophytic shrubs, tree diameter?]

4.1.2.2.5.3.3 Desired Future Condition

At the Ecoprovince level, wildlife/land managers focused on riparian (riverine) wetland habitats due to its prevalence throughout the Ecoprovince, close association with salmonid habitat requirements, and relationship to water quality issues. Subbasin level planners have the option to address lacustrine and palustrine wetland habitats at the local level.

Ecoprovince planners have identified general ecological/management conditions that, if met, will provide suitable habitat for multiple wildlife species at the Ecoprovince scale within the riparian wetland habitat type (Appendix E, <u>Table 31</u>). Ecoprovince and subbasin level planners selected red-eyed vireo (*Vireo olivaceus*), yellow-breasted chat (*Icteria virens*), willow flycatcher (*Empidonax trailli*), Lewis woodpecker (*Melanerpes lewis*), and beaver (*Castor canadensis*) to represent the range of habitat conditions required by wildlife species that utilize Eastside (Interior) Riparian Wetland habitat within the Ecoprovince. Species information (life requisites, distribution, abundance, status and trends) is included in <u>Appendix F</u>. These wildlife species may also serve as a performance measure to monitor and evaluate the results of implementing future management strategies and actions.

Ecoregion wildlife/land managers will review the conditions described below to plan and, where appropriate, guide future enhancement/protection actions on riparian wetland habitats. Specific desired future conditions, however, are identified and developed within the context of individual management plans at the subbasin level.

Wildlife/land managers have a wide array of conditions to consider. Recognizing the variation between existing riparian wetland habitat and the dynamic nature of this habitat type, recommended conditions for riparian wetland habitat focus on the following habitat/ anthropogenic attributes:

- 1. The presence and/or height of native hydrophytic shrubs and trees
- 2. Shrub and/or tree canopy structure, tree species and diameter (DBH)
- 3. Distance between roosting and foraging habitats
- 4. Human disturbance

Ecoprovince wildlife/land managers recommend the following range of conditions for the specific riparian wetland habitat attributes:

- > Greater than 60 percent tree canopy closure
- Mature deciduous trees greater than 160 feet in height and 21 inches DBH
- > Greater than 10 percent young cottonwoods
- > Tree cover less than 20 percent
- > 30 to 80 percent native shrub cover
- > Multi-structured shrub canopy greater than 3 feet in height
- Snags greater than 16 inches DBH

4.1.2.2.5.4 Agriculture

Agricultural habitat varies substantially in composition among the cover types it includes. Cultivated cropland includes at least 50 species of annual and perennial plants, and hundreds of varieties ranging from vegetables such as carrots, onions, and peas to annual grains such as wheat, oats, barley, and rye. Row crops of vegetables and herbs are characterized by bare soil, plants, and plant debris along bottomland areas of streams and rivers and areas having sufficient water for irrigation. Annual grains, such as barley, oats, and wheat are typically

produced in almost continuous stands of vegetation on upland and rolling hill terrain without irrigation.

Improved pastures are used to produce perennial herbaceous plants for grass seed and hay. Alfalfa and several species of fescue and bluegrass, orchardgrass (*Dactylis glomerata*), and timothy (*Phleum pratensis*) are commonly seeded in improved pastures. Grass seed fields are single-species stands, whereas pastures maintained for haying are typically composed of several species.

The improved pasture cover type is one of the most common agricultural uses in and is produced with and without irrigation. Unimproved pastures are predominantly grassland sites often abandoned fields that have little or no active management such as irrigation, fertilization, or herbicide applications. These sites may or may not be grazed by livestock. Unimproved pastures include rangelands planted to exotic grasses that are found on private land, state wildlife areas, federal wildlife refuges, and CRP sites. Grasses commonly planted on CRP sites include crested wheatgrass (*Agropyron cristatum*), tall fescue (*F. arundinacea*), perennial bromes (*Bromus* spp.), and wheatgrasses.

Intensively grazed rangelands have been seeded to intermediate wheatgrass (*Elytrigia intermedia*), crested wheatgrass to boost forage production, or are dominated by increaser exotics such as Kentucky wheatgrass or tall oatgrass (*Arrhenatherum elatius*). Other unimproved pastures have been cleared and intensively farmed in the past, but are allowed to convert to other vegetation. These sites may be composed of uncut hay, litter from previous seasons, standing dead grass and herbaceous material, invasive exotic plants including tansy ragwort (*Senecio jacobea*), thistle (*Cirsium* spp.), Himalaya blackberry (*Rubus discolor*), and Scot's broom (*Cytisus scoparius*) with patches of native black hawthorn, snowberry, spirea (*Spirea* spp.), poison oak (*Toxicodendron diversilobum*), and various tree species, depending on seed source and environment.

Because agriculture is not a focal wildlife habitat type and there is little opportunity to effect change in agricultural land use at the landscape scale, Ecoprovince and subbasin planners did not conduct a full-scale analysis of agricultural condition. However, agricultural lands converted to CRP can significantly contribute toward benefits to wildlife habitat and other species that utilize agricultural lands (Appendix E, <u>Table 32</u>). The extent of agricultural areas prior to 1850 and today (including CRP lands) is illustrated in <u>Figure 23</u> and <u>Figure 24</u>.

4.1.2.2.5.5 Caves, Cliffs and Talus Slopes

Cliffs, caves, and talus slopes are very important and provide unique habitat for many birds and reptile species. Because vast areas of shrubsteppe habitat are virtually treeless, rock outcroppings provide critical nesting habitat for several raptor species. Rock outcroppings are also used by reptiles for thermoregulation. Barren ground such as steep canyon walls and cliffs can offer protective habitat for numerous species of wildlife. This may include nesting and roosting habitat, perches for hunting, and areas for hibernating in the winter.

The Columbia River has sheer cliffs along much of its length that provide roosts for some bat species and nest sites for some bird species. Cliff-dwelling bats and birds forage in the adjacent steppe and over the river. The cliffs themselves are in little danger of development, but cliff-dwelling animals may be affected by habitat alteration of the surrounding steppe and the riparian strip (Cassidy 1997). Species that rely on the combination of sheer cliffs and large rivers have no alternate refuge. An important management consideration is the maintenance of the

continuity of riparian areas and protection of the link between cliffs, caves, and talus slopes and adjacent steppe.

4.2 Conservation Assessment by Vegetation Zone [Need to edit this section with correct information]

The status of vegetation zones within the Ecoprovince and adjacent provinces is illustrated in Figure 25. Ecoprovince land adjacent ands identified in the Ecoregional Conservation Assessment (ECA) are illustrated in Figure 26 [Need this map]. ECA Class 1 lands are located in the Palouse steppe vegetation zone (Palouse subbasin) and in the canyon grassland steppe, central arid steppe, and wheatgrass/fescue steppe vegetation zones within the Lower Snake subbasin.

ECA Class 1 lands within the Palouse steppe vegetation zone (Palouse subbasin) have been converted to agriculture except for a small area in the northern end of the subbasin near the Turnbull NWR. Similarly, lands within the central arid steppe and wheatgrass/fescue steppe vegetation zones are primarily agriculture. The largest parcel of ECA Class 1 lands within the Ecoprovince not under agricultural production lies within the canyon grassland steppe vegetation zone located in the Lower Snake subbasin.

The result of combining ECA class data with Washington GAP/IBIS statistics, vegetation zone information, and land ownership data is that ECA Class 1 lands overlap approximately 7,383 acres of high protection status and 8,443 acres of medium protection status (IBIS 2003) wheatgrass/ fescue steppe habitat currently owned and managed by BLM (Figure ___) within the Lower Snake subbasin. No overlap exists between ECA Class 1 lands and GAP/IBIS high and medium protection status areas in the Palouse subbasin or any other area or vegetation zone within the Ecoprovince (Figure ___ and Figure ___).

4.3 Factors Impacting Focal Habitats and Wildlife Species

The principal post-settlement conservation issues affecting focal habitats and wildlife populations include habitat loss and fragmentation resulting from conversion to agriculture, habitat degradation and alteration from livestock grazing, invasion of exotic vegetation, and alteration of historic fire regimes. Anthropogenic changes in shrub and grass dominated communities has been especially severe in the state of Washington, where over half the native shrubsteppe has been converted to agricultural lands (Dobler *et al.* 1996). Similarly, little remains of the interior grasslands that once dominated the Ecoprovince.

Unlike forest communities that can regenerate after clearcutting, shrubsteppe and interior grasslands that have been converted to agricultural crops are unlikely to return to a native plant communities even if left idle for extended periods because upper soil layers (horizons) and associated microbiotic organisms have largely disappeared due to water and wind erosion and tillage practices. Furthermore, a long history of grazing, fire, and invasion by exotic vegetation has altered the composition of the plant community within much of the extant shrubsteppe and grassland habitat in this region (Quigley and Arbelbide 1997; Knick 1999).

The loss of once extensive interior grasslands and shrubsteppe communities has substantially reduced the habitat available to a wide range of habitat dependent obligate wildlife species including several birds found only in these community types (Quigley and Arbelbide 1997; Saab and Rich 1997). Sage sparrows, Brewer's sparrows, sage thrashers, and sage grouse are considered shrubsteppe obligates, while numerous other species such as grasshopper sparrow and sharp-tailed grouse are associated primarily with steppe/grassland vegetation. In a recent analysis of birds at risk within the interior Columbia Basin, the majority of species identified as of

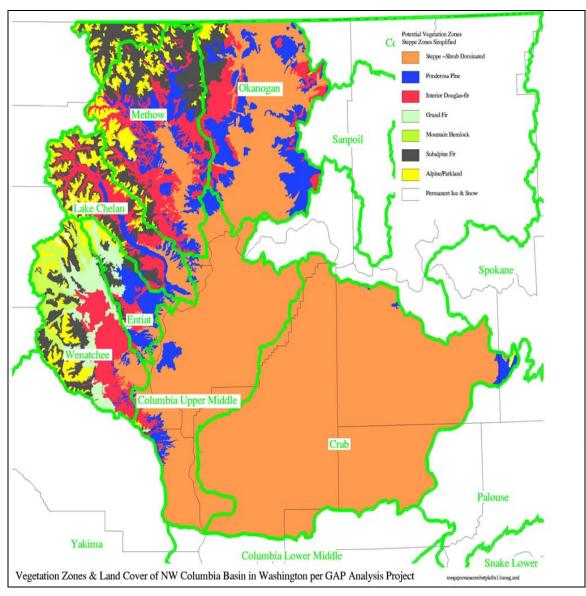


Figure 23. Pre-agricultural vegetation zones of the Columbia Cascade Ecoprovince, Washington (Cassidy 1997).

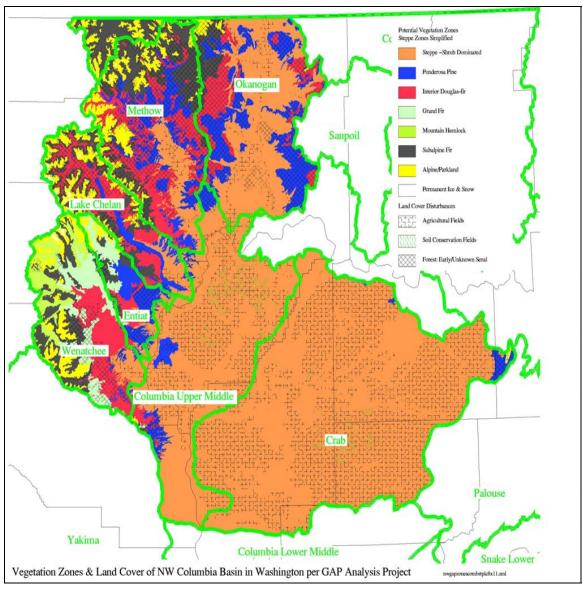


Figure 24. Post-agricultural vegetation zones of the Columbia Cascade Ecoprovince, Washington (Cassidy 1997).

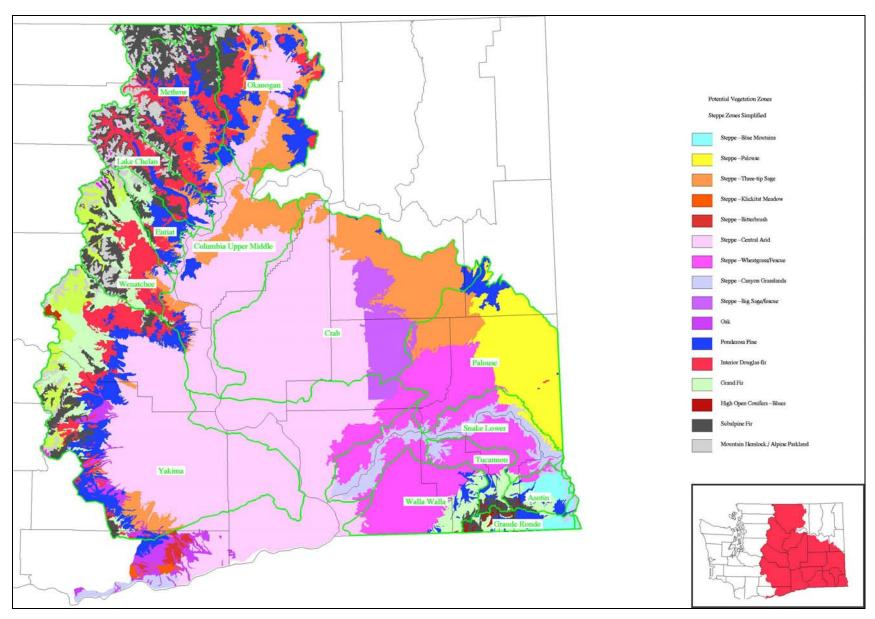
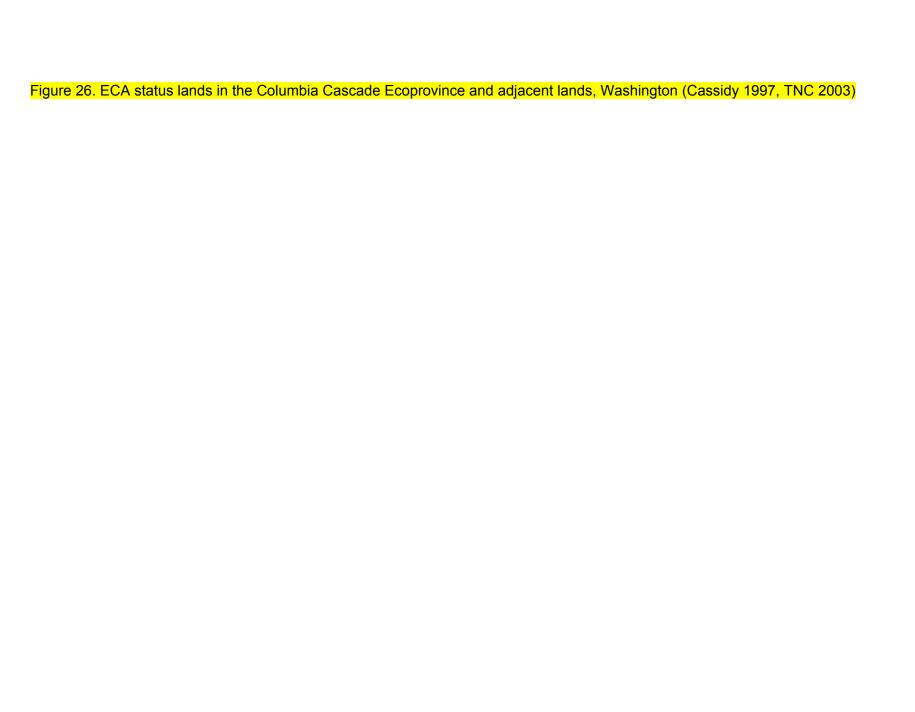


Figure 25. Vegetation zones in the Columbia Cascade Ecoprovince and adjacent lands, Washington (Cassidy 1997; TNC 2003).



high management concern were shrubsteppe/grassland species. Moreover, according to the North American Breeding Bird Survey, over half these species have experienced long-term population declines (Saab and Rich 1997).

Ecoprovince level planners reviewed the subbasin summaries (NPPC 2002a-g) for information on factors impacting focal habitats and limiting wildlife populations and abundance (<u>Table_16</u>). Technical experts involved in providing information for the subbasin summaries identified nine habitat/wildlife-related limiting factors, including mismanaged livestock grazing, agricultural development, the spread of exotic vegetation, fire suppression, road development, hydropower development, residential development/urbanization, mining, and timber harvest.

Residential development and hydropower development were identified as limiting factors in 86 percent of the subbasins, while mining and exotic vegetation were identified in only 43 percent. The limiting factors analysis also indicates that the Entiat and Methow subbasins contain the highest number of limiting factors (seven each) in the Ecoprovince, while the Wenatchee and Crab subbasins contain the fewest (four each). Clearly, residential development, hydropower development, and agriculture are common limiting factors that are pervasive throughout the entire Ecoprovince.

4.3.1 Livestock Grazing

The legacy of livestock grazing throughout the entire Columbia Plateau, including the Columbia Cascades Ecoprovince, has had widespread and severe impacts on vegetation structure and composition. Disturbance plays an important role in determining successional pathways in shrubsteppe communities (Daubenmire 1970; Smith *et al.* 1995). One of the most severe impacts has been the increased spread of exotic plants. Excessive grazing by livestock can reduce the abundance of some native plants while increasing that of others and can allow exotic species to enter and in some cases dominate communities (Branson 1985). The effects of livestock grazing on shrubsteppe vegetation can influence use of sites by birds and other wildlife species, although the direction of influence (positive or negative) may vary (Saab *et al.* 1995). Moreover, invasion of exotic plants changes floristics and vegetation structure and can have adverse effects on site use by some wildlife species (Knick and Rotenberry 1995).

Shrub density and annual cover increase, whereas bunchgrass density decreases with livestock use. Repeated or intense disturbance, particularly on drier sites, leads to cheatgrass dominance and replacement of native bunchgrasses. Dry and sandy soils are sensitive to grazing, with needle-and-thread replaced by cheatgrass at most sites. In recent years, USDA programs have supported conversion of agricultural fields to modified steppe/grasslands through the Conservation Reserve Program; however, in most cases these modified grasslands lack floristic and structural diversity.

Grasslands and grazing animals have coexisted for millions of years. Large migratory herbivores, like the bison, are integral to the functioning of grassland ecosystems. Through grazing, these animals stimulate regrowth of grasses and remove older, less productive plant tissue. Thinning of older plant tissues allows increased light to reach younger tissues, which promotes growth, increased soil moisture, and improved water-use efficiency of grass plants (Frank *et al.* 1998:518).

Grazing by domestic livestock can replicate many of these beneficial effects, but the herding and grazing regimes used to manage livestock can also harm grasslands by concentrating their impacts. Given the advantages of veterinary care, predator control, and water and feed supplements, livestock are often present in greater numbers than wild herbivores and can put

Table 16. Wildlife habitat limiting factors analysis for the Columbia Cascade Ecoprovince, Washington (Source: NPPC 2002a-g).

Subbasin	Limiting Factor										
	Residential Development	Fire Suppression	Livestock Grazing	Road Development	Hydropower Development	Exotic Vegetation	Agriculture	Mining	Timber Harvest	Number of Limiting Factors Identified in Subbasin	
Entiat	Yes	Yes	Yes	Yes	Yes	Yes	No	No	Yes	7	
Lake Chelan	Yes	Yes	Yes	No	Yes	Yes	Yes	No	No	6	
Wenatchee	No	Yes	No	Yes	No	No	No	Yes	Yes	4	
Methow	Yes	No	Yes	Yes	Yes	No	Yes	Yes	Yes	7	
Okanogan	Yes	Yes	No	No	Yes	No	Yes	Yes	Yes	6	
Upper Middle Mainstem Columbia River	Yes	No	Yes	No	Yes	Yes	Yes	No	No	5	
Crab	Yes	No	No	Yes	Yes	No	Yes	No	No	4	
Number of Subbasins in Which Limiting Factor was Identified	6	4	4	4	6	3	5	3	4		

higher demands on the ecosystem. In addition, herds of domestic cattle, sheep, and goats do not replicate the grazing patterns of herds of wild grazers. Use of water pumps and barbed wire fences has led to more sedentary and often more intense use of grasslands by domestic animals (Frank *et al.* 1998:519, citing McNaughten 1993). Grazing animals in high densities can destroy vegetation, change the balance of plant species, reduce biodiversity, compact soil and accelerate soil erosion, and impede water retention, depending on the number and breed of livestock and their grazing pattern (Evans 1998:263).

Livestock currently graze much of the steppe dominated shrubsteppe habitat. Drier steppe/grasslands, those with shallower soils, steeper topography, or hotter, drier environments, were more intensively grazed and for longer periods than were deep-soil grasslands (Tisdale 1986). Evidently, these drier native bunchgrass grasslands changed irreversibly to persistent introduced annual grasses and forbs. In an effort to increase forage production, some native bunchgrass plant communities and shrubsteppe habitats were either inter-seeded or converted to intermediate wheatgrass, or more commonly, crested wheatgrass (*Agropyron cristatum*), further reducing the floristic quality and the amount of native habitats.

One of the most visible and useful indicators of degradation of grazing lands is soil erosion. High densities of livestock or poor management of herds diminish vegetative cover and contribute to erosion. This eventually will reduce the productivity of the grassland, although some areas with deep soils can withstand high rates of erosion for considerable time.

The long-term effects of grazing in ponderosa pine forests on resident bird species, such as pygmy nuthatch, are difficult to predict. On one hand, grazing can reduce grass cover and plant litter that in turn can enhance survival of pine seedlings and reduce the frequency of low-intensity ground fires. On the other hand, heavy grazing can also change the recruitment dynamics of ponderosa pines that eventually would be used for breeding, roosting, and foraging and also alter the frequency of high-intensity crown fires (Ghalambor 2003).

4.3.2 Agriculture

Conversion of shrubsteppe communities to agricultural purposes throughout the Ecoprovince, and eastern Washington in general, has resulted in a fragmented landscape with few extensive tracts of interior grassland or shrubsteppe remaining (Dobler *et al.* 1996).

Agricultural land uses in the Ecoprovince include dry land wheat farms, irrigated agricultural row crop production, and irrigated agriculture associated with fruit and livestock production (alfalfa and hay). Agriculture conversions concentrated in low elevation valleys have significantly affected valley bottom grasslands, shrublands, and cottonwood dominated riparian areas. Agricultural development has altered or destroyed vast amounts of native steppe/grassland and shrubsteppe habitat in the lowlands and fragmented riparian wetland habitat within the Ecoprovince. Agricultural operations have also increased sediment loads and introduced herbicides and pesticides into streams.

Conversion of any wildlife habitat type to agriculture adversely affects wildlife in two ways: native habitat in most instances is permanently lost, and remaining habitat is isolated and embedded in a highly fragmented landscape of multiple land uses, particularly agriculture.

Although the magnitude of agricultural conversion of Washington's shrubsteppe is impressive, its effect on wildlife may be magnified by a pattern of land alteration that has resulted in extreme fragmentation of remaining habitats. Species tend to evolve in concert with their surroundings, and for shrubsteppe wildlife this means that species adapted to expansive landscapes of steppe

and shrubsteppe communities. When landscapes are fragmented by conversion to land use types different from what occurred naturally, wildlife dependent upon the remnant native habitat may be subjected to adverse population pressures, including:

- isolation of breeding populations;
- > competition from similar species associated with other, now adjacent, habitats;
- increased predation by generalist predators;
- increased nest loss through parasitism by brown-headed cowbirds;
- creation of population sinks; and
- increased conflict between wildlife species and economic agricultural crops, i.e., crop depredation.

Fragmentation of previously extensive landscapes can influence the distribution and abundance of birds through redistribution of habitat types and through the pattern of habitat fragmentation, including characteristics such as decreased patch area and increased habitat edge (Ambuel and Temple 1983; Wilcove *et al.* 1986; Robbins *et al.* 1989; Bolger *et al.* 1991, 1997). Fragmentation also can reduce avian productivity through increased rates of nest predation (Gates and Gysel 1978; Wilcove 1985), increased nest parasitism (Brittingham and Temple 1983; Robinson *et al.* 1995), and reduced pairing success of males (Gibbs and Faaborg 1990; Villard *et al.* 1993; Hagan *et al.* 1996).

It is not known to what extent these population pressures affect birds and other wildlife species in fragmented shrubsteppe environments, although a recent study from Idaho (Knick and Rotenberry 1995) suggests that landscape characteristics influence site selection by some shrubsteppe birds. Most research on fragmentation effects on birds has occurred in the forests and grasslands of eastern and central North America, where conversion to agriculture and suburban/urban development has created a landscape quite different from that which existed previously. The potential for fragmentation to adversely affect shrubsteppe wildlife in Washington warrants further research.

Even though the conversion of native habitats to agriculture severely impacted native wildlife species such as the sharp-tailed grouse, agriculture did provide new habitat niches that were quickly filled with introduced species such as the ring-necked pheasant (*Phasianus colchicus*) chukar (*Alectoris chukar*), and the gray partridge (*Perdix perdix*). Moreover, native ungulate populations took advantage of new food sources provided by croplands and either expanded their range or increased in number (J. Benson, [agency?], personal communication, 1999). Wildlife species/populations that could adapt to and/or thrived on "edge" habitats increased with the introduction of agriculture until the advent of "clean farming" practices and monoculture cropping systems.

4.3.3 Exotic Vegetation

No study to date has investigated how the establishment or control of non-native plants influences cavity-nesting bird species in ponderosa pine forests (Ghalambor 2003). Some techniques employed to control non-native plants such as prescribed fires are expected to have little or no effect as long as these fires are low intensity ground fires. To the extent that establishment of non-native plants alters the recruitment of trees used for foraging or nesting, such as ponderosa pine, there could be long-term impacts (Ghalambor 2003).

The number and abundance of introduced species is an indicator of biodiversity condition. At the regional scale, the growing threat of invasive species in shrubsteppe and other Ecoprovince habitats may bode ill for carbon storage. For example, recent experiments suggest that crested wheatgrass, a shallow-rooted grass introduced to North American prairies from North Asia to

improve cattle forage, stores less carbon than native perennial prairie grasses with their extensive root systems (Christian and Wilson 1999:2397). Noxious weeds, primarily yellow star thistle, spotted and diffuse knapweed, rush skeleton weed, leafy spurge [please edit if these species are incorrect and/or not prevalent in the Ecoprovince] and introduced annual grasses are pervasive and have taken over thousands of acres of wildlife habitat within the Ecoprovince.

Yellow star thistle displaces native plant species and reduces plant diversity (Lacey *et al.* 1974) and when in solid stands can drastically reduce forage production for wildlife. Birds, wildlife, humans, domestic animals, whirlwinds, and vehicles may transport the seeds. A single plant may produce up to 150,000 seeds. Approximately 90 percent of the seed falls within 2 feet of the parent plant (Roche 1991). Of these seeds, 95 percent are viable, and 10 percent can remain viable for 10 years (Callihan *et al.* 1993). Yellow star thistle is deep rooted and grows more rapidly than most perennial grasses and will grow twice as fast as annual grasses (Sheley and Larson 1995). Yellow star thistle can accelerate soil erosion and surface runoff (Lacey *et al.* 1989) that eventually flows into salmonid bearing streams within the Ecoprovince.

Knapweeds are members of the *Asteraceae* family and are problematic within the Ecoprovince [Is this true?]. Spotted knapweed is a deep tap-rooted perennial that lives up to nine years (Boggs and Story 1987). Seeds germinate in the spring and fall when moisture and temperatures are suitable (Watson and Renney 1974). Wind, humans, animals, and vehicles spread knapweed seeds.

Watson and Renney (1974) found that spotted knapweed decreased bluebunch wheatgrass by 88 percent. Elk use was reduced by 98 percent on range dominated by spotted knapweed compared to bluebunch-dominated sites (Hakim 1979). Similarly, diffuse knapweed reduces the biodiversity of plant populations, increases soil erosion (Sheley *et al.* 1997), threatens Natural Area Preserves (Schuller 1992) and replaces wildlife forage on range and pasture.

Rush skeletonweed is also in the *Asteraceae* family. It can be a perennial, a biennial, or a short-lived perennial, depending on its location. The seeds are adapted to wind dispersal but are also spread by water and animals. Rush skeletonweed can also spread by its roots. Rush skeletonweed reduces forage for wildlife. Its extensive root system enables it to compete for the moisture and nutrients that grasses need to flourish.

Leafy spurge is a perennial belonging to the *Spurge* family. The root system can penetrate the soil 8 to 10 feet and will spread horizontally enabling plant colonies to increase in size to out compete more desirable native vegetation for space, nutrients, water, and sunlight. The seeds are in a capsule and, when dry, the plant can project the seeds as far as15 feet. Seeds may be viable in the soil up to 8 years. Like most weed species, leafy spurge is spread by vehicles, mammals, and birds. Leafy spurge root sap gives off a substance that inhibits the growth of grasses and reduces forage for wildlife.

Annual grasses such as cheatgrass, bulbous bluegrass, medusa head, and others have become naturalized throughout the Ecoprovince [Is this true?] and have either completely displaced or compete heavily with native grasses and forbs in most areas. Although annual grasses can be potential forage for big game and some bird species, they severely impact native plant communities and can add significantly to the fire fuel load resulting in hotter wildfires that increase damage to native vegetation.

4.3.4 Fire

Fire is a natural occurrence in most shrubsteppe ecosystems and has been one of the primary tools humans have used to manage this habitat type. Fire prevents woody vegetation from encroaching, removes dry vegetation, and recycles nutrients. Conversely, fire suppression allows shrubs and trees to encroach/increase on areas once devoid of woody vegetation and/or promotes decadence in undisturbed native steppe/grassland communities. Although fire can benefit steppe/grassland habitat, it can be harmful too—particularly when fires become much more frequent than is natural. If too frequent, fire can remove plant cover and increase soil erosion (Ehrlich *et al.* 1997:201) and can promote the spread of annual grasses to the detriment of native plants (Whisenant 1990).

Fires covering large areas of shrubsteppe habitat can eliminate shrubs and their seed sources and create grassland habitat to the detriment of sage dependent wildlife species such as sage grouse. Fires that follow heavy grazing or repeated early season fires can result in annual grasslands of cheatgrass, medusahead, knapweed, and/or yellow starthistle. In Ecoprovince forest habitats, fire suppression has resulted in the loss of climax forest communities and, in some instances, wildlife species diversity by allowing the spread of shade tolerant species such as Douglas-fir and grand fir. Prior to fire suppression, wildfires kept shade-tolerant species from encroaching on established forest communities. The lack of fire within the ecosystem has resulted in significant changes to the forest community and has negatively impacted wildlife. Changes in forest habitat components have reduced habitat availability, quality, and utilization for wildlife species dependent on timbered habitats.

Long-term fire suppression can lead to changes in forest structure and composition, and result in the accumulation of fuel levels that can lead to severe crown fires that replace entire stands of trees. The higher elevation forests have evolved with high fire severity regimes, and fire suppression effects are not detectable. Thunderstorms bring lightning ignition to forested areas susceptible to fire. Recreational use accounts for 60 percent of fire ignitions in the Chiwawa River watershed (25-year period approximately 1972-1997) (NPPC 2002c). As forest stands become more layered, homogenous, and loaded, the potential for catastrophic fire increases. Attempts to restore ponderosa pine forests to their pre- European structure and function (i.e. conditions prior to forest suppression) should have positive impacts on some resident bird species, such as pygmy nuthatch, but too little information is currently available (Ghalambor 2003).

Because fire is an important natural process in ponderosa pine forests and is an important factor in creating snags, the restoration of natural fire regimes has been proposed as a management tool (e.g. Covington and Moore 1994; Arno *et al.* 1995; Fule and Covington 1995). In particular, the use of prescribed fires to reduce fuel loads has been suggested as being necessary in order to return fire regimes to more "natural" conditions (e.g. Covington and Moore 1994; Arno *et al.* 1995). Because frequent, low intensity ground fires play an important role in maintaining the character of natural ponderosa woodlands (Moir *et al.* 1997), prescribed low intensity ground fires are presumed to have beneficial effects on the resident bird species such as pygmy nuthatch. The current level of information makes it difficult to accurately predict the effects of fire on some species of resident birds. However, it seems reasonable to conclude that low intensity ground fires would have little or no negative effects, whereas high intensity crown fires would have significant negative short-term effects because of the reduction in foraging habitat.

4.3.5 Road Development

More than 65 species of terrestrial vertebrates in the interior Columbia River Basin have been identified as being negatively affected by road-associated factors (Wisdom *et al.* 2000), which can negatively affect terrestrial vertebrate habitats and populations as well as water quality and fish populations. Road densities and placement can have a negative impact on elk use of important habitat (Perry and Overly 1977).

Habitat fragmentation, due to road construction and improper culvert placement, has also prevented migration of fish and amphibian species within and/or between some subbasin tributaries. Increasing road densities can reduce big game habitat effectiveness or increase vulnerability to harvest. Motorized access facilitates firewood cutting and commercial harvest, which can reduce the suitability of habitats surrounding roads to species that depend on larger trees, snags, or logs (USFS 2000). Roads also aid the spread of noxious weeds.

According to the Okanogan Subbasin Summary (NPPC 2002e), road densities in that subbasin exceed 4 miles/mi². Sediment delivery is considered to be greater than natural erosion rates in road densities greater than this (Cederholm *et al.*1981). Sediment delivery from roads also depends on factors such as distance from the stream, slope, vegetative cover, and precipitation.

Overall road density in the Wenatchee subbasin is high in zones of human influence and riparian areas. Roads and motorized trails have significantly altered habitat for many species, particularly for grizzly bear, gray wolf, mule deer, elk, and lynx (NPPC 2002c). Species proximity to roads and trails also impacts their behavior. Road development and agriculture have also impacted riparian function.

4.3.6 Hydropower Development

Hydropower development on the Columbia Rivers provided water to develop the shrubsteppe habitat for irrigated croplands, orchards, vineyards, and pulp tree plantations. The Lower Snake and Columbia River dams impounded thousands of acres of riparian and shrubsteppe habitat, severely impacting wildlife species associated with those habitats. For example, Lewke (1975) estimated that the loss of riparian habitat caused by the impoundment of Lower Granite Dam resulted in a loss of habitat for 11,000 summer and 17,000 winter birds. There has been some recovery, but the carrying capacity for wildlife in the area has been undeniably lowered. Since impoundment, the recovery of riparian habitat has been slowed due to shallow soils along the current banks of the reservoir in comparison to soils formed in a natural riparian ecosystem. An estimated 147,123 habitat units (HUs) were lost as a result of the construction of the Lower Snake River dams and Chief Joseph and Grand Coulee dams (Table 17).

Table 17. Habitat units lost due to hydropower development on the Lower Snake and Columbia Rivers (NPPC 2000).

Chief Joseph		Grand Coulee		Lower Snake River			
Indicator Species HUs		Indicator Species	HUs	Indicator Species	HUs		
Sharp-tailed Grouse	2,290	Sage Grouse	2,746	Downy Woodpecker	365		
Mule Deer	1,992	Sharp-tailed Grouse	32,723	Song Sparrow	288		
Spotted Sandpiper 1,255		Ruffed Grouse	16,502	Yellow Warbler	927		
Sage Grouse	1,179	Mourning Dove	9,316	California Quail	20,508		
Mink	920	Mule Deer	27,133	Ring-necked	2,647		
				Pheasant			
Bobcat	401	White-tailed Deer	21,362	Canada Goose	2,040		
Lewis' Woodpecker	286	Riparian Forest	1,632				

Chief Joseph		Grand Coulee		Lower Snake River			
Indicator Species	HUs	Indicator Species	HUs	Indicator Species	HUs		
Ring-necked	239	Riparian Shrub	27				
Pheasant							
Canada Goose	213	Canada Goose Nest	74				
		Sites					
Yellow Warbler	58						
TOTAL	8,833	TOTAL	111,515	TOTAL	26,775		

The development and operation of the hydropower system has resulted in widespread changes in riparian, riverine, and upland habitats in the Upper Middle Mainstem Columbia River subbasin. Several habitat types have been reduced or altered while other habitat types, such as open water areas have increased as a result of hydropower development. Effects related to hydropower development and operations on wildlife and its habitats may be direct or indirect. Direct effects include stream channelization, inundation of habitat and subsequent reduction in some habitat types, degradation of habitat from water level fluctuations and construction and maintenance of power transmission corridors. Indirect effects include the building of numerous roads and railways, presence of electrical transmissions and lines, the expansion of irrigation, and increased access to and harassment of wildlife.

4.3.7 Development/Urbanization

In addition to grazing and agriculture, there have been permanent losses of habitats due to urban and rural residential growth. Urban sprawl is a concern for resource managers as indicated by the growing number of ranchettes, subdivisions, subdivided cropland, and floodplain encroachment. These areas often occur near wooded areas, lakes, or streams. The increasing number of dwellings poses a threat to water quality due to the increased amount and dispersion of potential nutrient sources immediately adjacent to waterways.

Residential/urban sprawl has resulted in the loss of large areas of habitat in the Upper Middle Mainstem Columbia River subbasin and increased the harassment of wildlife. Specifically, sprawl has eliminated large areas of lowland wintering range of native wildlife (NPPC 2002f). Disturbance by humans in the form of highway traffic, noise and light pollution, and various recreational activities have the potential to displace wildlife and force them out of their native areas or forces them to use less desirable habitat.

Recreational activities can negatively impact bird populations through the accidental and purposeful taking of individuals, habitat modification, changes in predation regimes, and disturbance (Knight and Cole 1995; Marzluff 1997). Some species of resident birds, such as pygmy nuthatch, may experience moderate decreases in population abundance and productivity in response to impacts associated with established campsites (Ghalambor 2003). Impacts associated with camping that might negatively influence resident birds include changes in vegetation, disturbance of breeding birds, and increases in the number of potential nest predators (Marzluff 1997).

4.3.8 Mining

No study to date has considered the effects of mining on cavity nesting birds. However, mining or any related activity that resulted in a significant loss of snags or reduced the number of large mature trees could have negative consequences. Mining could also have negative consequences on resident birds, such as pygmy nuthatch, by disrupting breeding birds (Ghalambor 2003).

[If this is a limiting factor, please add more text. The subbasin summaries that mentioned mining as a limiting factor contained no detailed information explaining why]

4.3.9 Timber Harvest

The effects of timber harvesting on bird communities as a whole may have both beneficial and negative effects. Because timber harvesting changes the structure, density, age, and vegetative diversity within forests, the new habitats created following timber harvesting activities may be either suitable or unsuitable to different species of birds (Ghalambor 2003). Furthermore, the type of timber harvesting (e.g. clear-cut, partial-cut, strip-cut) may also have differential consequences on the local bird community. Timber harvesting (including the cutting of standing dead trees for firewood) is likely to be the primary human activity influencing snag availability, and therefore the most important risk factor for cavity nesting birds such as pygmy nuthatches.

4.3.10 Limiting Factors by Wildlife Habitat Type

4.3.10.1 Ponderosa Pine

- Reduction of old forest stages and large diameter trees and snags from timber harvesting, particularly at low elevations.
- Loss and degradation of properly functioning ecosystems where there is encroachment of urban and residential development.
- Habitat degradation from fire suppression/exclusion, particularly declines in characteristic herbaceous and shrub understories from increased density of small shade-tolerant trees.
- High risk of loss of remaining ponderosa pine overstories from stand-replacing fires due to high fuel loads in densely stocked understories.
- Overgrazing contributing to lack of recruitment of sapling trees, particularly pines.
- Invasion of exotic plants contributing to alteration of understory conditions and increase in fuel loads.
- Some areas are among the most popular and intensively used recreation sites in the west.
- Fragmentation of remaining tracts negatively impacts species with large area requirements.
- Hostile landscapes, particularly those in proximity to agricultural and residential areas, may have high density of nest parasites (brown-headed cowbird), exotic nest competitors (European starling), and domestic predators (cats), and may be subject to high levels of human disturbance.
- Restoration issues such as techniques (mowing, thinning, burning) and timing (spring/summer versus fall) of understory removal which is especially detrimental to single-clutch species.

4.3.10.2 Shrubsteppe

- There are a substantial number of obligate and semi-obligate landbird species; thus, threats to the habitat jeopardize the persistence of these species.
- Extensive permanent habitat conversions of shrubsteppe (e.g., approximately 60 percent of shrubsteppe in Washington [Dobler *et al.* 1996]) to other uses (e.g., agriculture, urbanization).
- Fragmentation of remaining tracts of moderate to good quality shrubsteppe habitat.
- Habitat degradation from intensive grazing and invasion of exotic plant species, particularly annual grasses such as cheatgrass and woody vegetation such as Russian olive.
- Loss and degradation of properly functioning shrubsteppe ecosystems where there is encroachment of urban and residential development.

- Most of the remaining shrubsteppe in Washington is in private ownership (57 percent).
- Best sites for healthy sagebrush communities (deep soils, relatively mesic conditions) are also best for agricultural productivity; thus, past losses and potential future losses are great.
- Loss of big sagebrush communities to brush control.
- Loss and reduction of cryptogamic crusts, which help maintain ecological integrity of shrubsteppe communities.
- Conversion of Conservation Reserve Program (CRP) lands back to cropland.
- Hostile landscapes, particularly those in proximity to agricultural and residential areas may have high density of nest parasites (brown-headed cowbird) and domestic predators (cats), and may be subject to high levels of human disturbance.
- Agricultural practices that cause direct or indirect mortality and/or reduce bird productivity.
- Fire management, either suppression or over-use.
- Invasion and seeding of crested wheatgrass which reduces habitat availability.

4.3.10.3 Eastside (Interior) Riparian Wetlands

- Habitat loss due to numerous factors such as riverine recreational developments, inundation from impoundments, cutting and spraying for eased access to water courses, gravel mining, etc.
- Habitat alteration from 1) hydrological diversions and control of natural flooding regimes (e.g., dams) resulting in reduced stream flows and reduction of overall area of riparian habitat, loss of vertical stratification in riparian vegetation, and lack of recruitment of young cottonwoods, ash, willows, etc., and 2) stream bank stabilization which narrows stream channel, reduces the flood zone, and reduces extent of riparian vegetation.
- Habitat degradation from livestock overgrazing which can widen channels, raise water temperatures, reduce understory cover, etc.
- Habitat degradation from conversion of native riparian shrub and herbaceous vegetation to invasive exotics such as reed canary grass, purple loosestrife, perennial pepperweed, salt cedar, indigo bush, and Russian olive.
- Fragmentation and loss of large tracts necessary for area-sensitive species such as yellow-billed cuckoo.
- Hostile landscapes, particularly those in proximity to agricultural and residential areas, may have high density of nest parasites (brown-headed cowbird), exotic nest competitors (European starling), and domestic predators (cats), and be subject to high levels of human disturbance.
- High energetic costs associated with high rates of competitive interactions with European starlings for cavities may reduce reproductive success of cavity-nesting species such as Lewis' woodpecker, downy woodpecker, and tree swallow, even when outcome of the competition is successful for these species.
- Recreational disturbances (e.g., ORVs), particularly during nesting season, and particularly in high-use recreation areas.

The World Resources Institute (WRI) summarized a variety of human-induced pressures that affect global ecosystems (<u>Table 18</u>). A corresponding analogy may be drawn for the Columbia Cascade Ecoprovince in that the principal pressure on resources in some areas of the Ecoprovince is simple overuse—too much logging, grazing, or recreational/residential development. Overuse not only depletes the plants and wildlife that inhabit the Ecoprovince, but also can fragment wildlife habitats and disrupt their integrity—all factors that diminish their productive capacity. Outright conversion of forests, shrubsteppe, and wetlands to agriculture or other uses is another principal pressure reshaping terrestrial habitat in the Ecoprovince.

Table 18. Primary human-induced pressures on ecosystems (WRI 2000:19).

Ecosystem	Pressures	Causes
Agroecosystems	 Conversion of farmland to urban and industrial uses Water pollution from nutrient runoff and siltation Water scarcity from irrigation Degradation of soil from erosion, shifting cultivation, or nutrient depletion Changing weather patterns 	 Population growth Increasing demand for food and industrial goods Urbanization Government policies subsidizing agricultural inputs (water, research, transport) and irrigation Poverty and insecure tenure Climate change
Forest Ecosystems	 Conversion or fragmentation resulting from agricultural or urban uses Deforestation resulting in loss of biodiversity, release of stored carbon, air and water pollution Acid rain from industrial pollution Invasion of nonnative species Overextraction of water for ag, urban, and industrial uses 	 Population growth Increasing demand for timber, pulp, and other fiber Government subsidies for timber extraction and logging roads Inadequate valuation of costs of industrial air pollution Poverty and insecure tenure
Freshwater Systems	 Overextraction of water for agricultural, urban, and industrial uses Overexploitation of inland fisheries Building dams for irrigation, hydropower, and flood control Water pollution from agricultural, urban, and industrial uses Invasion of nonnative species 	 Population growth Widespread water scarcity and naturally uneven distribution of water resources Government subsidies of water use Inadequate valuation of costs of water pollution Poverty and insecure tenure Growing demand for hydropower
Grassland Ecosystems	 Conversion or fragmentation owing to agricultural or urban uses Induced grassland fires resulting in loss of biodiversity, release of stored carbon, and air pollution Soil degradation and water pollution from livestock herds Overexploitation of game animals 	 Population growth Increasing demand for agricultural products, especially meat Inadequate information about ecosystem conditions Poverty and insecure tenure

5.0 Biological Features

5.1 Focal Wildlife Species Selection and Rationale

Ecoprovincel and subbasin planners wanted to emphasize ecosystem management and include components of single-species and guild or indicator species management. This approach is based on the following assumption: a conservation strategy that emphasizes ecosystems is more desirable than one that emphasizes individual species. An emphasis on single-species conservation assumes that conservation of priority species supports ecosystem management because other species will likely benefit from actions implemented to conserve priority species. This assumption may be appropriate when priority species are associated with declining habitat

(e.g., old-growth forest, grasslands), degraded habitat (e.g., western riparian systems), or habitat features that are reduced across the landscape (e.g., snags).

Using the "course filter" (priority habitats) / "fine filter" (focal wildlife species) approach, Ecoprovince and subbasin planners believe there is a much greater likelihood of maintaining key habitat attributes and providing functioning ecosystems for wildlife because the most important habitat conditions and habitat attributes for wildlife are described through this expanded group of species. Subbasin planners refer to these species as "focal species" because they are the focus for describing desired habitat conditions and attributes. The rationale for using focal species is to draw immediate attention to habitat features and conditions most in need of conservation or most important in a functioning ecosystem.

Common species are representative of some habitat condition or feature that subbasin planners believe was important for wildlife species in a functioning ecosystem of that habitat type. In some instances, extirpated or nearly extirpated species (e.g., sage grouse) are included as focal species if subbasin planners believed they could potentially be reestablished and/or are highly indicative of some desirable habitat condition.

Although conservation is directed towards focal species, establishment of conditions favorable to focal species also will likely benefit a wider group of species with similar habitat requirements (Appendix E, <u>Table 29</u> to <u>Table 32</u>)

Monitoring of habitat attributes and focal species will provide a means of tracking progress towards conservation. Monitoring will provide essential feedback for demonstrating adequacy of conservation efforts on the ground, and guide the adaptive management component that is inherent in this approach.

Subbasin planners selected focal wildlife species using a combination of several factors including:

- primary association with focal habitats for breeding;
- specialist species that are obligate or highly associated with key habitat features/conditions important in functioning ecosystems;
- declining population trends or reduction in their historic breeding range (may include extirpated species);
- special management concern or conservation status such as threatened, endangered, species of concern, management indicator species, etc.; and
- professional knowledge on species of local interest.

A total of fourteen bird species and three mammalian species were chosen as focal or indicator species to represent three priority habitats in the Ecoprovince (<u>Table_19</u>). Focal species selection rationale and important habitat attributes are described in further detail in <u>Table_20</u>.

Table 19. Focal species selection matrix for the Columbia Cascade Ecoprovince, Washington.

Common Name	Focal	Status ²		Native	PHS	Partners	Game	
Common Name	Habitat [']	Federal	State	Species	1110	in Flight	Species	
Sage thrasher	SS	n/a	С	Yes	Yes	Yes	No	
Brewer's sparrow		n/a	n/a	Yes	No	Yes	No	
Grasshopper sparrow		n/a	n/a	Yes	No	Yes	No	
Sharp-tailed grouse		SC	Т	Yes	Yes	Yes	No	
Sage grouse		С	Т	Yes	Yes	No	No	

		Stat	us ²				
Pygmy rabbit		E	E	Yes	Yes	No	No
Mule deer		n/a	n/a	Yes	Yes	No	Yes
Willow flycatcher		SC	n/a	Yes	No	Yes	No
Lewis woodpecker		n/a	С	Yes	Yes	Yes	No
Red-eyed vireo	RW	n/a	n/a	Yes	No	No	No
Yellow-breasted chat		n/a	n/a	Yes	No	No	No
Red-winged blackbird		n/a	n/a	Yes	No	No	No
American beaver		n/a	n/a	Yes	No	No	Yes
Pygmy nuthatch		n/a	n/a	Yes	No	No	No
Gray flycatcher	PP	n/a	n/a	Yes	No	No	No
White-headed woodpecker		n/a	С	Yes	Yes	Yes	No
Flammulated owl		n/a	С	Yes	Yes	Yes	No

¹ SS = Shrubsteppe; RW = Riparian Wetlands; PP = Ponderosa pine

5.2 Wildlife Species

The IBIS data suggest there are an estimated 367 wildlife species that occur within the Ecoprovince (Appendix E, <u>Table 24</u>). Of these, sixteen species are non-native, and one [bighorn sheep (*Ovis canadensis*)] has been reintroduced. Forty-two wildlife species that occur in the Ecoprovince are listed federally or in the State of Washington as Threatened, Endangered, or a Candidate species (Appendix E, <u>Table 25</u>). Ninety-eight bird species are listed as Washington State Partners in Flight priority and focal species (Appendix E, <u>Table 26</u>). A total of 15 wildlife species were used to develop loss assessments for the initial mitigation due to the construction of Grand Coulee, Chief Joseph, and the Lower Snake River dams (<u>Table 17</u>). Fifty-seven wildlife species are managed by WDFW as game species [Need tribal input on tribal game species] (Appendix E, <u>Table 27</u>). <u>Table 28</u> (Appendix E) includes wildlife species associated with salmonids.

Although there is wildlife species redundancy between subbasins, there are some differences as well. <u>Table 21</u> illustrates species richness throughout the Ecoprovince and includes associations with riparian/wetland habitats and/or with salmonids. Differences in species richness can partially be explained as variation in biological potential and quality of habitats, amount/type and juxtaposition of remaining habitats, and robustness of data bases used to establish the species lists.

The Upper Middle Mainstem Columbia subbasin is unique among other subbasins in the Ecoprovince in that 100 percent of the species that occur in the Ecoprovince occurs in this subbasin [What does this indicate?]. Other distinctions in species richness can also be made. For example, the Crab subbasin contains the lowest percentage (86 percent) of species occurrence (n = 317) than any other subbasin in the Ecoprovince. Only 53 percent (n = 9) of amphibian species and 68 percent (n = 13) of reptiles that occur in the Ecoprovince occurs in the Okanogan subbasin [What does this indicate?].

² C = Candidate; SC = Species of Concern; T = Threatened; E = Endangered

Table 20. Focal species selection rationale and habitat attributes for the Columbia Cascade Ecoprovince, Washington.

Focal	Focal Habitat		Key Habitat Relationships		Life			
Species	Туре	Conservation Focus	Habitat Attribute (Vegetative Structure)	Comments	Requisite	Selection Rationale		
Sage thrasher			sagebrush cover 5-20%	not area-sensitive (needs > 40 ac); not impacted by cowbirds; high moisture sites w/ tall shrubs	Food, Reproduction	The sage thrasher is a shrub-steppe obligate species and an indicator of healthy, tall sagebrush dominated shrub-steppe habitat.		
			sagebrush height > 80 cm		Food, Reproduction			
			herbaceous cover 5-20%		Food, Reproduction			
			other shrub cover > 10%		Food, Reproduction			
			non-native herbaceous cover < 10%		Food, Reproduction			
Brewer's sparrow	Shrubsteppe	sagebrush cover	sagebrush cover 10-30%		Food, Reproduction	The Brewer's sparrow is a shrub-steppe obligate species and is an indicator of healthy sagebrush dominated shrub-steppe habitat.		
			sagebrush height > 60 cm		Food, Reproduction			
			herbaceous cover > 10%		Food, Reproduction			
			open ground > 20%		Food, Reproduction			
			non-native herbaceous cover < 10%		Food, Reproduction			
Grasshopper sparrow	Shrubsteppe	Native steppe/ grasslands	native bunchgrass cover > 15% and comprising > 60% of the total grass cover		Food, Reproduction	The grasshopper sparrow is an indicator of healthy steppe habitat dominated by native bunch grasses.		
Sharp-tailed grouse	Shrubsteppe	Deciduous trees and shrubs	mean VOR > 6"		Reproduction	Sharp-tailed grouse is a management priority species and an indicator of healthy steppe/shrub-steppe habitat w/ healthy imbedded mesic draws.		
			> 40% grass cover		Reproduction			
			> 30% forb cover		Reproduction			
			< 5% cover introduced herbaceous cover		Reproduction			

Food	Focal Habitat		Key Habitat Relationships		Life			
Focal Species	Туре	Conservation Focus	Habitat Attribute (Vegetative Structure)	Comments	Requisite	Selection Rationale		
			> 50% optimum area providing nest/brood cover		Reproduction			
			> 0.25 km between nest/brood rearing habitat and winter habitat		Reproduction			
			> 75% cover deciduous shrubs and trees		Winter			
			> 10% optimum area providing winter habitat		Winter			
Sage grouse	Shrubsteppe	diverse herbaceous understory, sagebrush cover	sagebrush cover 10-30%	area sensitive; needs large blocks	??	??		
			forb cover > 10%		<mark>??</mark>			
			open ground cover > 10%		<mark>??</mark>			
			non-native herbaceous cover < 10%		<mark>??</mark>			
Pygmy rabbit	Shrubsteppe	<mark>??</mark>	<mark>??</mark>	<mark>??</mark>	<mark>??</mark>	??		
Mule deer	Shrubsteppe	antelope bitterbrush	30-60% canopy cover of preferred shrubs < 5 ft.		Food	The mule deer is a management priority species and an indicator of healthy diverse shrub layer in east-slope shrub-steppe habitat.		
			number of preferred shrub species > 3					
			mean height of shrubs > 3 ft.					
			30-70% canopy cover of all shrubs < 5 ft.					
Willow flycatcher	Eastside (Interior) Riparian Wetlands	shrub density	dense patches of native vegetation in the shrub layer > 35 ft. ² in size and interspersed with openings of herbaceous vegetation	> 20 ac; frequent cowbird host; sites > 0.6 mi from urban/residential areas and > 3 mi from high-use cowbird areas	Reproduction	??		
			shrub layer cover 40-80%		Reproduction			
			shrub layer height > 3 ft. high		Reproduction			

Facal	Facal Habitat		Key Habitat Relationships		1:6-		
Focal Species	Focal Habitat Type	Conservation Focus	Habitat Attribute (Vegetative Structure)	Comments	Life Requisite	Selection Rationale	
			tree cover < 30%		Reproduction		
Lewis woodpecker	Eastside (Interior) Riparian Wetlands	large cottonwood trees/snags	> 0.8 trees/ac > 21" dbh	Dependent on insect food supply; competition from starlings detrimental	Food	??	
			canopy cover 10-40%				
			shrub cover 30-80-%				
Red-eyed vireo	Eastside (Interior) Riparian Wetlands	canopy foliage and structure	canopy closure > 60%		Food, Reproduction	The red-eyed vireo is an obligate species in riverine cottonwood gallery forests and an indicator of healthy canopy cover.	
			riparian zone of mature deciduous trees > 160 ft.		Food, Reproduction		
			> 10% of the shrub layer should be young cottonwoods		Food, Reproduction		
Yellow- breasted chat	Eastside (Interior) Riparian Wetlands	dense shrub layer	shrub layer 1-4 m tall	vulnerable to cowbird parasitism; grazing reduces understory structure	Food, Reproduction	The yellow-breasted chat is an indicator of healthy shrub dominated riparian habitat and is a management priority species in the Canadian Okanogan.	
			30-80% shrub cover		Food, Reproduction		
			scattered herbaceous openings		Food, Reproduction		
			tree cover < 20%		Food, Reproduction		
Beaver	Eastside (Interior) Riparian Wetlands	canopy closure	40-60% tree/shrub canopy closure		Food	The beaver is an indicator of healthy regenerating aspen stands and an important habitat manipulator.	
			trees < 6" dbh; shrub height ≥ 6.6 ft.				
		permanent water	stream channel gradient ≤ 6% with little to no fluctuation		Water (cover for food and reproductive requirements)		

Focal	Focal Habitat		Key Habitat Relationships		Life				
Species	Туре	Conservation Focus			Requisite	Selection Rationale			
		shoreline development	woody vegetation ≤ 328 ft. from water		Food				
Red-winged blackbird	Herbaceous Wetlands	<mark>??</mark>	??	<mark>??</mark>	<mark>??</mark>	??			
Pygmy nuthatch	Ponderosa Pine	large trees	> 10/ac > 21" dbh with > 2 trees > 31" dbh	large snags for nesting; large trees for foraging	Food, Reproduction	The pygmy nuthatch is a species of management concern and is an obligate for healthy old-growth Ponderosa pine forest with an abundant snag component.			
			> 1.4 snags/ac > 8" dbh with > 50% > 25"						
Gray flycatcher			Nest tree diameter 18" dbh		Reproduction	The gray flycatcher is an indicator of healthy fire- maintained regenerating ponderosa pine forest.			
			Tree height 52'		Food				
White- headed woodpecker	Ponderosa Pine	large patches of old growth forest with large trees and snags	> 10 trees/ac > 21" dbh w/ > 2 trees > 31" dbh	large high-cut stumps; patch size smaller for old-growth forest; need > 350 ac or > 700 ac	Reproduction	The white-headed woodpecker is a species of management concern and it is an obligate species for large patches of healthy old-growth Ponderosa pine forest.			
Flammulated owl	Ponderosa Pine	interspersion; grassy openings and dense thickets	> 10 snags / 40 ha > 30 cm dbh and 1.8m tall	thicket patches for roosting; grassy openings for foraging	Food	The flammulated is an indicator of a healthy landscape mosaic in Ponderosa pine and Ponderosa pine/Douglas-fir forest and it is a Washington State priority species.			

Table 21. Species richness and associations for subbasins in the Columbia Cascade Ecoprovince, Washington (IBIS 2003).

	Subbasin											Total (Ecoprovince)			
Class	Entiat	% of Total	Lake Chelan	% of Total	Wenatchee	% of Total	Methow	% of Total	Okanogan	%of Total	Upper Middle Mainstem	% of Total	Crab	% of Total	
Amphibians	11	65	11	65	16	94	11	65	9	53	17	100	9	53	17
Birds	218	93	221	94	215	92	221	94	222	95	234	100	214	91	234
Mammals	91	94	93	96	91	94	93	96	86	89	97	100	78	80	97
Reptiles	16	84	16	84	19	100	16	84	13	68	19	100	16	84	19
Total	336	92	341	93	341	93	341	93	328	89	367	100	317	86	367
Association															
Riparian Wetlands	72	92	73	94	70	90	73	94	73	94	77	99	73	94	78
Other Wetlands (Herbaceous and Montane Coniferous)	30	81	32	86	26	68	32	86	31	84	36	95	33	89	38
All Wetlands	102	89	105	91	96	83	105	91	104	90	113	97	106	92	116
Salmonids	77	93	75	90	76	93	75	90	71	86	81	98	72	87	82

6.0 References

- Alley, N. F. 1976. The palynology and paleoclimatic significance of a dated core of Holocene peat, Okanagan Valley, southern British Columbia. Can. J. Earth Sci. 13:1131-1144.
- Alt, D. D. and W. D. Hyndman. 1989. Roadside geology of Idaho. Mountain Press Publishing Company, Id. 403 pp.
- Altman and Holmes. 2000a. Conservation strategy for landbirds in the Columbia Plateau of eastern Oregon and Washington, Unpublished report. Submitted to Oregon-Washington Partners in Flight.
- _____. 2000b. Conservation strategy for landbirds in the northern Rocky Mountains of eastern Oregon and Washington. Prepared for Oregon-Washington Partners in Flight. 86p.
- Ambuel, B., and S. A. Temple. 1983. Area-dependent changes in the bird communities and vegetation of southern Wisconsin forests. Ecology 64:1057–1068.
- Andelman, S. J. and A. Stock. 1994. Management, research, and monitoring priorities for conservation of neotropical migratory landbirds that breed in Oregon state. Wash. Nat. Heritage Prog., Wash. Dept. Nat. Resources, Olympia.
- _____, I. Ball, F. Davis, and D. Stoms. 1999. SITES V 1.0 An analytical toolbox for designing ecoregional conservation portfolios: a manual prepared for The Nature Conservancy.
- Anderson, M., P. Bourgeron, M. T. Bryer, R. Crawford, L. Engelking, D. Faber-Langendoen, M. Gallyoun, K. Goodin, D. H. Grossman, S. Landaal, K. Metzler, K. D. Patterson, M. Pyne, M. Reid, L. Sneddon, and A. S. Weakley. 1998. International classification of ecological communities: terrestrial vegetation of the United States. Volume II. The National Vegetation Classification System: list of types. The Nature Conservancy, Arlington, Virginia.
- Arno, S. F. 1988. Fire ecology and its management implications in Ponderosa pine forests. In: Baumgartner, D.M.; Lotan, J.E., comps. Ponderosa pine: the species and its management; symposium proceedings; 1987 September 29-October 1; Spokane, WA. Pullman, WA: Washington State University, Cooperative Extension: 133-139.
- _____, Scott, J. H, and M. G. Hartwell. 1995. Age-class structure of old growth ponderosa pine/Douglas fir stands and its relationship to fire history. USDA For. Serv. Res. Pap. INT-RP-481. Ogden, UT.
- ____ and R. P. Hammerly. 1984. Timberline mountain and arctic frontiers. The mountaineers, Seattle, WA.
- Ashley, P. R., and M. T. Berger. 1999. Habitat suitability model-mule deer winter. BPA Division of Fish and Wildlife. Portland, OR. 34pp.
- Bailey, R. G. 1995. Description of the bioregions of the United States. U.S. Forest Service. Miscellaneous Publication No. 1391.

- Block, W. M., D. M. Finch, and L. A. Brennan. 1995. Single-species versus multiple-species approaches for management. Pp. 461-476 in T.E. Martin and D.M. Finch (eds.) Ecology and management of neotropical migratory birds. Oxford Univ. Press, New York.
- Bock, C. E., V. A. Saab, T. D. Rich, and D. S. Dobkin. 1993. Effects of livestock grazing on Neotropical migratory landbirds in western North America. Pages 296-309 in Status and management of Neotropical migratory birds, D. M. Finch and P. W. Stangel (Eds). Gen. Tech. Rep. RM-229, Fort Collins, CO. USDA Forest Service, Rocky Mountain Forest and Range Experiment Station. 422 pp.
- Boggs, K. W., and J. M. Story. 1987. The population age structure of spotted knapweed (Centaurea maculosa) in Montana. Weed Sci. 35:194-98.
- Bolger, D. T., A. C. Alberts, and M. E. Soulé. 1991. Occurrence patterns of bird species in habitat fragments: sampling, extinction, and nested species subsets. American Naturalist 137:155–166.
- _____, T. A. Scott, and J. T. Rotenberry. 1997. Breeding bird abundance in an urbanizing landscape in coastal southern California. Conservation Biology 11:406–421.
- Branson, F. A. 1985. Vegetation changes on western rangelands. Range monograph 2. Society for Range Management, Denver, Colorado.
- Braun, C. E., M. F. Baker, R. L. Eng, J. S. Gashwiler, and M. H. Schroeder. 1976. Conservation committee report on effects of alteration of sagebrush communitites on the associated avifauna. Wilson Bull. 88:165-171.
- Bretz, J. 1959. Washington's channeled scabland. Washington Div. Mines and Geol. Bull. 45.
- Brittingham, M. C., and S. A. Temple. 1983. Have cowbirds caused forest songbirds to decline? Bioscience 33:31–35.
- Burleigh, T. D. 1972. Birds of Idaho. Caxton Printers, Caldwell, Id.
- Buss, I. O. 1965. Wildlife ecology. Washington State University. Pullman, WA.
- Callihan, R. H., T. S. Prather, and F. E. Norman. 1993. Longevity of yellow starthistle (Centaurea solstitialis) achenes in soil. Weed Technol. 7:33-35.
- Campbell, N., and S. Reidel. 1991. Geologic Guide for Star Routes 240 and 243 in South-Central Washington, Washington Geology, 19:3-17.
- Cassidy, K. M. 1997. Land cover of Washington State: Description of management. Volume 1 *in* Washington State Gap Analysis Project Final Report (K. M. Cassidy, C. E. Grue, M. R. Smith, and K. M. Dvornich, eds.). Washington Cooperative Fish and Wildlife Research Unit, University of Washington, Seattle. 260 pp.
- Cederholm, C. J.; Reid, L. M.; and Salo, E. 0. 1981. Cumulative Effects of Logging Road Sediment on Salmonid Populations of the Clearwater River, Washington: A Project Summary. Pages 373 398 in WWRC.

- Christensen, J. 2000. Fire and cheatgrass conspire to create a weedy wasteland. High Country News, 32(10), May 22, 2000.
- Christian, J. M. and S. D. Wilson. 1999. Long-term ecosystem impacts of an introduced grass in the Northern Great Plains. Ecology 80(7):2397–2404.
- Cody, M. L., ed. 1985. Habitat selection by birds. Orlando, FL: Academic Press, Inc.
- Cooperrider, A. Y. and D. S. Wilcove. 1995. Defending the desert: Conserving biodiversity on BLM lands in the Southwest. Environmental Defense Fund, New York, NY. 148 pp.
- Covington, W. W. and M. M. Moore. 1994. Southwestern ponderosa forest structure changes since Euro-American settlement. Journal of Forestry 92: 39-47.
- Daubenmire, R. 1970. Steppe vegetation of Washington. Wash. Agricult. Exper. Stat. Tech. Bull. 62. Wash. State Univ., Pullman.
- Dellasala, D. A., J. C. Hagar, K. A. Engel, W. C. McComb, R. L. Fairbanks, and E. G. Campbell. 1996. Effects of silvicultural modifications of temperate rainforests on breeding and wintering bird communities, Prince of Wales island, southeast Alaska. Condor 98(4):706-721.
- Dobler, F.C., and J. R. Eby. 1990. An Introduction to the shrub steppe of eastern Washington.
- _____, J. Eby, C. Perry, S. Richardson, and M. Vander Haegen. 1996. Status of Washington's shrub-steppe ecosystem: extent, ownership, and wildlife/vegetation relationships. Research Report. Wash. Dept. Fish and Wildl., Olympia.
- Dobyns, H. F. 1981. From fire to flood. Ballena Press. Socorro, NM. 212 pp.
- Drake, J. A., H. A. Mooney, F. di Castri, R. H. Groves, F. J. Kruger, M. Rejánek, and M. Williamson, editors. 1989. Biological invasions: a global perspective. John Wiley & Sons, Chichester, United Kingdom
- Ehrlich, D., E. F. Lambin and J. Malingreau. 1997. Biomass burning and broad-scale land-cover changes in Western Africa. Remote Sens. Environ. 61:201–209.
- Evans, R. 1998. The erosional impacts of grazing animals. Progress in Physical Geography 22(2):251–268.
- Fleischner, T. L. 1994. Ecological costs of livestock grazing in western North America. Conservation Biology 8:629-644.
- Forman, R. T. T., and M. Godron. 1986. Landscape ecology. John Wiley and Sons, New York, N.Y.
- Frank, D. A., S. J. McNaughton and B. F. Tracy. 1998. The ecology of the Earth's grazing ecosystems. BioScience 48(7):513–521.
- Franklin, J. F. and C. T. Dyrness. 1973. Natural vegetation of Oregon and Washington. USDA For. Serv. Gen. Tech. Rept. PNW-8. 417 pp.

- Fule, P. Z. and W. W. Covington. 1995. Fire history and stand structure of unharvested madrean pine oak forests. In Biodiversity and management of the Maderan Archipelago: The sky islands of the southwest United States and northwest Mexico. USDA Forest Service General Technical Report GTR-264.
- Gates, E. J., and L. W. Gysel. 1978. Avian nest dispersion and fledging success in field-forest ecotones. Ecology 59:871–883.
- Gentry, J. and R. Carr. 1976. A revision of the genus Hackelia (Boraginaceae) in North America, north of Mexico. Memoirs of the New York Botanical Garden 26(1):178-181.
- Gerard, P. W. 1995. Agricultural practices, farm policy, and the conservation of biological diversity. USDI, National Biological Service, Biological Science Report 4. 28 pp.
- Ghalambor, C. 2003. Conservation assessment of the pygmy nuthatch in the Black Hills National Forest, South Dakota and Wyoming. USDA Forest Service. Rocky Mountain Region. Black Hills National Forest. Custer, S.D. 60 pp.
- Gibbs, J. P., and J. Faaborg. 1990. Estimating the viability of Ovenbird and Kentucky Warbler populations in forest fragments. Conservation Biology 4:193–196.
- Griggs, A. B. 1978. Columbia Basin. Pp. 22-27 in Livingston, Vaughn, Jr. 1978. Geology of Washington, State of Washington Department of Natural Resources, Division of Geology and Earth Resources, Reprint 12, prepared in cooperation with U.S. Geological Survey, reprinted from a report prepared for the U.S. Senate Committee on Interior and Insular Affairs in 1966, Mineral and Water Resources of Washington.
- Goggans, R. 1986. Habitat use by Flammulated Owls in northeastern Oregon. Thesis. Oregon State University. Corvallis, Oregon.
- Habeck, J. R. 1990. Old-growth Ponderosa pine-western larch forests in western Montana: ecology and management. The Northwest Environmental Journal. 6: 271-292.
- _____, and R. W. Mutch. 1973. Fire-dependent forests in the eastern Rocky Mountains. Journal of Quaternary 6:271-292.
- Hagan, J. M., W. M. Vander Haegen, and P. S. McKinley. 1996. The early development of forest fragmentation effects on birds. Conservation Biology 10:188–202.
- Hakim, S. E. A. 1979. Range conditions on the Three Mile game range in western Montana. M.S. thesis. Univ. of Montana, Missoula, MT.
- Hann, W. J., J. L. Jones, M. G. Karl, P. F. Hessburg, R. E. Keane, D. G. Long, J. P. Manakis, C. H. McNicoll, S. G. Leonard, R. A. Gravenmier, and B. G. Smith. 1997. Landscape dynamics of the basin. Pp. 337-1,055 in T.M. Quigley and S.J. Arbelbide (tech. eds.) An assessment of ecosystem components in the Interior Columbia Basin and portions of the Klamath and Great Basins: Vol.2. USDA For. Serv. Gen. Tech. Rept. PNW-GTR-405. Portland, Oregon.

- Hanson, A. and Mitchell, S. (1977). Walla Walla River Basin, Water Resources Inventory Area No. 32, State of Washington Department of Ecology, Policy Development Section, Olympia.
- Harris, G. A., and M. Chaney. 1984. Washington State grazing land assessment. Printed by Washington State University Cooperative Extension for the Washington Rangeland Committee and Washington Conservation Commission, 137 pp
- Haufler, J. 2002. Planning for species viability: Time to shift from a species focus. Presented at the Northwestern Section Meeting: The Wildlife Society. Spokane, WA.
- Hayward, G. D., and J. Verner. Tech. editors. 1994. Flammulated, boreal, and great gray owls in the United States: A technical conservation assessment. Gen Tech. Pre. RM-253.
- Hejl, S. J. Unknown. A Strategy for Maintaining Healthy Populations of Western Coniferous Forest Birds. USDA Forest Service, Rocky Mountain Research Station, Missoula, MT.
- Hillis, J. M., V. Applegate, S. Slaughter, M. G. Harrington, and H. Smith. 2000. Simulating historical disturbance regimes and stand structures in old-forest ponderosa pine/Douglas-fir forests. In: Proceedings of the 1999 National Silvicultural Workshop. USDA Forest Service. RMRS-P-19. Pages 32-39.
- _____, V. Wright, and A. Jacobs. 2001. U.S. Forest Service Region One Flammulated Owl Assessment.
- Hitchcock, C., L. A. Cronquist, M. Ownbey, and J. W. Thompson, illus. J. R. Janish. 1969. Vascular plants of the Pacific Northwest. Univ. of Wash. Press, Seattle, WA Vols. 1-5.
- Horning, J. 1994. Grazing to extinction: Endangered, threatened, and candidate species imperiled by livestock grazing on western public lands. National Wildlife Federation, Washington DC. 68 pp.
- Howard, J. L. 2001. *Pinus ponderosa* var. *scopulorum*. In: U.S. Department of Agriculture, Forest Service, Rocky Mountain Research Station, Fire Sciences Laboratory. Fire Effects Information System. http://www.fs.fed.us/database/feis/.
- Jackson, S. D. 1990. Ecology of mule dder on a sagebrush-grassland habitat in northeastern Montana. M.S. Thesis. Montana State Univ., Bozeman, MT. 11pp.
- Jensen, M. E., N. L. Christensen, Jr., and P. S. Bourgeron. 2001. An overview of ecological assessment principles and applications. In: A guidebook for integrated ecological assessments. Springer. New York. Pages 13-28.
- Johnsgard, P. A., and W. H. Rickard. 1957. The relation of spring bird distribution to a vegetation mosaic in southeastern Washington. Ecol. 38(1):171-174.
- Johnson, R. R., L. T. Haight, and J. M. Simpson. 1977. Endangered species vs. endangered habitats: A concept. Pages 68-74 in Importance, preservation, and management of riparian habitat: A symposium (proceedings). R. R. Johnson and D. A. Jones (tech coords.), July 9, Tucson, AZ. General Technical Report RM-43, Fort Collins, CO. USDA Forest Service, Rocky Mountain Forest and Range Experiment Station. 217 pp.

- Johnson, R. E., and K. M. Cassidy. 1997. Terrestrial mammals of Washington state: location data and predicted distributions. Washington State Gap Analysis Project. Final Report. Vol. 3. Seattle, Wash.
- Kaatz, M. 1959. Patterned ground in central Washington: a preliminary report. Northwest Sci. 33:145-156.
- Kaiser, V. G. 1961. Historical land use and erosion in the Palouse: a reappraisal. Northwest Science 35(4):139-149.
- Knutson, K. L. and V. L. Naef. 1997. Management recommendations for Washington's priority habitats: riparian. Wash. Dept. Fish and Wildl., Olympia. 181 pp.
- Knick, S. T. 1999. Requiem for a sagebrush ecosystem? Northwest Science 73:47–51.
- and J. T. Rotenberry. 1995. Landscape characteristics of fragmented shrub-steppe habitats and breeding passerine birds. Conservation Biology 9:1059–1071.
- Knight, R. L., and D. N. Cole. 1995. Wildlife response to recreationists. Pgs. 51-69 in Knight and Gurtzwiller, eds. Wildlife and recreationists: coexistence through management and research. Island Press, Washington D. C.
- Krueper, D. J. 1993. Effects of land use practices on Western riparian ecosystems. Pages 321-330 in Status and management of Neotropical migratory birds, D. M. Finch and P. W. Stangel (Eds). Gen. Tech. Rep. RM-229, Fort Collins, CO. USDA Forest Service, Rocky Mountain Forest and Range Experiment Station. 422 pp.
- ______. 1996. Effects of livestock management on Southwestern riparian ecosystems. Pages 281-301. in Desired future conditions for Southwestern riparian ecosystems: Bringing interests and concerns together. D. W. Shaw and D. M. Finch (tech coords.). Sept 18-22, 1995; Albuquerque, NM. Gen. Tech. Rep. RM-GTR-272. Fort Collins, CO. USDA Forest Service, Rocky Mountain Forest and Range Experiment Station. 359 pp.
- _____. Unknown. Conservation priorities in naturally fragmented and human-altered riparian habitats of the arid west.
- Kufeld, R. C., O. C. Walmo, and C. Feddema. 1973. Foods of the Rocky Mountain Mule deer. USDA For. Ser. Res. Pap. RM-111, 31pp. Rocky Mountain Forest and Range Exp. Stn., Fort Collins, CO.
- Lacey, J. R., C. B. Marlow, and J.R. Lane. 1989. Influence of spotted knapweed (Centaurea maculosa) on surface water runoff and sediment yield. Weed. Tech. 3:627-31.
- Lambeck, R. J. 1997. Priority species: a multi-species umbrella for nature conservation. Cons. Biol. 11(4):849-856.
- Leckenby, D. A. 1969. Ecological study of mule deer. Annu. Job Prog. Rep., Fed Aid Proj. W-53-R-11, July 1, 1968 June 30, 1969, Oreg. Game Commission Res. Div. 51pp. Portland, OR.

- Lewke, R. E. 1975. Preimpoundment study of vertebrate populations and riparian habitat behind Lower Granite Dam on the Snake River in Southeast Washington. Ph.D. thesis. Washington State University. 242 pp.
- Lichthardt, J., and R. K. Moseley. 1996. Status and conservation of the Palouse grassland in Idaho. U.S. Fish and Wildlife Service, Idaho Fish and Game, Lewiston, Id.
- Losensky, B. J. 1993. Historical vegetation in Region One by climatic section. Unpublished report. Available at Lolo National Forest, Missoula, MT. 39p.
- Mack, R. N. and V.M. Bryant Jr. 1974. Modern pollen spectra from the Columbia Basin, Washington. Northwest Sci. 48:183-194.
- _____, N. W. Rutter, and S. Valastro. 1978. Late quaternary pollen record from the Sanpoil River, Washington. Can. J. Bot. 56:1642-1650.
- _____, N. W. Rutter, and S. Valastro. 1979. Holocene vegetation history of the Okanogan Valley, Washington. Quat. Res. 12:212-225.
- _____. 1986. Alien plant invasion into the Intermountain West: a case history. Pp. 191-213 in Ecology of biological invasions of North America and Hawaii (H. A. Mooney, and J. A. Drake, eds.). Springer-Verlag, New York, 321 pp.
- Marzluff, J. M. 1997. Effects of urbanization and recreation on songbirds. in Songbird ecology in southwestern ponderosa pine forests: A literature review. USDA Forest Service General Technical Report RM-GTR-292.
- Mastrogiuseppe, J. D., and S. J. Gill. 1983. Steppe by step: understanding Priest Rapids plants. Douglasia Occasional Papers, Washington Native Plant Society, University of Washington, Seattle, Volume 1, 68 pp.
- McCallum, D. A. 1994. Review of Technical Knowledge: Flammulated Owls. Pages 14-46 In G.D. Hayward and J. Verner, ed. Flammulated, Boreal and Great Gray Owls in the United States: a Technical Conservation Assessment. For. Ser. Gen. Tech. Rep. GTR-RM-253, Fort Collins, CO.
- McKenzie, D. F., and T. Z. Riley, editors. 1995. How much is enough? A regional wildlife habitat needs assessment for the 1995 Farm Bill. Wildlife Management Institute, Washington, D.C. 30 pp.
- McNaughton, S. J. 1993. Grasses and grazers, science and management. Ecological Applications 3:17–20.
- Middleton, N. and D. Thomas, 1997. World Atlas of Desertification (Second Edition) London: UN Environment Programme (UNEP).
- Milne K. A. and S. J. Hejl. 1989. Nest Site Characteristics of White-headed Woodpeckers. J. Wildl. Manage. 53 (1) pp 50 55.

- Moir, W. H., Gelis, B. W., Benoit, M A., and D. Scurlock. 1997. Ecology of southwestern ponderosa pine forests. in Songbird ecology in southwestern ponderosa pine forests: A literature review. USDA Forest Service General Technical Report RM-GTR-292.
- Morgan, P., S. C. Bunting, A. E. Black, T. Merrill, and S. Barrett. 1996. Fire regimes in the Interior Columbia River Basin: past and present. Final Report, RJVA-INT-94913. Intermountain Fire Sciences Laboratory, USDA Forest Service, Intermountain Research Station, Missoula, Mont.
- Mutch, R. W.; Arno, S. F.; Brown, J. K.; Carlson, C. E.; Ottmar, R. D.; Peterson, J.L. 1993. Forest health in the Blue Mountains: a management strategy for fire-adapted ecosystems. Gen. Tech. Rep. PNW -310. Portland, OR: U.S. Department of Agriculture, Forest Service, Pacific Northwest Research Station. 14 p.
- National Research Council. 1989. Alternative agriculture. National Academy Press, Washington, D.C. 448 pp.
- Noss, R. F., E. T. LaRoe, and J. M. Scott. 1995. Endangered ecosystems of the United States: a preliminary assessment of loss and degradation. U.S. National Biological Service, Biological Report 28.
- NPPC (Northwest Power Planning Council). 2002a. Entiat subbasin summary. Portland, OR.
 2002b. Lake Chelan subbasin summary. Portland, OR.
 2002c. Wenatchee subbasin summary. Portland, OR.
 2002d. Methow subbasin summary. Portland, OR.
 2002e. Okanogan/Similkameen subbasin summary. Portland, OR.
 2002f. Columbia Upper Middle subbasin summary. Portland, OR.
 2002g. Crab subbasin summary. Portland, OR.
 0hmart, R. D. 1994. The effects of human-induced changes on the avifauna of western riparian habitats. Studies in avian biology no. 15:273-285.
 1995. Historical and present impacts of livestock grazing on fish and wildlife resources in western riparian habitats. Pages 245-279 in P. R. Krausman, Ed. Rangeland wildlife. The Society for Range Management, Denver, CO. 440 pp.
- O'Neil, T. 2003. Northwest Habitat Institute. Personal communication with Paul Ashley, Washington Department of Fish and Wildlife.
- Paige, C., and S. A. Ritter. 1999. Birds in a sagebrush sea: managing sagebrush habitats for bird communities. Partners in Flight Western Working Group, Boise, ID.
- Pielou, E. C. 1991. After the ice age. The return of life to glaciated North America. Univ. of Chicago Press, Chicago.

- Quigley, T. M., and S. J. Arbelbide, technical editors. 1997. An assessment of ecosystem components in the interior Columbia basin and portions of the Klamath and Great Basins. Volume 2. U.S. Forest Service General Technical Report PNW-GTR-405.
- Ratti, J. T., and J. M. Scott. 1991. Agricultural impacts on wildlife: problem review and restoration needs. The Environmental Professional 13:263-274.
- Reidel, S. P., K. A. Lindsay, and K. R. Fecht. 1992. Field Trip Guide to the Hanford Site. WHC-MR-0391, Westinghouse Hanford Company. Richland, Washington.
- Ricketts, T. H., E. Dinerstein, D. M. Olson, C. J. Loucks, et al. 1999. Terrestrial ecoregions of North America: a conservation assessment. World Wildlife Fund. Island Press. Washington, D. C.
- Ritter, S. and C. Paige. 2000. Keeping birds in the sagebrush sea. Joslyn and Morris, Boise, ID (available from the Wenatchee BLM with a video titled, The Vanishing Shrub-Steppe.
- Robbins, C. S., D. K. Dawson, and B. A. Dowell. 1989. Habitat area requirements of breeding forest birds of the Middle Atlantic states. Wildlife Monographs 103.
- Robinson, S. K., F. R. Thompson III, T. M. Donovan, D. R. Whitehead, and J. Faaborg. 1995. Regional forest fragmentation and the nesting success of migratory birds. Science 267:1987–1990.
- Saab, V. A., C. E. Bock, T. D. Rich, and D. S. Dobkin. 1995. Livestock grazing effects in western North America. Pages 311–353 in T. E. Martin and D. M. Finch, editors. Ecology and management of Neotropical migratory birds. Oxford University Press, New York.
- _____, and T. D. Rich. 1997. Large-scale conservation assessment for Neotropical migratory land birds in the interior Columbia River Basin. General technical report PNW-GTR-399. U.S. Forest Service, Pacific Northwest Research Station, Portland, Oregon.
- Sallabanks, R., B.K. Marcot, R.A. Riggs, C.A. Mehl, and E.B. Arnett. In press. Wildlife communities of eastside (interior) forests and woodlands. Pp. ?? in D. Johnson and T. O'Neill (eds.) Wildlife habitats and species associations in Oregon and Washington: building a common understanding for management. Oreg. State Univ. Press, Corvallis.
- Schuller, R. 1992. Knapweed's Invade Natural Acers. Knapweed Newsletter Vol.6, No. 4:4. Wash. State Univ. Coop. Ext., Pullman
- Sheehy, D. P. 1975. Relative palatability of seven Artemesia taxa to mule deer and sheep. M. S. thesis. Oreg. State Univ., Corvallis. 147 pp.
- Sheley, R. and L. Larson. 1995. Interference Between cheatgrass and yellow starthistle. J. Range Manage. 48:392-97.
- _____, B. E. Olson, and L. Larson. 1997. Effects of weed seed rate and grass defoliation level on diffuse knapweed. J. Range Mange. 49:241-44.
- Sisk, T. D., editor. 1998. Perspectives on the land use history of North America: a context for understanding our changing environment. U.S. Geological Survey, Biological Resources

- Division, Biological Science Report USGS/BRD/BSR-1998-0003 (Revised September 1999). 104 pp.
- Smith, E. L., et al. 1995. New concepts for assessment of rangeland condition. Journal of Range Management 48:271–282.
- Soule, M.E., editor. 1986. Conservation biology: the science of scarcity and diversity. Sinauer Associates, Inc., Sunderland, Mass.
- Stoffel, K.L. 1990. Geologic map of the Republic 1:100,000 quadrangle, Washington: Washington Division of Geology and Earth Resources Open File Report 90-10, 62 p.
- TNC (The Nature Conservancy). 1999. The Columbia Plateau ecoregional assessment: a pilot effort in ecoregional conservation.
- Tennyson, M. and M. Cole. 1987. Upper Mesozoic Methow-Pasayten sequence, Northeastern Cascade Range, Washington and British Columbia. Washington Division of Geology and Earth Resources Bulletin 77:73-84.
- Tewksbury, J. J., S. J. Heil, and T. E. Martin. 1998. Breeding productivity does not decline with increasing fragmentation in a western landscape. Ecology 79:2890–2903.
- Tisdale, E. W. 1986. Canyon grasslands and associated shrublands of west-central Idaho and adjacent areas. Bulletin No. 40. Forest, Wildlife and Range Experiment Station, University of Idaho, Moscow, ID. 42 pp.
- Thomas, J.W. (ed.). 1979. Wildlife habitats in managed forests: the Blue Mountains of Oregon and Washington. Agric. Handbook 553. Washington D.C., U.S. Dept. Agric., For. Serv.
- Tolan, T.I., Reidel, S.P., Beeson, M.H., Anderson, J.L., Fecht, K.R., Swanson, D.A. 1989. Revisions to the estimates of the areal extent and volume of the Columbia River Basalt Group. In, Reidel, S.P., Hooper, P.R., eds., Volcanism and tectonism in the Columbia River flood-basalt province. Geological Society of America Special Paper 239, p. 1-20.

USDA. 1973. Soil survey of Columbia County Area, Washington. USDA Soil Conservation

- Service. Washington State University Agriculture Research Center. Pullman, Washington. US Government Printing Office. Washington D.C. 88 pps.
 . 1974. Soil survey of Garfield County Area, Washington. USDA Soil Conservation Service. Washington State University Agriculture Research Center. Pullman, Washington. US Government Printing Office. Washington D.C. 71 pps.
 . 1980. Soil survey of Whitman County, Washington. USDA Soil Conservation Service. Washington State University Agriculture Research Center. Pullman, Washington. US Government Printing Office. Washington D.C. 185 pps.
- _____. 1991. Soil survey of Asotin County Area, Washington. USDA Soil Conservation Service. Washington State University Agriculture Research Center. Pullman, Washington. US Government Printing Office. Washington D.C. 776 pps.

- ______. 1982. Ecological Investigations of the Tucannon River Washington, USDA, Soil Conservation Service, Spokane, Washington.
 ______. 2000. Interior Columbia Basin ecosystem management project environmental impact statement. Fort Collins, Colorado, USDA, Forest Service, Rocky Mountain Forest and Range Experiment Station. 214pp.
 Vander Haegen, W. M., F. C. Dobler, and D. J. Pierce. 1999. Shrub-steppe Bird Response to Habitat and Landscape Variables in Eastern Washington, U.S.A. Washington Department of Fish and Wildlife, 600 Capitol Way North, Olympia, WA 98501, U.S.A.
 _____, S. M. McCorquodale, C. R. Peterson, G. A. Green, and E. Yensen. 2001. Wildlife communities of eastside shrubland and grassland habitats. Pages 292-316 in D. H. Johnson and T. A. O'Neil, Managing Directors. Wildlife-habitat relationships in Oregon and Washington. University of Oregon Press, Corvallis, Oregon 736pp.
- Vickery, P. D., J. R. Herkert, F. L. Knopf, J. Ruth, and C. E. Keller. Unknown. Grassland birds: an overview of threats and recommended management strategies.
- Villard, M. A., P. R. Martin, and C. G. Drummond. 1993. Habitat fragmentation and pairing success in the Ovenbird (Seiurus aurocapillus). Auk 110:759–768.
- Waitt R. B. 1985. Case for periodic colossal jökulhlaups from Pleistocene Lake Missoula; Geol. Soc. Am. Bulletin, v. 96, pp. 1271-1286.
- Watson, A. K., and A. J. Renney. 1974. The biology of Canadian weeds. Centaurea diffusa and c. maculosa. Can. J. Plant Sci. 54:687-701.
- WDW. (Washington Department of Wildlife). 1993. Pygmy rabbit (Brachylagus idahoensis) in Washington. Washington Deptartment of Wildlife, 600 Capitol Way N., Olympia, WA.
- WNHP. (Washington Natural Heritage Program). 2003. Washington Dept. of Natural Resources, P.O. Box 47014, Olympia, WA.
- Weins, J. A., and J. T. Rotenberry. 1981. Habitat associations and community structure of birds in shrubsteppe environments. Ecol. Mono. 51(1):21-41.
- Whisenant, S. G. 1990. Changing fire frequencies on Idaho's Snake River Plains: ecological and management implications. Pages 4–10 in E. S. McArthur, R. M. Romney, S. D. Smith, and P. T. Tueller, editors. Proceedings of a symposium on cheatgrass invasion, shrub die-off, and other aspects of shrub biology and management. U. S. Forest Service, Ogden, Utah.
- White, R., S. Murray and M. Rohweder. 2000. Pilot Analysis of Global Ecosystems: Grassland Ecosystems Technical Report. Washington, D.C.: World Resources Institute.
- Wilcove, D. S. 1985. Nest predation in forest tracts and the decline of migratory songbirds. Ecology 66:1211–1214.

- C. H. McLellan, and A. P. Dobson. 1986. Habitat fragmentation in the temperate zone. Pages 237–256 in M. E. Soulé, editor. Conservation biology: the science of scarcity and diversity. Sinauer Associates, Sunderland, Massachusetts.
- Wildung, R. E., and T. R. Garland. 1988. Soils: carbon and mineral cycling processes. Pages 23–56 in W. H. Rickard, L. E. Rogers, B. E. Vaughan, and S. F. Liebetrau, editors. Shrub-steppe: balance and change in a semi-arid terrestrial ecosystem. Elsevier, Amsterdam.
- Williams, K. R. 1991. Hills of gold: a history of wheat production technologies in the Palouse region of Washington and Idaho. Ph.D. dissertation, Washington State University, Pullman.
- Wisdom, M. J., R. S. Holthausen, D. C. Lee, B. C. Wales, W. J. Murphy, M. R. Eames, C. D. Hargis, V. A. Saab, T. D. Rich, F. B. Samson, D. A. Newhouse and N. Warren. in press. Source habitats for terrestrial vertebrates of focus in the Interior Columbia Basin: Broad-scale trends and management implications. U.S. Dept. Agric., For. Serv., Pacific Northwest Res. Stat. Gen. Tech. Rep. PNW-GTR-xxx, Portland, OR.
- WRI. (World Resources Institute). 2000. World Resources 2000-2001-- People and ecosystems: The fraying web of life. Prepared by the United Nations Development Programme (UNDP), the United Nations Environment Programme (UNEP), the World Bank, and the World Resources Institute. ISBN: 1-56973-443-7 http://wri.igc.org/wr2000/
- Wright, H.A.; Bailey, A.W. 1982. Fire ecology, United States and southern Canada. New York, NY: Wiley.
- Wright, V. 1996. Multi-scale analysis of flammulated owl habitat use: owl distribution, habitat, and conservation. M.S. thesis. University of Montana, Missoula, MT. 91pp.
- _____, S.J. Hejl, and R.L. Hutto. Unknown. Conservation Implications of a Multi-scale Study of Flammulated Owl (Otus flammeolus) Habitat Use in the Northern Rocky Mountains, USA.
- Zack, A. C., and P. Morgan. 1994. Early succession on hemlock habitat types in northern Idaho. Pages 71-84 in D. M. Baumgartner, J. E. Lotan, and J. R. Tonn, editors. Interior cedar-hemlock-white pine forests: ecology and management. Cooperative Extension Program, Washington State University, Seattle, WA.
- Zeiner, D. C., W. Laudenslayer Jr., K. Mayer, and M. White., eds. 1990. California's Wildlife, Vol. 2, Birds. Calif. Dep. Fish and Game, Sacramento. 732pp.

Appendix A: Assessment Tools

Interactive Biodiversity Information System

IBIS is an informational resource developed by the Northwest Habitat Institute (NHI) to promote the conservation of Northwest fish, wildlife, and their habitats through education and the distribution of timely, peer-reviewed scientific data.

IBIS contains extensive information about Pacific Northwest fish, wildlife, and their habitats, but more noteworthy, IBIS attempts to reveal and analyze the relationships among these species and their habitats. NHI hopes to make the IBIS web site a place where students, scientists, resource managers or any other interested user can discover and analyze these relationships without having to purchase special software (such as geographic information systems) or hassle with the integration of disparate data sets. IBIS will, however, provide downloadable data for users who desire to perform more advanced analyses or to integrate their own data sets with IBIS data. Finally, NHI sees IBIS as not only a fish, wildlife, and habitat information distribution system but also as a peer-review system for species data. We acknowledge that in a system as extensive as IBIS, there are going to be errors as well as disagreement among scientists regarding the attributes of species and their relationships. NHI encourages IBIS users to provide feedback so we may correct errors and discuss discrepancies.

The IBIS web site is in the early stages of development, however, NHI staff, with the support of many project partners, has been developing the data for over five years. The IBIS database was initially developed by NHI for Oregon and Washington during the Wildlife-Habitat Types in Oregon and Washington project. IBIS data is currently being refined and extended to include all of Idaho, Oregon, Washington, and the Columbia River Basin portions of Montana, Nevada, Utah and Wyoming. IBIS will eventually include species range maps, wildlife-habitat maps, extensive species-habitat data queries, and interactive wildlife-habitat mapping applications allowing dynamic spatial queries for the entire Pacific Northwest as previously defined.

Internet Access:

The IBIS Internet Home Page can be accessed via the World Wide Web at: http://www.nwhi.org/ibis/home/ibis.asp

Questions about IBIS may be directed to:

The Northwest Habitat Institute P.O. Box 855 Corvallis, OR 97339 Phone:(541)753-2199 Fax:(541)753-2440 habitat@nwhi.org

Washington Priority Habitats and Species List

The Priority Habitats and Species (PHS) List is a catalog of those species and habitat types identified by the Washington Department of Fish and Wildlife (WDFW) as priorities for management and preservation. Because information on fish, wildlife, and their habitats is dynamic, the PHS List is updated periodically.

The PHS List is a catalog of habitats and species considered to be priorities for conservation and management. Priority species require protective measures for their perpetuation due to their population status, sensitivity to habitat alteration, and/or recreational, commercial, or tribal importance. Priority species include State Endangered, Threatened, Sensitive, and Candidate species; animal aggregations considered vulnerable; and those species of recreational, commercial, or tribal importance that are vulnerable. Priority habitats are those habitat types or elements with unique or significant value to a diverse assemblage of species. A Priority habitat may consist of a unique vegetation type or dominant plant species, a described successional stage, or a specific structural element.

There are 18 habitat types, 140 vertebrate species, 28 invertebrate species, and 14 species groups currently on the PHS List. These constitute about 16% of Washington's approximately 1,000 vertebrate species and a fraction of the state's invertebrate fauna.

Mapping of priority habitats and species was initiated in 1990 and includes about two-thirds of Washington's 43 million acres. The remaining third generally involves federal and tribal lands. Mapping consists of recording locational and descriptive data in a Geographic Information System (GIS). These GIS databases represent WDFW's best knowledge of fish and wildlife resources and occurrences. It is important to note, however, that priority species or priority habitats may occur in areas not currently known to WDFW biologists or in areas for which comprehensive surveys have not been conducted. Site-specific surveys may be necessary to rule out the presence of priority habitats or species on individual sites.

Included in the PHS system of databases are WDFW's PHS Points and Polygon Databases, StreamNet, and the Wildlife Heritage Database. Other information sources include the Department of Natural Resources' Aquatic Lands Division database on kelp beds and the U.S. Fish and Wildlife Service's information on the National Wetlands Inventory (NWI).

PHS Definitions:

PRIORITY HABITAT: A habitat type with unique or significant value to many species. An area identified and mapped as priority habitat has one or more of the following attributes:

- > comparatively high fish and wildlife density
- > comparatively high fish and wildlife species diversity
- > important fish and wildlife breeding habitat
- > important fish and wildlife seasonal ranges
- > important fish and wildlife movement corridors
- limited availability
- > high vulnerability to habitat alteration
- > unique or dependent species

A priority habitat may be described by a unique vegetation type or by a dominant plant species that is of primary importance to fish and wildlife (e.g., oak woodlands, eelgrass meadows). A priority habitat may also be described by a successional stage (e.g., old growth and mature forests). Alternatively, a priority habitat may consist of a specific habitat element (e.g., consolidated marine/estuarine shorelines, talus slopes, caves, snags) of key value to fish and wildlife.

PRIORITY SPECIES: Fish and wildlife species requiring protective measures and/or management guidelines to ensure their perpetuation.

SPECIES CRITERIA

Criterion 1. State Listed and Candidate Species

State listed species are those native fish and wildlife species legally designated as Endangered

(WAC 232-12-014), Threatened (WAC 232-12-011), or Sensitive (WAC 232-12-011). State Candidate species are those fish and wildlife species that will be reviewed by the department (POL-M-6001) for possible listing as Endangered, Threatened, or Sensitive according to the process and criteria defined in WAC-232-12-297.

Criterion 2. Vulnerable Aggregations

Vulnerable aggregations include those species or groups of animals susceptible to significant population declines, within a specific area or statewide, by virtue of their inclination to aggregate. Examples include heron rookeries, seabird concentrations, marine mammal haulouts, shellfish beds, and fish spawning and rearing areas.

Criterion 3. Species of Recreational, Commercial, and/or Tribal Importance that are Vulnerable

Native and non-native fish and wildlife species of recreational or commercial importance, and recognized species used for tribal ceremonial and subsistence purposes that are vulnerable to habitat loss or degradation.

WASHINGTON STATUS: Identifies State Listed or Candidate species (Species of Concern) and species classified as game, food fish, or shellfish. For the latest Species of Concern List, call (360) 902-2515, or visit the following web site: http://www.wa.gov/wdfw/wlm/diversty/soc/soc.htm.

PRIORITY AREA: Species are often considered a priority only within known limiting habitats (e.g., breeding areas) or within areas that support a relatively high number of individuals (e.g., regular large concentrations). These important areas are identified in the PHS List under the heading Priority Area. For example, great blue herons are often found feeding along shorelines, but they are considered a priority only in areas used for breeding (see criterion 2). If limiting habitats are not known, or if a species is so rare that any occurrence is important in land-use decisions, then the priority area is described as any occurrence.

Priority areas are described with the following terms:

Breeding Site: The immediate area and features associated with producing and rearing young (e.g., nest tree, den). Typically, a point location.

Breeding Area: The area necessary to support reproduction and the rearing of young; includes breeding sites and adjacent foraging habitat, and may include a disturbance buffer.

Lek: An assembly area where sage and sharp-tailed grouse engage in courtship behavior.

Artificial Nesting Feature: Man-made features used for nesting (e.g., nest box, platform).

Occurrence: Fish and wildlife observation from a source deemed reliable by WDFW biologists. Occurrences may represent an observation of an individual animal or a group of animals.

Regular Occurrence: Areas or features (e.g., trees, cliffs) that are commonly or traditionally used on a seasonal or year-round basis by species that do not typically occur in groups.

Regular Concentration: Areas that are commonly or traditionally used by a group of animals on a seasonal or year-round basis.

Regular Large Concentrations: Areas that are commonly or traditionally used by significantly large aggregations of animals, relative to what is expected for a particular species or geographic area.

Communal Roosts: Habitat features (e.g., trees, caves, cliffs) that are regularly or traditionally used by a group of animals for resting, hibernation, breeding, or young-rearing.

Regularly Used Perches: Habitat features (e.g., trees, cliffs) that are regularly or traditionally used by one or more birds for perching.

Haulouts: Areas where marine mammals regularly remove themselves from the water for resting.

Migration Corridors: Areas regularly or traditionally used as travel routes between seasonal ranges.

Foraging Area: Feeding areas that are regularly used by individuals or groups of animals.

Hack Site: A location where juvenile diurnal raptors (usually captive-bred) are released in order to acclimate them to the wild.

Questions and requests for additional PHS information may be directed to:

Priority Habitats and Species WDFW Habitat Program 600 Capitol Way N
Olympia WA 98501-1091

Internet Access:

The PHS Internet Home Page can be accessed via the World Wide Web at: www.wa.gov/wdfw/hab/phspage.htm

For information on rare plants and plant communities, contact:

Washington Department of Natural Resources Natural Heritage Program P.O. Box 47016 Olympia, WA 98504-7016 (360) 902-1667 www.wa.gov/dnr/htdocs/fr/nhp

Washington GAP Analysis Project

The Gap Analysis Program (GAP) is a nation-wide program currently administered by the Biological Resources Division of the US Geological Survey (BRD-USGS; formerly the National Biological Service [NBS]). The overall goal of Gap Analysis is to identify elements of biodiversity that lack adequate representation in the nation's network of reserves (i.e., areas managed primarily for the protection of biodiversity). Gap Analysis is a coarse-filter approach to biodiversity protection. It provides an overview of the distribution and conservation status of several components of biodiversity, with particular emphasis on vegetation and terrestrial vertebrates. Digital map overlays in a Geographic Information System (GIS) are used to identify vegetation types, individual species, and species-rich areas that are unrepresented or underrepresented in existing biodiversity management areas. Gap Analysis functions as a preliminary step to more detailed studies needed to establish actual boundaries for potential additions to the existing network of reserves.

The primary filter in Gap Analysis is vegetation type (defined by the Washington Gap Analysis Project as the composite of actual vegetation, vegetation zone, and ecoregion). Vegetation types are mapped and their conservation status evaluated based on representation on biodiversity management areas, conversion to human-dominated landscapes, and spatial context. Vegetation is used as the primary filter in Gap Analysis because vegetation patterns are determinants of overall biodiversity patterns (Levin 1981, Noss 1990, Franklin 1993). It is impractical to map the distributions of all plants and animals, but Gap Analysis makes the assumption that if all vegetation types are adequately represented in biodiversity management areas, then most plant and animal species will also be adequately represented. The second major Gap Analysis filter is composed of information on the distribution of individual species. This filter can be used to identify individual species that lack adequate protection and, when individual species maps are overlaid, areas of high species richness. In most states, including Washington, vertebrates are the only taxa mapped because there is relatively little information available for other taxa, and because vertebrates currently command the most attention in conservation issues.

The following are general limitations of Gap Analysis; specific limitations for particular datasets are described in the appropriate sections:

Gap Analysis data are derived from remote sensing and modeling to make general assessments about conservation status. Any decisions based on the data must be supported by ground-truthing and more detailed analyses.

Gap Analysis is not a substitute for the listing of threatened and endangered species and associated recovery efforts. A primary argument in favor of Gap Analysis is that it is proactive in recognizing areas of high biodiversity value for the long-term maintenance of populations of native species and natural ecosystems before individual species and plant communities become threatened with extinction. A goal of Gap Analysis is to reduce the rate at which species require listing as threatened or endangered.

The static nature of the Gap Analysis data limits their utility in conservation risk assessment. Our database provides a snapshot of a region in which land cover and land ownership are dynamic and where trend data would be especially useful.

Gap Analysis is not a substitute for a thorough national biological inventory. As a response to rapid habitat loss, Gap Analysis is intended to provide a quick assessment of the distribution of vegetation and associated species before they are lost and to provide focus and direction for local, regional, and national efforts to maintain biodiversity. The process of improving knowledge

in systematics, ecology, and distribution of species is lengthy and expensive. That process must be continued and expedited in order to provide the detailed information needed for a comprehensive assessment of the nation's biodiversity.

Gap Analysis is a coarse-filter approach. The network of Conservation Data Centers (CDC) and Natural Heritage Programs established cooperatively by The Nature Conservancy and various state agencies maintain detailed databases on the locations of rare elements of biodiversity. Conservation of such elements is best accomplished through the fine-filter approach of the above organizations. It is not the role of Gap to duplicate or disseminate Natural Heritage Program or CDC Element Occurrence Records. Users interested in more specific information about the location, status, and ecology of populations of such species are directed to their state Natural Heritage Program or CDC.

Internet Access:

The Washington GAP Analysis Internet Home Page can be accessed via the World Wide Web at: http://www.fish.washington.edu/naturemapping/wagap/public_html/index.html

Questions about the Washington GAP Analysis Project may be directed to:

Washington Cooperative Fish and Wildlife Research Unit University of Washington Box 355020 Seattle, WA 98195-5020 (206)543-6475

Partners in Flight

Partners in Flight was launched in 1990 in response to growing concerns about declines in the populations of many land bird species, and in order to emphasize the conservation of birds not covered by existing conservation initiatives. The initial focus was on Neotropical migrants, species that breed in the Nearctic (North America) and winter in the Neotropics (Central and South America), but the focus has spread to include most landbirds and other species requiring terrestrial habitats. The central premise of Partners in Flight (PIF) has been that the resources of public and private organizations in North and South America must be combined, coordinated, and increased in order to achieve success in conserving bird populations in this hemisphere. Partners in Flight is a cooperative effort involving partnerships among federal, state and local government agencies, philanthropic foundations, professional organizations, conservation groups, industry, the academic community, and private individuals. All Partners in Flight meetings at all levels are open to anyone interested in bird conservation and we eagerly seek your contribution.

Partners in Flight's goal is to focus resources on the improvement of monitoring and inventory, research, management, and education programs involving birds and their habitats. The PIF strategy is to stimulate cooperative public and private sector efforts in North America and the Neotropics to meet these goals.

Bird Conservation Planning Information

One of the primary activities being conducted by Partners in Flight - U.S. is the development of bird conservation plans for the entire continental United States.

The Flight Plan

The guiding principles for PIF bird conservation planning can be found in the Partners in Flight bird conservation strategy, The Flight Plan. It is composed of four parts:

- (1) setting priorities
- (2) establishing objectives
- (3) conservation action
- (4) evaluation.

Physiographic Areas

The spatial unit chosen by Partners in Flight for planning purposes is the physiographic area. There are 58 physiographic areas wholly or partially contained within the contiguous United States and several others wholly or partially in Alaska. Partners in Flight bird conservation plans in the West use state boundaries as their first sorting unit for planning, with each plan internally arranged by physiographic area or habitat type.

Integrated Bird Conservation

A common spatial language can greatly enhance the potential for communication among conservation initiatives. Under the auspices of the North American Bird Conservation Initiative (NABCI), Partners in Flight worked with the North American Waterfowl Management Plan, the Unites States Shorebird Conservation Plan, and the North American Waterbird Conservation Plan, as well as with counterparts in Mexico and Canada, to develop a standard map of planning regions to be shared by all initiatives. These Bird Conservation Regions are intended to serve as planning, implementation, and evaluation units for integrated bird conservation for the entire continent. Future revisions of PIF Bird Conservation Plans will begin to utilize Bird Conservation Regions as the planning units, facilitating integration with planning efforts of the other initiatives.

Species Assessment

An important component in The PIF Flight Plan is the identification of priority species. PIF recognized that existing means of setting conservation priorities did not capture the complexities and needs of birds. The PIF Species Assessment process uses the best of traditional methods modified by our knowledge of bird biology to create a scientifically credible means of prioritizing birds and their habitat. It is a dynamic method that uses several criteria to rank a species' vulnerability. Numerical scores are given for each criterion, with higher scores reflecting higher vulnerability. The most vulnerable species are those with declining population trends, limited geographic ranges, and/or deteriorating habitats.

PIF Watch List

The Partners in Flight Watch List was developed using the Species Assessment to highlight those birds of the continental United States, not already listed under the Endangered Species Act, that most warrant conservation attention. There is no single reason why all of these birds are on the list. Some are relatively common but undergoing steep population declines; others are rare but actually increasing in numbers. The Watch List is not intended to drive local conservation agendas, which should be based on priorities identified within each physiographic area.

Species Account Resources

Species accounts that synthesize scientific literature on the life histories and effects of management practices on particular bird species are available from a variety of sources.

Bird Conservation Plans Summary Document

The development of Bird Conservation Plans is a complicated process. More detailed information about the PIF Bird Conservation Planning Process and PIF Bird Conservation Plans is provided in the recent PIF publication - Partners in Flight: Conservation of the Land Birds of the United States.

Internet Access:

The Partners in Flight Internet Home Page can be accessed via the World Wide Web at: http://www.partnersinflight.org/

National Wetland Inventory

The National Wetlands Inventory (NWI) of the U.S. Fish and Wildlife Service produces information on the characteristics, extent, and status of the Nation's wetlands and deepwater habitats. The National Wetlands Inventory Center information is used by Federal, State, and local agencies, academic institutions, U.S. Congress, and the private sector. The NWIC has mapped 90 percent of the lower 48 states, and 34 percent of Alaska. About 44 percent of the lower 48 states and 13 percent of Alaska are digitized. Congressional mandates require the NWIC to produce status and trends reports to Congress at ten-year intervals. In addition to status and trends reports, the NWIC has produced over 130 publications, including manuals, plant and hydric soils lists, field guides, posters, wall size resource maps, atlases, state reports, and numerous articles published in professional journals.

The NWI National Center in St. Petersburg, Florida, includes a state-of-the-art computer operation which is responsible for constructing the wetlands layer of the National Spatial Data Infrastructure. Digitized wetlands data can be integrated with other layers of the NSDI such as natural resources and cultural and physical features, leading to production of selected color and customized maps of the information from wetland maps, and the transfer of digital (computer-readable) data to users and researchers world-wide. Dozens of organizations, including Federal, State, county agencies, and private sector organizations such as Ducks Unlimited, have supported conversion of wetland maps into digital data for computer use. Statewide databases have been built for 9 States and initiated in 5 other States. Digitized wetland data are also available for portions of 37 other States. Once a digital database is constructed, users can obtain the data at no cost over the Internet, or through the U.S. Geological Survey for the cost of reproduction.

NWI maintains a MAPS database of metadata containing production information, history, and availability of all maps and digital wetlands data produced by NWI. This database is available over the Internet.

The Emergency Wetlands Resources Act requires that NWI archive and disseminate wetlands maps and digitized data as it becomes available. The process prescribed by Office of Management and Budget (OMB) Circular A-16, "Coordination of Surveying, Mapping, and Related Spatial Data", provides an avenue for increased NWI coordination activities with other Federal agencies to reduce waste in government programs. As chair of the Federal Geographic Data Committee's Wetlands Subcommittee, the NWI Project Leader is responsible for promoting the development, sharing, and dissemination of wetlands related spatial data. The Secretary of the Interior chairs the Federal Geographic Data Committee. NWI continues to coordinate mapping activities under 36 cooperative agreements or memoranda of understanding. NWI is involved in training and providing technical assistance to the public and other agencies.

NWI maps and digital data are distributed widely throughout the country and the world. NWI has distributed over 1.7 million maps nationally since they were first introduced. Map distribution is accomplished through Cooperator-Run Distribution centers.

Users of NWI maps and digital data are as varied as are the uses. Maps are used by all levels of government, academia, Congress, private consultants, land developers, and conservation organizations. The public makes extensive use of NWI maps in a myriad of applications including planning for watershed and drinking water supply protection; siting of transportation corridors; construction of solid waste facilities; and siting of schools and other municipal

buildings. Resource managers in the Service and the States are provided with maps which are essential for effective habitat management and acquisition of important wetland areas needed to perpetuate migratory bird populations as called for in the North American Waterfowl and Wetlands Management Plan; for fisheries restoration; floodplain planning; and endangered species recovery plans. Agencies from the Department of Agriculture use the maps as a major tool in the identification of wetlands for the administration of the Swampbuster provisions of the 1985 and 1990 Farm Bills. Regulatory agencies use the maps to help in advanced wetland identification procedures, and to determine wetland values and mitigation requirements. Private sector planners use the maps to determine location and nature of wetlands to aid in framing alternative plans to meet regulatory requirements. The maps are instrumental in preventing problems from developing and in providing facts that allow sound business decisions to be made quickly, accurately, and efficiently. Good planning protects the habitat value of wetlands for wildlife, preserves water quality, provides flood protection, and enhances ground water recharge, among many other wetland values.

Additional sources of data are maintained by the Service to complement the information available from the maps themselves. The Service maintains a National List of Vascular Plant Species that Occur in Wetlands. This list is referenced in the Federal Manual for Identifying and Delineating Jurisdictional Wetlands, and in the Natural Resources Conservation Service's procedures to identify wetlands for the Swampbuster provision of the Farm Bill. The recent report on wetlands by the National Academy of Sciences found the National List to be scientifically sound and recommended that the Service continue development of the list. The Service has developed a protocol to allow other agencies and private individuals to submit additions, deletions, or changes to the list. The National List and Regional Lists are available over the Internet through the NWI Homepage.

NWI digital data have been available over the Internet since 1994. In the first year alone 93,000 data files were distributed through anonymous file transfer protocol (FTP) access to wetland maps digital line graph (DLG) data. To date, over 250,000 electronic copies of wetland maps are in the hands of resource managers and the general public. One-third of the digital wetlands files downloaded off Internet went to government agencies at Federal, State, Regional, and local levels. Other users include commercial enterprises, environmental organizations, universities, and the military. Users from 25 countries from Estonia to New Zealand to Chile obtained NWI maps from the Internet. This excellent partnership provides information to any government, private, or commercial entity that requires assistance to address issues throughout the world.

The National Wetlands Inventory Internet Home Page can be accessed via the World Wide Web at: http://wetlands.fws.gov/

Ecoregional Conservation Assessment

The following information was taken from Andelman *et al.* 1999:4. Ecoregional planning entails identifying a set of sites that collectively capture viable examples of all native species and communities from among a larger set of "planning units" within the ecoregion. This collection of selected planning units, termed the "conservation portfolio," provides a systematic basis for site planning and acquisition.

Reserve system (or portfolio) design has been described as a "hard and wicked" problem. It is a hard problem because the number of conservation elements and planning units is large (typically hundreds of elements and hundreds-to-thousands of planning units), making the number of possible portfolios far too large to search exhaustively for the portfolio that best meets the stated conservation goals. It is a wicked problem because one never has complete information for making informed choices, and instead must rely on very limited evidence. Over the past fifteen years conservation planners have developed computer-based approaches to make the site selection process more systematic and more explicit. These approaches respond to the perceived need for reserve siting to be as efficient or cost-effective as possible, given the competing social and economic demands for land and water. They also address the concern that reserve system design should be repeatable, so that the reserve systems can be readily re-evaluated and modified over time as conditions change and new information is acquired. These approaches assist planners in sorting through the large volume of data to identify good initial solutions to this "hard and wicked" problem. A planning team must still review the initial solutions and modify them using local knowledge, judgment, and other evidence not considered in the reserve selection approach.

Sites 1.0 was developed at the University of California, Santa Barbara, to meet the needs of The Nature Conservancy's Ecoregional Planning Process (The Nature Conservancy Ecoregional Working Group 1997). This manual is intended to be a complete user's guide to Sites 1.0. To make the manual easier to follow, program names are always in bold font and predefined input and output file names are always in bold Italics. Menus and their options are listed in 'single quotes.' Pre-defined program variables and parameters are generally underlined.

Sites 1.0 is a customized ArcView project that facilitates designing and analyzing alternative portfolios. The software in Sites 1.0 to select of regionally representative systems of nature reserves for the conservation of biodiversity is called the Site Selection Module (SSM). It is a streamlined derivative of SPEXAN 3.0 (Spatially Explicit Annealing) that was developed by Ian Ball and Hugh Possingham. SPEXAN was originally developed as a stand-alone program with no GIS interface for displaying portfolios and ancillary spatial data.

SSM provides two heuristic procedures for selecting a conservation portfolio that attempts to meet stated, quantitative conservation goals as efficiently (using as few sites) as possible. The first procedure, known as the Greedy Heuristic, is a stepwise, iterative procedure that accumulates one site at a time, choosing the best site at each step, until the goals have been met. This procedure, which has been widely used in the past, has the advantage of being extremely fast and producing reasonably efficient solutions. The second procedure, known as Simulated Annealing, evaluates alternative complete reserve systems at each step, and compares a very large number of alternative reserve systems to identify a good solution. Neither procedure is guaranteed to find "the best" solution. The major advance of SSM over other reserve siting approaches is that it allows the analyst to better control the spatial configuration of the conservation portfolio. One can specify portfolios that have a high level of connectivity among sites, or portfolios in which sites are more dispersed, depending upon which spatial

properties are perceived as being more important to the viability of the conservation elements and/or the feasibility of reserve system acquisition and management.

The following was taken from TNC 1999:

The purpose of the Columbia Plateau Ecoregional Assessment is to identify a "first credible" iteration of a portfolio of sites that, collectively and with appropriate conservation action, could maintain all viable native species and communities. In addition the assessment provides an assessment of threats to the sites and develops multi-site strategies to conserve the biodiversity of the ecoregion. The Columbia Plateau assessment is a pilot project that experimented with several methods of portfolio development and threats assessment in order to test techniques that may prove useful in other ecoregional planning efforts. The planning team was made up of TNC Heritage, Regional and Field Office staff and operated essentially as two teams, the first which developed the conservation portfolio and the second which conducted the threats assessment and worked on developing conservation strategies.

The Columbia Plateau is a broad expanse of sagebrush covered volcanic plains and valleys in the semi-arid Intermountain West that is crossed by the large riverine systems of the Columbia, Snake, Boise, and Owyhee. The Ecoregion covers over 301,000 sq km of land in Oregon, Idaho, Washington, Nevada, California, Utah, and Wyoming with 97% of the land occurring in the first 4 states. The ecoregion is comprised of 7 geographically distinct sections based on Bailey's ECOMAP developed for USDA. The biologically diverse Ecoregion contains at least 239 vulnerable plant and animal species that are threatened with extinction; this includes 72 endemic plant species that, in large part, are restricted to unique habitats. Other important taxa include nearly all aquatic species, especially anadromous fishes, which have suffered significant declines throughout their range. Out of the 450 plant communities known from the ecoregion, 105 are considered vulnerable.

Ownership patterns in the ecoregion are dominated by the federal government which manages 48% of the land; an equal percentage of land is privately owned. The economy of the ecoregion is largely natural resource based, with intensive agriculture and grazing dominating much of the landscape. The population is mostly rural with only a few population centers greater than 50,000 present to date.

Data gathering was one of the first tasks undertaken by the project team. Heritage programs were the main source of element occurrence data. GAP analysis provided the vegetation layer information, and other sources supplied supplementary environmental data. The information was organized in a GIS format which was used for nearly all of the portfolio selection and analysis and threats assessment aspects of the project. Conservation targets representing fine filter aspects of biodiversity and comprising 154 plant species, 45 invertebrates, 49 vertebrates, 42 aquatic species, and 103 plant communities were identified for the purposes of selecting portfolio sites based on their occurrences.

Conservation goals were then chosen for the targets, based on the following levels of representation in the ecoregion: for targets found only in 1 section of the ecoregion, the goal is to protect all occurrences up to 5; for targets found in more than 1 section, the goal is to protect all occurrences up to 3 per section. Coarse filter aspects of biodiversity were represented by common plant communities and were cross-walked with GAP cover type alliances; the alliances were grouped into 4 categories based primarily on extent of coverage with percent cover on a section basis established as goals for each category. Due to the paucity of data for aquatic targets, an Aquatic Integrity Index developed by the Interior Columbia Basin Ecosystem

Management Project (ICBEMP) and based on a subwatershed scale was used as a data surrogate.

The Columbia Plateau pilot project utilized three approaches to developing a portfolio of conservation sites. First, an experts workshop was convened that was organized around 6 panels of different biological disciplines: botany, mammals, birds, herptiles, invertebrates, and aquatic resources. Each panel selected a suite of sites that, if protected, would protect the biotic diversity represented by their discipline within the ecoregion. The composite portfolio of all 6 panels covered over 60% of the ecoregion. The second approach utilized a GIS-driven site selection model developed by the Institute for Computational Earth System Science, University of California at Santa Barbara, termed the Biodiversity Management Area Selection model (BMAS). This innovative approach utilized extensive data to select sites with one of the objectives being to meet all target goals using the least amount of land. BMAS used "seed" sites or sites agreed upon by at least 4 experts workshop panels, as well as managed areas, such as RNAs and ACECs, that were deemed to be adequately protected. All sites were identified using 6th order HUCs subwatersheds as the site selection units. BMAS selected approximately 20% of the ecoregion when all targets and coarse filter community goals were met. The third approach used BMAS as a starting point and then relied upon site design concepts to reconfigure sites and add or delete sites based on known site quality. This approach was interactive with the GIS so as to insure that targets were not lost due to site modifications. The final portfolio was developed from this third approach.

The final portfolio resulted in the selection of 139 sites, most of which have public land components, covering a total of 66,860 sq km or 20% of the ecoregion. The sites are distributed throughout the ecoregion with a general tendency to have more sites and greater area of sites in sections that have a greater percentage of public lands. Roughly 30% of the Upper Snake River Plains section was in the portfolio, including two large sites, Big Desert (INEEL) and Craters of the Moon. The Western Basin & Range section had the greatest combined acreage in the portfolio, over 17,000 sq km. The Palouse section had only 7% of the section included in sites. The largest site covers over 5300 sq km while the smallest sites were fixed at a minimum size of 0.202 sq km or 50 acres. The smallest sites usually were locations of G1 ranked species.

A large number of conservation targets were not met by the final portfolio. On closer examination, it was determined that most of these targets were at the edges of their ranges or had been poorly inventoried to date. Lack of inventories resulted in many vulnerable plant communities and rare invertebrates not meeting target goals. The next iteration of the ecoregion plan should focus on acquiring better information for these groups of targets.

The threats assessment for the conservation portfolio was also conducted in a GIS format with a site-based database being developed to compile information regarding ownership, conservation targets and threats. The dominant threats in the ecoregion, in order of number of occurrences in the portfolio sites were: grazing (105), non-native species (85), altered fire regimes (49), recreation (44), crop agriculture (42), residential development (27), diversions (26), and hydrologic alteration (19). Some threats tend to be aggregated in certain sections, for instance, agriculture was most often cited as a dominant threat in the Columbia Basin section, while other threats, such as grazing, were more evenly spread throughout the ecoregion. The threats assessment database allows for extensive sorting and querying of information to assist in the development of conservation strategies.

Due to the nearly overwhelming possible ways to analyze the threats database a finite number of categories, termed strategic groupings, were created to develop strategies. The groupings

included all of the dominant threats listed above, as well as the following categories: Palouse grasslands, BLM WSAs, Opportunity sites, Managed areas, Easily conserved sites, Sites with TNC presence, and DOD/DOE sites. Team members were responsible for analyzing the groupings in order to craft multi-site strategies. Preliminary strategies include working with federal partners--especially the BLM; developing links to ranchers and grazing management; working on water-related issues; and making linkages between recreation, residential development and site-based conservation.

Given that not all 139 sites in the ecoregion are equally documented, prioritizing sites was necessary. Sites were prioritized on the basis of the number of and immediacy of threats and on their biodiversity value, calculated on the basis of number of G1 targets and overall number of target occurrences. A matrix was created that resulted in the selection of 27 sites for TNC to work on in the next 5 years.

The experimental nature of this project provided several invaluable lessons for future ecoregional assessment efforts. The computer-driven site selection method was a useful technique to employ but its reliance on abundant, quality data needs to be taken into account. Considerable time should be allotted for data compilation. Similarly, the experts workshop was a very positive and worthwhile effort but more time should have been allocated to fully utilize the information collected. There was also a shortage of time when it came to refiningthe BMAS model in an interactive mode with the GIS. Some shortcomings related to target goals not being met could have been corrected with more effort at this phase. One of the key lessons learned is that the time commitment required of planning team members should not be underestimated. Many of the delays in the project can be attributed to team members having planning responsibilities merely added to their already full workloads. The organization of the project using two planning teams resulted in a lack of cohesiveness in the process, which should be avoided in the future.



Westside Lowlands Conifer-Hardwood Forest

Christopher B. Chappell and Jimmy Kagan

Geographic Distribution. This forest habitat occurs throughout low-elevation western Washington, except on extremely dry or wet sites. In Oregon it occurs on the western slopes of the Cascade, around the margins of the Willamette Valley, in the Coast Range, and along the outer coast. The global distribution extends from southeastern Alaska south to southwestern Oregon.

Physical Setting. Climate is relatively mild and moist to wet. Mean annual precipitation is mostly 35-100 inches (90-254 cm), but can vary locally. Snowfall ranges from rare to regular, but is transitory. Summers are relatively dry. Summer fog is a major factor on the outer coast in the Sitka spruce zone. Elevation ranges from sea level to a maximum of about 2,000 ft (610 m) in much of northern Washington and 3,500 ft (1,067 m) in central Oregon. Soils and geology are very diverse.



Topography ranges from relatively flat glacial till plains to steep mountainous terrain.

Landscape Setting. This is the most extensive habitat in the lowlands on the west side of the Cascade, except in southwestern Oregon, and forms the matrix within which other habitats occur as patches, especially Westside Riparian-Wetlands and less commonly Herbaceous Wetlands or Open Water. It also occurs adjacent to or in a mosaic with Urban and Mixed Environs (hereafter Urban) or Agriculture, Pasture and Mixed Environs (hereafter Agriculture) habitats. In the driest areas, it occurs adjacent to or in a mosaic with Westside Oak and Dry Douglas-fir Forest and Woodlands. Bordering this habitat at upper elevations is Montane Mixed Conifer Forest. Along the coastline, it often occurs adjacent to Coastal Dunes and Beaches. In southwestern Oregon, it may border Southwest Oregon Mixed Conifer-Hardwood



Forest. The primary land use for this habitat is forestry.

Structure. This habitat is forest, or rarely woodland, dominated by evergreen conifers, deciduous broadleaf trees, or both. Late seral stands typically have an abundance of large (>164 ft [50 m] tall) coniferous trees, a multi-layered canopy structure, large snags, and many large logs on the ground. Early seral stands typically have smaller trees, single-storied canopies, and may be dominated by conifers, broadleaf trees, or both. Coarse woody

debris is abundant in early seral stands after natural disturbances but much less so after clearcutting. Forest understories are structurally diverse: evergreen shrubs tend to dominate on nutrient-poor or drier sites; deciduous shrubs, ferns, and/or forbs tend to dominate on relatively nutrient-rich or moist sites. Shrubs may be low (1.6 ft [0.5 m] tall), medium-tall (3.3-6.6 ft [1-2 m]), or tall (6.6-13.1 ft [2-4 m]). Almost all structural stages are represented in the successional sequence within this habitat. Mosses are often a major ground cover. Lichens are abundant in the canopy of old stands.

Composition. Western hemlock (*Tsuga heterophylla*) and Douglas-fir (*Pseudotsuga menziesii*) are the most characteristic species and 1 or both are typically present. Most stands are dominated by 1 or more of the following: Douglas-fir, western hemlock, western redcedar (*Thuja plicata*), Sitka spruce (*Picea sitchensis*), red alder (*Alnus rubra*), or bigleaf maple (*Acer macrophyllum*). Trees of local importance that may be dominant include Port-Orford cedar (*Chamaecyparis lawsoniana*) in the south, shore pine (*Pinus contorta* var. *contorta*) on stabilized dunes, and grand fir (*Abies grandis*) in drier climates. Western white pine (*Pinus monticola*) is frequent but subordinate in importance through much of this habitat. Pacific silver fir (*Abies amabilis*) is largely absent except on the wettest low-elevation portion of the western Olympic Peninsula, where it is common and sometimes co-dominant. Common small subcanopy trees are cascara buckthorn (*Rhamnus purshiana*) in more moist climates and Pacific yew (*Taxus brevifolia*) in somewhat drier climates or sites.

Sitka spruce is found as a major species only in the outer coastal area at low elevations where summer fog is a significant factor. Bigleaf maple is most abundant in the Puget Lowland, around the Willamette Valley, and in the central Oregon Cascade, but occurs elsewhere also. Douglas-fir is absent to uncommon as a native species in the very wet maritime outer coastal area of Washington, including the coastal plain on the west side of the Olympic Peninsula. However, it has been extensively planted in that area. Port-Orford cedar occurs only in southern Oregon. Paper birch (*Betula papyrifera*) occurs as a codominant only in Whatcom County, Washington. Grand fir occurs as an occasional co-dominant only in the Puget Lowland and Willamette Valley.

Dominant or co-dominant understory shrub species of more than local importance include salal (*Gaultheria shallon*), dwarf Oregongrape (*Mahonia nervosa*), vine maple (*Acer circinatum*), Pacific rhododendron (*Rhododendron macrophyllum*), salmonberry (*Rubus spectabilis*), trailing blackberry (*R. ursinus*), red elderberry (*Sambucus racemosa*), fools huckleberry (*Menziesia ferruginea*), beargrass (*Xerophyllum tenax*), oval-leaf huckleberry (*V. cecinium ovalifolium*), evergreen huckleberry (*V. ovatum*), and red huckleberry (*V. parvifolium*). Salal



and rhododendron are particularly associated with low nutrient or relatively dry sites.

Swordfern (*Polystichum munitum*) is the most common herbaceous species and is often dominant on nitrogen-rich or moist sites. Other forbs and ferns that frequently dominate the understory are Oregon oxalis (*Oxalis oregana*), deerfern (*Blechnum spicant*), bracken fern (*Pteridium aquilinum*), vanillaleaf (*Achlys triphylla*), twinflower (*Linnaea borealis*), false lily-of-the-valley (*Maianthemum dilatatum*), western springbeauty (*Claytonia siberica*), foamflower (*Tiarella trifoliata*), inside-out flower (*Vancouveria hexandra*), and common whipplea (*Whipplea modesta*).

Other Classifications and Key References. This habitat includes most of the forests and their successional seres within the *Tsuga heterophylla* and *Picea sitchensis* zones ⁸⁸. This habitat is also referred to as Douglas-fir-western hemlock and Sitka spruce-western hemlock forests ⁸⁷, spruce-cedar-hemlock forest (*Picea-Thuja-Tsuga*, No. 1) and cedar-hemlock-Douglas-fir forest (*Thuja-Tsuga-Pseudotsuga*, No. 2) ¹³⁶. The Oregon Gap II Project ¹²⁶ and Oregon Vegetation Landscape-Level Cover Types ¹²⁷ would crosswalk with Sitka spruce-western hemlock maritime forest, Douglas-fir-western hemlock-red cedar forest, red alder forest, red alder-bigleaf maple forest, mixed conifer/mixed deciduous forest, south coast mixed-deciduous forest, and coastal lodgepole forest. The Washington Gap Vegetation map includes this vegetation as conifer forest, mixed hardwood/conifer forest, and hardwood forest in the Sitka spruce, western hemlock, Olympic Douglas-fir, Puget Sound Douglas-fir, Cowlitz River and Willamette Valley zones ³⁷. A number of other references describe elements of this habitat ^{13, 25, 26, 40, 42, 66, 90, 104, 110, 111, 114, 115, 210}



Natural Disturbance Regime. Fire is the major natural disturbance in all but the wettest climatic area (Sitka spruce zone), where wind becomes the major source of natural disturbance. Natural fire-return intervals generally range from about 100 years or less in the driest areas to several hundred years ^{1, 115, 160}. Mean fire-return interval for the western hemlock zone as a whole is 250 years, but may vary greatly. Major natural fires are associated with occasional extreme weather conditions ¹. Fires are typically high-severity, with few trees surviving. However, low-

and moderate-severity fires that leave partial to complete live canopies are not uncommon, especially in drier climatic areas. Occasional major windstorms hit outer coastal forests most intensely, where fires are rare. Severity of wind disturbance varies greatly, with minor events being extremely frequent and major events occurring once every few decades. Bark beetles and fungi are significant causes of mortality that

typically operate on a small scale. Landslides are another natural disturbance that occur in some areas.

Succession and Stand Dynamics. After a severe fire or blowdown, a typical stand will be briefly occupied by annual and perennial ruderal forbs and grasses as well as predisturbance understory shrubs and herbs that resprout ¹⁰². Herbaceous species generally give way to dominance by shrubs or a mixture of shrubs and young trees within a few



years. If shrubs are dense and trees did not establish early, the site may remain as a shrubland for an indeterminate period. Early seral tree species can be any of the potential dominants for the habitat, depending on environment, type of disturbance, and seed source. All of these species except the short-lived red alder are capable of persisting for at least a few hundred years. Douglas-fir is the most common dominant after fire, but is uncommon in the wettest zones. It is also the most fire resistant of the trees in this habitat and survives moderate-severity fires well. After the tree canopy closes, the understory may become sparse, corresponding with the stem-exclusion stage ¹⁶⁸. Eventually tree density will decrease and the understory will begin to flourish again, typically at stand age 60-100 years. As trees grow larger and a new generation of shade-tolerant understory trees (usually western hemlock, less commonly western redcedar) grows up, a multi-layered canopy will gradually develop and be well expressed by stand age 200-400 years ⁸⁹. Another fire is likely to return before the loss of shade-intolerant Douglas-fir from the canopy at stand age 800-1,000 years, unless the stand is located in the wet maritime zone. Throughout this habitat, western hemlock tends to increase in importance as stand development proceeds. Coarse woody debris peaks in abundance in the first 50 years after a fire and is least abundant at about stand age 100-200 years ¹⁹³.



Effects of Management and Anthropogenic Impacts. Red alder is more successful after typical logging disturbance than after fire alone on moist, nutrient-rich sites, perhaps because of the species' ability to establish abundantly on scarified soils ¹⁰⁰. Alder is much more common now because of large-scale logging activities ⁸⁷. Alder grows more quickly in height early in succession than the conifers, thereby prompting many forest managers to apply herbicides for alder control. If alder is allowed to grow and dominate early successional stands, it will

decline in importance after about 70 years and die out completely by age 100. Often there are suppressed conifers in the subcanopy that potentially can respond to the death of the alder canopy. However, salmonberry sometimes forms a dense shrub layer under the alder, which can exclude conifer regeneration ⁸⁸. Salmonberry responds positively to soil disturbance, such as that associated with logging ¹⁹. Bigleaf maple sprouts readily after logging and is therefore well adapted to increase after disturbance as well. Clearcut logging and plantation forestry have resulted in less diverse tree canopies, and have focused mainly on Douglas-fir, with reductions in coarse woody debris over natural levels, a shortened stand initiation phase, and succession truncated well before late-seral characteristics are expressed. Douglas-fir has been almost universally planted, even in wet coastal areas of Washington, where it is rare in natural stands.

Status and Trends. Extremely large areas of this habitat remain. Some loss has occurred, primarily to development in the Puget Lowland. Condition of what remains has been degraded by industrial forest practices at both the stand and landscape scale. Most of the habitat is probably now in Douglas-fir plantations. Only a fraction of the original old-growth forest remains, mostly in national forests in the Cascade and Olympic mountains. Areal extent continues to be reduced gradually, especially in the Puget Lowland. An increase in alternative silviculture practices may be improving structural and species diversity in some areas. However, intensive logging of natural-origin mature and young stands and even small areas of old growth continues. Of the 62 plant associations representing this habitat listed in the National Vegetation Classification, 27 percent are globally imperiled or critically imperiled ¹⁰.

Montane Mixed Conifer Forest

Christopher B. Chappell

Geographic Distribution. These forests occur in mountains throughout Washington and Oregon, excepting the Basin and Range of southeastern Oregon. These include the Cascade Range, Olympic Mountains, Okanogan Highlands, Coast Range (rarely), Blue and Wallowa Mountains, and Siskiyou Mountains.



Physical Setting. This habitat is typified by a moderate to deep winter snow pack that persists for 3 to 9 months. The climate is moderately cool and wet to moderately dry and very cold. Mean annual precipitation ranges from about 40 inches (102 cm) to >200 inches (508 cm). Elevation is mid to upper montane, as low as 2,000 ft (610 m) in northern Washington, to as high as 7,500 ft (2,287 m) in southern Oregon. On the west side, it occupies an elevational zone of about 2,500 to 3,000 vertical feet (762 to 914 m), and on the eastside it occupies a

narrower zone of about 1,500 vertical feet (457 m). Topography is generally mountainous. Soils are typically not well developed, but varied in their parent material: glacial till, volcanic ash, residuum, or colluvium. Spodosols are common.

Landscape Setting. This habitat is found adjacent to Westside Lowlands Conifer-Hardwood Forest, Eastside Mixed Conifer Forests, or Southwest Oregon Mixed Conifer-Hardwood Forest at its lower elevation limits and to Subalpine Parkland at its upper elevation limits. Inclusions of Montane Forested Wetlands, Westside Riparian Wetlands, and less commonly Open Water or Herbaceous Wetlands occur within the matrix of montane forest habitat. The typical land use is forestry or recreation. Most of this type is found on public lands managed for timber values and much of it has been harvested in a dispersed-

patch pattern.

Structure. This is a forest, or rarely woodland, dominated by evergreen conifers. Canopy structure varies from single- to multi-storied. Tree size also varies from small to very large. Large snags and logs vary from abundant to uncommon. Understories vary in structure: shrubs, forbs, ferns, graminoids or some combination of these usually dominate, but they can be depauperate as well. Deciduous broadleaf shrubs are most typical as understory dominants. Early successional structure after logging or fire varies depending on understory species present. Mosses are a major ground cover and epiphytie lichens are typically abundant in the canopy.

Composition. This forest habitat is recognized by the dominance or prominence of 1 of the following species: Pacific silver fir (*Abies amabilis*), mountain hemlock (*Tsuga mertensiana*), subalpine fir (*A*.



lasiocarpa), Shasta red fir (A. magnific var. shastensi), Engelmann spruce (Picea engelmannii), noble fir (A. procera), or Alaska yellow-cedar (Chamaecyparis nootkatensis). Several other trees may codominate: Douglas-fir (Pseudotsuga menziesii), lodgepole pine (Pinus contorta), western hemlock (Tsuga heterophylla), western redcedar (Thuja plicata), or white fir (A. concolor). Tree regeneration is typically dominated by Pacific silver fir in moist westside middle-elevation zones; by mountain hemlock, sometimes with silver fir, in cool, very snowy zones on the west side and along the Cascade Crest; by subalpine fir in cold, drier eastside zones; and by Shasta red fir in the snowy mid- to upper-elevation zone of southwestern and south-central Oregon.

Subalpine fir and Engelmann spruce are major species only east of the Cascade Crest in Washington, in the Blue Mountains ecoregion, and in the northeastern Olympic Mountains (spruce is largely absent in the Olympic Mountains). Lodgepole pine is important east of the Cascade Crest throughout and in central and southern Oregon. Douglas-fir is important east of the Cascade Crest and at lower elevations on the west side. Pacific silver fir is a major species on the west side as far south as central Oregon. Noble fir, as a native species, is found primarily in the western Cascade from central Washington to central Oregon. Mountain hemlock is a common dominant at higher elevations along the Cascade Crest and to the west. Western hemlock, and to a lesser degree western redcedar, occur as dominants primarily with silver fir at lower elevations on the west side. Alaska yellow-cedar occurs as a co-dominant west of the Cascade Crest in Washington, rarely in northern Oregon. Shasta red fir and white fir occur only from central Oregon south, the latter mainly at lower elevations.

Deciduous shrubs that commonly dominate or co-dominate the understory are oval-leaf huckleberry (*Vaccinium ovalifolium*), big huckleberry (*V. membranaceum*), grouseberry (*V. scoparium*), dwarf huckleberry (*V. cespitosum*), fools huckleberry (*Menziesia ferruginea*), Cascade azalea (*Rhododendron albiflorum*), copperbush (*Elliottia pyroliflorus*), devil's-club (*Oplopanax horridus*), and, in the far south only, baldhip rose (*Rosa gymnocarpa*), currants (*Ribes* spp.), and creeping snowberry (*Symphoricarpos mollis*). Important evergreen shrubs include salal (*Gaultheria shallon*), dwarf Oregongrape (*Mahonia nervosa*), Pacific rhododendron (*Rhododendron macrophyllum*), deer oak (*Quercus sadleriana*), pinemat manzanita (*Arctostaphylos nevadensis*), beargrass (*Xerophyllum tenax*), and Oregon boxwood (*Paxistima myrsinites*).

Graminoid dominants are found primarily just along the Cascade Crest and to the east and include pinegrass (*Calamagrostis rubescens*), Geyer's sedge (*Carex geyeri*), smooth woodrush (*Luzula glabrata* var. *hitchcockii*), and long-stolon sedge (*Carex inops*). Deerfern (*Blechnum spicant*) and western oakfern (*Gymnocarpium dryopteris*) are commonly co-dominant. The most abundant forbs include Oregon oxalis (*Oxalis oregana*), single-leaf foamflower (*Tiarella trifoliata* var. *unifoliata*), rosy twisted-stalk (*Streptopus roseus*), queen's cup (*Clintonia uniflora*), western bunchberry (*Cornus unalaschkensis*), twinflower (*Linnaea borealis*), prince's pine (*Chimaphila umbellata*), five-leaved bramble (*Rubus pedatus*), and dwarf bramble (*R. lasiococcus*), sidebells (*Orthilia secunda*), avalanche lily (*Erythronium montanum*), Sitka valerian (*Valeriana sitchensis*), false lily-of-the-valley (*Maianthemum dilatatum*), and Idaho goldthread

(Coptis occidentalis).

Other Classifications and Key References. This habitat includes most of the upland forests and their successional stages, except lodgepole pine dominated forests, in the *Tsuga mertensiana*, *Abies amabilis*, *A. magnifica* var. *shastensis*, *A. lasiocarpa* zones of Franklin and Dyrness ⁸⁸. Portions of this

habitat have also been referred to as *A. amabilis-Tsuga heterophylla* forests, *A. magnifica* var. *shastensis* forests, and *Tsuga mertensiana* forests ⁸⁷. It is equivalent to Silver fir-Douglas-fir forest No. 3, closed portion of Fir-hemlock forest No. 4, Red fir forest No. 7, and closed portion of Western spruce-fir forest No. 15 ¹³⁶; The Oregon Gap II Project ¹²⁶ and Oregon Vegetation Landscape-Level Cover Types ¹²⁷ that would represent this type are mountain hemlock montane forest, true fir-hemlock montane forest, montane mixed conifer forest, Shasta red fir-mountain hemlock forest, and subalpine fir-lodgepole pine montane conifer; also most of the conifer forest in the Silver Fir, Mountain Hemlock, and Subalpine Fir Zones of Washington Gap ³⁷. A number of other references describe this habitat ^{13, 15, 17, 25, 26, 36, 38, 90, 108, 111, 114, 115, 118, 144, 148, 158, 212, 221}

Natural Disturbance Regime. Fire is the major natural disturbance in this habitat. Fire regimes are primarily of the high-severity type ¹, but also include the moderate-severity regime (moderately frequent and highly variable) for Shasta red fir forests ³⁹. Mean fire-return intervals vary greatly, from ³800 years for some mountain hemlock-silver fir forests to about 40 years for red fir forests. Windstorms are a common small-scale disturbance and occasionally result in stand replacement. Insects and fungi are often important small-scale disturbances. However, they may affect larger areas also, for example, laminated root rot (*Phellinus weirii*) is a major natural disturbance, affecting large areas of mountain hemlock forests in the Oregon Cascade ⁷².

Succession and Stand Dynamics. After fire, a typical stand will briefly be occupied by annual and perennial ruderal forbs and grasses, as well as predisturbance understory shrubs and herbs that resprout. Stand initiation can take a long time, especially at higher elevations, resulting in shrub/herb dominance (with or without a scattered tree layer) for extended periods ^{3, 109}. Early seral tree species can be any of the potential dominants for the habitat, or lodgepole pine, depending on the environment, type of disturbance, and seed source. Fires tend to favor early seral dominance of



lodgepole pine, Douglas-fir, noble fir, or Shasta red fir, if their seeds are present ¹. In some areas, large stand-replacement fires will result in conversion of this habitat to the Lodgepole Pine Forest and Woodland habitat, distinguished by dominance of lodgepole. After the tree canopy closes, the understory typically becomes sparse for a time. Eventually tree density will decrease and the understory will begin to flourish again, but this process takes longer than in lower elevation forests, generally at least 100 years after the disturbance, sometimes much longer ¹. As stand development proceeds, relatively shade-intolerant trees (lodgepole pine, Douglas-fir, western hemlock, noble fir, Engelmann spruce) typically decrease in importance and more shade-tolerant species (Pacific silver fir, subalpine fir, Shasta red fir, mountain hemlock) increase. Complex multi-layered canopies with large trees will typically take at least 300 years to develop, often much longer, and on some sites may never develop. Tree growth rates, and therefore the potential to develop these structural features, tend to decrease with increasing elevation.

Effects of Management and Anthropogenic Impacts. Forest management practices, such as clearcutting and plantations, have in many cases resulted in less diverse tree canopies with an emphasis on Douglas-fir. They also reduce coarse woody debris compared to natural levels, and truncate succession well before late-seral characteristics are expressed. Post-harvest regeneration of trees has been a perpetual problem for forest managers in much of this habitat ^{16, 97}. Planting of Douglas-fir has

often failed at higher elevations, even where old Douglas-fir were present in the unmanaged stand ¹¹⁵. Slash burning often has negative impacts on productivity and regeneration ¹⁸⁶. Management has since shifted away from burning and toward planting noble fir or native species, natural regeneration, and advance regeneration ^{16, 103}. Noble fir plantations are now fairly common in managed landscapes, even outside the natural range of the species. Advance regeneration management tends to simulate wind disturbance but without the abundant downed wood component. Shelterwood cuts are a common management strategy in Engelmann spruce or subalpine fir stands ²²¹.

Status and Trends. This habitat occupies large areas of the region. There has probably been little or no decline in the extent of this type over time. Large areas of this habitat are relatively undisturbed by human impacts and include significant old-growth stands. Other areas have been extensively affected by logging, especially dispersed patch clearcuts. The habitat is stable in area, but is probably still declining in condition because of continued logging. This habitat is one of the best protected, with large areas represented in national parks and wilderness areas. The only threat is continued road building and clearcutting in unprotected areas. None of the 81 plant associations representing this habitat listed in the National Vegetation Classification is considered imperiled ¹⁰.

Eastside (Interior) Mixed Conifer Forest

Rex C. Crawford

Geographic Distribution. The Eastside Mixed Conifer Forest habitat appears primarily the Blue Mountains, East Cascade, and Okanogan Highland Ecoregions of Oregon, Washington, adjacent Idaho, and western Montana. It also extends north into British Columbia.

Douglas-fir-ponderosa pine forests occur along the eastern slope of the Oregon and Washington Cascade, the Blue Mountains, and the Okanogan Highlands of Washington. Grand fir-Douglas-fir forests and western larch forests are widely distributed throughout the Blue Mountains and, lesser so, along the east slope of the Cascade south of Lake Chelan and in the eastern Okanogan Highlands. Western hemlock-western redcedar-Douglas-fir forests are found in the Selkirk Mountains of eastern Washington, and on the east slope of the Cascade south of Lake Chelan to the Columbia River Gorge.

Physical Setting. The Eastside Mixed Conifer Forest habitat is primarily mid-montane with an elevation range of between 1,000 and 7,000 ft (305-2,137 m), mostly between 3,000 and 5,500 ft (914-1,676 m). Parent materials for soil development vary. This habitat receives some of the greatest amounts of precipitation in the inland northwest, 30-80 inches (76-203 cm)/year. Elevation of this habitat varies

geographically, with generally higher elevations to the east.

Landscape Setting. This habitat makes up most of the continuous montane forests of the inland Pacific Northwest. It is located between the subalpine portions of the Montane Mixed Conifer Forest habitat in eastern Oregon and Washington and lower tree line Ponderosa Pine and Forest and Woodlands.

Structure. Eastside Mixed Conifer habitats are montane forests and woodlands. Stand canopy structure is generally diverse, although single-layer forest canopies are currently more common than multi-layered forests with snags and large woody debris. The tree layer varies from closed forests to more open-canopy forests or woodlands. This habitat may include very open stands. The undergrowth is complex and diverse. Tall shrubs, low shrubs, forbs or any combination may dominate stands. Deciduous shrubs typify shrub layers. Prolonged canopy closure may lead to development of a sparsely vegetated undergrowth.

Composition. This habitat contains a wide array of tree species (9) and stand dominance patterns. Douglas-fir (*Pseudotsuga menziesii*) is the most common tree species in this habitat. It is almost

always present and dominates or co-dominates most overstories. Lower elevations or drier sites may have ponderosa pine (*Pinus ponderosa*) as a co-dominant with Douglas-fir in the overstory and often have other shade-tolerant tree species growing in the undergrowth. On moist sites, grand fir (*Abies*



grandis), western redcedar (*Thuja plicata*) and/or western hemlock (*Tsuga heterophylla*) are dominant or co-dominant with Douglas-fir. Other conifers include western larch (*Larix occidentalis*) and western white pine (*Pinus monticola*) on mesic sites, Engelmann spruce (*Picea engelmannii*), lodgepole pine (*Pinus contorta*), and subalpine fir (*Abies lasiocarpa*) on colder sites. Rarely, Pacific yew (*Taxus brevifolia*) may be an abundant undergrowth tree or tall shrub.

Undergrowth vegetation varies from open to nearly closed shrub thickets with 1 to many layers. Throughout the eastside conifer habitat, tall deciduous shrubs include vine maple (*Acer circinatum*) in the Cascade, Rocky Mountain maple (*A. glabrum*), serviceberry (*Amelanchier alnifolia*), oceanspray (*Holodiscus discolor*), mallowleaf ninebark (*Physocarpus malvaceus*), and Scouler's willow (*Salix scouleriana*) at mid- to lower elevations. Medium-tall deciduous shrubs at higher elevations include fools huckleberry (*Menziesia ferruginea*), Cascade azalea (*Rhododendron albiflorum*), and big huckleberry (*Vaccinium membranaceum*). Widely distributed, generally drier site mid-height to short deciduous shrubs include baldhip rose (*Rosa gymnocarpa*), shiny-leaf spirea (*Spiraea betulifolia*), and snowberry (*Symphoricarpos albus*, *S. mollis*, and *S. oreophilus*). Low shrubs of higher elevations include low huckleberries (*Vaccinium cespitosum*, and *V. scoparium*) and five-leaved bramble (*Rubus pedatus*). Evergreen shrubs represented in this habitat are chinquapin (*Castanopsis chrysophylla*), a tall shrub in southeastern Cascade, low to mid-height dwarf Oregongrape (*Mahonia nervosa* in the east Cascade and *M. repens* elsewhere), tobacco brush (*Ceanothus velutinus*), an increaser with fire, Oregon boxwood

(Paxistima myrsinites) generally at mid- to lower elevations, beargrass (Xerophyllum tenax), pinemat manzanita (Arctostaphylos nevadensis) and kinnikinnick (A. uva-ursi). Herbaceous broadleaf plants are important indicators of site productivity and disturbance. Species generally indicating productive sites include western oakfern (Gymnocarpium dryopteris), vanillaleaf (Achlys triphylla), wild sarsparilla (Aralia nudicaulis), wild ginger (Asarum caudatum), queen's cup (Clintonia uniflora), goldthread (Coptis occidentalis), false bugbane (Trautvetteria caroliniensis), windflower (Anemone oregana, A. piperi, A. lyallii), fairybells (Disporum hookeri), Sitka valerian (Valeriana sitchensis), and pioneer violet (Viola glabella). Other indicator forbs are dogbane (Apocynum androsaemifolium), false solomonseal (Maianthemum stellata), heartleaf arnica (Arnica cordifolia), several lupines (Lupinus caudatus, L. latifolius, L. argenteus ssp. argenteus var laxiflorus), western meadowrue (Thalictrum occidentale), rattlesnake plantain (Goodyera oblongifolia), skunkleaf polemonium (Polemonium pulcherrimum), trailplant (Adenocaulon bicolor), twinflower (Linnaea borealis), western starflower (Trientalis latifolia), and several wintergreens (Pyrola asarifolia, P. picta,



Orthilia secunda).

Graminoids are common in this forest habitat. Columbia brome (*Bromus vulgaris*), oniongrass (*Melica bulbosa*), northwestern sedge (*Carex concinnoides*) and western fescue (*Festuca occidentalis*) are found mostly in mesic forests with shrubs or mixed with forb species. Bluebunch wheatgrass (*Pseudoroegneria spicata*), Idaho fescue (*Festuca idahoensis*), and junegrass (*Koeleria macrantha*) are found in drier more open forests or woodlands. Pinegrass (*Calamagrostis rubescens*) and Geyer's sedge (*C. geyeri*) can form a dense layer under Douglas-fir or grand fir trees.

Other Classifications and Key References. This habitat includes the moist portions of the *Pseudotsuga menziesii*, the *Abies grandis*, and the *Tsuga heterophylla* zones of eastern Oregon and Washington ⁸⁸. This habitat is called Douglas-fir (No. 12), Cedar-Hemlock-Pine (No. 13), and Grand fir-Douglas-fir (No. 14) forests in Kuchler ¹³⁶. The Oregon Gap II Project ¹²⁶ and Oregon Vegetation Landscape-Level Cover Types ¹²⁷ that would represent this type are the eastside Douglas-fir dominant-mixed conifer forest, ponderosa pine dominant mixed conifer forest, and the northeast Oregon mixed conifer forest. Quigley and Arbelbide ¹⁸¹ referred to this habitat as Grand fir/White fir, the Interior Douglas-fir, Western larch, Western redcedar/Western hemlock, and Western white pine cover types and the Moist Forest potential vegetation group. Other references detail forest associations for this habitat ^{45, 59, 117, 118, 123, 122, 144, 148, 208, 209, 212, 221, 228}



Natural Disturbance Regime. Fires were probably of moderate frequency (30-100 years) in presettlement times. Inland Pacific Northwest Douglas-fir and western larch forests have a mean fire interval of 52 years ²². Typically, stand-replacement fire-return intervals are 150-500 years

with moderate severity-fire intervals of 50-100 years. Specific fire influences vary with site characteristics. Generally, wetter sites burn less frequently and stands are older with more western hemlock and western redcedar than drier sites. Many sites dominated by Douglas-fir and ponderosa pine, which were formerly maintained by wildfire, may now be dominated by grand fir (a fire sensitive, shade-tolerant species).

Succession and Stand Dynamics. Successional relationships of this type reflect complex interrelationships between site potential, plant species characteristics, and disturbance regime ²²⁸. Generally, early seral forests of shade-intolerant trees (western larch, western white pine, ponderosa pine, Douglas-fir) or tolerant trees (grand fir, western redcedar, western hemlock) develop some 50 years following disturbance. This stage is preceded by forb- or shrub- dominated communities. These early stage mosaics are maintained on ridges and drier topographic positions by frequent fires. Early seral forest develops into mid-seral habitat of large trees during the next 50-100 years. Stand replacing fires recycle this stage back to early seral stages over most of the landscape. Without high-severity fires, a late-seral condition develops either single-layer or multi-layer structure during the next 100-200 years.

These structures are typical of cool bottomlands that usually only experience low-intensity fires.

Effects of Management and Anthropogenic Impacts. This habitat has been most affected by timber harvesting and fire suppression. Timber harvesting has focused on large shade-intolerant species in mid- and late-seral forests, leaving shade-



tolerant species. Fire suppression enforces those logging priorities by promoting less fire-resistant,

shade-intolerant trees. The resultant stands at all seral stages tend to lack snags, have high tree density, and are composed of smaller and more shade-tolerant trees. Mid-seral forest structure is currently 70% more abundant than in historical, native systems ¹⁸¹. Late-seral forests of shade-intolerant species are now essentially absent. Early-seral forest abundance is similar to that found historically but lacks snags and other legacy features.

Status and Trends. Quigley and Arbelbide ¹⁸¹ concluded that the Interior Douglas-fir, Grand fir, and Western redcedar/Western hemlock cover types are more abundant now than before 1900, whereas the Western larch and Western white pine types are significantly less abundant. Twenty percent of Pacific Northwest Douglas-fir, grand fir, western redcedar, western hemlock, and western white pine associations listed in the National Vegetation Classification are considered imperiled or critically imperiled ¹⁰. Roads, timber harvest, periodic grazing, and altered fire regimes have compromised these forests. Even though this habitat is more extensive than pre-1900, natural processes and functions have been modified enough to alter its natural status as functional habitat for many species.

Lodgepole Pine Forest and Woodlands

Rex C. Crawford

Geographic Distribution. This habitat is found along the eastside of the Cascade Range, in the Blue Mountains, the Okanogan Highlands and ranges north into British Columbia and south to Colorado and California.

With grassy undergrowth, this habitat appears primarily along the eastern slope of the Cascade Range and occasionally in the Blue Mountains and Okanogan Highlands. Subalpine lodgepole pine habitat occurs on the broad plateau areas along the crest of the Cascade Range and the Blue Mountains, and in the higher elevations in the Okanogan Highlands. On pumice soils this habitat is confined to the eastern slope of the Cascade Range from near Mt. Jefferson south to the vicinity of Crater Lake.

Physical Setting. This habitat is located mostly at mid- to higher elevations (3,000-9,000 ft [914-2,743 m]). These environments can be cold and relatively dry, usually with persistent winter snowpack. A few of these forests occur in low-lying frost pockets, wet areas, or under edaphic control (usually pumice) and are relatively long-lasting features of the landscape. Lodgepole pine is maintained as a dominant by the well-drained, deep Mazama pumice in eastern Oregon.



Landscape Setting. This habitat appears within Montane Mixed Conifer Forest east of the Cascade crest and the cooler Eastside Mixed Conifer Forest habitats. Most pumice soil lodgepole pine habitat is intermixed with Ponderosa Pine Forest and Woodland habitats and is located between Eastside Mixed Conifer Forest habitat and either Western Juniper Woodland or Shrub-steppe habitat.

Structure. The lodgepole pine habitat is composed of open to closed evergreen conifer tree canopies. Vertical structure is typically a single tree layer. Reproduction of other more shade-tolerant conifers can be abundant in the undergrowth. Several distinct undergrowth types develop under the tree layer: evergreen or deciduous medium-tall shrubs, evergreen low shrub, or graminoids with few shrubs. On pumice soils, a sparsely developed shrub and graminoid undergrowth appears with open to closed tree canopies.




Composition. The tree layer of this habitat is dominated by lodgepole pine (*Pinus contorta* var. *latifolia* and *P. c.* var. *murrayana*), but it is usually associated with other montane conifers (*Abies concolor, A. grandis, A. magnifici var. shastensi, Larix occidentalis, Calocedrus decurrens, Pinus lambertiana, P. monticola, P. ponderosa, Pseudotsuga menziesii). Subalpine fir (<i>Abies lasiocarpa*), mountain hemlock (*Tsuga mertensiana*), Engelmann spruce (*Picea engelmannii*), and whitebark pine (*Pinus albicaulis*), indicators of

subalpine environments, are present in colder or higher sites. Quaking aspen (*Populus tremuloides*) sometimes occur in small numbers.

Shrubs can dominate the undergrowth. Tall deciduous shrubs include Rocky Mountain maple (*Acer glabrum*), serviceberry (*Amelanchier alnifolia*), oceanspray (*Holodiscus discolor*), or Scouler's willow (*Salix scouleriana*). These tall shrubs often occur over a layer of mid-height deciduous shrubs such as baldhip rose (*Rosa gymnocarpa*), russet buffaloberry (*Shepherdia canadensis*), shiny-leaf spirea (*Spiraea betulifolia*), and snowberry (*Symphoricarpos albus* and/or *S. mollis*). At higher elevations, big huckleberry (*Vaccinium membranaceum*) can be locally important, particularly following fire. Mid-tall evergreen shrubs can be abundant in some stands, for example, creeping Oregongrape (*Mahonia repens*), tobacco brush (*Ceanothus velutinus*), and Oregon boxwood (*Paxistima myrsinites*). Colder and drier sites support lowgrowing evergreen shrubs, such as kinnikinnick (*Arctostaphylos uva-ursi*) or pinemat manzanita (*A. nevadensis*). Grouseberry (*V. scoparium*) and beargrass (*Xerophyllum tenax*) are consistent evergreen low shrub dominants in the subalpine part of this habitat. Manzanita (*Arctostaphylos patula*), kinnikinnick, tobacco brush, antelope bitterbrush (*Purshia tridentata*), and wax current (*Ribes cereum*) are part of this habitat on pumice soil.

Some undergrowth is dominated by graminoids with few shrubs. Pinegrass (Calamagrostis rubescens) and/or Geyer's sedge (Carex geyeri) can appear with grouseberry in the subalpine zone. Pumice soils support grassy undergrowth of long-stolon sedge (C. inops), Idaho fescue (Festuca idahoensis) or western needlegrass (Stipa occidentalis). The latter 2 species may occur with bitterbrush or big sagebrush and other bunchgrass steppe species. Other nondominant indicator graminoids frequently encountered in this habitat are California oatgrass (Danthonia californica), blue wildrye (Elymus glaucus), Columbia brome (Bromus vulgaris) and oniongrass (Melica bulbosa). Kentucky bluegrass (Poa pratensis), and bottlebrush squirreltail (Elymus elymoides) can be locally abundant where livestock grazing has persisted.

The forb component of this habitat is diverse and varies with environmental conditions. A partial forb list includes goldthread (*Coptis occidentalis*), false solomonseal (*Maianthemum stellata*), heartleaf arnica (*Arnica cordifolia*), several lupines (*Lupinus caudatus*, *L. latifolius*, *L. argenteus* ssp. *argenteus* var. *laxiflorus*), meadowrue (*Thalictrum occidentale*),



queen's cup (*Clintonia uniflora*), rattlesnake plantain (*Goodyera oblongifolia*), skunkleaf polemonium (*Polemonium pulcherrimum*), trailplant (*Adenocaulon bicolor*), twinflower (*Linnaea borealis*), Sitka valerian (*Valeriana sitchensis*), western starflower (*Trientalis latifolia*), and several wintergreens (*Pyrola asarifolia*, *P. picta, Orthilia secunda*).

Other Classifications and Key References. The Lodgepole Pine Forest and Woodland habitat includes the *Pinus contorta* zone of eastern Oregon and Washington ⁸⁸. The Oregon Gap II Project ¹²⁶ and Oregon Vegetation Landscape-Level Cover Type ¹²⁷ that would represent this type is lodgepole pine forest and woodlands. Quigley and Arbelbide ¹⁸¹ referred to this habitat as Lodgepole pine cover type and as a part of the Dry Forest potential vegetation group. Other references detail forest associations with this habitat



Natural Disturbance Regime. This habitat typically reflects early successional forest vegetation that originated with fires. Inland Pacific Northwest lodgepole pine has a mean fire interval of 112 years ²². Summer drought areas generally have low to medium-intensity ground fires occurring at intervals of 25-50 years, whereas areas with more moisture have a sparse undergrowth and slow fuel build-up that results in less frequent, more intense fire. With time, lodgepole pine stands increase in fuel loads. Woody fuels accumulate on the forest floor from insect (mountain pine beetle) and disease outbreaks and residual wood from past fires. Mountain pine beetle outbreaks thin stands that add fuel and create a drier environment for fire or open canopies and create gaps for other conifer regeneration. Highseverity crown fires are likely in young stands, when the tree crowns are near deadwood on the ground. After the stand opens up, shade-tolerant trees increase in number.

Succession and Stand Dynamics. Most Lodgepole Pine Forest and Woodlands are early- to mid seral stages initiated by fire. Typically, lodgepole pine establishes within 10-20 years after fire. This can be a gap phase process where seed sources are scarce. Lodgepole stands break up after 100-200 years. Without fires and insects, stands become more closed-canopy forest with sparse undergrowth. Because lodgepole pine cannot reproduce under its own canopy, old unburned stands are replaced by shade-tolerant conifers. Lodgepole pine on pumice soils is not seral to other tree species; these extensive stands, if not burned, thin naturally, with lodgepole pine regenerating in patches. On poorly drained pumice soils, quaking aspen sometimes plays a mid-seral role and is displaced by lodgepole when aspen clones die. Serotinous cones (cones releasing seeds after fire) are uncommon in eastern Oregon lodgepole pine (*P. c.* var. *murrayana*). On the Colville National Forest in Washington, only 10% of lodgepole pine (*P. c.* var. *latifolia*) trees in low-elevation Douglas-fir habitats had serotinous cones.

whereas 82% of cones in high-elevation subalpine fir habitats were serotinous ⁴.

Effects of Management and Anthropogenic Impacts. Fire suppression has left many single-canopy lodgepole pine habitats unburned to develop into more multilayered stands. Thinning of

serotinous lodgepole pine forests with fire intervals



<20 years can reduce their importance over time. In pumice-soil lodgepole stands, lack of natural regeneration in harvest units has lead to creation of "pumice deserts" within otherwise forested habitats

Status and Trends. Quigley and Arbelbide ¹⁸¹ concluded that the extent of the lodgepole pine cover type in Oregon and Washington is the same as before 1900 and in regions may exceed its historical extent. Five percent of Pacific Northwest lodgepole pine associations listed in the National Vegetation Classification are considered imperiled ¹⁰. At a finer scale, these forests have been fragmented by roads, timber harvest, and influenced by periodic livestock grazing and altered fire regimes.

Ponderosa Pine Forest and Woodlands (includes Eastside Oak)

Rex C. Crawford and Jimmy Kagan

Geographic Distribution. This habitat occurs in much of eastern Washington and eastern Oregon, including the eastern slopes of the Cascade, the Blue Mountains and foothills, and the Okanogan Highlands. Variants of it also occur in the Rocky Mountains, the eastern Sierra Nevada, and mountains within the Great Basin. It extends into south-central British Columbia as well.

In the Pacific Northwest, ponderosa pine-Douglas-fir woodland habitats occur along the eastern slope of the Cascade, the Okanogan Highlands, and in the



Blue Mountains. Ponderosa pine woodland and savanna habitats occur in the foothills of the Blue Mountains, along the eastern base of the Cascade Range, the Okanogan Highlands, and in the Columbia Basin in northeastern Washington. Ponderosa pine is widespread in the pumice zone of south-central Oregon between Bend and Crater Lake east of the Cascade Crest. Ponderosa pine-Oregon white oak habitat appears east of the Cascade in the vicinity of Mt. Hood near the Columbia River Gorge north to the Yakama Nation and south to the Warm Springs Nation. Oak dominated woodlands follow a similar

distribution as Ponderosa Pine-White Oak habitat but are more restricted and less common.



Physical Setting. This habitat generally occurs on the driest sites supporting conifers in the Pacific Northwest. It is widespread and variable, appearing on moderate to steep slopes in canyons, foothills, and on plateaus or plains near mountains. In Oregon, this habitat can be maintained by the dry pumice soils, and in Washington it can be associated with serpentine soils. Average annual precipitation ranges from about 14 to 30 inches (36 to 76 cm) on ponderosa pine sites in Oregon and Washington and

often as snow. This habitat can be found at elevations of 100 ft (30m) in the Columbia River Gorge to dry, warm areas over 6,000 ft (1,829 m). Timber harvest, livestock grazing, and pockets of urban development are major land uses.

Landscape Setting. This woodland habitat typifies the lower treeline zone forming transitions with Eastside Mixed Conifer Forest and Western Juniper and Mountain Mahogany Woodland, Shrub-steppe, Eastside Grassland, or Agriculture habitats. Douglas-fir-ponderosa pine woodlands are found near or

within the Eastside Mixed Conifer Forest habitat. Oregon oak woodlands appear in the driest most restricted landscapes in transition to Eastside Grassland or Shrub-steppe.

Structure. This habitat is typically a woodland or savanna with tree canopy coverage of 10-60%, although closed-canopy stands are possible. The



tree layer is usually composed of widely spaced large conifer trees. Many stands tend towards a multi-layered condition with encroaching conifer regeneration. Isolated taller conifers above broadleaf deciduous trees characterize part of this habitat. Deciduous woodlands or forests are an important part of the structural variety of this habitat. Clonal deciduous trees can create dense patches across a grassy landscape rather than scattered individual trees. The undergrowth may include dense stands of shrubs or, more often, be dominated by grasses, sedges, or forbs. Shrub-steppe shrubs may be prominent in some stands and create a distinct tree-shrub-sparse-grassland habitat.

Composition. Ponderosa pine (*Pinus ponderosa*) and Douglas-fir (*Pseudotsuga menziesii*) are the most common evergreen trees in this habitat. The deciduous conifer, western larch (*Larix occidentalis*), can be a co-dominant with the evergreen conifers in the Blue Mountains of Oregon, but seldom as a canopy dominant. Grand fir (*Abies grandis*) may be frequent in the undergrowth on more productive sites giving stands a multi-layer structure. In rare instances, grand fir can be co-dominant in the upper canopy. Tall ponderosa pine over Oregon white oak (*Quercus garryana*) trees form stands along part of the east Cascade. These stands usually have younger cohorts of pines. Oregon white oak dominates open woodlands or savannas in limited areas.



The undergrowth can include dense stands of shrubs or, more often, be dominated by grasses, sedges, and/or forbs. Some Douglas-fir and ponderosa pine stands have a tall to medium-tall deciduous shrub layer of mallowleaf ninebark (Physocarpus malvaceus) or common snowberry (Symphoricarpos albus). Grand fir seedlings or saplings may be present in the undergrowth. Pumice soils support a shrub layer represented by green-leaf or white-leaf manzanita (Arctostaphylos patula or A. viscida). Short shrubs, pinemat manzanita (*Arctostaphylos* nevadensis) and kinnikinnick (A. uva-ursi) are found across the range of this habitat. Antelope bitterbrush (Purshia tridentata), big sagebrush (Artemisia tridentata), black sagebrush (A. nova), green rabbitbrush (Chrysothamnus viscidiflorus), and in southern Oregon, curl-leaf mountain mahogany (Cercocarpus ledifolius) often grow with Douglas-fir, ponderosa pine and/or Oregon white oak, which typically have a bunchgrass and shrub-steppe ground cover.

Undergrowth is generally dominated by herbaceous species, especially graminoids. Within a forest matrix, these woodland habitats have an open to

closed sodgrass undergrowth dominated by pinegrass (*Calamagrostis rubescens*), Geyer's sedge (*Carex geyeri*), Ross' sedge (*C. rossii*), long-stolon sedge (*C. inops*), or blue wildrye (*Elymus glaucus*). Drier savanna and woodland undergrowth typically contains bunchgrass steppe species, such as Idaho fescue (*Festuca idahoensis*), rough fescue (*F. campestris*), bluebunch wheatgrass (*Pseudoroegneria spicata*), Indian ricegrass (*Oryzopsis hymenoides*), or needlegrasses (*Stipa comata, S. occidentalis*). Common

exotic grasses that may appear in abundance are cheatgrass (*Bromus tectorum*), and bulbous bluegrass (*Poa bulbosa*). Forbs are common associates in this habitat and are too numerous to be listed.

Other Classifications and Key References. This habitat is referred to as Merriam's Arid Transition Zone, Western ponderosa forest (*Pinus*), and Oregon Oak wood (*Quercus*) in Kuchler ¹³⁶, and as Pacific ponderosa pine-Douglas-fir and Pacific ponderosa pine, and Oregon white oak by the Society of American Foresters. The Oregon Gap II Project ¹²⁶ and Oregon Vegetation Landscape-Level Cover Types ¹²⁷ that would represent this type are ponderosa pine forest and woodland, ponderosa pine-white oak forest and woodland, and ponderosa pine-lodgepole pine on pumice. Other references describe elements of this habitat ^{45, 62, 88, 117, 118, 121, 122, 123, 144, 148, 209, 212, 221, 222}

Natural Disturbance Regime. Fire plays an important role in creating vegetation structure and composition in this habitat. Most of the habitat has experienced frequent low-severity fires that maintained woodland or savanna conditions. A mean fire interval of 20 years for ponderosa pine is the shortest of the vegetation types listed by Barrett et al.²². Soil drought plays a role in maintaining an open tree canopy in part of this dry woodland habitat.





Succession and Stand Dynamics. This habitat is climax on sites near the dry limits of each of the dominant conifer species and is more seral as the environment becomes more favorable for tree growth. Open seral stands are gradually replaced by more closed shade-tolerant climax stands. Oregon white oak can reproduce under its own shade but is intolerant of overtopping by conifers. Oregon white oak woodlands are considered fire climax and are seral to conifers. In drier conditions, unfavorable to conifers, oak is climax. Oregon white oak sprouts from the trunk and root crown following cutting or burning and form clonal patches of trees.

Effects of Management and Anthropogenic Impacts. Pre-1900, this habitat was mostly open and park like with relatively few undergrowth trees. Currently, much of this habitat has a younger tree cohort of more shade-tolerant species that gives the

habitat a more closed, multi-layered canopy. For example, this habitat includes previously natural fire-maintained stands in which grand fir can eventually become the canopy dominant. Fire suppression has lead to a buildup of fuels that in turn increase the likelihood of stand-replacing fires. Heavy grazing, in contrast to fire, removes the grass cover and tends to favor shrub and conifer species. Fire suppression combined with grazing creates conditions that support cloning of oak and invasion by conifers. Large late-seral ponderosa pine, Douglas-fir, and Oregon white oak are harvested in much of this habitat. Under most management regimes, typical tree size decreases and tree density increases in this habitat. Ponderosa pine-Oregon white oak habitat is now denser than in the past and may contain more shrubs than in pre-settlement habitats. In some areas, new woodlands have been created by patchy tree establishment at the forest-steppe boundary.

Status and Trends. Quigley and Arbelbide ¹⁸¹ concluded that the Interior Ponderosa Pine cover type is significantly less in extent than pre-1900 and that the Oregon White Oak cover type is greater in extent than pre-1900. They included much of this habitat in their Dry Forest potential vegetation group ¹⁸¹, which they concluded has departed from natural succession and disturbance conditions. The greatest structural change in this habitat is the reduced extent of the late-seral, single-layer condition. This habitat is generally degraded because of increased exotic plants and decreased native bunchgrasses. One third of Pacific Northwest Oregon white oak, ponderosa pine, and dry Douglas-fir or grand fir community types listed in the National Vegetation Classification are considered imperiled or critically imperiled ¹⁰.

Upland Aspen Forest

Rex C. Crawford and Jimmy Kagan

Geographic Distribution. Quaking aspen groves are the most widespread habitat in North America, but are a minor type throughout eastern Washington and Oregon. Upland Aspen habitat is found in isolated mountain ranges of Southeastern Oregon, e.g. Steens Mountains, and in the northeastern Cascade of Washington. Aspen stands are much more common in the Rocky Mountain states.



Physical Setting. This habitat generally occurs on well-drained mountain slopes or canyon walls that have some moisture. Rockfalls, talus, or stony north slopes are often typical sites. It may occur in steppe on moist microsites. This habitat is not associated with streams, ponds, or wetlands. This habitat is found from 2,000 to 9,500 ft (610 to 2,896 m) elevation.

Landscape Setting. Aspen forms a "subalpine belt" above the Western Juniper and Mountain Mahogany Woodland habitat and below Montane Shrub-steppe Habitat on Steens Mountain in southern Oregon. It can occur in seral stands in the lower Eastside Mixed

Conifer Forest and Ponderosa Pine Forest and Woodlands habitats. Primary land use is livestock grazing.

Structure. Deciduous trees usually <48 ft (15 m) tall dominate this woodland or forest habitat. The tree layer grows over a forb-, grass-, or low-shrub-dominated undergrowth. Relatively simple 2-tiered stands characterize the typical vertical structure of woody plants in this habitat. This habitat is composed of 1 to many clones of trees with larger trees toward the center of each clone. Conifers invade and create mixed evergreen-deciduous woodland or forest habitats.

Composition. Quaking aspen (Populus tremuloides) is the characteristic and dominant tree in this habitat. It is the sole dominant in many stands although scattered ponderosa pine (Pinus ponderosa) or Douglas-fir (Pseudotsuga menziesii) may be present. Snowberry (Symphoricarpos oreophilus and less frequently, S. albus) is the most common dominant shrub. Tall shrubs, Scouler's willow (Salix scouleriana) and serviceberry (Amelanchier alnifolia) may be abundant. On mountain or canyon slopes, antelope bitterbrush (Purshia tridentata), mountain big sagebrush (Artemisia tridentata ssp. vaseyana), low sagebrush (A. arbuscula), and curl-leaf mountain mahogany (Cercocarpus ledifolius) often occur in and adjacent to this woodland habitat.



In some stands, pinegrass (*Calamagrostis rubescens*) may dominate the ground cover without shrubs. Other common grasses are Idaho fescue (*Festuca idahoensis*), California brome (*Bromus carinatus*), or blue wildrye (*Elymus glaucus*). Characteristic tall forbs include horsemint (*Agastache* spp.), aster (*Aster* spp.), senecio (*Senecio* spp.), coneflower (*Rudbeckia* spp.). Low forbs include meadowrue (*Thalictrum* spp.), bedstraw (*Galium* spp.), sweetcicely (*Osmorhiza* spp.), and valerian (*Valeriana* spp.).



Other Classifications and Key References. This habitat is called "Aspen" by the Society of American Foresters and "Aspen woodland" by the Society of Range Management. The Oregon Gap II Project ¹²⁶ and Oregon Vegetation Landscape-Level Cover Type ¹²⁷ that would represent this type is aspen groves. Other references describe this habitat ^{2,88}, ^{119, 161, 222},

Natural Disturbance Regime. Fire plays an important role in maintenance of this habitat. Quaking aspen will colonize sites after fire or other stand disturbances through root sprouting. Research on fire scars in aspen stands in central Utah ¹¹⁹

indicated that most fires occurred before 1885, and concluded that the natural fire return interval was 7-10 years. Ungulate browsing plays a variable role in aspen habitat; ungulates may slow tree regeneration by consuming aspen sprouts on some sites, and may have little influence in other stands.

Succession and Stand Dynamics. There is no generalized successional pattern across the range of this habitat. Aspen sprouts after fire and spreads vegetatively into large clonal or multi-clonal stands. Because aspen is shade intolerant and cannot reproduce under its own canopy, conifers can invade most aspen habitat. In central Utah, quaking aspen was invaded by conifers in 75-140 years. Apparently, some aspen habitat is not invaded by conifers, but eventually clones deteriorate and succeed to shrubs, grasses, and/or forbs. This transition to grasses and forbs occurs more likely on dry sites.

Effects of Management and Anthropogenic Impacts. Domestic sheep reportedly consume 4 times more aspen sprouts than do cattle. Heavy livestock browsing can adversely impact aspen growth and regeneration. With fire suppression and alteration of fine fuels, fire rejuvenation of aspen habitat has been greatly reduced since about 1900. Conifers now dominate many seral aspen stands and extensive stands of young aspen are uncommon.

Status and Trends. With fire suppression and change in fire regimes, the Aspen Forest habitat is less common than before 1900. None of the 5 Pacific Northwest upland quaking aspen community types in the National Vegetation Classification is considered imperiled ¹⁰.

Subalpine Parkland

Rex C. Crawford and Christopher B. Chappell

Geographic Distribution. The Subalpine Parkland habitat occurs throughout the high mountain ranges of Washington and Oregon (e.g., Cascade crest, Olympic Mountains, Wallowa and Owyhee Mountains, and Okanogan Highlands), extends into mountains of Canada and Alaska, and to the Sierra Nevada and Rocky Mountains.

Physical Setting. Climate is characterized by cool summers and cold winters with deep snowpack, although much variation exists among specific vegetation types. Mountain hemlock sites receive an average precipitation of >50 inches (127 cm) in 6 months and several feet of snow typically accumulate. Whitebark pine sites receive 24-70 inches (61-178 cm) per year and some sites only rarely accumulate a significant snowpack. Summer soil drought is possible in eastside parklands but rare in west side areas. Elevation varies from 4,500 to 6,000 ft (1,371 to 1,829 m) in the western Cascade and Olympic Mountains and from 5,000 to 8,000 ft (1,524 to 2,438 m) in the eastern Cascade and Wallowa Mountains.



Landscape Setting. The Subalpine Parkland habitat lies above the Mixed Montane Conifer Forest or Lodgepole Pine Forest habitat and below the Alpine Grassland and Shrubland habitat. Associated wetlands in subalpine parklands extend up a short distance into the alpine zone. Primary land use is recreation, watershed protection, and grazing.



Structure. Subalpine Parkland habitat has a tree layer typically between 10 and 30% canopy cover. Openings among trees are highly variable. The habitat appears either as parkland, that is, a mosaic of treeless openings and small patches of trees often with closed canopies, or as woodlands or savannalike stands of scattered trees. The ground layer can be composed of (1) low to matted dwarf-shrubs (<1 ft [0.3 m] tall) that are evergreen or deciduous and often small-leaved; (2) sod grasses, bunchgrasses, or sedges; (3) forbs; or (4) moss- or lichen-covered soils. Herb or shrub-dominated wetlands appear within the parkland areas and are considered part of this habitat; wetlands can occur as deciduous shrub

thickets up to 6.6 ft (2 m) tall, as scattered tall shrubs, as dwarf shrub thickets, or as short herbaceous plants <1.6 ft (0.5 m) tall. In general, western Cascade and Olympic areas are mostly parklands composed of a mosaic of patches of trees interspersed with heather shrublands or wetlands, whereas, eastern Cascade and Rocky mountain areas are parklands and woodlands typically dominated by grasses or sedges, with fewer heathers.

Composition. Species composition in this habitat varies with geography or local site conditions. The tree layer can be composed of 1 or several tree species. Subalpine fir (*Abies lasiocarpa*), Engelmann spruce (*Picea engelmannii*) and lodgepole pine (*Pinus contorta*) are found throughout the Pacific Northwest, whereas limber pine (*P. flexilis*) is restricted to southeastern Oregon. Alaska yellowcedar (*Chamaecyparis nootkatensis*), Pacific silver fir (*A. amabilis*), and mountain hemlock (*Tsuga mertensiana*) are most common in the Olympics and Cascade. Whitebark pine (*P. albicaulis*) is found primarily in the eastern

Cascade Mountains Okanogan Highlands, and Blue Mountains. Subalpine larch (Larix Iyallii) occurs only in the northern Cascade Mountains, primarily east of the crest.

West Cascade and Olympic areas generally are parklands. Tree islands often have big huckleberry (Vaccinium membranaceum) in the undergrowth interspersed with heather shrublands between. Openings are composed of pink mountain-heather (Phyllodoce empetriformis), and white mountainheather (Cassiope mertensiana) and Cascade blueberry (Vaccinium deliciosum). Drier areas are more woodland or savanna like, often with low shrubs, such as common juniper (Juniperus communis), kinnikinnick (Arctostaphylos uva-ursi), low whortleberries or grouseberries (Vaccinium myrtillus or V. scoparium) or beargrass (Xerophyllum tenax) dominating the undergrowth. Wetland shrubs



in the Subalpine Parkland habitat include bog-laurel (Kalmia microphylla), Booth's willow (Salix boothii), undergreen willow (S. commutata), Sierran willow (S. eastwoodiae), and blueberries (Vaccinium uliginosum or V. deliciosum)

Undergrowth in drier areas may be dominated by pinegrass (Calamagrostis rubescens), Geyer's sedge (Carex geyeri), Ross' sedge (C. rossii), smooth woodrush (Luzula glabrata var. hitchcockii), Drummond's rush (Juncus drummondii), or short fescues (Festuca viridula, F. brachyphylla, F. saximontana). Various sedges are characteristic of wetland graminoid-dominated habitats: black (Carex nigricans), Holm's



Rocky Mountain (C. scopulorum), Sitka (C. aquatilis var. dives) and Northwest Territory (C. utriculatia) sedges. Tufted hairgrass (Deschampsia caespitosa) is characteristic of subalpine wetlands.

The remaining flora of this habitat is diverse and complex. The following herbaceous broadleaf plants are important indicators of differences in the habitat: American bistort (Polygonum bistortoides), American false hellebore (Veratrum viride), fringe leaf cinquefoil (Potentilla flabellifolia), marsh marigolds (Caltha leptosepala), avalanche lilv (Ervthronium montanum), partridgefoot (Luetkea pectinata), Sitka valerian (Valeriana sitchensis), subalpine lupine (Lupinus arcticus ssp. subalpinus), and alpine aster (Aster alpigenus). Showy sedge (Carex spectabilis) is also locally abundant.

Other Classifications and Key References. This


habitat is called the Hudsonian Zone ¹⁵⁵, Parkland subzone ¹³⁴, meadow-forest mosaic ⁷⁴, upper subalpine zone ⁸⁸, Meadows and Park, and Subalpine Parkland ²⁰. Quigley and Arbelbide ¹⁸¹ called this habitat Whitebark pine and Whitebark pine-Subalpine larch cover types. Kuchler ¹³⁶ included this within the subalpine fir-mountain hemlock forest. The Oregon Gap II Project ¹²⁶ and Oregon Vegetation Landscape-Level Cover Types ¹²⁷ that would represent this type are whitebark-lodgepole pine montane forest and subalpine parkland. Additional references describe this habitat ^{11, 49, 75, 105, 112, 114, 115, 139, 144, 221}.

Natural Disturbance Regime. Although fire is rare to infrequent in this habitat, it plays an important role, particularly in drier environments. Whitebark pine woodland fire intervals varied from 50 to 300 years before 1900. Mountain hemlock parkland fire reoccurrence is 400-800 years. Wind blasting by ice and snow crystals is a critical factor in these woodlands and establishes the higher limits of the habitat. Periodic shifts in climatic factors, such as drought, snowpack depth, or snow duration either allow tree

invasions into meadows and shrublands or eliminate or retard tree growth. Volcanic activity plays a long-term role in establishing this habitat. Wetlands are usually seasonally or perennially flooded by snowmelt and springs, or by subirrigation.

Succession and Stand Dynamics. Succession in this habitat occurs through a complex set of relationships between vegetation response to climatic shifts and catastrophic disturbance, and plant species interactions and site modification that create microsites. A typical succession of subalpine trees into meadows or shrublands begins with the invasion of a single tree, subalpine fir and mountain hemlock in the wetter climates and whitebark pine and subalpine larch in drier climates. If the environment allows, tree density slowly increases (over decades to centuries) through seedlings or branch layering by subalpine fir. The tree patches or individual trees change the local environment and create microsites for shade-tolerant trees. Pacific silver fir in wetter areas, and subalpine fir and Engelmann spruce in drier areas. Whitebark pine, an early invading tree, is dispersed long distances by Clark's nutcrackers and shorter distances by mammals. Most other tree species are wind dispersed.

Effects of Management and Anthropogenic Impacts. Fire suppression has contributed to change in habitat structure and functions. For example, the current "average" whitebark pine stand will burn every 3,000 years or longer because of fire suppression. Blister rust, an introduced pathogen, is increasing whitebark pine mortality in these woodlands ⁴. Even limited logging can have



prolonged effects because of slow invasion rates of trees. This is particularly important on drier sites and in subalpine larch stands. During wet cycles, fire suppression can lead to tree islands coalescing and the conversion of parklands into a more closed forest habitat. Parkland conditions can displace alpine conditions through tree invasions. Livestock use and heavy horse or foot traffic can lead to trampling and soil compaction. Slow growth in this habitat prevents rapid recovery.

Status and Trends. This habitat is generally stable with local changes to particular tree variants. Whitebark pine maybe declining because of the effects of blister rust or fire suppression that leads to conversion of parklands to more closed forest. Global climate warming will likely have an amplified effect throughout this habitat. Less than 10 percent of Pacific Northwest subalpine parkland community types listed in the National Vegetation Classification are considered imperiled ¹⁰.

Alpine Grassland and Shrublands

Christopher B. Chappell and Jimmy Kagan

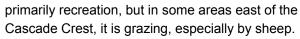
Geographic Distribution. This habitat occurs in high mountains throughout the region, including the Cascade, Olympic Mountains, Okanogan Highlands, Wallowa Mountains, Blue Mountains, Steens Mountain in southeastern Oregon, and, rarely, the Siskiyous. It is most extensive in the Cascade from Mount Rainier north and in the Wallowa Mountains. Similar habitats occur throughout mountains of northwestern North America.

Physical Setting. The climate is the coldest of any habitat in the region. Winters are characterized by moderate to deep snow accumulations, very cold temperatures, and high winds. Summers are relatively cool. Growing seasons are short because of persistent snow pack or frost. Blowing snow and ice crystals on top of the snow pack at and above treeline prevent vegetation such as trees from growing above the depth of the snow pack. Snow pack protects vegetation from the effects of this winter wind-related disturbance and from excessive



frost heaving. Community composition is much influenced by relative duration of snow burial and exposure to wind and frost heaving ⁷⁵. Elevation ranges from a minimum of 5,000 ft (1,524 m) in parts of the Olympics to ³10,000 ft (3,048 m). The topography varies from gently sloping broad ridgetops, to glacial cirque basins, to steep slopes of all aspects. Soils are generally poorly developed and shallow, though in subalpine grasslands they may be somewhat deeper or better developed. Geologic parent material varies with local geologic history.

Landscape Setting. This habitat always occurs above upper treeline in the mountains or a short distance below it (grasslands in the subalpine parkland zone). Typically, it occurs adjacent to, or in a mosaic with, Subalpine Parkland. Occasionally, it may grade quickly from this habitat down into Montane Mixed Conifer Forest without intervening Subalpine Parkland. In southeastern Oregon, this habitat occurs adjacent to and above Upland Aspen Forest and Shrub-steppe habitats. Small areas of Open Water, Herbaceous Wetlands, and Subalpine Parkland habitats sometimes occur within a matrix of this habitat. Cliffs, talus, and other barren areas are common features within or adjacent to this habitat. Land use is





Structure. This habitat is dominated by grassland, dwarf-shrubland (mostly evergreen microphyllous), or forbs. Cover of the various life forms is extremely variable, and total cover of vascular plants can range from sparse to complete. Patches of krummholz (coniferous tree species maintained in shrub form by extreme environmental conditions) are a common component of this habitat, especially just above upper treeline. In subalpine grasslands, which are considered part of this habitat, widely scattered

coniferous trees sometimes occur. Five major structural types can be distinguished: (1) subalpine and

alpine bunchgrass grasslands, (2) alpine sedge turf, (3) alpine heath or dwarf-shrubland, (4) fellfield and boulderfield, and (5) snowbed forb community. Fellfields have a large amount of bare ground or rocks with a diverse and variable open layer of forbs, graminoids, and less commonly dwarf-shrubs. Snowbed forb communities have relatively sparse cover of few species of mainly forbs. In the alpine zone, these types often occur in a complex fine-scale mosaic with each other.

Composition. Most subalpine or alpine bunchgrass grasslands are dominated by Idaho fescue (*Festuca idahoensis*), alpine fescue (*F. brachyphylla*), green fescue (*F. viridula*), Rocky Mountain fescue (*F. saximontana*), or timber oatgrass (*Danthonia intermedia*), and to a lesser degree, purple reedgrass (*Calamagrostis purpurascens*), downy oat-grass (*Trisetum spicatum*) or muttongrass (*Poa fendleriana*). Forbs are diverse and sometimes abundant in the grasslands. Alpine sedge turfs may be moist or dry and are dominated by showy sedge (*Carex spectabilis*), black alpine sedge (*C. nigricans*), Brewer's sedge (*C. breweri*), capitate sedge (*C. capitata*), nard sedge (*C. nardina*), dunhead sedge (*C. phaeocephala*), or western single-spike sedge (*C. pseudoscirpoidea*).

One or more of the following species dominates alpine heaths: pink mountain-heather (*Phyllodoce empetriformis*), green mountain-heather (*P. glanduliflora*), white mountain-heather (*Cassiope mertensiana*), or black crowberry (*Empetrum nigrum*). Other less extensive dwarf-shrublands may be dominated by the evergreen coniferous common juniper (*Juniperus communis*), the evergreen broadleaf kinnikinnick (*Arctostaphylos uva-ursi*), the deciduous shrubby cinquefoil (*Pentaphylloides floribunda*) or willows (*Salix cascadensis* and *S. reticulata* ssp. *nivalis*). Tree species occurring as shrubby krummholz in the alpine are subalpine fir (*Abies lasiocarpa*), whitebark pine (*Pinus albicaulis*), mountain hemlock (*Tsuga mertensiana*), Engelmann spruce (*Picea engelmannii*), and subalpine larch (*Larix lyallii*).

Fellfields and similar communities are typified by variable species assemblages and co-dominance of multiple species, including any of the previously mentioned species, especially the sedges, as well as golden fleabane (*Erigeron aureus*), Lobb's lupine (*Lupinus sellulus* var. *lobbii*), spreading phlox (*Phlox diffusa*), eight-petal mountain-avens (*Dryas octopetala*), louseworts (*Pedicularis contorta, P. ornithorhyncha*) and many others. Snowbed forb communities are dominated by Tolmie's saxifrage (*Saxifraga tolmiei*), Shasta buckwheat (*Eriogonum*

pyrolifolium), or Piper's woodrush (Luzula piperi).

Other Classifications and Key References. This habitat is equivalent to the alpine communities and the subalpine *Festuca* communities of Franklin and Dyrness ⁸⁸. It is also referred to as Alpine meadows and barren No. 52 ¹³⁶. The Oregon Gap II Project ¹²⁶ and Oregon Vegetation Landscape-Level Cover Types ¹²⁷ that would represent this type are subalpine grassland and alpine fell-snowfields; represented by non-forest in the alpine/parkland zone of Washington Gap ³⁷. Other references describe this habitat ^{61, 65, 75, 80, 94, 105, 112, 123, 139, 195, 207}.



Natural Disturbance Regime. Most natural disturbances seem to be small scale in their effects or very infrequent. Herbivory and associated trampling disturbance by elk, mountain goats, and occasionally bighorn sheep seems to be an important disturbance in some areas, creating patches of open ground, though the current distribution and abundance of these ungulates is in part a result of introductions. Small mammals can also have significant effects on vegetation: e.g., the heather vole occasionally overgrazes

heather communities ⁸⁰. Frost heaving is a climatically related small-scale disturbance that is extremely important in structuring the vegetation ⁸⁰. Extreme variation from the norm in snow pack depth and duration can act as a disturbance, exposing plants to winter dessication ⁸⁰, shortening the growing season, or facilitating summer drought. Subalpine grasslands probably burn on occasion and can be formed or expanded in area by fires in subalpine parkland ¹³⁹.

Succession and Stand Dynamics. Little is known about vegetation changes in these communities, in part because changes are relatively slow. Tree invasion rates into subalpine grasslands are relatively slow compared to other subalpine communities ¹³⁹. Seedling establishment for many plant species in the alpine zone is poor. Heath communities take about 200 years to mature after initial establishment and may occupy the same site for thousands of years ¹³⁹.



Effects of Management and Anthropogenic Impacts. The major human impacts on this habitat are trampling and associated recreational impacts, e.g., tent sites. Resistance and resilience of vegetation to impacts varies by life form ⁴⁸. Sedge turfs are perhaps most resilient to trampling and heaths are least resilient. Trampling to the point of significantly opening an alpine heath canopy will initiate a degradation and erosion phase that results in continuous bare ground, largely unsuitable for vascular plant growth 80. Bare ground in the alpine zone left alone after recreational disturbance will typically not revegetate in a time frame that humans can appreciate. Introduction of exotic ungulates can have noticeable impacts (e.g., mountain goats in the Olympic Mountains). Domestic sheep grazing has also had dramatic impacts 196, especially in the bunchgrass habitats east of the Cascade.

Status and Trends. This habitat is naturally very limited in extent in the region. There has been little to no change in abundance over the last 150 years. Most of this habitat is still in good condition and dominated by native species. Some areas east of the Cascade Crest have been degraded by livestock

use. Recreational impacts are noticeable in some national parks and wilderness areas. Current trends seem to be largely stable, though there may be some slow loss of subalpine grassland to recent tree invasion. Threats include increasing recreational pressures, continued grazing at some sites, and, possibly, global climate change resulting in expansion of trees into this habitat. Only 1 out of 40 plant associations listed in the National Vegetation Classification is considered imperiled ¹⁰.

Eastside (Interior) Grasslands

Rex. C. Crawford and Jimmy Kagan

Geographic Distribution. This habitat is found primarily in the Columbia Basin of Idaho, Oregon, and Washington, at mid- to low elevations and on plateaus in the Blue Mountains, usually within the ponderosa pine zone in Oregon.

Idaho fescue grassland habitats were formerly widespread in the Palouse region of southeastern Washington and adjacent Idaho; most of this habitat has been converted to agriculture. Idaho fescue grasslands still occur in isolated, moist sites near lower treeline in the foothills of the Blue Mountains, the Northern Rockies, and east Cascade near the Columbia River Gorge. Bluebunch wheatgrass grassland habitats are common throughout the Columbia Basin, both as modified native grasslands in deep canyons and the dry Palouse and as fire-induced representatives in the shrub-steppe. Similar grasslands appear on the High Lava Plains ecoregion, where they occur in a matrix with big sagebrush or juniper woodlands. In Oregon they are also found in burned shrub-steppe and canyons in the Basin and Range and Owyhee Uplands. Sand dropseed and three-awn needlegrass grassland habitats are restricted to river terraces in the Columbia Basin, Blue Mountains, and Owyhee Uplands of Oregon and Washington.

Primary location of this habitat extends along the Snake River from Lewiston south to the Owyhee River.

Physical Setting. This habitat develops in hot, dry climates in the Pacific Northwest. Annual precipitation totals 8-20 inches (20-51 cm); only 10% falls in the hottest months, July through September. Snow accumulation is low (1-6 inches [3-15 cm]) and occurs only in January and February in eastern portions of its range and November through March in the west. More snow accumulates in grasslands within the forest matrix. Soils are variable: (1) highly



productive loess soils up to 51 inches (130 cm) deep, (2) rocky flats, (3) steep slopes, and (4) sandy, gravel or cobble soils. An important variant of this habitat occurs on sandy, gravelly, or silty river terraces or seasonally exposed river gravel or Spokane flood deposits. The grassland habitat is typically upland vegetation but it may also include riparian bottomlands dominated by non-native grasses. This habitat is found from 500 to 6,000 ft (152-1,830 m) in elevation.

Landscape Setting. Eastside grassland habitats appear well below and in a matrix with lower treeline Ponderosa Pine Forests and Woodlands or Western Juniper and Mountain Mahogany Woodlands. It can also be part of the lower elevation forest matrix. Most grassland habitat occurs in 2 distinct large landscapes: plateau and canyon grasslands. Several rivers flow through narrow basalt canyons below plateaus supporting prairies or shrub-steppe. The canyons can be some 2,132 ft (650 m) deep below the plateau. The plateau above is composed of gentle slopes with deep silty loess soils in an expansive rolling dune-like landscape. Grasslands may occur in a patchwork with shallow soil scablands or within biscuit scablands or mounded topography. Naturally occurring grasslands are beyond the range of bitterbrush and sagebrush species. This habitat exists today in the shrub-steppe landscape where grasslands are created by brush removal, chaining or spraying, or by fire. Agricultural uses and introduced perennial plants on abandoned or planted fields are common throughout the current distribution of eastside grassland habitats.



Structure. This habitat is dominated by short to medium-tall grasses (<3.3 ft [1 m]). Total herbaceous cover can be closed to only sparsely vegetated. In general, this habitat is an open and irregular arrangement of grass clumps rather than a continuous sod cover. These medium-tall grasslands often have scattered and diverse patches of low shrubs, but few or no medium-tall shrubs (<10% cover of shrubs are taller than the grass layer). Native forbs may contribute significant cover or they may be absent. Grasslands in canyons are

dominated by bunchgrasses growing in lower densities than on deep-soil prairie sites. The soil surface between perennial plants can be covered with a diverse cryptogamic or microbiotic layer of mosses, lichens, and various soil bacteria and algae. Moister environments can support a dense sod of rhizomatous perennial grasses. Annual plants are a common spring and early summer feature of this habitat.

Composition. Bluebunch wheatgrass (*Pseudoroegneria spicata*) and Idaho fescue (*Festuca idahoensis*) are the characteristic native bunchgrasses of this habitat and either or both can be dominant. Idaho fescue is common in more moist areas and bluebunch wheatgrass more abundant in drier areas. Rough fescue (*F. campestris*) is a characteristic dominant on moist sites in northeastern Washington. Sand dropseed (*Sporobolus cryptandrus*) or three-awn (*Aristida longiseta*) are native dominant grasses on hot dry sites in deep canyons. Sandberg bluegrass (*Poa sandbergii*) is usually present, and occasionally codominant in drier areas. Bottlebrush squirreltail (*Elymus elymoides*) and Thurber needlegrass (*Stipa thurberiana*) can be locally dominant. Annual grasses are usually present; cheatgrass (*Bromus tectorum*) is the most widespread. In addition, medusahead (*Taeniatherum caput-medusae*), and other annual bromes (*Bromus commutatus, B. mollis, B. japonicus*) may be present to co-dominant. Moist environments, including riparian bottomlands, are often co-dominated by Kentucky bluegrass (*Poa pratensis*).

A dense and diverse forb layer can be present or entirely absent; >40 species of native forbs can grow in this habitat including balsamroots (*Balsamorhiza* spp.), biscuitroots (*Lomatium* spp.), buckwheat (*Eriogonum* spp.), fleabane (*Erigeron* spp.), lupines (*Lupinus* spp.), and milkvetches (*Astragalus* spp.). Common exotic forbs that can grow in this habitat are knapweeds (*Centaurea solstitialis*, *C. diffusa*, *C. maculosa*), tall tumblemustard (*Sisymbrium altissimum*), and Russian thistle (*Salsola kali*).





locally found in combination with these grassland species. Rabbitbrushes (*Chrysothamnus nauseosus*, *C. viscidiflorus*) can occur in this habitat in small amounts, especially where grazed by livestock. In moist Palouse regions, common snowberry (*Symphoricarpos albus*) or Nootka rose (*Rosa nutkana*) may be present, but is shorter than the bunchgrasses. Dry sites contain low succulent pricklypear (*Opuntia polyacantha*). Big sagebrush (*Artemisia tridentata*) is occasional and may be increasing in grasslands on former shrub-steppe sites. Black hawthorn (*Crataegus douglasii*) and other tall shrubs can form dense thickets near Idaho fescue grasslands. Rarely, ponderosa pine (*Pinus ponderosa*) or western juniper (*Juniperus occidentalis*) can occur as isolated trees.

Other Classifications and Key References. This habitat is called Palouse Prairie, Pacific Northwest grassland, steppe vegetation, or bunchgrass prairie in general ecological literature. Quigley and Arbelbide ¹⁸¹ called this habitat Fescue-Bunchgrass and Wheatgrass Bunchgrass and the dry Grass cover type. The Oregon Gap II Project ¹²⁶ and Oregon Vegetation Landscape-Level Cover Types ¹²⁷ that would represent this type are northeast Oregon canyon grassland, forest-grassland mosaic, and modified grassland; Washington Gap ³⁷ types 13, 21, 22, 24, 29-31, 82, and 99 map this habitat. Kuchler ¹³⁶ includes this within Fescue-wheatgrass and wheatgrass-bluegrass. Franklin and Dyrness ⁸⁸ include this habitat in steppe zones of Washington and Oregon. Other references describe this habitat ^{28, 60, 159, 166, 206, 207}.

Natural Disturbance Regime. The fire-return interval for sagebrush and bunchgrass is estimated at 25 years ²². The native bunchgrass habitat apparently lacked extensive herds of large grazing and browsing animals until the late 1800's. Burrowing animals and their predators likely played important roles in creating small-scale patch patterns.



Succession and Stand Dynamics. Currently fires burn less frequently in the Palouse grasslands than historically because of fire suppression, roads, and conversions to cropland ¹⁵⁹. Without fire, black hawthorn shrubland patches expand on slopes along with common snowberry and rose. Fires covering large areas of shrub-steppe habitat can eliminate shrubs and their seed sources and create eastside grassland habitat. Fires that follow heavy grazing or repeated early season fires can result in annual grasslands of cheatgrass, medusahead, knapweed, or yellow star-thistle. Annual exotic grasslands are common in dry grasslands and are included in modified grasslands as part of the Agriculture habitat.

Effects of Management and Anthropogenic Impacts. Large expanses of grasslands are currently used for livestock ranching. Deep soil Palouse sites are mostly converted to agriculture. Drier grasslands and canyon grasslands, those with shallower soils, steeper topography, or hotter, drier environments, were more intensively grazed and for longer periods than were deep-soil grasslands ²⁰⁷. Evidently, these drier native bunchgrass grasslands changed

irreversibly to persistent annual grass and forblands. Some annual grassland, native bunchgrass, and shrub-steppe habitats were converted to intermediate wheatgrass, or more commonly, crested wheatgrass (*Agropyron cristatum*)-dominated areas. Apparently, these form persistent grasslands and are included as modified grasslands in the Agriculture habitat. With intense livestock use, some riparian bottomlands become dominated by non-native grasses. Many native dropseed grasslands have been submerged by dam reservoirs.

Status and Trends. Most of the Palouse prairie of southeastern Washington and adjacent Idaho and Oregon has been converted to agriculture. Remnants still occur in the foothills of the Blue Mountains and in isolated, moist Columbia Basin sites. The Palouse is one of the most endangered ecosystems in the U.S. ¹⁶⁶ with only 1% of the original habitat remaining; it is highly fragmented with most sites <10 acres. All these areas are subject to weed invasions and drift of aerial biocides. Since 1900, 94% of the Palouse grasslands have been converted to crop, hay, or pasture lands. Quigley and Arbelbide ¹⁸¹ concluded that Fescue-Bunchgrass and Wheatgrass bunchgrass cover types have significantly decreased in area since pre-1900, while exotic forbs and annual grasses have significantly increased since pre-1900. Fifty percent of the plant associations recognized as components of eastside grassland habitat listed in the National Vegetation Classification are considered imperiled or critically imperiled ¹⁰.

Shrub-steppe

Rex. C. Crawford and Jimmy Kagan

Geographic Distribution. Shrub-steppe habitats are common across the Columbia Plateau of Washington, Oregon, Idaho, and adjacent Wyoming, Utah, and Nevada. It extends up into the cold, dry environments of surrounding mountains.

Basin big sagebrush shrub-steppe occurs along stream channels, in valley bottoms and flats throughout eastern Oregon and Washington. Wyoming sagebrush shrub-steppe is the most widespread habitat in eastern Oregon and Washington, occurring throughout the Columbia Plateau and the northern Great Basin. Mountain big sagebrush shrub-steppe habitat occurs throughout the mountains of the eastern Oregon and Washington. Bitterbrush shrub-steppe habitat appears primarily along the eastern slope of the Cascade, from north-central Washington to California and occasionally in the Blue Mountains. Three-tip sagebrush shrub-steppe occurs mostly along the northern and western Columbia Basin in Washington and occasionally appears in the lower valleys of the Blue Mountains and in the Owyhee Upland ecoregions of Oregon. Interior shrub dunes and sandy steppe and shrub-steppe habitat is concentrated at low elevations near the Columbia River and in isolated pockets in the Northern Basin and Range and Owyhee Uplands. Bolander silver sagebrush shrub-steppe is common in southeastern Oregon. Mountain silver sagebrush is more prevalent in the Oregon East Cascade and in montane meadows in the southern Ochoco and Blue Mountains.

Physical Setting. Generally, this habitat is associated with dry, hot environments in the Pacific Northwest although variants are in cool, moist areas with some snow accumulation in climatically dry mountains. Elevation range is wide (300-9,000 ft [91-2,743 m]) with most habitat occurring between 2,000 and 6,000 ft (610-1,830 m). Habitat occurs on deep alluvial, loess, silty or sandy-silty soils, stony flats, ridges, mountain slopes, and slopes of lake beds with ash or pumice soils.



Landscape Setting. Shrub-steppe habitat defines a

biogeographic region and is the major vegetation on average sites in the Columbia Plateau, usually below Ponderosa Pine Forest and Woodlands, and Western Juniper and Mountain Mahogany Woodlands habitats. It forms mosaic landscapes with these woodland habitats and Eastside Grasslands, Dwarf Shrub-steppe, and Desert Playa and Salt Scrub habitats. Mountain sagebrush shrub-steppe occurs at high elevations occasionally within the dry Eastside Mixed Conifer Forest and Montane Mixed Conifer Forest habitats. Shrub-steppe habitat can appear in large landscape patches. Livestock grazing is the primary land use in the shrub-steppe although much has been converted to irrigation or dry land



agriculture. Large areas occur in military training areas and wildlife refuges.

Structure. This habitat is a shrub savanna or shrubland with shrub coverage of 10-60%. In an undisturbed condition, shrub cover varies between 10 and 30%. Shrubs are generally evergreen although deciduous shrubs are prominent in many habitats. Shrub height typically is medium-tall (1.6-

3.3 ft [0.5-1.0 m]) although some sites support shrubs approaching 9 ft (2.7 m) tall. Vegetation structure in this habitat is characteristically an open shrub layer over a moderately open to closed bunchgrass layer. The more northern or productive sites generally have a denser grass layer and sparser shrub layer than southern or more xeric sites. In fact, the rare good-condition site is better characterized as grassland with shrubs than a shrubland. The bunchgrass layer may contain a variety of forbs. Good-condition habitat has very little exposed bare ground, and has mosses and lichens carpeting the area between taller plants. However, heavily grazed sites have dense shrubs making up >40% cover, with introduced annual grasses and little or no moss or lichen cover. Moist sites may support tall bunchgrasses (>3.3 ft [1 m]) or rhizomatous grasses. More southern shrub-steppe may have native low shrubs dominating with bunchgrasses.

Composition. Characteristic and dominant mid-tall shrubs in the shrub-steppe habitat include all 3 subspecies of big sagebrush, basin (*Artemisia tridentata* ssp. *tridentata*), Wyoming (*A. t.* ssp. *wyomingensis*) or mountain (*A. t.* ssp. *vaseyana*), antelope bitterbrush (*Purshia tridentata*), and 2 shorter sagebrushes, silver (*A. cana*) and three-tip (*A. tripartita*). Each of these species can be the only shrub or appear in complex seral conditions with other shrubs. Common shrub complexes are bitterbrush and Wyoming big sagebrush, bitterbrush and three-tip sagebrush, Wyoming big sagebrush and three-tip sagebrush, and mountain big sagebrush and silver sagebrush. Wyoming and mountain big sagebrush can codominate areas with tobacco brush (*Ceanothus velutinus*). Rabbitbrush (*Chrysothamnus viscidiflorus*) and short-spine horsebrush (*Tetradymia spinosa*) are common associates and often dominate sites after disturbance. Big sagebrush occurs with the shorter stiff sagebrush (*A. rigida*) or low sagebrush (*A. arbuscula*) on shallow soils or high elevation sites. Many sandy areas are shrub-free or are open to patchy shrublands of bitterbrush and/or rabbitbrush. Silver sagebrush is the dominant and characteristic shrub along the edges of stream courses, moist meadows, and ponds. Silver sagebrush

When this habitat is in good or better ecological condition a bunchgrass steppe layer is characteristic. Diagnostic native bunchgrasses that often dominate different shrub-steppe habitats are (1) mid-grasses: bluebunch wheatgrass (Pseudoroegneria spicata), Idaho fescue (Festuca idahoensis), bottlebrush squirreltail (Elymus elymoides), and Thurber needlegrass (Stipa thurberiana); (2) short grasses: threadleaf sedge (Carex filifolia) and Sandberg bluegrass (Poa sandbergii); and (3) the tall grass, basin wildrye (Leymus cinereus). Idaho fescue is characteristic of the most productive shrub-steppe vegetation. Bluebunch wheatgrass is co-dominant at xeric locations, whereas western needlegrass (Stipa occidentalis), long-stolon (Carex inops) or Geyer's sedge (C. geyeri) increase in abundance in higher elevation shrub-steppe habitats. Needle-and-thread (Stipa comata) is the characteristic native bunchgrass on stabilized sandy soils. Indian ricegrass (Oryzopsis hymenoides) characterizes

and rabbitbrush are associates in disturbed areas.



dunes. Grass layers on montane sites contain slender wheatgrass (Elymus trachycaulus), mountain fescue (F. brachyphylla), green fescue (F. viridula), Geyer's sedge, or tall bluegrasses (Poa spp.). Bottlebrush squirreltail can be locally important in the Columbia Basin, sand dropseed (Sporobolus cryptandrus) is important in the Basin and Range and basin wildrye is common in the more alkaline areas. Nevada bluegrass (Poa secunda), Richardson muhly (Muhlenbergia richardsonis), or alkali grass (Puccinella spp.) can dominate silver sagebrush flats. Many sites support non-native plants, primarily cheatgrass (Bromus tectorum) or crested wheatgrass (Agropyron cristatum) with or without native grasses. Shrub-steppe habitat, depending on site potential and disturbance history, can be rich in forbs or have little forb cover. Trees may be present in some shrub-steppe habitats, usually as isolated individuals from adjacent forest or woodland habitats.

Other Classifications and Key References. This habitat is called Sagebrush steppe and Great Basin sagebrush by Kuchler ¹³⁶. The Oregon Gap II Project ¹²⁶ and Oregon Vegetation Landscape-Level Cover Types 127 that would represent this type are big sagebrush shrubland, sagebrush steppe, and bitterbrushbig sagebrush shrubland. Franklin and Dyrness 88 discussed this habitat in shrub-steppe zones of Washington and Oregon. Other references describe this habitat 60, 116, 122, 123, 212, 224, 225

Natural Disturbance Regime. Barrett et al. ²² concluded that the fire-return interval for this habitat is 25 years. The native shrub-steppe habitat apparently lacked extensive herds of large grazing and browsing animals until the late 1800's. Burrowing animals and their predators likely played important roles in creating small-scale patch patterns.



Succession and Stand Dynamics. With disturbance, mature stands of big sagebrush are reinvaded through soil-stored or windborne seeds. Invasion can be slow because sagebrush is not disseminated over long distances. Site dominance by big sagebrush usually takes a decade or more depending on fire severity and season, seed rain, post-fire moisture, and plant competition. Three-tip sagebrush is a climax species that reestablishes (from seeds or commonly from sprouts) within 5-10

regimes promote three-tip sagebrush and it can out-compete herbaceous species. Bitterbrush is a climax species that plays a seral role colonizing by seed onto rocky and/or pumice soils. Bitterbrush may be declining and may be replaced by woodlands in the absence of fire. Silver sagebrush is a climax species that establishes during early seral stages and coexists with later arriving species. Big sagebrush, rabbitbrush, and short-spine horsebrush invade and can form dense stands after fire or livestock grazing. Frequent or high-intensity fire can create a patchy shrub cover or can eliminate shrub cover and create Eastside Grasslands habitat.

Effects of Management and Anthropogenic Impacts. Shrub density and annual cover increase, whereas bunchgrass density decreases with livestock use. Repeated or intense disturbance, particularly on drier sites, leads to cheatgrass dominance and replacement of native bunchgrasses. Dry and sandy soils are sensitive to grazing, with needle-and-thread replaced by cheatgrass at most sites. These disturbed sites can be converted to modified grasslands in the Agriculture habitat.

Status and Trends. Shrub-steppe habitat still dominates most of southeastern Oregon although half of its original distribution in the Columbia Basin has been converted to agriculture. Alteration of fire regimes, fragmentation, livestock grazing, and the addition of >800 exotic plant species have changed the character of shrub-steppe habitat. Quigley and Arbelbide ¹⁸¹ concluded that Big Sagebrush and Mountain Sagebrush cover types are significantly smaller in area than before 1900, and that Bitterbrush/Bluebunch Wheatgrass cover type is



similar to the pre-1900 extent. They concluded that Basin Big Sagebrush and Big sagebrush-Warm potential vegetation type's successional pathways are altered, that some pathways of Antelope Bitterbrush are altered and that most pathways for Big Sagebrush-Cool are unaltered. Overall this habitat has seen an increase in exotic plant importance and a decrease in native bunchgrasses. More than half of the Pacific Northwest shrub-steppe habitat community types listed in the National Vegetation Classification are considered imperiled or critically imperiled ¹⁰.

Agriculture, Pasture and Mixed Environs

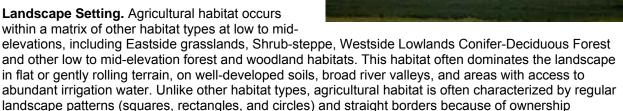
W. Daniel Edge, Rex C. Crawford, and David H. Johnson

Geographic Distribution. Agricultural habitat is widely distributed at low to mid-elevations (<6,000 ft [1,830 m]) throughout both states. This habitat is most abundant in broad river valleys throughout both states and on gentle rolling terrain east of the Cascade.

Physical Setting. This habitat is maintained across a range of climatic conditions typical of both states. Climate constrains agricultural production at upper elevations where there are <90 frost-free days. Agricultural habitat in arid regions east of the Cascade with <10 inches (25 cm) of rainfall require supplemental irrigation or fallow fields for 1-2 years to accumulate sufficient soil moisture. Soils types are variable, but usually have a well developed A horizon. This habitat is found from 0 to 6,000 ft (0 to 1,830 m) elevation.



agricultural habitat and with other adjacent habitats.





Structure. This habitat is structurally diverse because it includes several cover types ranging from low-stature annual grasses and row crops (<3.3 ft [1 m]) to mature orchards (>66 ft [20 m]). However, within any cover type, structural diversity is typically low because usually only 1 to a few species of similar height are cultivated. Depending on management intensity or cultivation method. agricultural habitat may vary substantially in structure annually; cultivated cropland and modified grasslands are typified by periods of bare soil and harvest whereas pastures are moved, haved, or grazed 1 or more times during the growing season. Structural diversity of agricultural habitat is increased

at local scales by the presences of non-cultivated or less intensively managed vegetation such as fencerows, roadsides, field borders, and shelterbelts.

boundaries and multiple crops within a region. Edges can be abrupt along the habitat borders within

Composition. Agricultural habitat varies substantially in composition among the cover types it includes. Cultivated cropland includes >50 species of annual and perennial plants in Oregon and Washington, and hundreds of varieties ranging from vegetables such as carrots, onions, and peas to annual grains such as wheat, oats, barley, and rye. Row crops of vegetables and herbs are characterized by bare soil, plants. and plant debris along bottomland areas of streams and rivers and areas having sufficient water for irrigation. Annual grains, such as barley, oats, and wheat are typically produced in almost continuous stands of vegetation on upland and rolling hill terrain without irrigation.



The orchard/vineyard/nursery cover type is composed of fruit and nut (apples, peaches, pears, and hazelnuts) trees, vineyards (grapes, Kiwi), berries (strawberries, blueberries, blackberries, and raspberries), Christmas trees, and nursery operations (ornamental container and greenhouses). This cover type is generally located on upland sites with access to abundant irrigation. Cultivation for most orchards, vineyards and Christmas tree farms includes an undergrowth of short-stature perennial grasses between the rows of trees, vines, or bushes. Christmas trees are typically produced without irrigation on upland sites with poorer soils. Improved pastures are used to produce perennial



herbaceous plants for grass seed and hay. Alfalfa and several species of fescue (*Festuca* spp.) and bluegrass (*Poa* spp.), orchardgrass (*Dactylis glomerata*), and timothy (*Phleum pratensis*) are commonly seeded in improved pastures. Grass seed fields are single-species stands, whereas pastures maintained for haying are typically composed of 2 to several species. The improved pasture cover type is one of the most common agricultural uses in both states and produced with and without irrigation.



Unimproved pastures are predominately grassland sites, often abandoned fields that have little or no active management such as irrigation, fertilization, or herbicide applications. These sites may or may not be grazed by livestock. Unimproved pastures include rangelands planted to exotic grasses that are found on private land, state wildlife areas, federal wildlife refuges and U.S. Department of Agriculture Conservation Reserve Program (CRP) sites. Grasses commonly planted on CRP sites are crested wheatgrass (*Agropyron cristatum*), tall fescue (*F. arundinacea*), perennial bromes (*Bromus* spp.) and wheatgrasses (*Elytrigia* spp.). Intensively grazed rangelands, which have been seeded to intermediate

wheatgrass (Elytrigia intermedia), crested wheatgrass, or are dominated by increaser exotics such as Kentucky wheatgrass (*Poa pratensis*) or tall oatgrass (*Arrhenatherum elatius*) are unimproved pastures. Other unimproved pastures have been cleared and intensively farmed in the past, but are allowed to convert to other vegetation. These sites may be composed of uncut hay, litter from previous seasons, standing dead grass and herbaceous material, invasive exotic plants (tansy ragwort [Senecio jacobea], thistle [Cirsium spp.], Himalaya blackberry [Rubus discolor], and Scot's broom [Cytisus scoparius]) with patches of native black hawthorn (Crataegus douglasii), snowberry (Symphoricarpos spp.), spirea (Spirea spp.), poison oak (Toxicodendron diversilobum), and encroachment of various tree species, depending on seed source and environment.

Modified grasslands are generally overgrazed habitats that formerly were native grasslands or shrubsteppe but are now dominated by annual plants with only remnant individual plants of the native vegetation. Cheatgrass (Bromus tectorum), other annual bromes, medusahead (Taeniatherum caputmedusae), bulbous bluegrass (Poa bulbosa), and knapweeds (Centaurea spp.) are common increasers that form modified grasslands. Fire, following heavy grazing or repeated early season fires can create modified grassland monocultures of cheatgrass.

Agricultural habitat also contains scattered dwellings and outbuildings such as barns and silos, rural cemeteries, ditchbanks, windbreaks, and small inclusions of remnant native vegetation. These sites typically have a discontinuous tree layer or 1 to a few trees over a ground cover similar to improved or unimproved pastures.

Other Classifications and Key References. Quigley and Arbelbide ¹⁸¹ referred to this as agricultural and exotic forbs-annual grasses cover types. Csuti et al. ⁵⁸ referred to this habitat as agricultural. The Oregon Gap II Project 126 and Oregon Vegetation Landscape-Level Cover Type 127 that would represent this type is agriculture. U.S. Department of Agriculture Conservation Reserve Program lands are included in this habitat.

Natural Disturbance Regime. Natural fires are almost totally suppressed in this habitat, except for unimproved pastures and modified grasslands. where fire-return intervals can resemble those of



native grassland habitats. Fires are generally less frequent today than in the past, primarily because of fire suppression, construction of roads, and conversion of grass and forests to cropland ¹⁵⁹. Bottomland areas along streams and rivers are subject to periodic floods, which may remove or deposit large amounts of soil.



Succession and Stand Dynamics. Management practices disrupt natural succession and stand dynamics in most of the agricultural habitats. Abandoned eastside agricultural habitats may convert to other habitats, mostly grassland and shrub habitats from the surrounding native habitats. Some agricultural habitats that occur on highly erodible soils, especially east of the Cascade, have been enrolled in the U.S. Department of Agriculture Conservation Reserve Program. In the absence of fire or mowing, west side unimproved pastures have increasing amounts of hawthorn, snowberry, rose (Rosa spp.), Himalaya blackberry, spirea, Scot's broom, and poison oak. Douglas-fir or other trees

can be primary invaders in some environments.

Effects of Management and Anthropogenic Impacts. The dominant characteristic of agricultural habitat is a regular pattern of management and vegetation disturbance. With the exception of the unimproved pasture cover type, most areas classified as agricultural habitat receive regular inputs of fertilizer and pesticides and have some form of vegetation harvest and manipulation. Management practices in cultivated cropland include different tillage systems, resulting in vegetation residues during the non-growing season that range from bare soil to 100% litter. Cultivation of some crops, especially in the arid eastern portions of both states, may require the land to remain fallow for 1-2 growing seasons in order to store sufficient soil moisture to grow another crop. Harvest in cultivated cropland, Christmas tree plantations, and nurseries, and mowing or haying in improved pasture cover types substantially change the structure of vegetation. Harvest in orchards and vineyards are typically less intrusive, but these crops as well as Christmas trees and some ornamental nurseries are regularly pruned. Improved pastures are often grazed after haying or during the non-growing season. Livestock grazing is the dominant use of unimproved pastures. All of these practices prevent agricultural areas from reverting to native vegetation. Excessive grazing in unimproved pastures may increase the prevalence of weedy or exotic species.

Status and Trends. Agricultural habitat has steadily increased in amount and size in both states since Eurasian settlement of the region. Conversion to agricultural habitat threatens several native habitat types ¹⁶⁶. The greatest conversion of native habitats to agricultural production occurred between 1950 and 1985, primarily as a function of U.S. agricultural policy ⁹⁶. Since the 1985 Farm Bill and the economic downturn of the early to mid 1980's, the amount of land in agricultural habitat has stabilized and begun to decline ¹⁶⁴. The 1985 and subsequent Farm Bills contained conservation provisions encouraging farmers to convert agricultural land to native habitats ^{96, 153}. Clean farming practices and single-product



farms have become prevalent since the 1960's, resulting in larger farms and widespread removal of fencerows, field borders, roadsides, and shelterbelts ^{96, 153, 164}. In Oregon, land-use planning laws prevent or slow urban encroachment and subdivisions into areas zoned as agriculture. Washington's growth management is currently controlled by counties and agricultural land conversion to urban development is much less regulated.

Urban and Mixed Environs

Howard L. Ferguson

Geographic Distribution. Urban habitat occurs throughout Oregon and Washington. Most urban development is located west of the Cascade of both Oregon and Washington, with the exception of Spokane, Washington, which developed because of early railroad systems and connections to the East. However, urban growth is being felt in almost every small town throughout the Pacific Northwest.

Physical Setting. Urban development occurs in a variety of sites in the Pacific Northwest. It creates a physical setting unique to itself: temperatures are elevated and background lighting is increased; wind velocities are altered by the urban landscape, often reduced except around the tallest structures downtown, where high-velocity winds are funneled around the skyscrapers. Urban development often occurs in areas with little or no slope and frequently includes wetland habitats. Many of these wetlands have been filled in and eliminated. Today, ironically, many artificial "wetland" impoundments are being created for stormwater management, whose function is the same as the original wetland that was destroyed.

Landscape Setting. Urban development occurs within or adjacent to nearly every habitat type in Oregon and Washington, and often replaces habitats that are valuable for wildlife. The highest urban densities normally occur in lower elevations along natural or human-made transportation corridors, such as rivers, railroad lines, coastlines, or interstate highways. These areas often contain good soils with little or no slope and lush vegetation. Once level areas become crowded, growth continues along rivers or shores of lakes or oceans, and eventually up elevated sites with steep slopes or rocky outcrops. Because early settlers often modified the original landscape for agricultural purposes, many of our urban areas are surrounded by agricultural and grazing lands.

Structure. The original habitat is drastically altered in urban environments and is replaced by buildings, impermeable surfaces, bridges, dams, and planting of non-native species. Some human-made structures provide habitats similar to those of cavities, caves, fissures, cliffs, and ledges. With the onset of urban development, total crown cover and tree density are reduced to make way for the construction of buildings and associated infrastructure. Many structural features typical of the historical vegetation, such as snags, dead and downed wood, and brush piles, are often completely removed from the landscape. Understory vegetation may be completely absent, or if present, is diminutive and single-layered. Typically, 3 zones are characteristic of urban habitat.

High-density Zone. The high-density zone is the downtown area of the inner city. It also encompasses the heavy industrial and large commercial interests of the city in addition to high-density housing areas such as apartment buildings or high-rise condominiums. This zone has =60% of its total surface area covered by impervious surfaces. This zone has the smallest lot size, the tallest buildings, the least amount of total tree canopy cover, the lowest tree density, the highest percentage of exotics, the poorest understory and subcanopy, and the poorest vegetative structure ^{4a, 116a, 185a}. Human structures have replaced almost all vegetation ^{23b, 148a}. Road density is the highest of all zones. An



example of road density can be seen from Washington's Growth Management Plan requiring Master Comprehensive Plans to set aside 20% of the identified urban growth area for roads and road rights-ofway. For example, Spokane's urban growth area is approximately 57,000 acres (23,077 ha): therefore >11,000 acres (4,453 ha) were set aside for road surfaces.

In the high-density zone, land-use practices have removed most of the native vegetation. Patch sizes of remaining natural areas often are so small that native interior species cannot be supported. Not only are remaining patches of native vegetation typically disconnected, but also they are frequently missing the full complement of vertical strata ¹⁴⁹. Stream corridors become heavily impacted and discontinuous. Most, if not all, wetlands have been filled or removed. Large buildings dominate the landscape and determine the placement of vegetation in this zone ^{30a}. This zone has the most street tree strips or sidewalk trees, most of which are exotics. There is virtually no natural tree replacement, and new trees are planted only when old ones die or are removed. Replacement trees are chosen for their small root systems and are generally short in stature with small diameters. Ground cover in this zone, if not synthetic or impervious, is typically exotic grasses or exotic annuals, most of which are rarely allowed to go to seed. Snags, woody debris, rock piles, and any other natural structures are essentially nonexistent. There are few tree cavities because of cosmetic pruning, cavity filling, snag removal, and tree thinning 149.

Medium-density Zone. This zone, continuing out from the center of the continuum is the mediumdensity zone, composed of light industry mixed with high-density residential areas. Housing density of 3-6 single-family homes per acre (7-15 per ha) is typical. Compared with the high-density zone, this zone has more potential wildlife habitat. With 30-59% impervious soil cover, this zone has 41-70% of the ground available for plants. Road density is less than the high-density zone.

Vegetation in this mid-zone is typically composed of non-native plant species. Native plants, when

present, represent only a limited range of the natural diversity for the area.

The shrub layer is typically clipped or minimal, even in heavily vegetated areas. Characteristic of this zone are manicured lawns, trimmed hedges, and topped trees. Lawns can be highly productive 82a, 97a. Tree canopy is still discontinuous and consists of 1-2 levels, if present at all. Consequently, vertical vegetative diversity and total amount of understory are still low. Coarse and fine woody debris is minimal or absent: most snags and diseased live trees are still removed as hazards in this zone 119a, 119b Isolated wetlands, stream corridors, open spaces, and greenbelts are more frequently retained in this

zone than in the high-density zone. However, remnant wetland and upland areas are often widely separated by urban development.

Low-density Zone. The low-density zone is the outer zone of the urban-rural continuum. This zone contains only 10-29% impervious ground cover and normally contains only single-family homes. It has more natural ground cover than artificial surfaces. Vegetation is denser and more abundant than in the



previous two zones. Typical housing densities are 0.4-1.6 single-family homes per acre (1-4 per ha). Road density is lowest of all 3 zones and consists of many secondary and tertiary roads. Roads, fences, livestock paddocks, and pets are more abundant than in neighboring rural areas. With many animals and limited acreage, pasture conditions may be more overgrazed in this zone than in the rural zone; overgrazing can significantly affect shrub layers as well. Areas around home sites are often cleared for fire protection. Dogs are more likely to be loose and allowed to run free, increasing disturbance levels and wildlife harassment in this zone. Vegetable and flower gardens are widespread; fencing is prevalent.

Many wetlands remain and are less impacted. Water levels are more stable and peak flows are more typical of historical flows. Water tables are less impacted and vernal wetlands are more frequent; stream corridors are less impacted and more continuous.

Although this zone may have large areas of native vegetation and is generally the least impacted of all 3 zones; it still has been significantly altered by human



activities and associated disturbances. This zone has the most vertical and horizontal structure and diversity of any of the 3 urban zones ^{30a, 80a, 140a, 187a}. In forested areas, tree conditions are semi-natural, although stand characteristics vary from parcel to parcel. The tree canopy is more continuous and may include multiple levels. Patch sizes are large enough to support native interior species. Large blocks of native vegetation may still be found, and some of these may be connected to large areas of native undeveloped land. In this zone, snags, diseased trees, coarse and fine woody debris, brush piles, and rock piles are widespread. Structural diversity approaches historical levels. Non-

native hedges are nearly nonexistent and the native shrub layer, except for small areas around houses, is relatively intact. Lawns are fewer, and native ground covers are more common than in the previous two zones.

Composition. Remnant isolated blocks of native vegetation may be found scattered throughout a town or city mixed with a multitude of introduced exotic vegetation. As urban development increases, these remnant native stands become fragmented and isolated. The dominant species in an urban setting may be exotic or native; for example, in Seattle, the dominant species in 1 area may be Douglas-fir (*Pseudotsuga menziesii*), whereas a few blocks away it may be the exotic silver maple (*Acer saccharinum*). Dominant species will not only vary from city to city but also within each city and within each of the 3 urban zones. Nowack ¹⁶⁷ found that in the high-density urban zone, species richness is low, and in 1 case, 4 species made up almost 50% of the cover. In the same study, exotics made up 69% of the total species.

In urban and suburban areas, species richness is often increased because of the introduction of exotics. The juxtaposition of exotics interspersed with native vegetation produces a diverse mosaic with areas of extensive edge. Also, because of irrigation and the addition of fertilizers, the biomass in the urban communities is often increased ¹⁴⁹.

Interest in the use of native plants for landscaping is rapidly expanding ^{135, 172}, particularly in the more arid sites where drought-resistant natives are the only plants able to survive without water.

Across the U.S., urban tree cover ranges from 1 to 55% ¹⁶⁷. As expected, tree cover tends to be highest in cities developed in naturally forested areas with an average of 32% cover in forested areas, 28% in grasslands, and 10% in arid areas. Yakima, Washington, has an overall city tree cover of 18%, ranging from 10% to 12% in the industrial/commercial area to 23% in the low-density residential zone ¹⁶⁷.

Remnant blocks of native vegetation or native trees left standing in yards and parks will compositionally be related to whatever native habitat was present on site prior to development. In the Puget Sound and Willamette Valley areas, Douglas-fir is a major constituent, whereas the Spokane area has a lot of ponderosa pine (*Pinus ponderosa*).

Other Classifications and Key References. Many attempts have been made to classify or describe the complex urban environment. The Washington GAP Analysis ³⁷ classified urban environments as "developed" land cover using the same 3 zones as described above: (1) high density (>60% impervious surface); (2) medium density (30-60% impervious surface); and (3) low density (10-30% impervious surface). The Oregon Gap II Project ¹²⁶ and Oregon Vegetation Landscape-Level Cover Types ¹²⁷ represented this type as an urban class. Several other relevant studies characterizing the urban environment have been reported ^{182, 129, 34, 70, 151}.

Natural Disturbance Regime. In many instances, natural disturbances are modified or prevented from occurring by humans over the landscape and this is particularly true of urban areas. However, disturbances such as ice, wind, or firestorms still occur. The severity of these intermittent disturbances varies greatly in magnitude and their impact on the landscape varies accordingly. One of the differences between urban and non-urban landscapes is the lengthening of the disturbance cycles. Another is found in the aftermath of these disturbances. In urban areas, damaged trees are often entirely removed and if they are replaced, a shorter, smaller tree, often non-native, is selected. The natural fire disturbance interval is highly modified in the urban environment. Fire (mostly accidental or arson) still occurs, and is quickly suppressed. Another natural disturbance in many of our Pacific Northwest towns is flooding, which historically altered and rerouted many of our rivers and streams, and still scarifies fields and deposits soil on flood plains and potentially recharges local aquifers. Floods now are more frequent and more violent than in the past because of the many modifications made to our watersheds. Attempts to lessen flooding in urban areas often lead to channelization, paving, or diking of our waterways, most of which fail in their attempt to stem the flooding and usually result in increased flooding for the communities farther downstream.

Succession and Stand Dynamics. Due to anthropogenic influences found in the urban environment, succession differs in the urban area from that expected for a native stand. Rowntree 185 emphasized that urbanization is not in the same category as natural disturbance in affecting succession. He points out that urbanization is anthropogenic and acts to remove complete vegetation associations and creates new ones made of mixes of native residual vegetation and introduced vegetation. Much human effort in the city goes toward either completely removing native vegetation or sustaining or maintaining a specific vegetative type, e.g., lawns or hedges. Much of the vegetative community remains static. Understory and ground covers are constantly pruned or removed, seedlings are pulled and lawns are planted, fertilized, mowed, and meticulously maintained. Trees may be protected to maturity or even senescence, yet communities are so fragmented or modified that a genuine old-growth community never exists. However, a type of "urban succession" occurs across the urban landscape. The older neighborhoods with their mature stands are at a later seral stage than new developments; species diversity is characteristically higher in older neighborhoods as well. An oddity of the urban environment is the absence of typical structure generally found within the various seral stages. For example, the understory is often removed in a typical mid-seral stand to give it a "park-like" look. Or if the understory is allowed to remain, it is kept pruned to a consistent height. Lawns are the ever-present substitute for native ground covers. Multilayered habitat is often reduced to 1 or 2 heights. Vertical and horizontal structural diversity is drastically reduced.

Effects of Management and Anthropogenic Impacts. These additional, often irreversible, impacts include more impervious surfaces, more and larger human-made structures, large-scale storm and wastewater management, large-scale sewage treatment, water and air pollution, toxic chemicals, toxic chemical use on urban lawns and gardens, removal of species considered to be pests, predation and disturbance by pets and feral cats and dogs, and the extensive and continual removal of habitat due to expanding urbanization, and in some cases, uncontrolled development. Another significant impact is the introduction and cultivation of exotics in urban areas. Native vegetation is often completely replaced by exotics, leaving little trace of the native vegetative cover.

Status and Trends. From 1970 to 1990, >30,000 mile² (77,700 km²) of rural lands in the U.S. became urban, as classified by the U.S. Census Bureau. That amount of land equals about one third of Oregon's total land area ¹². From 1940 to 1970, the population of the Portland urban region doubled and the amount of land occupied by that population quadrupled ²⁰¹. More than 300 new residents arrive in Washington each day, and each day, Washington loses 100 acres (41 ha) of forest to development ²¹⁵. Using satellite photos and GIS software, American Forests ⁹ discovered that nearly one third of Puget Sound's most heavily timbered land has disappeared since the early 1970's. The amount of land with few or no trees more than doubled, from 25% to 57%, an increase of >1 million acres (404,858 ha). Development and associated urban growth was blamed as the single biggest factor affecting the area's environment. This urban growth is predicted to continue to increase at an accelerated pace, at the expense of native habitat.

Open Water - Lakes, Rivers, and Streams

Eva L. Greda, David H. Johnson, and Tom O'Neil

Lakes, Ponds, and Reservoirs

Geographical Distribution. Lakes in Oregon and Washington occur statewide and are found from near sea level to about 10,200 ft (3,110 m) above sea level. There are 3,887 lakes and reservoirs in western Washington and they total 176,920 acres (71,628 ha) ²²⁶. In contrast, there are 4,073 lakes and reservoirs in eastern Washington that total 436,843 acres (176,860 ha) ²²⁷. There are 6,000 lakes, ponds, and reservoirs in Oregon including almost 1,800 named lakes and over 3,800 named reservoirs, all amounting to 270,641 acres (109,571 ha). Oregon has the deepest lake in the nation, Crater Lake, at 1,932 ft (589 m) ²³.

Physical Setting. Continental glaciers melted and left depressions, where water accumulated and formed many lakes in the region. These kinds of lakes are predominantly found in Lower Puget Sound. Landslides that blocked natural valleys also allowed water to fill in behind them to form lakes, like Crescent Lake, Washington. The lakes in the Cascade and Olympic ranges were formed through glaciation and range in elevation from 2,500 to 5,000 ft (762 to 1,524 m). Beavers create many ponds and marshes in Oregon and Washington. Craters created



by extinct volcanoes, like Battleground Lake, Washington, also formed lakes. Human-made reservoirs created by dams impound water that creates lakes behind them, like Bonneville Dam on the main stem of the Columbia River. In the lower Columbia Basin, many lakes formed in depressions and rocky coulees through the process of seepage from irrigation waters ²²⁶.

Structure. There are 4 distinct zones within this aquatic system: (1) the littoral zone at the edge of lakes is the most productive with diverse aquatic beds and emergent wetlands (part of Herbaceous Wetland's habitat); (2) the limnetic zone is deep open water, dominated by phytoplankton and freshwater fish, and extends down to the limits of light penetration; (3) the profundal zone below the limnetic zone, devoid of plant life and dominated with detritivores; (4) and the benthic zone reflecting bottom soil and sediments. Nutrients from the profundal zone are recycled back to upper layers by the spring and fall turnover of the water. Water in temperate climates stratifies because of the changes in water density. The uppermost layer, the epilimnion, is where water is warmer (less dense). Next, the metalimnion or thermocline, is a narrow layer that prevents the mixing of the upper and lowermost layers. The lowest layer is the



hypolimnion, with colder and most dense waters. During the fall turnover, the cooled upper layers are mixed with other layers through wind action.

Natural Disturbance Regime. There are seasonal and decadal variations in the patterns of precipitation. In the Coast Range, there is usually 1 month of drought per year (usually July or August)

and 2 months of drought once in a decade. The Willamette Valley and the Cascade experience 1 month with no rain every year and a 2-month dry period every third year. In eastern Oregon, dry periods last 2 or 3 months every year, with dry spells as long as 4-6 months occurring once every 4 years. Dry years, with

<33% of normal precipitation occur once every 30 years along the coast, every 20 years in the Willamette Valley, every 30 years in the Cascade, and every 15 years in most of eastern Oregon ²³.

Floods occur in Oregon and Washington every year. Flooding season west of the Cascade occurs from October through April, with more than half of the floods occurring during December and January. Floods are the result of precipitation and snow melts. Floods west of the Cascade are influenced by precipitation mostly and thus are short-lived, while east of the Cascade floods are caused by melting snow, and the amount of flooding depends on how fast the snow melts. High water levels frequently last up to 60 days. In 1984, heavy precipitation flooded Malheur and Harney lakes to the point where the 2 lakes were joined together for several years. The worst floods have resulted from cloudbursts caused by thunderstorms, like Heppner, Oregon's 1903 flood. Other "flash floods" in the region were among the largest floods in the U.S. and occurred in the John Day Basin's Meyers Canyon in 1956 and the Umatilla Basin's Lane Canyon in 1965.

Effects of Management and Anthropogenic Impacts. Sewage effluents caused eutrophication of Lake Washington in Seattle, where plants increased in biomass and caused decreased light transmission. The situation was corrected, however, before it became serious as a result of a campaign of public education, and timely cleanup of the lake ¹⁴⁶. Irrigation projects aimed at watering drier portions of the landscape may pose flooding dangers, as was the case with Soap Lake and Lake Leonore in eastern Washington. Finally, natural salinity of lakes can decrease as a result of irrigation withdrawal and can change the biota associated with them ⁹².

Rivers and Streams

Geographic Distribution. Streams and rivers are distributed statewide in Oregon and Washington, forming a continuous network connecting high mountain areas to lowlands and the Pacific coast. There are >12,000 named rivers and streams in Oregon, totaling 112,640 miles (181,238 km) ²³ in length. Oregon's longest stretch of river is the Columbia (309 miles [497 km]) that borders Oregon and Washington. The longest river in Oregon is the John Day (284 miles [457 km]) and the shortest river is the D River (440 ft [134 m]) that is the world's second shortest river. Washington has more streams than any other state except Alaska. In Washington, the coastal region has 3,783 rivers and streams totaling 8,176 miles (13,155 km) ¹⁷⁴. The Puget Sound Region has 10,217 rivers and streams, which add to 16,600 miles (26,709 km) in length ²²³. The rivers and streams range from cold, fast-moving high-elevation streams to warmer lowland valley rivers ²²³. In all, there are 13,955 rivers and streams that add up to

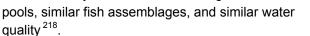
24,774 miles (39,861 km) ¹⁷⁴. There are many more streams in Washington yet to be catalogued ¹⁷⁴.

Physical Setting. Climate of the area's coastal region is very wet. The northern region in Washington is volcanic and bordered to the east by the Olympic Mountain Range, on the north by the Strait of Juan de Fuca, and on the west by the Pacific Ocean. In contrast, the southern portion in Washington is characterized by low-lying, rolling hills ¹⁷⁴. The Puget Sound Region has a wet climate. Most of the streams entering Puget Sound have originated in glacier fields high in the mountains.



Water from melting snowpacks and glaciers provide flow during the spring and winter. Annual rainfall in the lowlands ranges from 35 to 50 inches (89-127 cm), from 75 to 100 inches (191 to 254 cm) in the foothills, and from 100 to >200 inches (254 to 508 cm) in the mountains (mostly in the form of snow) 174.

Rivers and streams in southwestern Oregon are fed by rain and are located in an area composed of sheared bedrock and is thus an unstable terrain. Streams in that area have high suspended-sediment loads. Beds composed of gravel and sand are easily transported during floods. The western Cascade in Washington and Oregon are composed of volcanically derived rocks and are more stable. They have low sediment-transport rates and stable beds composed largely of cobbles and boulders, which move only during extreme events ⁸¹. Velocities of river flow ranges from as little as 0.2 to 12 mph (0.3 to19.3 km/hr) while large streams have an average annual flow of 10 cubic feet (0.3 m³) per second or greater ^{23, 169}. Rivers and streams in the Willamette Valley are warm, productive, turbid, and have high ionic strength. They are characterized by deep pools, and highly embedded stream bottoms with claypan and muddy substrates, and the greatest fish species diversity. High desert streams of the interior are similar to those of the Willamette Valley but are shallower, with fewer pools, and more runs, glides, cobbles, boulders, and sand. The Cascade and Blue mountains are similar in that they have more runs and glides and fewer



Landscape setting. This habitat occurs throughout Washington and Oregon. Ponds, lakes, and reservoirs are typically adjacent to Herbaceous Wetlands, while rivers and streams typically adjoin the Westside Riparian Wetlands, Eastside Riparian Wetlands, Herbaceous Wetlands, or Bays and Estuaries habitats.

Other Classifications and Key References. This habitat is called riverine and lacustrine in Anderson et al. ¹⁰, Cowardin et al. ⁵³, Washington Gap Analysis Project ³⁷, Mayer and Laudenslayer ¹⁵⁰, and Wetzel ²¹⁷. However, this habitat is referred to as Open Water in the Oregon Gap II Project ¹²⁶ and Oregon Vegetation Landscape-Level Cover Types ¹²⁷.

Effects of Management and Anthropogenic Impacts. Removal of gravel results in reduction of spawning areas for anadromous fish. Overgrazing, and loss of vegetation caused by logging produces increased water temperatures and excessive siltation, harming the invertebrate communities such as that reported in the John Day River Basin, Oregon ¹⁴⁶. Incorrectly installed culverts may act as barriers

to migrating fish and may contribute to erosion and siltation downstream ¹⁷⁴. Construction of dams is associated with changes in water quality, fish passage, competition between species, loss of spawning areas because of flooding, and declines in native fish populations ¹⁴⁶. Historically, the region's rivers contained more braided multi-channels. Flood control measures such as channel straightening, diking, or removal of streambed material along with urban and agriculture development have all contributed to a



loss of oxbows, river meanders, and flood plains. Unauthorized or over-appropriated withdrawals of water from the natural drainages also have caused a loss of open water habitat that has been detrimental to fish and wildlife production, particularly in the summer ¹⁷⁴.

Agricultural, industrial, and sewage runoff such as salts, sediments, fertilizers, pesticides, and bacteria harm aquatic species ¹⁴⁶. Sludge and heavy waste buildup in estuaries is harmful to fish and shellfish. Unregulated aerial spraying of pesticides over agricultural areas also poses a threat to aquatic and terrestrial life ¹⁷⁴. Direct loss of habitat and water quality occurs through irrigation ¹³⁰. The Oregon Department of Environmental Quality, after a study of water quality of the Willamette River, determined that up to 80% of water pollution enters the river from nonpoint sources and especially agricultural activity ²³. Very large floods (e.g., Oregon Flood of 1964) may change the channels permanently through the settling of large amounts of sediments from hillslopes, through debris flow, and through movement of large boulders, particularly in the montane areas. The width of the channel along the main middle fork of the Willamette increased over a period of 8 years. Clearcutting creates excessive intermittent runoff conditions and increases erosion and siltation of streams as well as diminishes shade, and therefore causes higher water temperatures, fewer terrestrial and aquatic food organisms, and increased predation. Landslides, which contributed to the widening of the channel, were a direct result of clearcutting. Clearcut logging can alter snow accumulation and increase the size of peak flows during times of snowmelt 197. Clearcutting and vegetation removal affects the temperatures of streams, increasing them in the summer and decreasing in winter, especially in eastern parts of the Oregon and Washington ²⁴. Building of roads, especially those of poor quality, can be a major

contributor to sedimentation in the streams ⁸². **Status and Trends.** The principal trend has been in relationship to dam building or chappelization for

relationship to dam building or channelization for hydroelectric power, flood control, or irrigation purposes. As an example, in 1994, there were >900 dams in Washington alone. The dams vary according to size, primary purpose, and ownership (state, federal, private, local) ²¹⁴. The first dam and reservoir in Washington was the Monroe Street Dam and Reservoir, built in 1890 at Spokane Falls. Since then the engineering and equipment necessary for



dam building developed substantially, culminating in such projects as the Grand Coulee Dam on the Columbia River ²¹⁴. In response to the damaging effects of dams on the indigenous biota and alteration and destruction of freshwater aquatic habitats, Oregon and Washington state governments questioned the benefits of dams, especially in light of the federal listing of several salmon species. There are now talks of possibly removing small dams, like the Savage Rapids Dam in Oregon, to removing large federal dams like those on the lower Snake River ²³.

Herbaceous Wetlands

Rex C. Crawford, Jimmy Kagan, and Christopher B. Chappell

Geographic Distribution. Herbaceous wetlands are found throughout the world and are represented in Oregon and Washington wherever local hydrologic conditions promote their development. This habitat includes all those except bogs and those within Subalpine Parkland and Alpine.

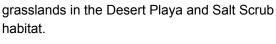
Freshwater aquatic bed habitats are found throughout the Pacific Northwest, usually in isolated sites. They are more widespread in valley bottoms and high rainfall areas (e.g., Willamette Valley, Puget Trough, coastal terraces, coastal dunes), but are present in montane and arid climates as well. Hardstem bulrush-cattail-burred marshes occur in wet areas throughout Oregon and Washington. Large marshes are common in the lake basins of Klamath, Lake, and Harney counties, Oregon. Sedge meadows and montane meadows are common in the Blue and Ochoco mountains of central and northeastern Oregon, and in the valleys of the Olympic and Cascade Mountains and Okanogan Highlands. Extensive wet meadow habitats occur in Klamath, Deschutes, and western Lake Counties in Oregon.

Physical Setting. This habitat is found on permanently flooded sites that are usually associated with oxbow lakes, dune lakes, or potholes. Seasonally to semi-permanently flooded wetlands are found where standing freshwater is present through part of the growing season and the soils stay saturated throughout the season. Some sites are temporarily to seasonally flooded meadows and generally occur on clay, pluvial, or alluvial deposits within montane meadows, or along stream channels in shrubland or woodland riparian vegetation. In



general, this habitat is flat, usually with stream or river channels or open water present. Elevation varies from sea level to 10,000 ft. (3,048 m), although infrequently above 6,000 ft (1,830 m).

Landscape Setting. Herbaceous wetlands are found in all terrestrial habitats except Subalpine Parkland, Alpine Grasslands, and Shrublands habitats. Herbaceous wetlands commonly form a pattern with Westside and Eastside Riparian-Wetlands and Montane Coniferous Wetlands habitats along stream corridors. These marshes and wetlands also occur in closed basins in a mosaic with open water by lakeshores or ponds. Extensive deflation plain wetlands have developed between Coastal Dunes and Beaches habitat and the Pacific Ocean. Herbaceous wetlands are found in a mosaic with alkali





Structure. The herbaceous wetland habitat is generally a mix of emergent herbaceous plants with a grass-like life form (graminoids). These meadows often occur with deep or shallow water habitats with floating or rooting aquatic forbs. Various wetland communities are found in mosaics or in nearly pure stands of single species. Herbaceous cover is open to dense. The habitat can be comprised of tule marshes >6.6 ft (2 m) tall or sedge meadows and

wetlands <3.3 ft (1 m) tall. It can be a dense, rhizomatous sward or a tufted graminoid wetland. Graminoid wetland vegetation generally lacks many forbs, although the open extreme of this type contains a diverse forb component between widely spaced tall tufted grasses.

Composition. Various grasses or grass-like plants dominate or co-dominate these habitats. Cattails (Typha latifolia) occur widely, sometimes adjacent to open water with aquatic bed plants. Several bulrush species (Scirpus acutus, S. tabernaemontani, S. maritimus, S. americanus, S. nevadensis) occur in nearly pure stands or in mosaics with cattails or sedges (Carex spp.). Burreed (Sparganium angustifolium , S. eurycarpum) are the most important graminoids in areas with up to 3.3 ft (1m) of deep standing water. A variety of sedges characterize this habitat. Some sedges (Carex aquatilis, C. lasiocarpa, C. scopulorum, C. simulata, C. utriculata, C. vesicaria) tend to occur in cold to cool environments. Other sedges (C. aquatilis var. dives, C. angustata, C. interior, C. microptera, C. nebrascensis) tend to be at lower elevations in milder or warmer environments. Slough sedge (C. obnupta), and several rush species (Juncus falcatus, J. effusus, J. balticus) are characteristic of coastal dune wetlands that are included in this habitat. Several spike rush species (Eleocharis spp.) and rush species can be important. Common grasses that can be local dominants and indicators of this habitat are American sloughgrass (Beckmannia syzigachne), bluejoint reedgrass (Calamagrostis canadensis), mannagrass (Glyceria spp.) and tufted hairgrass (Deschampsia caespitosa). Important introduced grasses that increase and can dominate with disturbance in this wetland habitat include reed canary grass (Phalaris arundinacea), tall fescue (Festuca arundinacea) and Kentucky bluegrass (Poa pratensis).

Aquatic beds are part of this habitat and support a number of rooted aquatic plants, such as, yellow pond lily (*Nuphar lutea*) and unrooted, floating plants such as pondweeds (*Potamogeton* spp.), duckweed (*Lemna minor*), or water-meals (*Wolffia* spp.). Emergent herbaceous broadleaf plants, such as Pacific water parsley (*Oenanthe sarmentosa*), buckbean (*Menyanthes trifoliata*), water star-warts (*Callitriche* spp.), or bladderworts (*Utricularia* spp.) grow in permanent and semi-permanent standing water. Pacific silverweed (*Argentina egedii*) is



common in coastal dune wetlands. Montane meadows occasionally are forb dominated with plants such as arrowleaf groundsel (*Senecio triangularis*) or ladyfern (*Athyrium filix-femina*). Climbing nightshade (*Solanum dulcamara*), purple loosestrife (*Lythrum salicaria*), and poison hemlock (*Conium maculatum*) are common non-native forbs in wetland habitats.

Shrubs or trees are not a common part of this herbaceous habitat although willow (*Salix* spp.) or other woody plants occasionally occur along margins, in patches or along streams running through these meadows.

Other Classifications and Key References. This habitat is called palustrine emergent wetlands in Cowardin et al. ⁵³. Other references describe this habitat ^{43, 44, 57, 71, 131, 132, 138, 147, 219}. This habitat occurs in both lotic and lentic systems. The Oregon Gap II Project ¹²⁶ and Oregon Vegetation Landscape-Level Cover Types ¹²⁷ that would represent this type are wet meadow, palustrine emergent, and National Wetland Inventory (NWI) palustrine shrubland.



Natural Disturbance Regime. This habitat is maintained through a variety of hydrologic regimes that limit or exclude invasion by large woody plants. Habitats are permanently flooded, semi-permanently flooded, or flooded seasonally and may remain saturated through most of the growing season. Most wetlands are resistant to fire and those that are dry enough to burn usually burn in the fall. Most plants are sprouting species and recover quickly. Beavers play an important role in creating ponds and other impoundments in this habitat. Trampling and grazing by large native mammals is a natural process that

creates habitat patches and influences tree invasion and success.

Succession and Stand Dynamics. Herbaceous wetlands are often in a mosaic with shrub- or tree-dominated wetland habitat. Woody species can successfully invade emergent wetlands when this herbaceous habitat dries. Emergent wetland plants invade open-water habitat as soil substrate is exposed; e.g., aquatic sedge and Northwest Territory sedge (*Carex utriculata*) are pioneers following beaver dam breaks. As habitats flood, woody species decrease to patches on higher substrate (soil, organic matter, large woody debris) and emergent plants increase unless the flooding is permanent. Fire suppression can lead to woody species invasion in drier herbaceous wetland habitats; e.g., Willamette Valley wet prairies are invaded by Oregon ash (*Fraxinus latifolia*) with fire suppression.

Effects of Management and Anthropogenic Impacts. Direct alteration of hydrology (i.e., channeling, draining, damming) or indirect alteration (i.e., roading or removing vegetation on adjacent slopes) results in changes in amount and pattern of herbaceous wetland habitat. If the alteration is long term, wetland systems may reestablish to reflect new hydrology, e.g., cattail is an aggressive invader in roadside ditches. Severe livestock grazing and trampling decreases aquatic sedge, Northwest Territory sedge (*Carex utriculata*), bluejoint



reedgrass, and tufted hairgrass. Native species, however, such as Nebraska sedge, Baltic and jointed rush (*Juncus nodosus*), marsh cinquefoil (*Comarum palustris*), and introduced species dandelion (*Taraxacum officinale*), Kentucky bluegrass, spreading bentgrass (*Agrostis stolonifera*), and fowl bluegrass (*Poa palustris*) generally increase with grazing.

Status and Trends. Nationally, herbaceous wetlands have declined and the Pacific Northwest is no exception. These wetlands receive regulatory protection at the national, state, and county level; still, herbaceous wetlands have been filled, drained, grazed, and farmed extensively in the lowlands of Oregon and Washington. Montane wetland habitats are less altered than lowland habitats even though they have undergone modification as well. A keystone species, the beaver, has been trapped to near extirpation in parts of the Pacific Northwest and its population has been regulated in others. Herbaceous wetlands have decreased along with the diminished influence of beavers on the landscape. Quigley and Arbelbide ¹⁸¹ concluded that herbaceous wetlands are susceptible to exotic, noxious plant invasions.


Montane Coniferous Wetlands

Christopher B. Chappell

Geographic Distribution. This habitat occurs in mountains throughout much of Washington and Oregon, except the Basin and Range of southeastern Oregon, the Klamath Mountains of southwestern Oregon, and the Coast Range of Oregon. This includes the Cascade Range, Olympic Mountains, Okanogan Highlands, Blue and Wallowa mountains.

Physical Setting. This habitat is typified as forested wetlands or floodplains with a persistent winter snow pack, ranging from moderately to very deep. The climate varies from moderately cool and wet to moderately dry and very cold. Mean annual precipitation ranges from about 35 to >200 inches (89 to >508 cm). Elevation is mid- to upper montane, as low as 2,000 ft (610 m) in northern Washington, to as high as 9,500 ft (2,896 m) in eastern Oregon. Topography is generally mountainous and includes everything from steep mountain slopes to nearly flat valley bottoms. Gleyed or mottled mineral soils, organic soils, or alluvial soils are typical. Subsurface water flow within the rooting zone is common on slopes with impermeable soil layers. Flooding regimes include saturated, seasonally flooded, and temporarily flooded. Seeps and springs are common in this habitat.

Landscape Setting. This habitat occurs along stream courses or as patches, typically small, within a matrix of Montane Mixed Conifer Forest, or less commonly, Eastside Mixed Conifer Forest or Lodgepole Pine Forest and Woodlands. It also can occur adjacent to other wetland habitats: Eastside



Riparian-Wetlands, Westside Riparian-Wetlands, or Herbaceous Wetlands. The primary land uses are forestry and watershed protection.

Structure. This is a forest or woodland (>30% tree canopy cover) dominated by evergreen conifer trees. Deciduous broadleaf trees are occasionally co-dominant. The understory is dominated by shrubs (most often deciduous and relatively tall), forbs, or graminoids. The forb layer is usually well developed even where a shrub layer is dominant. Canopy structure includes single-storied canopies and complex multilayered ones. Typical tree sizes range from small to very large. Large woody debris is often a prominent feature, although it can be lacking on less productive sites.



Composition. Indicator tree species for this habitat, any of which can be dominant or co-dominant, are Pacific silver fir (Abies amabilis), mountain hemlock (Tsuga mertensiana), and Alaska yellow-cedar (Chamaecyparis nootkatensis) on the westside, and Engelmann spruce (Picea engelmannii), subalpine fir (Abies lasiocarpa), lodgepole pine (Pinus contorta), western hemlock (*T. heterophylla*), or western redcedar (*Thuja plicata*) on the eastside. Lodgepole pine is prevalent only in wetlands of eastern Oregon. Western hemlock and redcedar are common associates with silver fir on the westside. They are diagnostic of this habitat on the east slope of the central Washington Cascade, and in the Okanogan Highlands, but are not diagnostic there. Douglas-fir (Pseudotsuga menziesii) and grand fir (Abies grandis) are sometimes prominent on the eastside. Quaking aspen (Populus tremuloides) and black cottonwood (P. balsamifera ssp. trichocarpa) are in certain instances important to co-dominant, mainly on the eastside.

Dominant or co-dominant shrubs include devil's-club (*Oplopanax horridus*), stink currant (*Ribes bracteosum*), black currant (*R. hudsonianum*), swamp gooseberry (*R. lacustre*), salmonberry

(Rubus spectabilis), red-osier dogwood (Cornus sericea), Douglas' spirea (Spirea douglasii), common snowberry (Symphoricarpos albus), mountain alder (Alnus incana), Sitka alder (Alnus viridis ssp. sinuata), Cascade azalea (Rhododendron albiflorum), and glandular Labrador-tea (Ledum glandulosum). The dwarf shrub bog blueberry (Vaccinium uliginosum) is an occasional understory dominant. Shrubs more typical of adjacent uplands are sometimes co-dominant, especially big huckleberry (V. membranaceum), oval-leaf huckleberry (V. ovalifolium), grouseberry (V. scoparium), and fools huckleberry (Menziesia ferruginea).

Graminoids that may dominate the understory include bluejoint reedgrass (*Calamagrostis canadensis*), Holm's Rocky Mountain sedge (*Carex scopulorum*), widefruit sedge (*C. angustata*), and fewflower spikerush (*Eleocharis quinquiflora*). Some of the most abundant forbs and ferns are ladyfern (*Athyrium filix-femina*), western oakfern (*Gymnocarpium dryopteris*), field horsetail (*Equisetum arvense*), arrowleaf groundsel (*Senecio triangularis*), two-flowered marshmarigold (*Caltha leptosepala* ssp. *howellii*), false bugbane (*Trautvetteria carolinensis*), skunk-cabbage (*Lysichiton americanus*), twinflower (*Linnaea borealis*), western bunchberry (*Cornus unalaschkensis*), clasping-leaved twisted-stalk (*Streptopus amplexifolius*), singleleaf foamflower (*Tiarella trifoliata* var. *unifoliata*), and five-leaved bramble (*Rubus pedatus*).

Other Classifications and Key References. This habitat includes nearly all of the wettest forests within the Abies amabilis and Tsuga mertensiana zones of western Washington and northwestern Oregon and most of the wet forests in the Tsuga heterophylla and Abies lasiocarpa zones of eastern Oregon and Washington 88. On the eastside, they may extend down into the Abies grandis zone also. This habitat is not well represented by the Gap projects because of its relatively limited acreage and the difficulty of identification from satellite images. But in the Oregon Gap II Project ¹²⁶ and Oregon Vegetation Landscape-Level Cover Types 127 the vegetation types that include this type would be higher elevation palustrine forest, palustrine shrubland, and NWI palustrine emergent. These are primarily palustrine forested wetlands with a seasonally flooded, temporarily flooded, or saturated flooding regime ⁵⁴. They occur in both lotic and lentic systems. Other references describe this habitat ^{36, 57,} 90, 101, 108, 111, 114, 115, 118, 123, 132, 221

Natural Disturbance Regime. Flooding, debris flow, fire, and wind are the major natural disturbances.

Many of these sites are seasonally or temporarily flooded. Floods vary greatly in frequency depending of

flooded. Floods vary greatly in frequency depending on fluvial position. Floods can deposit new sediments or create new surfaces for primary succession. Debris flows/torrents are major scouring events that reshape stream channels and riparian surfaces, and create opportunities for primary succession and





redistribution of woody debris. Fire is more prevalent east of the Cascade Crest. Fires are typically high in severity and can replace entire stands, as these tree species have low fire resistance. Although fires have not been studied specifically in these wetlands, fire frequency is probably low. These wetland areas are less likely to burn than surrounding uplands, and so may sometimes escape extensive burns as old forest refugia ¹. Shallow rooting and wet soils are conducive to windthrow, which is a common small-scale disturbance that influences forest patterns. Snow avalanches probably disturb portions of this habitat in the northwestern Cascade and Olympic Mountains. Fungal pathogens and insects also act as important small-scale natural disturbances.

Succession and Stand Dynamics. Succession has not been well studied in this habitat. Following disturbance, tall shrubs may dominate for some time,

especially mountain alder, stink currant, salmonberry, willows (*Salix* spp.), or Sitka alder. Quaking aspen and black cottonwood in these habitats probably regenerate primarily after floods or fires, and decrease in importance as succession progresses. Lodgepole pine is often associated with post-fire conditions in eastern Oregon ¹³¹, although in some wetlands it can be an edaphic climax species. Pacific silver fir, subalpine fir, or Engelmann spruce would be expected to increase in importance with time since the last major disturbance. Western hemlock, western redcedar, and Alaska yellow-cedar typically maintain codominance as stand development progresses because of the frequency of small-scale disturbances and the longevity of these species. Tree size, large woody debris, and canopy layer complexity all increase for at least a few hundred years after fire or other major disturbance.

Effects of Management and Anthropogenic Impacts. Roads and clearcut logging practices can increase the frequency of landslides and resultant debris flows/torrents, as well as sediment loads in streams ^{198, 199, 229}. This in turn alters hydrologic patterns and the composition and structure of montane riparian habitats. Logging typically reduces large woody debris and canopy structural complexity. Timber harvest on some sites can cause the water table to rise and subsequently prevent trees from establishing ²²¹. Wind disturbance can be greatly increased by timber harvest in or adjacent to this habitat.

Status and Trends. This habitat is naturally limited in its extent and has probably declined little in area over time. Portions of this habitat have been degraded by the effects of logging, either directly on site or through geohydrologic modifications. This type is probably relatively stable in extent and condition, although it may be locally declining in condition because of logging and road building. Five of 32 plant associations representing this habitat listed in the National Vegetation Classification are considered imperiled or critically imperiled ¹⁰.

Eastside (Interior) Riparian-Wetlands

Rex C. Crawford and Jimmy Kagan

Geographic Distribution. Riparian and wetland habitats dominated by woody plants are found throughout eastern Oregon and eastern Washington.

Mountain alder-willow riparian shrublands are major habitats in the forested zones of eastern Oregon and eastern Washington. Eastside lowland willow and other riparian shrublands are the major riparian types

throughout eastern Oregon and Washington at lower elevations. Black cottonwood riparian habitats occur throughout eastern Oregon and Washington, at low to middle elevations. White alder riparian habitats are restricted to perennial streams at low elevations, in drier climatic zones in Hells Canyon at the border of Oregon, Washington, and Idaho, in the Malheur River drainage and in western Klickitat and south central Yakima counties, Washington. Quaking aspen wetlands and riparian habitats are widespread but rarely a major component throughout eastern Washington and Oregon. Ponderosa pine-Douglas-fir riparian habitat occurs only around the periphery



of the Columbia Basin in Washington and up into lower montane forests.

Physical Setting. Riparian habitats appear along perennial and intermittent rivers and streams. This habitat also appears in impounded wetlands and along lakes and ponds. Their associated streams flow along low to high gradients. The riparian and wetland forests are usually in fairly narrow bands along the moving water that follows a corridor along montane or valley streams. The most typical stand is limited to 100-200 ft (31-61 m) from streams. Riparian forests also appear on sites subject to temporary flooding during spring runoff. Irrigation of streamsides and toeslopes provides more water than precipitation and is important in the development of this habitat, particularly in drier climatic regions. Hydrogeomorphic surfaces along streams supporting this habitat have seasonally to temporarily flooded hydrologic regimes. Eastside riparian and wetland habitats are found from 100- 9,500 ft (31-2,896 m) in elevation.

Landscape Setting. Eastside riparian habitats occur along streams, seeps, and lakes within the Eastside Mixed Conifer Forest, Ponderosa Pine Forest and Woodlands, Western Juniper and Mountain Mahogany Woodlands, and part of the Shrub-steppe habitat. This habitat may be described as occupying warm

montane and adjacent valley and plain riparian environments.

Structure. The Eastside riparian and wetland habitat contains shrublands, woodlands, and forest communities. Stands are closed to open canopies and often multi-layered. A typical riparian habitat would be a mosaic of forest, woodland, and shrubland patches along a stream course. The tree layer can be dominated by broadleaf, conifer, or mixed canopies. Tall shrub layers, with and without trees, are deciduous and often nearly completely closed thickets. These woody riparian habitats have

an undergrowth of low shrubs or dense patches of grasses, sedges, or forbs. Tall shrub communities (20-98 ft [6-30 m], occasionally tall enough to be considered woodlands or forests) can be interspersed with sedge meadows or moist, forb-rich grasslands. Intermittently flooded riparian habitat has ground cover composed of steppe grasses and forbs. Rocks and

boulders may be a prominent feature in this habitat.

Composition. Black cottonwood (*Populus balsamifera* ssp. *trichocarpa*), quaking aspen (*P. tremuloides*), white alder (*Alnus rhombifolia*), peachleaf willow (*Salix amygdaloides*) and, in northeast Washington, paper birch (*Betula papyrifera*) are dominant and characteristic tall deciduous trees. Water birch (*B. occidentalis*), shining willow (*Salix lucida* ssp. *caudata*) and, rarely, mountain alder (*Alnus incana*) are co-dominant to dominant mid-size deciduous trees. Each can be the



sole dominant in stands. Conifers can occur in this habitat, rarely in abundance, more often as individual trees. The exception is ponderosa pine (*Pinus ponderosa*) and Douglas-fir (*Pseudotsuga menziesii*) that characterize a conifer-riparian habitat in portions of the shrubsteppe zones.

A wide variety of shrubs are found in association with forest/woodland versions of this habitat. Red-osier dogwood (*Cornus sericea*), mountain alder, gooseberry (*Ribes* spp.), rose (*Rosa* spp.), common snowberry (*Symphoricarpos albus*) and Drummonds willow (*Salix drummondii*) are important shrubs in this habitat. Bog birch (*B. nana*) and Douglas spiraea (*Spiraea douglasii*) can occur in wetter stands. Red-osier dogwood and common snowberry are shade-tolerant and dominate stand interiors, while these and other shrubs occur along forest or woodland edges and openings. Mountain alder is frequently a prominent shrub, especially at middle elevations. Tall shrubs (or small trees) often growing under or with white alder include chokecherry (*Prunus virginiana*), water birch, shining willow, and netleaf hackberry (*Celtis reticulata*).



Shrub-dominated communities contain most of the species associated with tree communities. Willow species (*Salix bebbiana, S. boothii, S. exigua, S geyeriana,* or *S. lemmonii*) dominate many sites. Mountain alder can be dominant and is at least codominant at many sites. Chokecherry, water birch, serviceberry (*Amelanchier alnifolia*), black hawthorn (*Crataegus douglasii*), and red-osier dogwood can also be codominant to dominant. Shorter shrubs, Woods rose, spiraea, snowberry and gooseberry are usually present in the undergrowth.

The herb layer is highly variable and is composed of an assortment of graminoids and broadleaf herbs. Native grasses (*Calamagrostis canadensis*, *Elymus glaucus*, *Glyceria* spp., and *Agrostis* spp.) and sedges (*Carex aquatilis*, *C. angustata*, *C. lanuginosa*, *C. lasiocarpa*, *C. nebrascensis*, *C. microptera*, and *C. utriculata*) are significant in many habitats. Kentucky bluegrass (*Poa pratensis*) can be abundant where heavily grazed in the past. Other weedy grasses, such as orchard grass (*Dactylis glomerata*), reed canarygrass (*Phalaris arundinacea*), timothy (*Phleum pratense*), bluegrass (*Poa bulbosa*, *P. compressa*),

and tall fescue (*Festuca arundinacea*) often dominate disturbed areas. A short list of the great variety of forbs that grow in this habitat includes Columbian monkshood (*Aconitum columbianum*), alpine leafybract aster (*Aster foliaceus*), ladyfern (*Athyrium filix-femina*), field horsetail (*Equisetum arvense*), cow parsnip (*Heracleum maximum*), skunkcabbage (*Lysichiton americanus*), arrowleaf groundsel (*Senecio triangularis*), stinging nettle (*Urtica dioica*), California false hellebore (*Veratrum californicum*), American speedwell (*Veronica americana*), and pioneer violet

Other Classifications and Key References. This habitat is called Palustrine scrub-shrub and forest in Cowardin et al. ⁵³. Other references describe this habitat ^{44, 57, 60, 131, 132, 147, 156}. This habitat occurs in both lotic and lentic systems. The Oregon Gap II Project ¹²⁶ and Oregon Vegetation Landscape-Level Cover Types ¹²⁷ that would represent this type are eastside cottonwood riparian gallery, palustrine forest, palustrine shrubland, and National Wetland Inventory (NWI) palustrine emergent.

(Viola glabella).



Natural Disturbance Regime. This habitat is tightly associated with stream dynamics and hydrology. Flood cycles occur within 20-30 years in most riparian shrublands although flood regimes vary among stream types. Fires recur typically every 25-50 years but fire can be nearly absent in colder regions or on topographically protected streams. Rafted ice and logs in freshets may cause considerable damage to tree boles in mountain habitats. Beavers crop younger cottonwood and willows and frequently dam side channels in these stands. These forests and woodlands require various flooding regimes and specific substrate conditions for reestablishment. Grazing and trampling is a major influence in altering structure, composition, and function of this habitat; some portions are very sensitive to heavy grazing.

Succession and Stand Dynamics. Riparian vegetation undergoes "typical" stand development that is strongly controlled by the site's initial conditions following flooding and shifts in hydrology. The initial condition of any hydrogeomorphic surface is a sum of the plants that survived the disturbance, plants that can get to the site, and the amount of unoccupied habitat available for invasions. Subsequent or repeated floods or other influences on the initial vegetation select species that can survive or grow in particular life forms. A typical woody riparian habitat dynamic is the invasion of woody and herbaceous plants onto a new alluvial bar away from the main channel. If the bar is not scoured in 20 years, a tall shrub and small deciduous tree stand will develop. Approximately 30 years without disturbance or change in hydrology will allow trees to overtop shrubs and form woodland. Another 50 years without disturbance will allow conifers to invade and in another 50 years a mixed hardwood-conifer stand will develop. Many deciduous tall shrubs and trees cannot be invaded by conifers. Each stage can be reinitiated, held in place, or shunted into different vegetation by changes in stream or wetland hydrology, fire, grazing, or an interaction of

those factors.

Effects of Management and Anthropogenic Impacts. Management effects on woody riparian vegetation can be obvious, e.g., removal of vegetation by dam construction, roads, logging, or they can be subtle, e.g., removing beavers from a watershed, removing large woody debris, or

construction of a weir dam for fish habitat. In general, excessive livestock or native ungulate use leads to less woody cover and an increase in sod-forming grasses particularly on fine-textured soils. Undesirable forb species, such as stinging nettle and horsetail, increase with livestock use.

Status and Trends. Quigley and Arbelbide ¹⁸¹ concluded that the Cottonwood-Willow cover type covers significantly less in area now than before 1900 in the Inland Pacific Northwest. The authors concluded that although riparian shrubland was a minor part of the landscape, occupying 2%, they estimated it to have declined to 0.5% of the landscape. Approximately 40% of riparian shrublands occurred above 3,280 ft (1,000 m) in elevation pre-1900; now nearly 80% is found above that elevation. This change reflects losses to agricultural development, roading, dams and other flood-control activities. The current riparian shrublands contain many exotic plant species and generally are less productive than historically. Quigley and Arbelbide ¹⁸¹ found that riparian woodland was always rare and the change in extent from the past is substantial.

Wildlife-Habitat Types Literature Cited

- 1. Agee, J. K. 1993. Fire ecology of Pacific Northwest forests. Island Press, Washington, D.C. 493 pp.
- 2. _____. 1994. Fire and weather disturbances in terrestrial ecosystems of the eastern Cascade. U.S. Forest Service, Pacific Northwest Research Station. General Technical Report PNW-GTR-320. 52 pp.
- 3. _____, and L. Smith. 1984. Subalpine tree establishment after fire in the Olympic Mountains, Washington. Ecology 65:810-819.
- 4. Ahlenslager, K. E. 1987. *Pinus albicaulis. In* W.C. Fischer, compiler. The Fire Effects Information System (Data base). Missoula, Montana. U.S. Forest service, Intermountain Research Station, Intermountain Fire Sciences Laboratory. http://www.fs.fed.us/database/feis/plants/tree/pinalb.
- 4a. Airola, T. M., and K. Buchholz. 1984. Species structure and soil characteristics of five urban sites along the New Jersey Palisades. Urban Ecology 8: 149-164.
- 5. Akins, G. J., and C. A. Jefferson. 1973. Coastal wetlands of Oregon. Oregon Conservation and Development Commission, Portland, OR. 159 pp.
- 6. Albright, R., R. Hirschi, R. Vanbianchi, and C. Vita. 1980. Pages 449-887 *in* Coastal zone atlas of Washington, land cover/land use narratives, Volume 2. Washington State Department of Ecology, Olympia, WA.
- 7. Aldrich, F. T. 1972. A chorological analysis of the grass balds in the Oregon Coast Range. Ph.D. Dissertation. Oregon State University, Corvallis, OR.
- 8. Alpert, P. 1984. Inventory and analysis of Oregon coastal dunes. Unpublished Manuscript prepared for the Oregon Natural Heritage Program, Portland, OR.
- 9. American Forest. 1998. Study documents dramatic tree loss in Puget Sound area. American Forest Press Release July 14, 1998. 2 pp.
- 10. Anderson, M., P. Bourgeron, M. T. Bryer, R. Crawford, L. Engelking, D. Faber-Langendoen, M. Gallyoun, K. Goodin, D. H. Grossman, S. Landaal, K. Metzler, K. D. Patterson, M. Pyne, M. Reid, L. Sneddon, and A. S. Weakley. 1998. International classification of ecological communities: terrestrial vegetation of the United States. Volume II. The National Vegetation Classification System: list of types. The Nature Conservancy, Arlington, Virginia.
- 11. Arno, S. F. 1970. Ecology of alpine larch (*Larix Iyallii* Parl.) in the Pacific Northwest. Ph.D. Dissertation. University of Montana, Missoula. 264 pp.
- 12. Associated Press. 1991. Census: cities takeover U.S., *Statesman Journal*, December 18, 1991.
- 13. Atzet, T., and L. A. McCrimmon. 1990. Preliminary plant associations of the southern Oregon Cascade Mountain Province. U.S. Forest Service, PNW Region, Siskiyou National Forest, Grants Pass, OR. 330 pp.
- 14. _____, and D. L. Wheeler. 1982. Historical and ecological perspectives on fire activity in the Klamath Geological Province of the Rogue River and Siskiyou National Forests. : U.S. Forest Service, Pacific Northwest Region, Portland, OR. 16 pp.
- 15. _____, and _____. 1984. Preliminary plant associations of the Siskiyou Mountains Province, Siskiyou National Forest. U.S. Forest Service, Pacific Northwest Region, Portland, OR.
- 16. _____, G. Riegel, and others. 1984. The mountain hemlock and Shasta red fir series of the Siskiyou Region of southwest Oregon. FIR Report 6(1): 4-7.
- 17. _____, D.E. White, L.A. McCrimmon, P.A. Martinez, P.R. Fong, and V.D. Randall. 1996. Field guide to the forested plant associations of southwestern Oregon. U.S. Forest Service, Pacific Northwest Research Paper R6-NR-ECOL-TP-17-96.

- 18. Bakun, A. 1973. Coastal upwelling indices, west coast of North America, 1946-71. U.S. Department of Commerce, National Oceanic and Atmospheric Administration, National Marine Fisheries Service.
- 19. Barber, W. H., Jr. 1976. An autecological study of salmonberry (*Rubus spectabilis*, Pursh) in western Washington. M.S. Thesis. University of Washington, Seattle, WA. 154 pp.
- 20. Barbour, M. G., and W. D. Billings, editors. 1988. North American terrestrial vegetation. Cambridge University Press, New York, NY.
- 21. Barnes, C. A., A. C. Duxbury, and B. A. Morse. 1972. Circulation and selected properties of the Columbia River effluent at sea. Pages 41-80 *in* A. T. Pruter and D. L. Alverson, editors. The Columbia River Estuary and adjacent ocean waters, bioenvironmental studies. University of Washington Press, Seattle, WA.
- 22. Barrett, S. W., S. F. Arno, and J. P. Menakis. 1997. Fire episodes in the inland Northwest (1540-1940) based on fire history data. U.S. Forest Service, Intermountain Research Station. General Technical Report INT-GTR-370. 17 pp.
- 23. Bastasch, R. 1998. Waters of Oregon. A source book on Oregon's water and water management. Oregon State University Press, Corvallis, OR.
- 23b. Beisiinger, S. R. and D. R. Osborne. 1982. Effects of urbanization on avian community organization. Condor 84: 75-83.
- 24. Beschta, R. L., R. E. Bilby, G. W. Brown, L. B. Holtby, and T. J. D. Hofstra. 1987. Pages 191-232 *in* E. O. Salo and T. W. Cundy, editors. Streamside management: forestry and fishery interactions. College of Forest Resources, University of Washington, Seattle, WA.
- 25. Bigley, R., and S. Hull. 1992. Siouxan guide to site interpretation and forest management. Washington Department of Natural Resources, Olympia, WA. 215 pp.
- 26. _____, and _____. 1995. Draft guide to plant associations on the Olympic Experimental Forest. Washington Department of Natural Resources, Olympia WA. 50 pp.
- 27. Bilby, R. E., and J. W. Ward. 1991. Large woody debris characteristics and function in streams draining old growth, clear-cut, and second-growth forests in southwestern Washington. Canadian Journal of Fisheries and Aquatic Sciences 48:2499-2508.
- 28. Black, A. E., J. M. Scott, E. Strand, R.G.Wright, P. Morgan, and C. Watson. 1998.
 Biodiversity and land-use history of the Palouse Region: pre-European to present.
 Chapter 10 *in* Perspectives on the land use history of North America: a context for understanding our changing environment. USDI/USGS. Biological Resources Division, Biological Science Report USGS/BRD-1998-003.
- 29. Blackburn, W. H., P. T. Tueller, and R. E. Eckert Jr. 1969. Vegetation and soils of the Coils Creek Watershed. Nevada Agricultural Experiment Station Bulletin R-48. Reno, Nevada. 81 pp.
- 30. _____, and _____. 1969. Vegetation and soils of the Cow Creek Watershed. Nevada Agricultural Experiment Station Bulletin R-49. Reno, Nevada. 80 pp.
- 30a. Blair, R. B. 1996. Land use and avian species diversity along an urban gradient. Ecological Applications 6: 506-519.
- 31. Bottom, D. K., K. K. Jones, J. D. Rodgers, and R. F. Brown. 1989. Management of living marine resources: a research plan for the Washington and Oregon continental margin. National Coastal Resources Research and Development Institute, Publication No. NCRI-T-89-004. 80 pp.
- 32. _____, ____, and _____. 1993. Research and management in the Northern California Current ecosystem. Pages 259-271 *in* K. Sherman, L. M. Alexander, and B. D. Gold, editors. Large marine ecosystems: stress, mitigation, and sustainability. AAAS Press, Washington D.C.
- 33. _____, J. A. Lichatowich, and C. A. Frissell. 1998. Variability of Pacific Northwest marine ecosystems and relation to salmon production. Pages 181-252 *in* B. R. McMurray and R.

- J. Bailey, editors. Change in Pacific coastal ecosystems. National Oceanic and Atmospheric Administration Coastal Ocean Program Decision Analysis Series No. 11. NOAA Coastal Ocean Office, Silver Spring, Maryland.
- 34. Brady, R. F., T. Tobius, P. F. J. Eagles, R. Ohrner, J. Micak, B. Veale, and R. S. Dorney. 1979. A typology for the urban ecosystem and its relationship to large biogeographical landscape units. Urban Ecology. 4:11-28.
- 35. Broadhurst, G. 1998. Puget Sound nearshore habitat regulatory perspective: a review of issues and obstacles. Puget Sound Water Quality Action Team. Olympia, WA.
- 36. Brockway, D. G., C. Topik, M. A. Hemstrom, and W. H. Emmingham. 1983. Plant association and management guide for the Pacific silver fir zone, Gifford Pinchot National Forest. U.S. Forest Service. R6-Ecol-130a. 121 pp.
- 37. Cassidy, K. M. 1997. Land cover of Washington state: description and management. Volume 1 *in* K. M. Cassidy, C. E. Grue, M. R. Smith, and K. M. Dvornich, editors. Washington State Gap Analysis Project Final Report. Washington Cooperative Fish and Wildlife Research Unit, University of Washington, Seattle, WA.
- 38. Chappell, C. B. 1991. Fire ecology and seedling establishment in Shasta red fir forests of Crater Lake National Park, Oregon. M.S. Theses. University of Washington, Seattle, WA. 133 pp.
- 39. _____, and J. K. Agee. 1996. Fire severity and tree seedling establishment in *Abies magnifica* forests, southern Cascade, Oregon. Ecological Applications 6:628-640.
- 40. _____, R. Bigley, R. Crawford, and D. F. Giglio. In prep. Field guide to terrestrial plant associations of the Puget Lowland, Washington. Washington Natural Heritage Program, Department of Natural Resources, Olympia, WA.
- 41. _____, and R. C. Crawford. 1997. Native vegetation of the South Puget Sound prairie landscape. Pages 107-122 *in* P. Dunn and K. Ewing, editors. Ecology and conservation of the South Puget Sound prairie landscape. The Nature Conservancy of Washington, Seattle WA. 289 pp.
- 42. Christy, J.A., J. S. Kagan, and A. M. Wiedemann. 1998. Plant associations of the Oregon Dunes National Recreation Area, Siuslaw National Forest, Oregon. Technical Paper R6-NR-ECOL-TP-09-98. U.S. Forest Service, Pacific Northwest Region, Portland, Oregon. 170 pp.
- 43. _____, and J. A. Putera. 1993. Lower Columbia River natural area inventory, 1992. Unpublished Report to the Washington Field Office of The Nature Conservancy, Seattle, Washington. Oregon Natural Heritage Program, Portland, Oregon. 74 pp.
- 44. _____, and J. H. Titus. 1996. Draft, wetland plant communities of Oregon. Unpublished Manuscript, Oregon Natural Heritage Program, Portland, Oregon. 87 pp.
- 45. Clausnitzer, R. R., and B. A. Zamora. 1987. Forest habitat types of the Colville Indian Reservation. Unpublished Report prepared for the Department of Forest and Range Management, Washington State University, Pullman, WA.
- 46. Clemens, J., C. Bradley, and O. L. Gilbert. 1984. Early development of vegetation on urban demolition sites in Sheffield, England. Urban Ecology. 8:139-148.
- 47. Cochran, P. H. 1985. Soils and productivity of lodgepole pine. *in* D. M. Baumgartner, R. G. Krebill, J. T. Arnott, and G. F. Gordon, editors. Lodgepole pine: the species and its management: symposium proceedings, Washington State University, Cooperative Extension, Pullman, WA.
- 48. Cole, D. N. 1977. Man's impact on wilderness vegetation: an example from Eagle Cap Wilderness, NE Oregon. Ph.D. Dissertation. University of Oregon, Eugene, OR.
- 49. _____. 1982. Vegetation of two drainages in Eagle Cap Wilderness, Wallowa Mountains, Oregon. U.S. Forest Service Research Paper INT-288.
- 50. Conard, S. G., A. E. Jaramillo, K. Cromack, Jr., and S. Rose, compilers. 1985. The role of the genus *Ceanothus* in western forest ecosystems. General Technical Report PNW-

- 182. U.S. Forest Service, Pacific Northwest Forest and Range Experiment Station, Portland, OR. 72 pp.
- 51. _____, and S. R. Radosevich. 1981. Photosynthesis, xylem pressure potential, and leaf conductance of three montane chaparral species in California. Forest Science 27(4):627-639.
- 52. Copeland, W. N. 1979. Harney Lake RNA Guidebook, Supplement No. 9. U.S. Forest Service Experiment Station, Portland, OR.
- 53. Cowardin, L. M., V. Carter, F. C. Golet, and E. T. LaRoe. 1979. Classification of wetlands and deepwater habitats of the United States. U.S. Fish and Wildlife Service. FWS/OBS-79.31.
- 54. Crawford, R. C., and H. Hall. 1997. Changes in the South Puget Sound prairie landscape. Pages 11-15 *in* P. Dunn and K. Ewing, editors. Ecology and conservation of the South Puget Sound prairie landscape. The Nature Conservancy of Washington, Seattle, WA. 289 pp.
- 55. Crook, C. S. 1979. An introduction to beach and dune physical and biological processes. *In* K. B. Fitzpatrick, editor. Articles of the Oregon Coastal Zone Management Association, Inc., Newport, OR.
- 56. _____. 1979. A system of classifying and identifying Oregon's coastal beaches and dunes. *In* K. B. Fitzpatrick, editor. Articles of the Oregon Coastal Zone Management Association, Inc., Newport, OR.
- 57. Crowe, E. A., and R. R. Clausnitzer. 1997. Mid-montane wetland plant associations of the Malheur, Umatilla and Wallowa-Whitman National Forests. U.S., PNW Technical Paper, R6-NR-ECOL-TP-22-97. 299 pages.
- 58. Csuti, B., A. J. Kimerling, T. A. O'Neil, M. M. Shaughnessy, E. P. Gaines, and M. M. P. Huso. 1997. Atlas of Oregon wildlife. Oregon State University Press, Corvallis, OR. 492 pp.
- 59. Daniels, J. D. 1969. Variation and integration in the grand fir-white fir complex. Ph.D. Dissertation, University of Idaho, Moscow. 235 pp.
- 60. Daubenmire, R. F. 1970. Steppe vegetation of Washington. Washington State University Agricultural Experiment Station Technical Bulletin No. 62. 131 pp.
- 61. _____. 1981. Subalpine parks associated with snow transfer in the mountains of Idaho and eastern Washington. Northwest Science 55(2):124-135.
- 62. _____, and J. B. Daubenmire. 1968. Forest vegetation of eastern Washington and northern Idaho. Technical Bulletin 60. Washington Agricultural Experiment Station, College of Agriculture, Washington State University, Pullman, WA. 104 pp.
- 63. Davidson, E. D. 1967. Synecological features of a natural headland prairie on the Oregon coast. M.S. Thesis. Oregon State University, Corvallis, OR. 78 pp.
- 64. Dealy, J. E. 1971. Habitat characteristics of the Silver Lake mule deer range. U.S. Forest Service Research Paper PNW-125. 99 pp.
- 65. del Moral, R. 1979. High elevation vegetation of the Enchantment Lakes Basin, Washington. Canadian Journal of Botany 57(10):1111-1130.
- 66. _____, and J. N. Long. 1977. Classification of montane forest community types in the Cedar River drainage of western Washington, U.S.A. Canadian Journal of Forest Research 7(2):217-225.
- 67. Dethier, M. N. 1988. A survey of intertidal communities of the Pacific coastal area of Olympic National Park, Washington. Prepared for the National Park Service and cooperating agencies.
- 68. _____. 1990. A marine and estuarine habitat classification system for Washington State.

 Washington Natural Heritage Program, Department of Natural Resources, Olympia, WA. 56 pp.

- 69. Detling, L. E. 1961. The chaparral formation of southwestern Oregon, with considerations of its postglacial history. Ecology 42:348-357.
- 70. Detwyler, T. R. 1972. Urbanization and environment. Duxbury Press, Belmont, CA.
- 71. Diaz, N. M., and T. K. Mellen. 1996. Riparian ecological types, Gifford Pinchot and Mt. Hood National Forests, Columbia River Gorge National Scenic Area. U.S. Forest Service, Pacific Northwest Region, R6-NR-TP-10-96. 203 pp.
- 72. Dickman, A., and S. Cook. 1989. Fire and fungus in a mountain hemlock forest. Canadian Journal of Botany 67(7):2005-2016.
- 73. Dodimead, A. J., F. Favorite, and T. Hirano. 1963. Salmon of the North Pacific Ocean-- Part II. Review of oceanography of the subarctic Pacific region. International Commission Bulletin No. 13. 195 pp.
- 74. Douglas, G. W. 1970. A vegetation study in the subalpine zone of the western North Cascade, Washington. M.S. Thesis, University of Washington, Seattle, WA. 293 pp.
- 75. _____, and L. C. Bliss. 1977. Alpine and high subalpine plant communities of the North Cascade Range, Washington and British Columbia. Ecological Monographs 47:113-150.
- 76. Downing, J. P. 1983. The coast of Puget Sound: its process and development. Washington Sea Grant Publication, University of Washington. Seattle, WA. 126 pp.
- 77. Druehl, L. D. 1969. The northeast Pacific rim distribution of the Laminariales. Proceedings of the International Seaweed Symposium 6:161-170.
- 78. Dunn, P. V., and K. Ewing, editors. 1997. Ecology and conservation of the South Puget Sound Prairie Landscape. The Nature Conservancy, Seattle, WA.
- 79. Eddleman, L. E. 1984. Ecological studies on western juniper in central Oregon. *In*Proceedings western juniper management short course, 1984 October 15-16. Oregon
 State University, Extension Service and Department of Rangeland Resources, Corvallis,
 OR.
- 80. Edwards, O. M. 1980. The alpine vegetation of Mount Rainier National Park: structure, development, and constraints. Ph.D. Dissertation. University of Washington, Seattle, WA. 280 pp.
- 80a. Emlen, J. T. 1974. An urban bird community of Tucson, Arizona: derivation, structure, regulation. The Condor 76: 184-197.
- 81. Everest, F. H. 1987. Salmonids of western forested watersheds. Pages 3-38 *in* E. O. Salo and T. W. Cundy, editors. Streamside management: forestry and fishery interactions. College of Forest Resources, University of Washington, Seattle, WA.
- 82. _____, R. L. Beschta, J. C. Scrivener, K. V. Koski, J. R. Sedell, and C. J. Cederholm. 1987. Fine sediments and salmonid production: a paradox. Pages 98-142 *in* E. O. Salo and T. W. Cundy, editors. Streamside management: forestry and fishery interactions. College of Forest Resources, University of Washington, Seattle.
- 82a. Falk, J. H. 1976. Energetics of a suburban lawn ecosystem. Ecology 57: 141-150.
- 83. Favorite, F., A. J. Dodimead, and K. Nasu. 1976. Oceaonography of the subarctic Pacific region, 1960-71. International North Pacific Fisheries Commission Bulletin No. 33. 187 pp.
- 84. Florence, M. 1987. Plant succession on prescribed burn sites in chamise chaparral. Rangelands 9(3):119-122.
- 85. Fonda, R. W. 1974. Forest succession in relation to river terrace development in Olympic National Park, Washington. Ecology 55:927-942.
- 86. _____, and J. A. Bernardi. 1976. Vegetation of Sucia Island in Puget Sound, Washington. Bulletin of the Torrey Botanical Club 103(3):99-109.
- 87. Franklin, J. F. 1988. Pacific Northwest forests. Pages 104-130 *in* M. G. Barbour and W. D. Billings, editors. North American terrestrial vegetation. Cambridge University Press, New York, NY. 434 pp.

- 88. _____, and C.T. Dyrness. 1973. Natural vegetation of Oregon and Washington. U.S. Pacific Northwest Forest and Range Experiment Station, General Technical Report. PNW-8, Portland, OR. 417 pp.
- 89. _____, K. Cromack, Jr., W. Denison, A. McKee, C. Maser, J. Sedell, F. Swanson, and G. Juday. 1981. Ecological characteristics of old-growth Douglas-fir forests. U.S. Forest Service, Pacific Northwest Forest and Range Experiment Station. General Technical Report PNW-118. Portland, OR. 48 pp.
- 90. _____, W. H. Moir, M. A. Hemstrom, S. E. Greene, and B. G. Smith. 1988. The forest communities of Mount Rainier National Park. U.S. National Park Service, Scientific Monograph Series 19, Washington, D.C. 194pp.
- 91. Frenkel, R. E., and E. F. Hieinitz. 1987. Composition and structure of Oregon ash (*Fraxinus latifolia*) forest in William L. Finley National Wildlife Refuge, Oregon. Northwest Science 61:203-212.
- 92. Frey, D. G., editor. 1966. Limnology in North America. The University of Wisconsin Press, Madison, Wisconsin.
- 93. Furniss, M. J., T. D. Roeloggs, and C. S. Yee. 1991. Road construction and maintenance. Pages 297-323 *in* W. R. Meehan, editor. Influences of forest and rangeland management on salmonid fishes and their habitats. American Fisheries Society Special Publication No. 19, Bethesda, Maryland.
- 94. Ganskopp, D. C. 1979. Plant communities and habitat types of the Meadow Creek Experimental Watershed. M.S. Thesis. Oregon State University, Corvallis, OR. 162 pp.
- 95. Gaumer, T. F., S. L. Benson, L. W. Brewer, L. Ösis, D. G. Skeesick, R. M. Starr, and J. F. Watson. 1985. Estuaries. *In* E. R. Brown, editor. Management of wildlife and fish habitats in forests of western Oregon and Washington. U.S. Forest Service, Pacific Northwest Region, Portland, OR.
- 96. Gerard, P. W. 1995. Agricultural practices, farm policy, and the conservation of biological diversity. USDI, National Biological Service, Biological Science Report 4. 28 pp.
- 97. Gordon, D. T. 1970. Natural regeneration of white and red fir: influence of several factors. U.S. Forest Service, Research Paper PSW-90.
- 97a. Green, R. J. 1984. Native and exotic birds in a suburban habitat. Australian Wildlife Research 11: 181-190.
- 98. Greenlee, J. M., and J. H. Langenheim. 1990. Historic fire regimes and their relation to vegetation patterns in the Monterey Bay area of California. American Midland Naturalist 124(2):239-253.
- 99. Habeck, J. R. 1961. Original vegetation of the mid-Willamette Valley, Oregon. Northwest Science 35:65-77.
- 100. Haeussler, S., and D. Coates. 1986. Autecological characteristics of selected species that compete with conifers in British Columbia: a literature review. Land Management Report No. 33. Ministry of Forests, Information Services Branch, Victoria, British Columbia, Canada. 180 pp.
- 101. Hall, F. C. 1973. Plant communities of the Blue Mountains in eastern Oregon and southeastern Washington. U.S. Forest Service, R-6, Area Guide 3-1. 62 pp.
- 102. Halpern, C. B. 1989. Early successional patterns of forest species: interactions of life history traits and disturbance. Ecology 70:704-720.
- 103. Halverson, N. M., and W. H. Emmingham. 1982. Reforestation in the Cascade Pacific silver fir zone: a survey of sites and management experiences on the Gifford Pinchot, Mt. Hood and Willamette National Forests. U.S. Forest Service. R6-ECOL-091-1982. 37 pp.
- 104. _____, C. Topik, and R. van Vickle. 1986. Plant associations and management guide for the western hemlock zone, Mt. Hood National Forest. U.S. Forest Service, R6-ECOL-232A-1986. 111 pp.

- 105. Hamann, M. J. 1972. Vegetation of alpine and subalpine meadows of Mount Rainier National Park, Washington. M.S. Thesis. Washington State University, Pullman. 120 pp.
- 106. Harper, J. R., D. E. Howes, and P. D. Reimer. 1991. Shore-zone mapping system for use in sensitivity mapping and shoreline countermeasures. Proceedings of the 14 th Arctic and Marine Oil spill Program (AMOP), Environment Canada.
- 107. Harr, R. D., and B. A. Coffin. 1992. Influence of timber harvest on rain-on-snow runoff: a mechanism for cumulative watershed effects. Pages 455-469 *in* M.. E. Jones and A. Laemon, editors. Interdisciplinary approaches in hydrology and hydrogeology. American Institute of Hydrology. Minneapolis. 618 pp.
- 108. Hemstrom, M. A., W. H. Emmingham, N. M. Halverson, S. E. Logan, and C. Topik. 1982. Plant association and management guide for the Pacific silver fir zone, Mt. Hood and Willamette National Forests. U.S. Forest Service R6-Ecol 100-1982a. 104 pp.
- 109. _____, and J. F. Franklin. 1982. Fire and other disturbances of the forests in Mount Rainier National Park. Quaternary Research 18:32-51.
- 110. _____, and S.E. Logan. 1986. Plant association and management guide, Siuslaw National Forest. U.S. Forest Service Report R6-Ecol 220-1986a. Portland, OR. 121 pp.
- 111. _____, and W. Pavlat. 1987. Plant association and management guide, Willamette National Forest. U.S. Forest Service. R6-ECOL 257-B-86. 312 pp.
- 112. Henderson, J. A. 1973. Composition, distribution, and succession of subalpine meadows in Mount Rainier National Park, Washington. Ph.D. Dissertation. Oregon State University, Corvallis, OR. 150 pp.
- 113. _____. 1978. Plant succession on the *Alnus rubral Rubus spectabilis* habitat type in western Oregon. Northwest Science 52(3):156-167.
- 114. _____, D. A. Peter, and R. Lesher. 1992. Field guide to the Forested Plant Associations of the Mt. Baker-Snoqualmie National Forest. U.S. Forest Service Technical Paper R6-ECOL 028-91. 196 pp.
- 115. _____, _____, and D.C. Shaw. 1989. Forested Plant Associations of the Olympic National Forest. U.S. Forest Service Publication R6-ECOL-TP 001-88. 502 pp.
- 116. Hironaka, M., M. A. Fosberg, and A. H. Winward. 1983. Sagebrush-grass habitat types of southern Idaho. Forestry, Wildlife, and Range Experiment Station Bulletin No. 15,University of Idaho, Moscow. 44 pp.
- 116a. Hobbs, E. 1988. Using ordination to analyze the composition and structure of urban forest islands. Forest Ecology and Management 23: 139-158.
- 117. Hopkins, W. E. 1979. Plant associations of the Fremont National Forest. U.S. Forest Service Publication R6-ECOL-79-004. 106 pp.
- 118. _____. 1979. Plant associations of South Chiloquin and Klamath Ranger Districts--Winema National Forest. U.S. Forest Service Publication R6-ECOL-79-005. 96 pp.
- 119. Howard, J. L. 1996. *Populus tremuloides. In* D. G. Simmerman, compiler. The Fire Effects Information System [Data base]. U.S. Forest Service, Intermountain Research Station, Intermountain Fire Sciences Laboratory. Missoula, Montana. http://www.fs.fed.us/database/feis/plants/tree/poptre.
- 119a.Ingold, D. J. 1996. Delayed nesting decreased reproductive success in northern flickers: implications for competition with European starlings. Journal of Field Ornithology 67: 321-326.
- 119b. Ingold, D. J. and R. J. Densmore. 1992. Competition between European starlings and native woodpeckers for nest cavities in Ohio. Sialia 14: 43-48.
- 120. Jefferson, C. A. 1975. Plant communities and succession in Oregon coastal salt marshes. Ph.D. Dissertation. Oregon State University, Corvallis, OR. 192 pp.
- 121. John, T., and D. Tart. 1986. Forested plant associations of the Yakima Drainage within the Yakima Indian Reservation. Review copy prepared for the Yakima Indian Nation--Bureau of Indian Affairs-Soil Conservation Service.

- 122. Johnson, C. G., and R. R. Clausnitzer. 1992. Plant associations of the Blue and Ochoco mountains. U.S. Forest Service, Pacific Northwest Region, Wallowa-Whitman National Forest R6-ERW-TP-036-92. 163 pp.
- 123. _____, and S.A. Simon. 1987. Plant associations of the Wallowa-Snake Province. U.S. Forest Service R6-ECOL-TP-255A-86. 400 pp.
- 124. Keeley, J. E. 1975. Longevity of nonsprouting *Ceanothus*. American Midland Naturalist 93(2):504-507.
- 125. _____, and S. C. Keeley. 1988. Chaparral. Pages 165-208 *in* M. G. Barbour and W. D. Billings, editors. North American terrestrial vegetation. Cambridge University Press, New York, NY.
- 126. Kiilsgaard, C. 1999. Oregon vegetation: mapping and classification of landscape level cover types. Final Report. U.S. Geological Survey-Biological Resources Division: Gap Analysis Program. Moscow, Idaho. 22pp.
- 127. _____, and C. Barrett. 1998. Oregon vegetation landscape-level cover types 127. Northwest Habitat Institute, Corvallis, OR.
- 128. Kilgore, B. M. 1973. The ecological role of fire in Sierran conifer forests--its application to National Park management. Quaternary Research 3:496-513.
- 129. King County Park, Planning and Resource Department. 1987. Wildlife habitat profile-- King County Open Space Program, Seattle, WA. 111 pp.
- 130. Knutson, K. L., and V. L. Naef. 1997. Priority habitat management recommendations: riparian. Washington Department of Fish and Wildlife, Olympia, WA.
- 131. Kovalchik, B. L. 1987. Riparian zone associations--Deschutes, Ochoco, Fremont, and Winema national forests. U.S. Forest Service R6 ECOL TP-279-87. 171 pp.
- 132. _____. 1993. Riparian plant associations of the National Forests of eastern Washington. A partial draft version 1. U.S. Forest Service, Colville National Forest. 203 pp.
- 133. Kozloff, E. N. 1973. Seashore life of Puget Sound, the Straight of Georgia, and the San Juan Archipelago. University of Washington Press, Seattle, WA.
- 134. Krajina, V. J. 1965. Bioclimatic zones and classification of British Columbia. Pages 1-17 *in* V. J. Krajina, editor. Ecology of western North America. Volume 1. University of British Columbia, Vancouver, British Columbia, Canada.
- 135. Kruckeberg, A. R. 1996. Gardening with native plants of the Pacific Northwest: an illustrated guide. University of Washington Press, Seattle. ISBN 0-295-97476-1. 288 pp.
- 136. Kuchler, A.W. 1964. Manual to accompany the map: potential natural vegetation of the conterminous United States. Special Publication. 36, American Geographic Society, New York, NY.
- 137. Kumler, M. L. 1969. Plant succession on the sand dunes of the Oregon coast. Ecology 50(4):695-704.
- 138. Kunze, L. M. 1994. Preliminary classification of native, low elevation, freshwater wetland vegetation in western Washington. Washington Natural Heritage Program, Department of Natural Resources, Olympia, WA. 120 pp.
- 139. Kuramoto, R. T., and L. C. Bliss. 1970. Ecology of subalpine meadows in the Olympic Mountains, Washington. Ecological Monograph 40:317-347.
- 140. Laacke, R.J., and J. N. Fiske. 1983. Red fir and white fir. Pages 41-43 *in* R. M. Burns, compiler. Silvicultural systems for the major forest types of the United States. U.S. Forest Service Agriculture Handbook No. 44. Washington, D.C.
- 141. Landry, M. R., and B. M. Hickey, editors. 1989. Coastal oceanography of Washington and Oregon. Elsevier Science Publishing Company, New York, NY.
- 142. Lang, F. A. 1961. A study of vegetation change on the gravelly prairies of Pierce and Thurston counties, western Washington. M.S. Thesis. University of Washington, Seattle, WA.

- 143. Levings, C. D., and R. M. Thom. 1994. Habitat changes in Georgia Basin: implications for resource management and restoration. Pages 330-351 in R. C. H. Wilson, R. J. Beamish, F. Aitkins, and J. Bell, editors. Review of the marine environment and biota of Strait of Georgia, Puget Sound and Juan de Fuca Strait. Canadian Technical Report of Fisheries and Aquatic Sciences. No. 1948.
- 144. Lillybridge, T. R., B. L. Kovalchik, C. K. Williams, and B. G. Smith. 1995. Field guide for forested plant association of the Wenatchee National Forest. U.S. Forest Service General Technical Report PNW-GTR-359, Portland, OR. 336 pp.
- 145. Little, C., and J. A. Kitching. 1996. The biology of rocky shores. Oxford University Press, New York, NY.
- 146. Mac, M. J., P. A. Opler, C. E. Puckett Haecker, and P. D. Doran. 1998. Status and trends of the nation's biological resources. Volume 1. U.S. Department of the Interior, U. S. Geological Survey, Reston, Virginia. 436 pp.
- 147. Manning, M. E., and W. G. Padgett. 1992. Riparian community type classification for the Humboldt and Toiyabe national forests, Nevada and eastern California. Unpublished Draft Report prepared for U.S. Forest Service, Intermountain Region Ecology and Classification Program, Ogden, Utah. 490 pp.
- 148. Marsh, F., R. Helliwell, and J. Rodgers. 1987. Plant association guide for the commercial forest of the Warm Springs Indian Reservation. Confederated Tribes of the Warm Springs Indians, Warm Springs, OR.
- 148a. Marzluff, J. M. 1997. Effects of urbanization and recreation on songbirds. Pages 89-102 in W. M. Block, and D. M. Finch, editors. Songbird ecology in southwestern ponderosa pine forests: a literature review. U.S. Forest Service General Technical Report RM-292, Fort Collins, Colorado.
- 149. Marzluff, J. M., F. R. Gehlbach, and D. A. Manuwal. 1998. Urban environments: influences on avifauna and challenges for the avian conservationist. Pages 283-299 *in* J. M. Marzluff and R. Sallabanks, editors. Avian conservation, research, and management. Island Press, Washington D.C.
- 150. Mayer, K. E., and W. F. Laudenslayer, Jr., editors. 1988. A guide to wildlife habitats of California. State of California, the Resources Agency, Department of Fish and Game, Wildlife Management Division, CWHR Program, Sacramento, CA. 166 pp.
- 151. McBride, J. R., and C. Reid. 1988. Urban. Pages 142-144 *in* K. E. Mayer and W. F. Laudenslayer, Jr., editors. A guide to wildlife habitats of California. California Department of Forestry and Fire Protection, Sacramento, CA.
- 152. McDonald, P. M., and J.C. Tappeiner, II. 1987. Silviculture, ecology, and management of tanoak in northern California. Pages 64-70 *in* T. R. Plumb and N. H. Pillsbury, technical coordinators. Proceedings of the symposium on multiple-use management of California's hardwood resources; 12-14 November 1986; San Luis Obispo, California. U.S. Forest Service General Technical Report PSW-100.
- 153. McKenzie, D. F., and T. Z. Riley, editors. 1995. How much is enough? A regional wildlife habitat needs assessment for the 1995 Farm Bill. Wildlife Management Institute, Washington, D.C. 30 pp.
- 154. McNeil, R. C., and D. B. Zobel. 1980. Vegetation and fire history of a ponderosa pine-white fir forest in Crater Lake National Park. Northwest Science 54(1):30-46.
- 155. Merriam, C. H. 1898. Life zones and crop zones of the United States. U.S. Department of Agriculture, Division of Biological Survey, Bulletin 10.
- 156. Miller, T. B. 1976. Ecology of riparian communities dominated by white alder in western Idaho. M.S. Thesis. University of Idaho, Moscow. 154 pages.
- 157. Minnich, R. A. 1983. Fire mosaics in southern California and north Baja California. Science 219:1287-1294.

- 158. Mitchell, R., and W. Moir. 1976. Vegetation of the Abbott Creek Research Natural Area, Oregon. Northwest Science 50:42-57.
- 159. Morgan, P., S. C. Bunting, A. E. Black, T. Merrill, and S. Barrett. 1996. Fire regimes in the interior Columbia River Basin: past and present. Final Report RJVA-INT-94913. U.S. Forest Service, Intermountain Research Station, Intermountain Fire Sciences Lab, Missoula, Montana.
- 160. Morrison, P., and F. J. Swanson. 1990. Fire history and pattern in a Cascade Range landscape. U.S. Forest Service General Technical Report PNW-GTR-254.
- 161. Mueggler, W. F. 1988. Aspen community types of the Intermountain Region. U.S. Forest Service, General Technical Report INT-250. Intermountain Research Station, Ogden, Utah. 32 pp.
- 162. Naiman, R. J., H. Decamps, and M. Pollock. 1993. The role of riparian corridors in maintaining regional biodiversity. Ecological Applications 3:209-212.
- 163. National Oceanic and Atmospheric Administration. 1993. Olympic Coast National Marine Sanctuary, Final Environmental Impact Statement/Management Plan, November 1993. NOAA, Sanctuaries and Reservoirs Division, Washington D.C.
- 164. National Research Council. 1989. Alternative agriculture. National Academy Press, Washington, D.C. 448 pp.
- 165. Norton, H. H. 1979. The association between anthropogenic prairies and important food plants in western Washington. Northwest Anthropological Research Notes 13:199-219.
- 166. Noss, R. F., E. T. LaRoe, and J. M. Scott. 1995. Endangered ecosystems of the United States: a preliminary assessment of loss and degradation. U.S. National Biological Service, Biological Report 28.
- 167. Nowak, D. J. 1994. Understanding of the structure of urban forests. Journal of Forestry October: 42-46.
- 168. Oliver, C. D. 1981. Forest development in North America following major disturbances. Forest Ecology and Management 3:153-168.
- 169. Oregon Department of Forestry. 1994. Water protection rules: purpose, goals, classification, and riparian management. OAR No.629-635-200-Water classification. Oregon Department of Forestry, Salem, OR.
- 170. Oregon State University. 1971. Oceanography of the nearshore coastal waters of the Pacific Northwest relating to possible pollution. Volume 1. Corvallis, OR. 615 pp.
- 171. Parsons, D. J., and S. H. DeBenedetti. 1979. Impact of fire suppression on a mixed-conifer forest. Forest Ecology and Management 2:21-33.
- 172. Pettinger, A. 1996. Native plants in the coastal garden: a guide for gardeners in British Columbia and the Pacific Northwest. Whitecap Books 1-55110-405-9. Vancouver, British Columbia. 170 pp.
- 173. Phillips, R. C. 1984. The ecology of eelgrass meadows in the Pacific Northwest: a community profile. U. S. Fish and Wildlife Service, FWS/OBS-84/24. 85 pp.
- 174. Phinney, L. A., and P. Bucknell. 1975. A catalog of Washington streams and salmon utilization. Washington Department of Fisheries. Volume 2: coastal region.
- 175. Poulton, C. E. 1955. Ecology of the non-forested vegetation in Umatilla and Morrow counties, Oregon. Ph.D. Dissertation. State College of Washington, Pullman, WA. 166 pp.
- 176. Proctor, C. M., J. C. Garcia, D. V. Galvin, G. B. Lewis, L. C. Loehr, and A. M. Massa. 1980. An ecological characterization of the Pacific Northwest coastal region. Volume 2. U.S. Fish and Wildlife Service, Biological Services Program. FWS/OBS-79/14.
- 177. _____, ____, ____, ____, and _____. 1980. An ecological characterization of the Pacific Northwest coastal region. Volume 3. U.S. Fish and Wildlife Service, Biological Services Program. FWS/OBS-79/14.

- 178. _____, ____, ____, ____, and _____. 1980. An ecological characterization of the Pacific Northwest coastal region. Volume 4. U.S. Fish and Wildlife Service, Biological Services Program. FWS/OBS-79/14.
- 179. Pruter, A. T., and D. L. Alverson, editors. 1972. The Columbia River estuary and adjacent waters: bioenvironmental studies. University of Washington Press, Seattle. 868 pp.
- 180. Puget Sound Water Quality Authority. 1997. 1997 Puget Sound update. Seventh annual report of the Puget Sound Ambient Monitoring Program. Puget Sound Water Quality Authority, Olympia, Washington.
- 181. Quigley, T. M., and S. J. Arbelbide, technical editors. 1997. An assessment of ecosystem components in the interior Columbia basin and portions of the Klamath and Great Basins. Volume 2. U.S. Forest Service General Technical Report PNW-GTR-405.
- 182. Quinn, T. 1997. Coyote (*Canis latrans*) food habits in three urban habitat types of western Washington. Northwest Science 71(1):1-5.
- 183. Ripley, J. D. 1983. Description of the plant communities and succession of the Oregon coast grasslands. M.S. Thesis. Oregon State University, Corvallis, OR.
- 184. Roberts, K., L. Bischoff, K. Brodersen, G. Green, D. Gritten, S. Hamilton, J. Kierstead, M. Benham, E. Perkins, T. Pogson, S. Reed, and D.E. Kerley. 1976. A preliminary ecology survey of the Alvord Basin, Oregon. Unpublished, Final Technical Report, Eastern Oregon State College, La Grande. NSF Grant 76-08175.
- 185. Rowntree, R. A. 1986. Ecology of the urban forest--introduction to part II. Urban Ecology 9(3/4):229-243.
- 185a. Rudnicky, J. L., and M. J. McDonnell. 1989. Forty-eight years of canopy change in a hardwood-hemlock forest in New York City. Bulletin of the Torrey Botanical Club 116: 52-64.
- 186. Ruth, R. H. 1974. Regeneration and growth of west-side mixed conifers. *In* O. P. Camer, editor. Environmental effects of forest residues in the Pacific Northwest: a state-of-knowledge compendium. U.S. Forest Service General Technical Report PNW-24.
- 187. Sampson, A. W., and B. S. Jespersen. 1963. California range brushlands and browse plants. University of California, Division of Agricultural Sciences, California Agricultural Experiment Station, Extension Service, Berkeley, CA. 162 pp.
- 188. Sawyer, J. O., and T. Keeler-Wolf. 1995. A manual of California vegetation. Native Plant Society of California, Sacramento, CA. 471 pp.
- 189. Schoch, G. C., and M. N. Dethier. 1997. Analysis of shoreline classification and biophysical data for Carr Inlet. Washington State Department of Natural Resources. Olympia, WA.
- 190. Shipman, H. 1997. Shoreline armoring on Puget Sound. *In* T. Ransom, editor. Puget Sound Notes No. 40. Puget Sound Water Quality Action Team, Olympia, WA.
- 191. Shreffler, D. K., R. M. Thom, and K. B. MacDonald. 1995. Shoreline armoring effects on biological resources and coastal ecology in Puget Sound. *In* E. Robichaud, editor. Puget Sound Research 1995: Proceedings. Puget Sound Water Quality Action Team, Olympia, WA.
- 192. Simenstad, C. A. 1983. The ecology of estuarine channels of the Pacific Northwest coast: a community profile. U.S. Fish and Wildlife Services. FWS/OBS-83/05. 181 pp.
- 193. Spies, T. A., J. F. Franklin, and T. B. Thomas. 1988. Coarse woody debris in Douglas-fir forests of western Oregon and Washington. Ecology 69:1689-1702.
- 194. Strickland, R., and D. J. Chasan. 1989. Coastal Washington, a synthesis of information. Washington State and Offshore Oil and Gas, Washington Sea Grant, University of Washington, Seattle, WA.
- 195. Strickler, G. S. 1961. Vegetation and soil condition changes on a subalpine grassland in eastern Oregon. U.S. Forest Service Research Paper PNW-40, Portland, OR. 46 pp.

- 196. _____, and W. B. Hall. 1980. The Standley allotment: a history of range recovery. U.S. Forest Service, Forest and Range Experiment Station Research Paper, PNW-278. 35 pp.
- 197. Sullivan, K., T. E. Lidle, C. A. Dolloff, G. E. Grant, and L. M. Reid. 1987. Stream Channels: the link between forest and fishes. Pages 39-97 *in* E. O. Salo and T. W. Cundy, editors. Streamside management: forestry and fishery interactions. College of Forest Resources. University of Washington, Seattle, WA.
- 198. Swanson, F. J., L. E. Benda, S. H. Duncan, G. E. Grant, W. F. Megaham, L. M. Reid, and R. R. Zeimer. 1987. Mass failures and other processes of sediment production in Pacific Northwest forest landscapes. Pages 9-38 *in* E. O. Salo and T. W. Cundy, editors. Streamside management: forestry and fisheries interactions. College of Forest Resources Contribution No. 57, University of Washington, Seattle, WA.
- 199. _____, and C. T. Dyrness. 1975. Impact of clearcutting and road construction on soil erosion by landslides in the western Cascade Range, Oregon. Geology 3:393-396.
- 200. _____, R. L. Fredriksen, and F. M. McCorison. 1982. Material transfer in a western Oregon forested watershed. Pages 223-266 *in* R. L. Edmonds, editor. Analysis of coniferous forest ecosystems in the western United States. Hutchinson Ross, Stroudsburg, Pennsylvania.
- 201. The University of Oregon's Atlas of Oregon. 1976.
- 202. Thilenius, J. F. 1968. The *Quercus garryana* forests of the Willamette Valley, Oregon. Ecology 49:1124-1133.
- 203. Thomson, R. E. 1981. Oceanography of the British Columbia coast. Canadian Special Publication, Fisheries and Aquatic Sciences 56:1-292.
- 204. Thompson, K., and D. Snow. 1974. Fish and Wildlife Resources: Oregon coastal zone. Oregon Coastal Conservation and Development Commission, Portland, OR. 114 pp.
- 205. Tiner, R. W. 1984. Wetlands of the United States: current status and recent trends. National Wetlands Inventory. U.S. Fish and Wildlife Service. 59 pp.
- 206. Tisdale, E. W. 1983. Grasslands of western North America: the Pacific Northwest bunchgrass type. Pages 223-245 *in* A. C. Nicholson, A. McLean and T. E. Baker, editors. Grassland ecology and classification symposium proceedings. British Columbia Ministry of Forests, Victoria, British Columbia, Canada.
- 207. _____. 1986. Canyon grasslands and associated shrublands of west-central Idaho and adjacent areas. Bulletin No. 40. Forest, Wildlife and Range Experiment Station, University of Idaho, Moscow, ID. 42 pp.
- 208. Topik, C. 1989. Plant association and management guide for the Grand Fir Zone, Gifford Pinchot National Forest. U.S. Forest Service, R6-ECOL-006-88.. 110 pp.
- 209. _____, N. M. Halverson, and T. High. 1988. Plant association and management guide for the Ponderosa Pine, Douglas-fir, and Grand Fir Zones, Mount Hood National Forest. U.S. Forest Service, R6-ECOL-TP-004-88. 136 pp.
- 210. _____, and D. G. Brockway. 1986. Plant association and management guide for the Western Hemlock Zone, Gifford Pinchot National Forest. U.S. Forest Service. R6-ECOL-230A-1986. 132 pp.
- 211. Turner, R. B. 1969. Vegetation changes of communities containing medusahead (*Taeniatherum asperum* [Sim.] Nevski) following herbicide, grazing and mowing treatments. Ph.D. Dissertation. Oregon State University, Corvallis, OR.
- 212. Volland, L. A. 1976. Plant communities of the central Oregon pumice zone. U.S. Forest Service R-6 Area Guide 4-2. Pacific Northwest Region, Portland, OR. 113 pp.
- 212a. Walcott, C. F. 1974. Changes in bird life in Cambridge, Massachusetts from 1960 to 1964. The Auk 91: 151-160.
- 213. Ware, D. M., and G. A. McFarlane. 1989. Fisheries production domains in the Northeast Pacific Ocean. Pages 359-379 *in* R. J. Beamish and G. A. McFarlane, editors. Effects of

- ocean variability on recruitment and evaluation of parameters used in stock assessment models. Canadian Special Publication, Fisheries and Aquatic Sciences 108.
- 214. Washington Department of Ecology. 1994. Inventory of dams. Washington Department of Ecology, Water Resources Program, Dam Safety Section. Publication No.9
- 215. Washington Department of Natural Resources. 1998. Our changing nature--natural resource trends in Washington State. Washington Department of Natural Resources, Olympia, WA. 75 pp.
- 216. West, J. E. 1997. Protection and restoration of marine life in the inland waters of Washington State. Puget Sound/Georgia Basin Environmental Report Series: No. 6. Puget Sound Water Quality Action Team, Olympia, WA. 144 pp.
- 217. Wetzel, R. G. 1983. Limnology. Saunders College Publishing. New York, NY.
- 218. Whittier, T. R., R. M. Hughes, and D. P. Larsen. 1988. Correspondence between ecoregions and spatial patterns in stream ecosystems in Oregon. Canadian Journal of Fisheries and Aquatic Sciences 45:1264-1278.
- 219. Wiedemann, A. M. 1966. Contributions to the plant ecology of the Oregon Coastal Sand Dunes. Ph.D. Dissertation. Oregon State University, Corvallis, OR. 255 pp.
- 220. _____. 1984. The ecology of Pacific Northwest coastal sand dunes: a community profile. U.S. Fish and Wildlife Service, FWS/OBS-84/04. 130 pp.
- 221. Williams, C. K., B. F. Kelley, B. G. Smith, and T. R. Lillybridge. 1995. Forested plant associations of the Colville National Forest. U.S. Forest Service General Technical Report PNW-GTR-360. Portland, OR. 140 pp.
- 222. _____, and T.R. Lillybridge. 1983. Forested plant association of the Okanogan National Forest. U.S. Forest Service, R6-Ecol-132b. Portland, OR. 140 pp.
- 223. Williams, R. W., R. M. Laramie, and J. J. Ames. 1975. A catalog of Washington streams and salmon utilization. Washington Department of Fisheries. Volume 1: Puget Sound Region.
- 224. Winward, A. H. 1970. Taxonomic and ecological relationships of the big sagebrush complex in Idaho. Ph.D. Dissertation. University of Idaho, Moscow. 90 pp.
- 225. _____. 1980. Taxonomy and ecology of sagebrush in Oregon. Oregon State University Agricultural Experiment Station Bulletin 642:1-15.
- 226. Wolcott, E. E. 1973. Lakes of Washington. Water Supply. State of Washington, Department of Conservation, Bulletin No. 14. Volume 1: Western Washington. Olympia, WA.
- 227. _____. 1973. Lakes of Washington. Water Supply. State of Washington, Department of Conservation, Bulletin No. 14. Volume 2: Eastern Washington. Olympia, WA.
- 228. Zack, A. C., and P. Morgan. 1994. Early succession on hemlock habitat types in northern Idaho. Pages 71-84 *in* D. M. Baumgartner, J. E. Lotan, and J. R. Tonn, editors. Interior cedar-hemlock-white pine forests: ecology and management. Cooperative Extension Program, Washington State University, Seattle, WA.
- 229. Ziemer, R. R. 1981. Roots and the stability of forested slopes. Pages 343-361 *in* Proceedings of a symposium on erosion and sediment transport in Pacific Rim steeplands. Publication 132. International Association of Hydrological Scientists. Washington, D.C.
- 230. Zobel, D. B., L. F. Roth, and G. L. Hawk. 1985. Ecology, pathology and management of Port-Orford cedar (*Chamaecyparis lawsoniana*). U.S. Forest Service General Technical Report PNW-184. 161 pp.



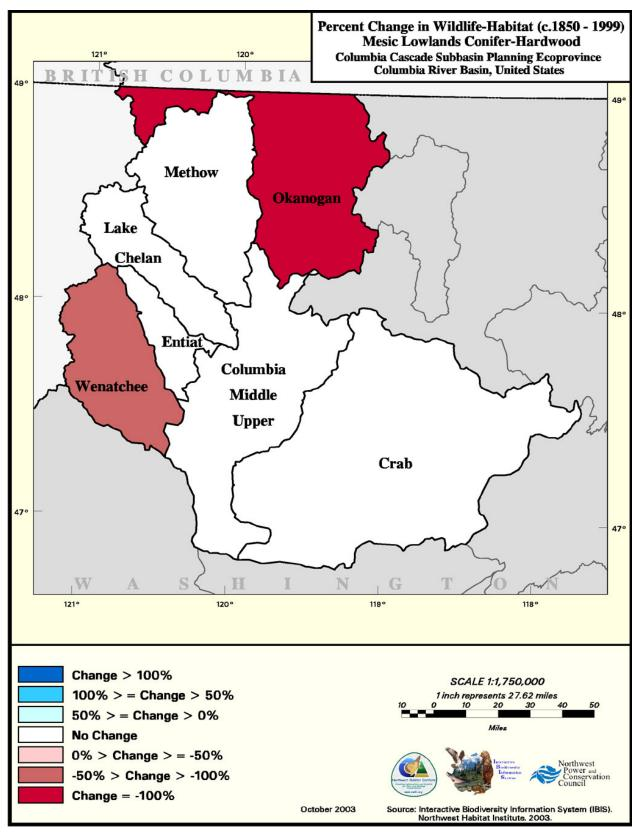


Figure 27. Percent change in mesic lowlands conifer-hardwood forests in the Columbia Cascade Ecoprovince, Washington (IBIS 2003).

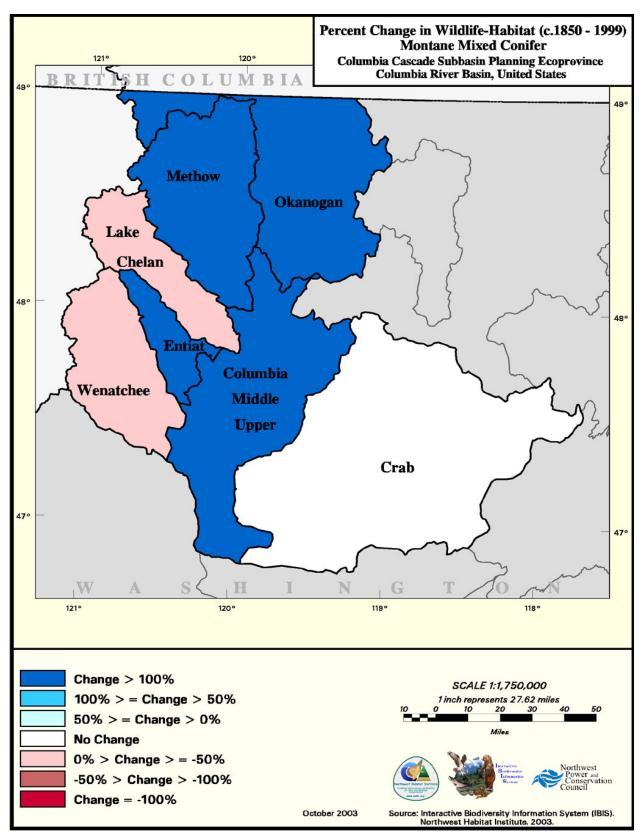


Figure 28. Percent change in montane mixed conifer forests in the Columbia Cascade Ecoprovince, Washington (IBIS 2003).

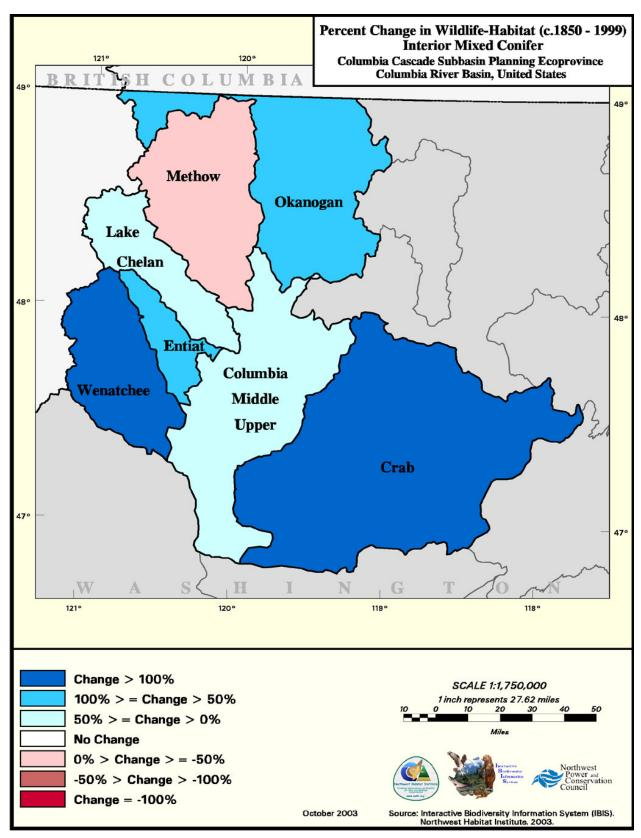


Figure 29. Percent change in interior mixed conifer forests in the Columbia Cascade Ecoprovince, Washington (IBIS 2003).

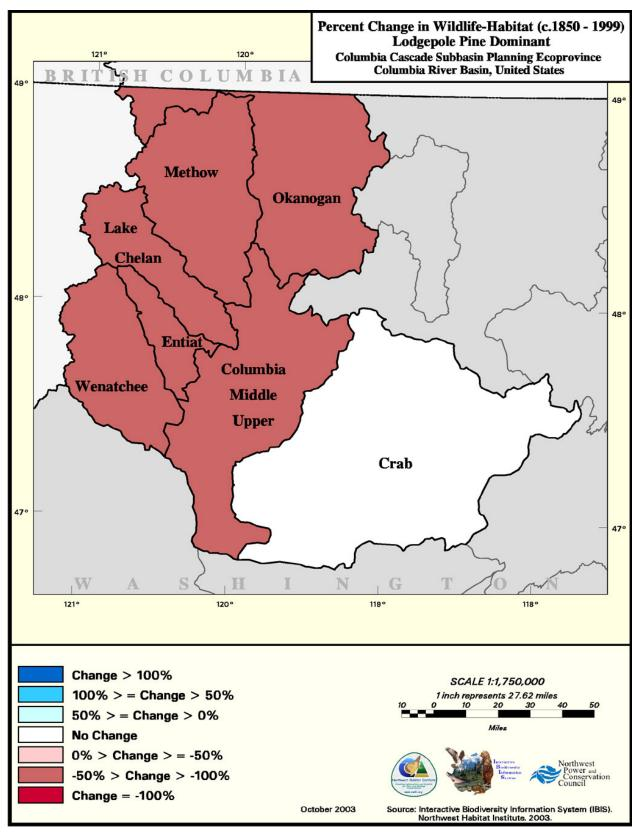


Figure 30. Percent change in lodgepole pine forests in the Columbia Cascade Ecoprovince, Washington (IBIS 2003).

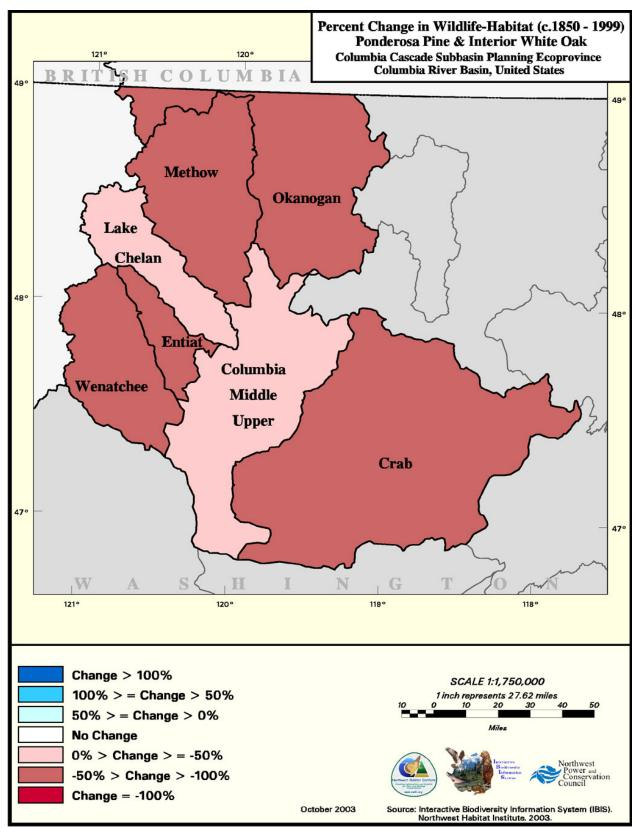


Figure 31. Percent change in ponderosa pine and Oregon white oak forests in the Columbia Cascade Ecoprovince, Washington (IBIS 2003).

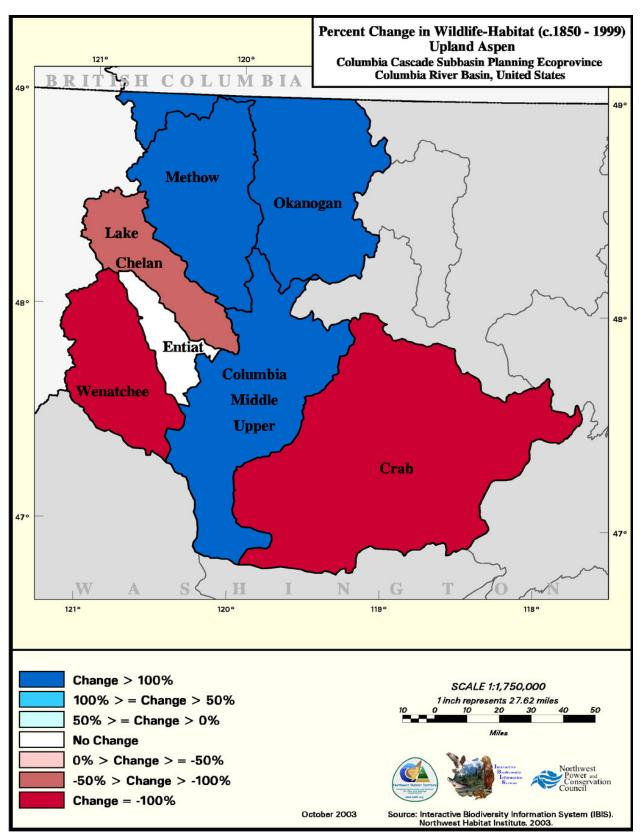


Figure 32. Percent change in upland aspen forests in the Columbia Cascade Ecoprovince, Washington (IBIS 2003).

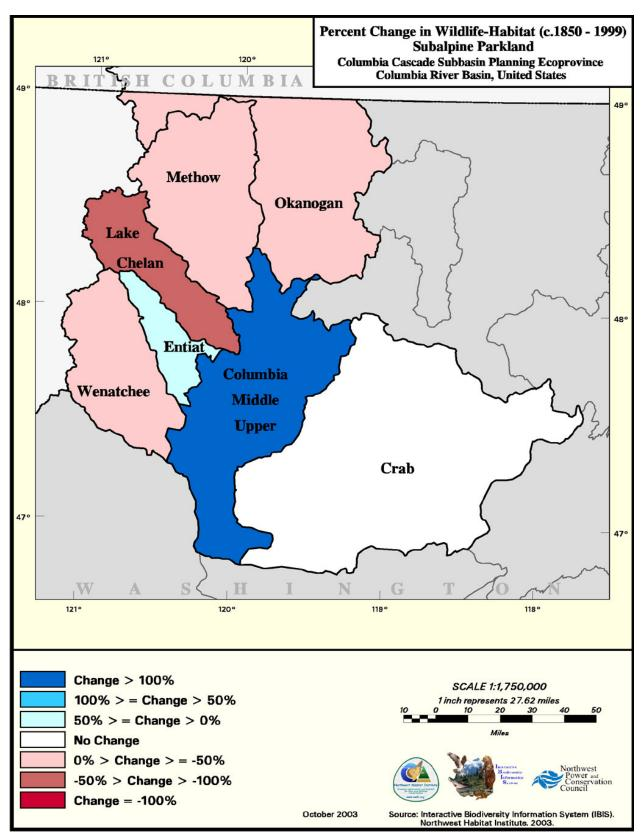


Figure 33. Percent change in subalpine parkland in the Columbia Cascade Ecoprovince, Washington (IBIS 2003).

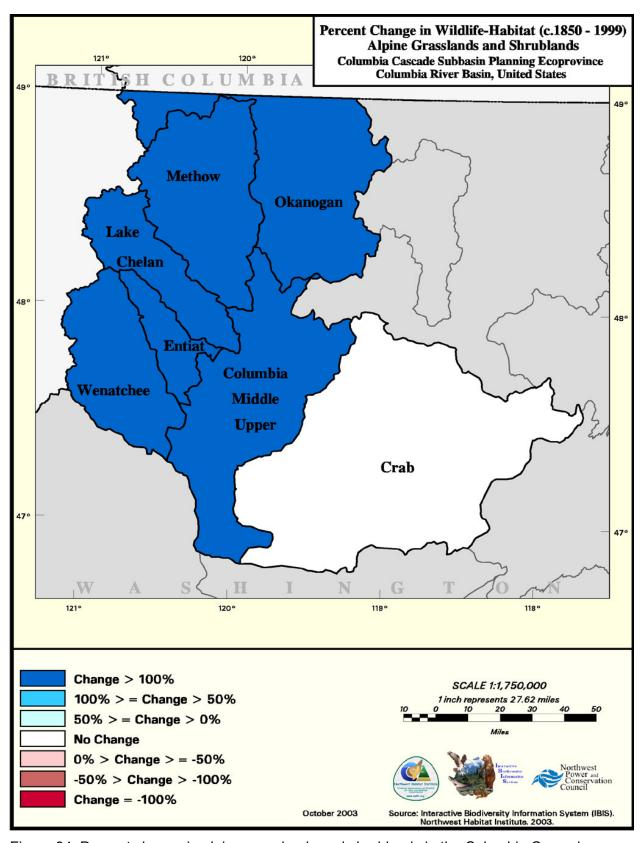


Figure 34. Percent change in alpine grasslands and shrublands in the Columbia Cascade Ecoprovince, Washington (IBIS 2003).

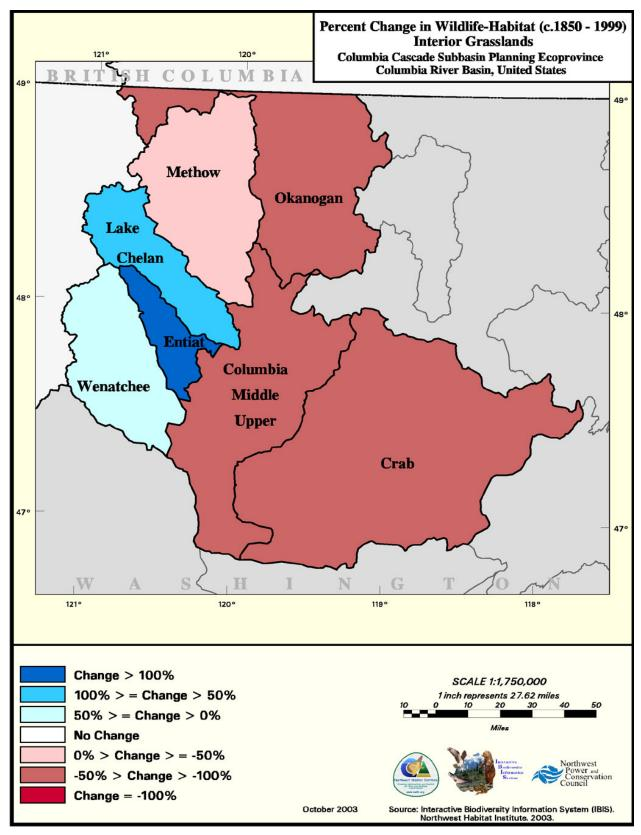


Figure 35. Percent change in interior grasslands in the Columbia Cascade Ecoprovince, Washington (IBIS 2003).

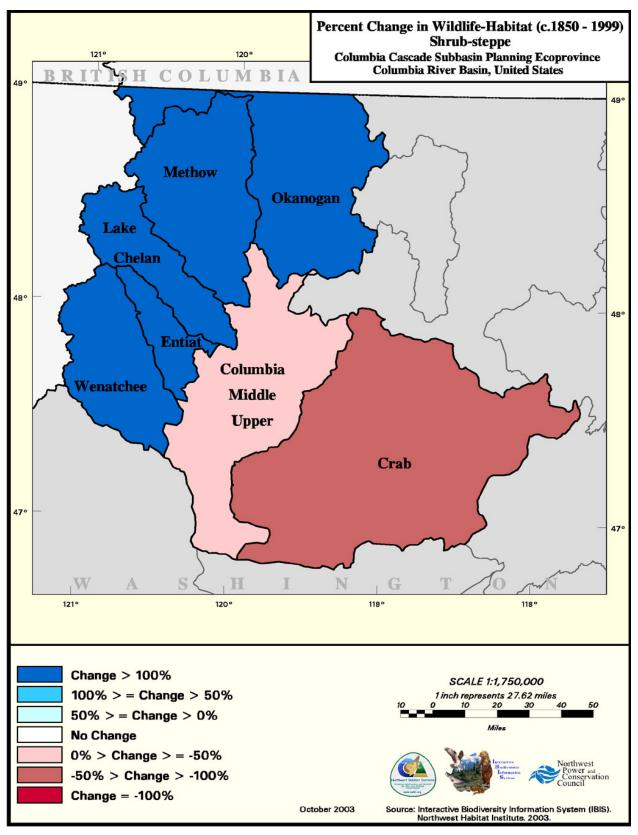


Figure 36. Percent change in shrubsteppe in the Columbia Cascade Ecoprovince, Washington (IBIS 2003).

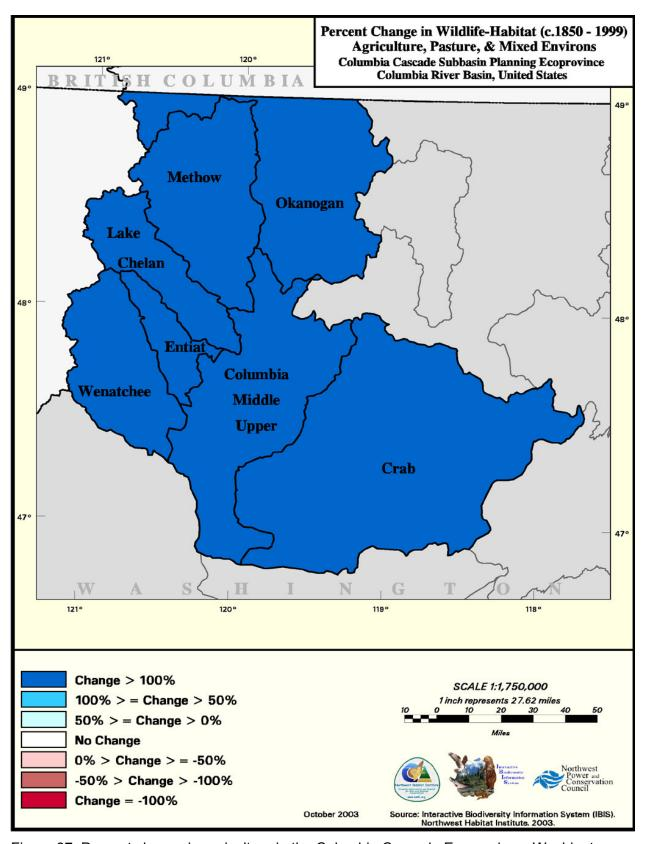


Figure 37. Percent change in agriculture in the Columbia Cascade Ecoprovince, Washington (IBIS 2003).

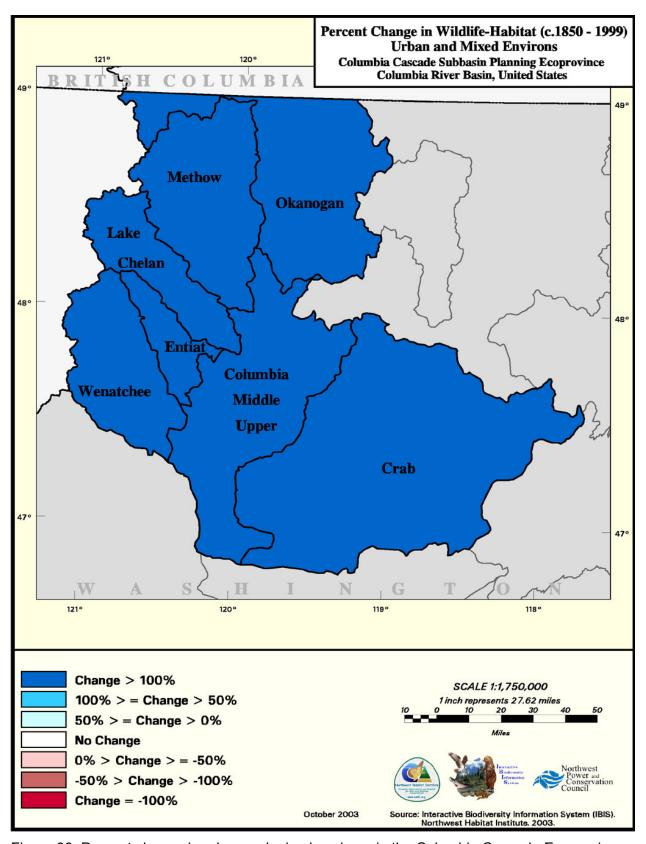


Figure 38. Percent change in urban and mixed environs in the Columbia Cascade Ecoprovince, Washington (IBIS 2003).

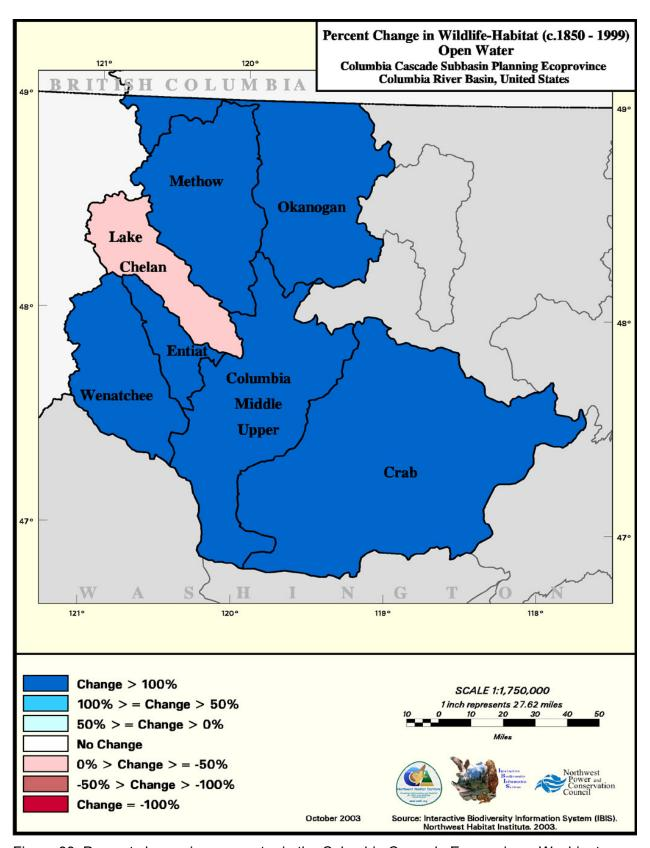


Figure 39. Percent change in open water in the Columbia Cascade Ecoprovince, Washington (IBIS 2003).

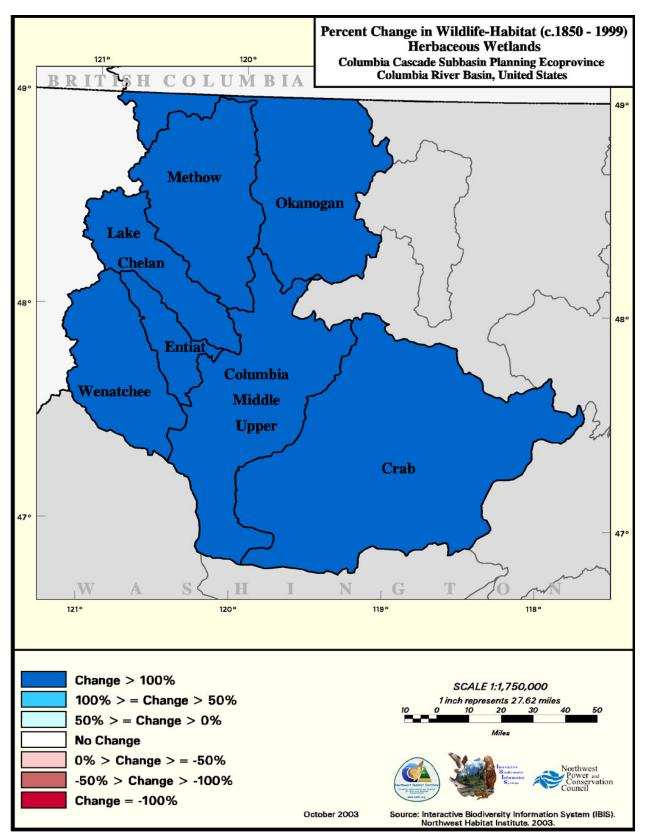


Figure 40. Percent change in herbaceous wetlands in the Columbia Cascade Ecoprovince, Washington (IBIS 2003).

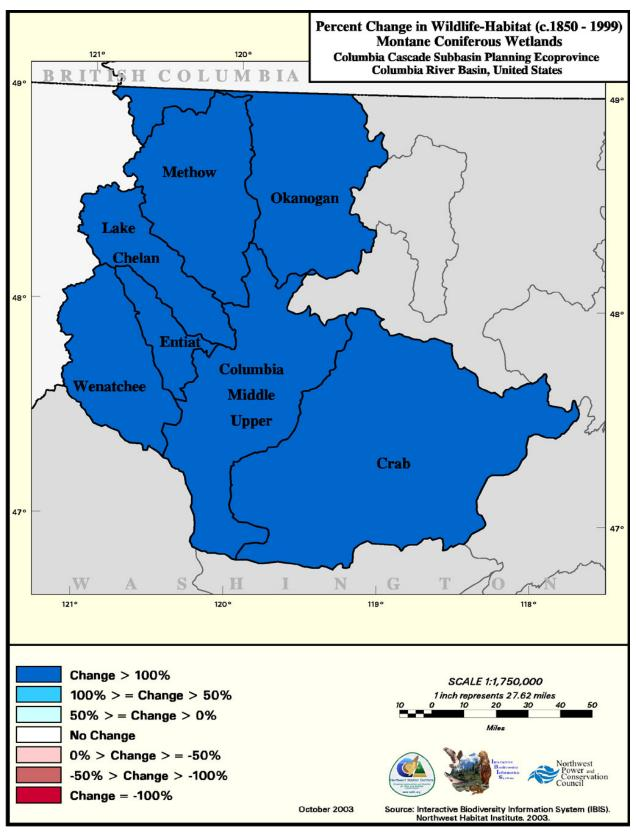


Figure 41. Percent change in montane coniferous wetlands in the Columbia Cascade Ecoprovince, Washington (IBIS 2003).

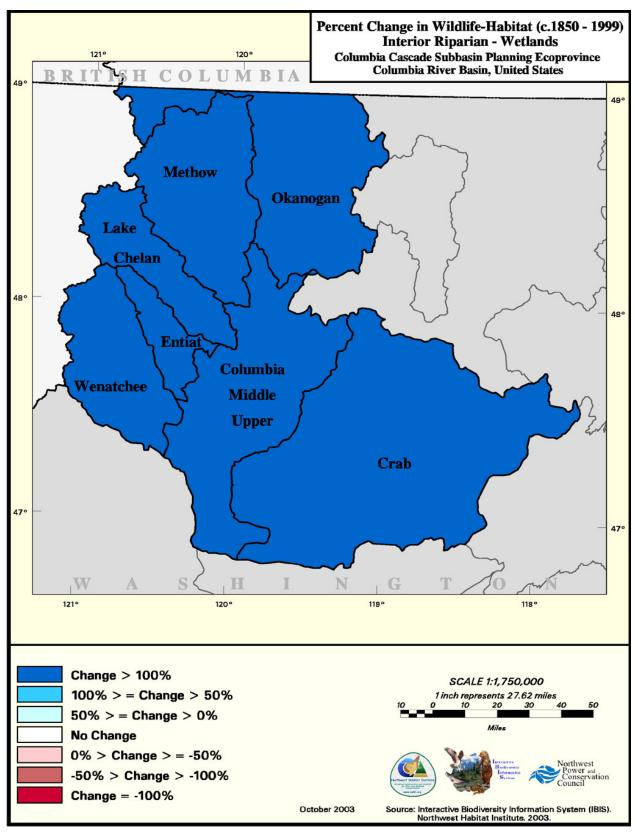


Figure 42. Percent change in riparian wetlands in the Columbia Cascade Ecoprovince, Washington (IBIS 2003).

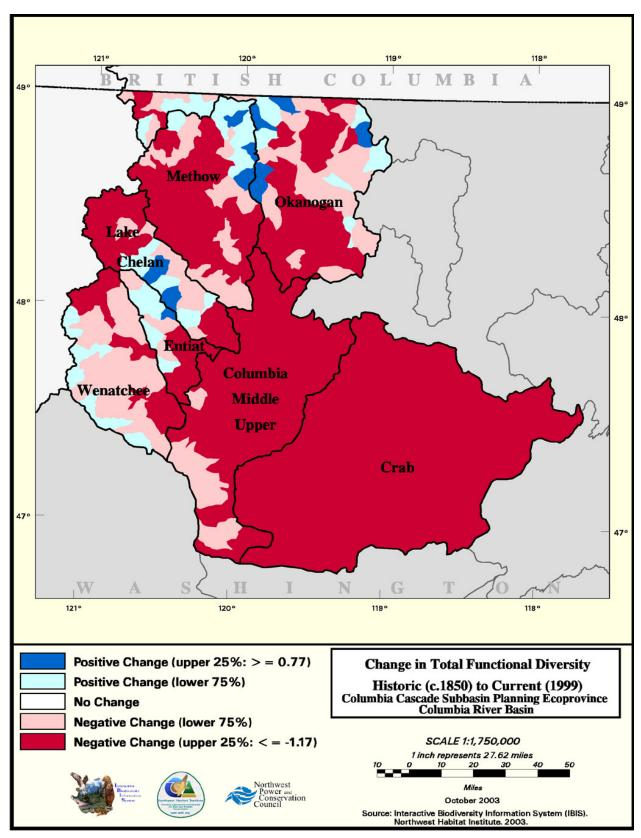


Figure 43. Percent change in total functional diversity within the Columbia Cascade Ecoprovince, Washington, (IBIS 2003).

Appendix D: Rare Plants

Table 22. List of known occurrences of rare plants in the Columbia Cascade Ecoprovince, March 2003 (Washington Natural Heritage Program - www.dnr.wa.gov/nhp/).

SCIENTIFIC NAME	COMMON NAME	STATE STATUS	FEDERAL STATUS	HISTORIC RECORD
Agoseris elata	Tall agoseris	Sensitive		
Agrostis borealis	Northern bentgrass	Sensitive		
Allium constrictum	Constricted douglas' onion	Sensitive		
Ammannia robusta	Grand redstem	Threatened		
Anemone nuttalliana	Pasqueflower	Threatened		
Antennaria parvifolia	Nuttall's pussy-toes	Sensitive		Н
Arenaria franklinii var thompsonii	Thompson's sandwort	Review		
Artemisia campestris ssp borealis var wormskioldii	Northern wormwood	Endangered	С	
Aster sibiricus var meritus	Arctic aster	Sensitive		
Astragalus arrectus	Palouse milk-vetch	Sensitive		
Astragalus geyeri	Geyer's milk-vetch	Threatened		
Astragalus microcystis	Least bladdery milk-vetch	Sensitive		
Astragalus sinuatus	Whited's milk-vetch	Endangered	SC	
Astragalus misellus var pauper	Pauper milk-vetch	Sensitive		
Botrychium ascendens	Triangular-lobed moonwort	Sensitive	SC	
Botrychium crenulatum	Crenulate moonwort	Sensitive	SC	
Botrychium paradoxum	Two-spiked moonwort	Threatened	SC	
Camissonia pygmaea	Dwarf evening-primrose	Sensitive		
Camissonia minor	Small-flower evening- primrose	Sensitive		
Carex atrosquama	Blackened sedge	Review		
Carex capillaris	Hair-like sedge	Sensitive		
Carex chordorrhiza	Cordroot sedge	Sensitive		
Carex comosa	Bristly sedge	Sensitive		
Carex dioica	Yellow bog sedge	Sensitive		
Carex eleocharis	Narrow-leaved sedge	Sensitive		
Carex flava	Yellow sedge	Sensitive		
Carex heteroneura	Different nerve sedge	Review		
Carex magellanica ssp irrigua	Poor sedge	Sensitive		
Carex norvegica	Scandinavian sedge	Sensitive		
Carex praeceptorum	Teacher's sedge	Review		
Carex proposita	Smoky mountain sedge	Threatened		
Carex scirpoidea var scirpoidea	Canadian single-spike sedge	Sensitive		
Carex sychnocephala	Many-headed sedge	Sensitive		
Carex tenuiflora	Sparse-leaved sedge	Threatened		
Carex vallicola	Valley sedge	Sensitive		
Carex xerantica	White-scaled sedge	Review		
Centunculus minimus	Chaffweed	Review		
Chaenactis thompsonii	Thompson's chaenactis	Sensitive		

SCIENTIFIC NAME	COMMON NAME	STATE STATUS	FEDERAL STATUS	HISTORIC RECORD
Chrysosplenium tetrandrum	Northern golden-carpet	Sensitive		
Cicuta bulbifera	Bulb-bearing water- hemlock	Sensitive		
Cryptantha leucophaea	Gray cryptantha	Sensitive	SC	
Cryptantha scoparia	Miner's candle	Sensitive		
Cryptantha spiculifera	Snake river cryptantha	Sensitive		
Cryptogramma stelleri	Steller's rockbrake	Sensitive		
Cypripedium fasciculatum	Clustered lady's-slipper	Sensitive	SC	
Cypripedium parviflorum	Yellow lady's-slipper	Threatened		
Cyperus bipartitus	Shining flatsedge	Sensitive		
Delphinium viridescens	Wenatchee larkspur	Threatened	SC	Н
Draba aurea	Golden draba	Sensitive		
Draba cana	Lance-leaved draba	Sensitive		
Eatonella nivea	White eatonella	Threatened		
Eleocharis rostellata	Beaked spike-rush	Sensitive		
Erigeron humilis	Arctic-alpine daisy	Review		
Erigeron piperianus	Piper's daisy	Sensitive		
Erigeron salishii	Salish fleabane	Sensitive		
Eriophorum viridicarinatum	Green keeled cotton-grass	Sensitive		
Eritrichium nanum var elongatum	Pale alpine-forget-me-not	Sensitive		
Gentiana glauca	Glaucous gentian	Sensitive		
Gentianella tenella	Slender gentian	Sensitive		
Geum rivale	Water avens	Sensitive		
Geum rossii var depressum	Ross' avens	Endangered		
Gilia leptomeria	Great basin gilia	Sensitive		
Githopsis specularioides	Common blue-cup	Sensitive		
Hackelia cinerea	Gray stickseed	Sensitive		
Hackelia hispida var disjuncta	Sagebrush stickseed	Sensitive		
Hackelia venusta	Showy stickseed	Endangered	Е	
Iliamna longisepala	Longsepal globemallow	Sensitive		
Impatiens aurella	Orange balsam	Review		
Isoetes nuttallii	Nuttall's quillwort	Sensitive		Н
Juncus tiehmii	Tiehm's rush	Threatened		
Juncus uncialis	Inch-high rush	Sensitive		
Lipocarpha aristulata	Awned halfchaff sedge	Threatened		
Lomatium serpentinum	Snake canyon desert- parsley	Sensitive		Н
Lomatium tuberosum	Hoover's desert-parsley	Sensitive	SC	
Loiseleuria procumbens	Alpine azalea	Threatened		Н
Lupinus cusickii	Prairie lupine	Review	SC	Н
Mimulus pulsiferae	Pulsifer's monkey-flower	Sensitive		
Mimulus suksdorfii	Suksdorf's monkey-flower	Sensitive		
Mimulus washingtonensis	Washington monkey-flower	Extirpated		
Minuartia nuttallii ssp fragilis	Nuttall's sandwort	Threatened		

SCIENTIFIC NAME	COMMON NAME	STATE STATUS	FEDERAL STATUS	HISTORIC RECORD
Monolepis pusilla	Red poverty-weed	Threatened		
Nicotiana attenuata	Coyote tobacco	Sensitive		
Oenothera caespitosa ssp caespitosa	Cespitose evening- primrose	Sensitive		
Ophioglossum pusillum	Adder's-tongue	Threatened		
Opuntia fragilis	Brittle prickly-pear	Review		
Oxytropis campestris var gracilis	Slender crazyweed	Sensitive		
Parnassia kotzebuei	Kotzebue's grass-of- parnassus	Sensitive		
Pediocactus simpsonii var robustior	Hedgehog cactus	Review		
Pellaea brachyptera	Sierra cliff-brake	Sensitive		
Pellaea breweri	Brewer's cliff-brake	Sensitive		
Penstemon eriantherus var whitedii	Fuzzytongue penstemon	Sensitive		
Petrophyton cinerascens	Chelan rockmat	Endangered	SC	
Phacelia lenta	Sticky phacelia	Threatened	SC	
Phacelia tetramera	Dwarf phacelia	Sensitive		
Pilularia americana	American pillwort	Sensitive		
Platanthera obtusata	Small northern bog-orchid	Sensitive		
Platanthera sparsiflora	Canyon bog-orchid	Threatened		Н
Poa arctica ssp arctica	Gray's bluegrass	Review		
Polemonium pectinatum	Washington polemonium	Threatened	SC	
Polemonium viscosum	Skunk polemonium	Sensitive		
Polygonum austiniae	Austin's knotweed	Threatened		
Potentilla diversifolia var perdissecta	Diverse-leaved cinquefoil	Sensitive		
Potentilla nivea	Snow cinquefoil	Sensitive		
Potentilla quinquefolia	Five-leaved cinquefoil	Threatened		
Rorippa columbiae	Persistentsepal yellowcress	Endangered	sc	
Rotala ramosior	Lowland toothcup	Threatened		Н
Rubus acaulis	Nagoonberry	Threatened		
Salix glauca	Glaucous willow	Sensitive		
Salix tweedyi	Tweedy's willow	Sensitive		
Salix vestita var erecta	Rock willow	Extirpated		
Saxifraga cernua	Nodding saxifrage	Sensitive		
Saxifraga rivularis	Pygmy saxifrage	Sensitive		
Saxifragopsis fragarioides	Strawberry saxifrage	Threatened		
Schizachyrium scoparium var scoparium	Little bluestem	Threatened		
Sidalcea oregana var calva	Wenatchee mountain checker-mallow	Endangered	LE	
Sisyrinchium montanum	Strict blue-eyed-grass	Threatened		
Silene douglasii var monantha	Douglas' silene	Review		Н
Silene seelyi	Seely's silene	Sensitive	SC	
Silene spaldingii	Spalding's silene	Threatened	LT	
Sisyrinchium septentrionale	Blue-eyed grass	Sensitive		

SCIENTIFIC NAME	COMMON NAME	STATE STATUS	FEDERAL STATUS	HISTORIC RECORD
Spiranthes diluvialis	Ute ladies' tresses	Endangered	LT	
Spiranthes porrifolia	Western ladies-tresses	Sensitive		
Swertia perennis	Swertia	Review		
Trifolium thompsonii	Thompson's clover	Threatened	SC	
Trimorpha elata	Tall bitter fleabane	Sensitive		
Utricularia minor	Lesser bladderwort	Review		
Vaccinium myrtilloides	Velvet-leaf blueberry	Sensitive		

State Status of the species is determined by the Washington Department of Fish and Wildlife. Factors considered include abundance, occurrence patterns, vulnerability, threats, existing protection, and taxonomic distinctness.

- E = Endangered. In danger of becoming extinct or extirpated from Washington.
- S = Sensitive. Vulnerable or declining and could become Endangered or Threatened in the state.
- C = Candidate animal. Under review for listing.
- M = Monitor. Taxa of potential concern.
- PT = Part. Used when two portions of a taxon have different state status.

Federal Status under the U.S. Endangered Species Act (USESA) as published in the Federal Register.

- LE = Listed Endangered. In danger of extinction.
- LT = Listed Threatened. Likely to become endangered.
- PE = Proposed Endangered.
- PT = Proposed Threatened.
- C = Candidate species. Sufficient information exists to support listing as Endangered or Threatened.
- SC = Species of Concern. An unofficial status, the species appears to be in jeopardy, but insufficient information to support listing.
- NL = Not Listed. Used when two portions of a taxon have different federal status.

Table 23. List of known high-quality or rare plant communities and wetland ecosystems of the Columbia Cascade Ecoprovince, March 2003 (Washington Natural Heritage Program - www.dnr.wa.gov/nhp/).

SCIENTIFIC NAME	COMMON NAME	HISTORIC RECORD
ABIES AMABILIS / ACHLYS TRIPHYLLA FOREST	PACIFIC SILVER FIR / VANILLALEAF	Н
ABIES AMABILIS - TSUGA MERTENSIANA COVER TYPE	PACIFIC SILVER FIR - MOUNTAIN HEMLOCK FOREST	Н
ABIES AMABILIS COVER TYPE	PACIFIC SILVER FIR FOREST	Н
ABIES GRANDIS / ACER CIRCINATUM FOREST	GRAND FIR / VINE MAPLE	
ABIES LASIOCARPA / CALAMAGROSTIS RUBESCENS FOREST	SUBALPINE FIR / PINEGRASS	
ABIES LASIOCARPA / LEDUM GLANDULOSUM FOREST	SUBALPINE FIR / GLANDULAR LABRADOR- TEA	
ABIES LASIOCARPA / RHODODENDRON ALBIFLORUM WOODLAND	SUBALPINE FIR / CASCADE AZALEA	
ABIES LASIOCARPA / VACCINIUM SCOPARIUM FOREST	SUBALPINE FIR / GROUSEBERRY	
ABIES LASIOCARPA COVER TYPE	SUBALPINE FIR FOREST	Н
ABIES PROCERA COVER TYPE	NOBLE FIR FOREST	Н
ACER CIRCINATUM COVER TYPE	VINE MAPLE SHRUBLAND	
ALNUS INCANA SHRUBLAND (PROVISIONAL)	MOUNTAIN ALDER	
ALNUS VIRIDIS SSP. SINUATA SHRUBLAND (PROVISIONAL)	SITKA ALDER	Н
ARTEMISIA TRIDENTATA COVER TYPE	BIG SAGEBRUSH SHRUBLAND	
ARTEMISIA RIGIDA / POA SECUNDA DWARF- SHRUB HERBACEOUS VEGETATION	STIFF SAGEBRUSH / SANDBERG'S BLUEGRASS	
ARTEMISIA TRIDENTATA / FESTUCA IDAHOENSIS SHRUB HERBACEOUS	BIG SAGEBRUSH / IDAHO FESCUE	
ARTEMISIA TRIDENTATA SSP. WYOMINGENSIS / PSEUDOROEGNERIA	WYOMING BIG SAGEBRUSH / BLUEBUNCH WHEATGRASS	
ARTEMISIA TRIDENTATA SSP. WYOMINGENSIS / STIPA COMATA	WYOMING BIG SAGEBRUSH / NEEDLE-AND- THREAD	
ARTEMISIA TRIPARTITA / FESTUCA CAMPESTRIS SHRUB HERBACEOUS	THREETIP SAGEBRUSH / ROUGH FESCUE	
ARTEMISIA TRIPARTITA / FESTUCA IDAHOENSIS SHRUB HERBACEOUS	THREETIP SAGEBRUSH / IDAHO FESCUE	
ARTEMISIA TRIPARTITA / PSEUDOROEGNERIA SPICATA SHRUB	THREETIP SAGEBRUSH / BLUEBUNCH WHEATGRASS	
BETULA OCCIDENTALIS COVER TYPE	WATER BIRCH FOREST	
BETULA OCCIDENTALIS / CORNUS SERICEA SHRUBLAND	WATER BIRCH / RED-OSIER DOGWOOD	
CAREX COVER TYPE	SEDGE SPP. GRASSLAND	
CAREX SCOPULORUM HERBACEOUS VEGETATION	HOLM'S ROCKY MOUNTAIN SEDGE	
CAREX UTRICULATA HERBACEOUS VEGETATION	NORTHWEST TERRITORY SEDGE	

SCIENTIFIC NAME	COMMON NAME	HISTORIC RECORD
CORNUS SERICEA SHRUBLAND (PROVISIONAL)	RED-OSIER DOGWOOD	
CRATAEGUS DOUGLASII / ROSA WOODSII SHRUBLAND	BLACK HAWTHORN / WOOD'S ROSE	
DANTHONIA INTERMEDIA HERBACEOUS VEGETATION	TIMBER OATGRASS	
DESCHAMPSIA CAESPITOSA HERBACEOUS VEGETATION (PROVISIONAL)	TUFTED HAIRGRASS	
DISTICHLIS SPICATA HERBACEOUS VEGETATION	SALTGRASS	
DRYAS OCTOPETALA DWARF-SHRUB HERBACEOUS VEGETATION	EIGHT PETAL MOUNTAIN-AVENS	
ELEOCHARIS PALUSTRIS INTERMITTENTLY FLOODED HERBACEOUS VEGETATION	CREEPING SPIKERUSH	
ELYMUS LANCEOLATUS - STIPA COMATA HERBACEOUS VEGETATION ERIOGONUM COMPOSITUM / POA SECUNDA DWARF-SHRUB HERBACEOUS VEGETATION	STREAMSIDE WILDRYE - NEEDLE-AND- THREAD ARROW-LEAF BUCKWHEAT / SANDBERG'S BLUEGRASS	
ERIOGONUM NIVEUM COVER TYPE	SNOW BUCKWHEAT SHRUBLAND	
ERIOGONUM SPHAEROCEPHALUM / POA SECUNDA DWARF-SHRUB HERBACEOUS	ROCK BUCKWHEAT / SANDBERG'S BLUEGRASS	
ERIOGONUM THYMOIDES / POA SECUNDA DWARF-SHRUB HERBACEOUS VEGETATION	THYME BUCKWHEAT / SANDBERG'S BLUEGRASS	
FESTUCA IDAHOENSIS - ERIOGONUM HERACLEOIDES HERBACEOUS VEGETATION	IDAHO FESCUE - PARSNIP-FLOWER BUCKWHEAT	
FESTUCA IDAHOENSIS - SYMPHORICARPOS ALBUS HERBACEOUS VEGETATION	IDAHO FESCUE - COMMON SNOWBERRY	
GRAYIA SPINOSA / POA SECUNDA SHRUBLAND	SPINY HOPSAGE / SANDBERG'S BLUEGRASS	
INLAND SALINE WETLAND CB	INLAND SALINE WETLAND CB	
LARIX LYALLII ASSOCIATION	SUBALPINE LARCH COMMUNITY	Н
LARIX OCCIDENTALIS COVER TYPE	WESTERN LARCH FOREST	Н
LEYMUS CINEREUS HERBACEOUS VEGETATION (PROVISIONAL)	GREAT BASIN WILDRYE	Н
LEYMUS CINEREUS - DISTICHLIS SPICATA HERBACEOUS VEGETATION	GREAT BASIN WILDRYE - SALTGRASS	
LOW ELEVATION FRESHWATER WETLAND CB	LOW ELEVATION FRESHWATER WETLAND CB	
PHILADELPHUS LEWISII INTERMITTENTLY FLOODED SHRUBLAND	MOCK ORANGE	
PICEA ENGELMANNII - ABIES LASIOCARPA COVER TYPE	ENGELMANN SPRUCE - SUBALPINE FIR FOREST	Н
PICEA ENGELMANNII / EQUISETUM ARVENSE FOREST	ENGELMANN SPRUCE / FIELD HORSETAIL	
PINUS ALBICAULIS - ABIES LASIOCARPA COVER TYPE	WHITE-BARK PINE - SUBALPINE FIR FOREST	
PINUS ALBICAULIS COVER TYPE	WHITE-BARK PINE FOREST	
PINUS CONTORTA COVER TYPE	LODGEPOLE PINE FOREST	
PINUS PONDEROSA - PSEUDOTSUGA MENZIESII / PURSHIA TRIDENTATA	PONDEROSA PINE - DOUGLAS-FIR / BITTERBRUSH	

SCIENTIFIC NAME	COMMON NAME	HISTORIC RECORD
PINUS PONDEROSA - PSEUDOTSUGA MENZIESII / PSEUDOROEGNERIA SPICATA	PONDEROSA PINE - DOUGLAS-FIR / BLUEBUNCH WHEATGRASS	
PINUS PONDEROSA - PSEUDOTSUGA MENZIESII COVER TYPE	PONDEROSA PINE - DOUGLAS-FIR FOREST	
PINUS PONDEROSA / PURSHIA TRIDENTATA WOODLAND	PONDEROSA PINE / BITTERBRUSH	
PINUS PONDEROSA / SYMPHORICARPOS ALBUS TEMPORARILY FLOODED WOODLAND	PONDEROSA PINE - COMMON SNOWBERRY	
PINUS PONDEROSA / CALAMAGROSTIS RUBESCENS FOREST	PONDEROSA PINE / PINEGRASS	
PINUS PONDEROSA COVER TYPE	PONDEROSA PINE FOREST	Н
POPULUS TREMULOIDES / CORNUS SERICEA FOREST	QUAKING ASPEN / RED-OSIER DOGWOOD	
POPULUS TREMULOIDES / SYMPHORICARPOS ALBUS FOREST	QUAKING ASPEN / COMMON SNOWBERRY	
POPULUS TREMULOIDES COVER TYPE	QUAKING ASPEN FOREST	
PSEUDOROEGNERIA SPICATA - FESTUCA IDAHOENSIS CANYON HERBACEOUS	BLUEBUNCH WHEATGRASS - IDAHO FESCUE CANYON	
PSEUDOROEGNERIA SPICATA - FESTUCA IDAHOENSIS PALOUSE HERBACEOUS	BLUEBUNCH WHEATGRASS - IDAHO FESCUE PALOUSE	
PSEUDOROEGNERIA SPICATA - POA SECUNDA LITHOSOLIC HERBACEOUS	BLUEBUNCH WHEATGRASS - SANDBERG'S BLUEGRASS LITHOSOL	
PSEUDOROEGNERIA SPICATA COVER TYPE	BLUEBUNCH WHEATGRASS GRASSLAND	
PSEUDOTSUGA MENZIESII - ABIES LASIOCARPA COVER TYPE	DOUGLAS-FIR - SUBALPINE FIR FOREST	Н
PSEUDOTSUGA MENZIESII - ABIES GRANDIS COVER TYPE	DOUGLAS-FIR - GRAND FIR FOREST	
PSEUDOTSUGA MENZIESII / ACER CIRCINATUM FOREST	DOUGLAS-FIR / VINE MAPLE	Н
PSEUDOTSUGA MENZIESII / ARCTOSTAPHYLOS UVA-URSI - PURSHIA	DOUGLAS-FIR / KINIKINNICK - BITTERBRUSH	
PSEUDOTSUGA MENZIESII / ARCTOSTAPHYLOS UVA-URSI CASCADIAN	DOUGLAS-FIR / KINIKINNICK CASCADIAN FOREST	
PSEUDOTSUGA MENZIESII / CALAMAGROSTIS RUBESCENS FOREST	DOUGLAS-FIR / PINEGRASS	
PSEUDOTSUGA MENZIESII / PHYSOCARPUS MALVACEUS FOREST	DOUGLAS-FIR / MALLOW-LEAF NINEBARK	
PSEUDOTSUGA MENZIESII COVER TYPE	DOUGLAS-FIR FOREST	
PURSHIA TRIDENTATA / FESTUCA IDAHOENSIS SHRUB HERBACEOUS	BITTERBRUSH / IDAHO FESCUE	
PURSHIA TRIDENTATA / ORYZOPSIS HYMENOIDES SHRUBLAND	BITTERBRUSH / INDIAN RICEGRASS	
PURSHIA TRIDENTATA / PSEUDOROEGNERIA SPICATA SHRUB HERBACEOUS VEGETATION	BITTERBRUSH / BLUEBUNCH WHEATGRASS	
PURSHIA TRIDENTATA / STIPA COMATA SHRUB HERBACEOUS VEGETATION	BITTERBRUSH / NEEDLE-AND-THREAD	
RHUS GLABRA / PSEUDOROEGNERIA SPICATA SHRUB HERBACEOUS VEGETATION	SMOOTH SUMAC / BLUEBUNCH WHEATGRASS	
SALIX AMYGDALOIDES / SALIX EXIGUA WOODLAND	PEACH-LEAF WILLOW / SANDBAR WILLOW	
SALIX DRUMMONDIANA / CAREX SCOPULORUM VAR. PRIONOPHYLLA	DRUMMOND'S WILLOW / HOLM'S ROCKY MOUNTAIN SEDGE	

SCIENTIFIC NAME	COMMON NAME	HISTORIC RECORD
SALIX PLANIFOLIA / CAREX SCOPULORUM SHRUBLAND	TEA-LEAF WILLOW / HOLM'S ROCKY MOUNTAIN SEDGE	Н
SARCOBATUS VERMICULATUS / DISTICHLIS SPICATA SHRUBLAND	GREASEWOOD / SALTGRASS	
SCIRPUS MARITIMUS HERBACEOUS VEGETATION	SEACOAST BULRUSH	
SPOROBOLUS CRYPTANDRUS - POA SECUNDA HERBACEOUS VEGETATION	SAND DROPSEED - SANDBERG'S BLUEGRASS	
STIPA COMATA COVER TYPE	NEEDLE-AND-THREAD GRASSLAND	
STIPA COMATA - POA SECUNDA HERBACEOUS VEGETATION	NEEDLE-AND-THREAD - SANDBERG'S BLUEGRASS	
SUBALPINE FRESHWATER WETLAND EC	SUBALPINE FRESHWATER WETLAND EC	
SUBALPINE RIPARIAN WETLAND EC	SUBALPINE RIPARIAN WETLAND EC	
THUJA PLICATA - TSUGA HETEROPHYLLA COVER TYPE	WESTERN REDCEDAR - WESTERN HEMLOCK FOREST	
TSUGA HETEROPHYLLA / MAHONIA NERVOSA VAR. NERVOSA FOREST	WESTERN HEMLOCK / DWARF OREGONGRAPE	Н
TSUGA MERTENSIANA - ABIES LASIOCARPA COVER TYPE	MOUNTAIN HEMLOCK - SUBALPINE FIR COMMUNITY	Н
VERNAL POND CB	VERNAL POND CB	

Appendix E: Wildlife Species of the Columbia Cascades Ecoprovince, Washington

Table 24. Wildlife species occurrence and breeding status of the Columbia Cascade Ecoprovince, Washington (IBIS 2003).

	Common Name	Scientific Name	WA Occurrence	WA Breeding Status
Amphibians				
	Tiger Salamander	Ambystoma tigrinum	occurs	breeds
	Northwestern Salamander	Ambystoma gracile	occurs	breeds
	Long-toed Salamander	Ambystoma macrodactylum	occurs	breeds
	Pacific Giant Salamander	Dicamptodon tenebrosus	occurs	breeds
	Rough-skinned Newt	Taricha granulosa	occurs	breeds
	Dunn's Salamander	Plethodon dunni	occurs	breeds
	Western Red-backed Salamander	Plethodon vehiculum	occurs	breeds
	Ensatina	Ensatina eschscholtzii	occurs	breeds
	Tailed Frog	Ascaphus truei	occurs	breeds
	Great Basin Spadefoot	Scaphiopus intermontanus	occurs	breeds
	Western Toad	Bufo boreas	occurs	breeds
	Woodhouse's Toad	Bufo woodhousii	occurs	breeds
	Pacific Chorus (Tree) Frog	Pseudacris regilla	occurs	breeds
	Cascade Frog	Rana cascadae	occurs	breeds
	Columbia Spotted Frog	Rana luteiventris	occurs	breeds
	Northern Leopard Frog	Rana pipiens	occurs	breeds
	Bullfrog	Rana catesbeiana	non-native	breeds
	Total Amphibians:	17		
Birds				
	Common Loon	Gavia immer	occurs	breeds
	Pied-billed Grebe	Podilymbus podiceps	occurs	breeds
	Red-necked Grebe	Podiceps grisegena	occurs	breeds
	Eared Grebe	Podiceps nigricollis	occurs	breeds
	Western Grebe	Aechmophorus occidentalis	occurs	breeds
	Clark's Grebe	Aechmophorus clarkii	occurs	breeds
	Double-crested Cormorant	Phalacrocorax auritus	occurs	breeds
	American Bittern	Botaurus lentiginosus	occurs	breeds
	Great Blue Heron	Ardea herodias	occurs	breeds
	Great Egret	Ardea alba	occurs	breeds
	Black-crowned Night-heron	Nycticorax nycticorax	occurs	breeds
	Turkey Vulture	Cathartes aura	occurs	breeds
	Canada Goose	Branta canadensis	occurs	breeds
	Tundra Swan	Cygnus columbianus	occurs	non-breeder
	Wood Duck	Aix sponsa	occurs	breeds
	Gadwall	Anas strepera	occurs	breeds
	American Wigeon	Anas americana	occurs	breeds
	Mallard	Anas platyrhynchos	occurs	breeds
	Blue-winged Teal	Anas discors	occurs	breeds
	Cinnamon Teal	Anas cyanoptera	occurs	breeds
	Northern Shoveler	Anas clypeata	occurs	breeds

Common Name	Scientific Name	WA Occurrence	WA Breeding Status
Northern Pintail	Anas acuta	occurs	breeds
Green-winged Teal	Anas crecca	occurs	breeds
Canvasback	Aythya valisineria	occurs	breeds
Redhead	Aythya americana	occurs	breeds
Ring-necked Duck	Aythya collaris	occurs	breeds
Greater Scaup	Aythya marila	occurs	non-breeder
Harlequin Duck	Histrionicus histrionicus	occurs	breeds
Barrow's Goldeneye	Bucephala islandica	occurs	breeds
Hooded Merganser	Lophodytes cucullatus	occurs	breeds
Common Merganser	Mergus merganser	occurs	breeds
Ruddy Duck	Oxyura jamaicensis	occurs	breeds
Osprey	Pandion haliaetus	occurs	breeds
Northern Harrier	Circus cyaneus	occurs	breeds
Sharp-shinned Hawk	Accipiter striatus	occurs	breeds
 Cooper's Hawk	Accipiter cooperii	occurs	breeds
Northern Goshawk	Accipiter gentilis	occurs	breeds
Swainson's Hawk	Buteo swainsoni	occurs	breeds
Red-tailed Hawk	Buteo jamaicensis	occurs	breeds
Ferruginous Hawk	Buteo regalis	occurs	breeds
Rough-legged Hawk	Buteo lagopus	occurs	non-breeder
Golden Eagle	Aquila chrysaetos	occurs	breeds
American Kestrel	Falco sparverius	occurs	breeds
Gyrfalcon	Falco rusticolus	occurs	non-breeder
Prairie Falcon	Falco mexicanus	occurs	breeds
Chukar	Alectoris chukar	non-native	breeds
Gray Partridge	Perdix perdix	non-native	breeds
Ring-necked Pheasant	Phasianus colchicus	non-native	breeds
Ruffed Grouse	Bonasa umbellus	occurs	breeds
Sage Grouse	Centrocercus urophasianus	occurs	breeds
Spruce Grouse	Falcipennis canadensis	occurs	breeds
White-tailed Ptarmigan	Lagopus leucurus	occurs	breeds
Blue Grouse	Dendragapus obscurus	occurs	breeds
Sharp-tailed Grouse	Tympanuchus phasianellus	occurs	breeds
Wild Turkey	Meleagris gallopavo	non-native	breeds
 California Quail	Callipepla californica	non-native	breeds
Virginia Rail	Rallus limicola	occurs	breeds
Sora	Porzana carolina	occurs	breeds
American Coot	Fulica americana	occurs	breeds
Killdeer	Charadrius vociferus	occurs	breeds
Black-necked Stilt	Himantopus mexicanus	occurs	breeds
American Avocet	Recurvirostra americana	occurs	breeds
Greater Yellowlegs	Tringa melanoleuca	occurs	non-breeder
Lesser Yellowlegs	Tringa flavipes	occurs	non-breeder
 Solitary Sandpiper	Tringa solitaria	occurs	non-breeder
Spotted Sandpiper	Actitis macularia	occurs	breeds

Common Name	Scientific Name	WA	WA Breeding
		Occurrence	Status
Long-billed Curlew	Numenius americanus	occurs	breeds
Semipalmated Sandpiper	Calidris pusilla	occurs	non-breeder
Western Sandpiper	Calidris mauri	occurs	non-breeder
Least Sandpiper	Calidris minutilla	occurs	non-breeder
Baird's Sandpiper	Calidris bairdii	occurs	non-breeder
Pectoral Sandpiper	Calidris melanotos	occurs	non-breeder
Stilt Sandpiper	Calidris himantopus	occurs	non-breeder
Long-billed Dowitcher	Limnodromus scolopaceus	occurs	non-breeder
Common Snipe	Gallinago gallinago	occurs	breeds
Wilson's Phalarope	Phalaropus tricolor	occurs	breeds
Red-necked Phalarope	Phalaropus lobatus	occurs	non-breeder
Ring-billed Gull	Larus delawarensis	occurs	breeds
California Gull	Larus californicus	occurs	breeds
Herring Gull	Larus argentatus	occurs	non-breeder
Thayer's Gull	Larus thayeri	occurs	non-breeder
Glaucous Gull	Larus hyperboreus	occurs	non-breeder
Caspian Tern	Sterna caspia	occurs	breeds
Forster's Tern	Sterna forsteri	occurs	breeds
Black Tern	Chlidonias niger	occurs	breeds
Rock Dove	Columba livia	non-native	breeds
Mourning Dove	Zenaida macroura	occurs	breeds
Barn Owl	Tyto alba	occurs	breeds
Flammulated Owl	Otus flammeolus	occurs	breeds
Western Screech-owl	Otus kennicottii	occurs	breeds
Great Horned Owl	Bubo virginianus	occurs	breeds
Snowy Owl	Nyctea scandiaca	occurs	non-breeder
Northern Pygmy-owl	Glaucidium gnoma	occurs	breeds
Burrowing Owl	Athene cunicularia	occurs	breeds
Spotted Owl	Strix occidentalis	occurs	breeds
Barred Owl	Strix varia	occurs	breeds
Great Gray Owl	Strix nebulosa	occurs	breeds
Long-eared Owl	Asio otus	occurs	breeds
Short-eared Owl	Asio flammeus	occurs	breeds
Boreal Owl	Aegolius funereus	occurs	breeds
Northern Saw-whet Owl	Aegolius acadicus	occurs	breeds
Common Nighthawk	Chordeiles minor	occurs	breeds
Common Poorwill	Phalaenoptilus nuttallii	occurs	breeds
Black Swift	Cypseloides niger	occurs	breeds
Vaux's Swift	Chaetura vauxi	occurs	breeds
White-throated Swift	Aeronautes saxatalis	occurs	breeds
Black-chinned Hummingbird	Archilochus alexandri	occurs	breeds
Calliope Hummingbird	Stellula calliope	occurs	breeds
Rufous Hummingbird	Selasphorus rufus	occurs	breeds
Belted Kingfisher	Ceryle alcyon	occurs	breeds
Lewis's Woodpecker	Melanerpes lewis	occurs	breeds

Common Name	Scientific Name	WA Occurrence	WA Breeding Status
Williamson's Sapsucker	Sphyrapicus thyroideus	occurs	breeds
Red-naped Sapsucker	Sphyrapicus nuchalis	occurs	breeds
Red-breasted Sapsucker	Sphyrapicus ruber	occurs	breeds
Downy Woodpecker	Picoides pubescens	occurs	breeds
Hairy Woodpecker	Picoides villosus	occurs	breeds
White-headed Woodpecker	Picoides albolarvatus	occurs	breeds
Three-toed Woodpecker	Picoides tridactylus	occurs	breeds
Black-backed Woodpecker	Picoides arcticus	occurs	breeds
Northern Flicker	Colaptes auratus	occurs	breeds
Pileated Woodpecker	Dryocopus pileatus	occurs	breeds
Olive-sided Flycatcher	Contopus cooperi	occurs	breeds
Western Wood-pewee	Contopus sordidulus	occurs	breeds
Willow Flycatcher	Empidonax traillii	occurs	breeds
Hammond's Flycatcher	Empidonax hammondii	occurs	breeds
Gray Flycatcher	Empidonax wrightii	occurs	breeds
Dusky Flycatcher	Empidonax oberholseri	occurs	breeds
Pacific-slope Flycatcher	Empidonax difficilis	occurs	breeds
Cordilleran Flycatcher	Empidonax occidentalis	occurs	breeds
Say's Phoebe	Sayornis saya	occurs	breeds
Western Kingbird	Tyrannus verticalis	occurs	breeds
Eastern Kingbird	Tyrannus tyrannus	occurs	breeds
Loggerhead Shrike	Lanius Iudovicianus	occurs	breeds
Northern Shrike	Lanius excubitor	occurs	non-breeder
Cassin's Vireo	Vireo cassinii	occurs	breeds
Warbling Vireo	Vireo gilvus	occurs	breeds
Red-eyed Vireo	Vireo olivaceus	occurs	breeds
Gray Jay	Perisoreus canadensis	occurs	breeds
Steller's Jay	Cyanocitta stelleri	occurs	breeds
Clark's Nutcracker	Nucifraga columbiana	occurs	breeds
Black-billed Magpie	Pica pica	occurs	breeds
American Crow	Corvus brachyrhynchos	occurs	breeds
Northwestern Crow	Corvus caurinus	occurs	breeds
Common Raven	Corvus corax	occurs	breeds
Horned Lark	Eremophila alpestris	occurs	breeds
 Tree Swallow	Tachycineta bicolor	occurs	breeds
Violet-green Swallow	Tachycineta thalassina	occurs	breeds
Northern Rough-winged Swallow	Stelgidopteryx serripennis	occurs	breeds
 Bank Swallow	Riparia riparia	occurs	breeds
 Cliff Swallow	Petrochelidon pyrrhonota	occurs	breeds
Barn Swallow	Hirundo rustica	occurs	breeds
Black-capped Chickadee	Poecile atricapillus	occurs	breeds
Mountain Chickadee	Poecile gambeli	occurs	breeds
Chestnut-backed Chickadee	Poecile rufescens	occurs	breeds
Boreal Chickadee	Poecile hudsonicus	occurs	breeds
Red-breasted Nuthatch	Sitta canadensis	occurs	breeds

Common Name	Scientific Name	WA Occurrence	WA Breeding Status
White-breasted Nuthatch	Sitta carolinensis	occurs	breeds
Pygmy Nuthatch	Sitta pygmaea	occurs	breeds
Brown Creeper	Certhia americana	occurs	breeds
Rock Wren	Salpinctes obsoletus	occurs	breeds
Canyon Wren	Catherpes mexicanus	occurs	breeds
House Wren	Troglodytes aedon	occurs	breeds
Winter Wren	Troglodytes troglodytes	occurs	breeds
Marsh Wren	Cistothorus palustris	occurs	breeds
American Dipper	Cinclus mexicanus	occurs	breeds
Golden-crowned Kinglet	Regulus satrapa	occurs	breeds
Ruby-crowned Kinglet	Regulus calendula	occurs	breeds
Western Bluebird	Sialia mexicana	occurs	breeds
Mountain Bluebird	Sialia currucoides	occurs	breeds
Townsend's Solitaire	Myadestes townsendi	occurs	breeds
Veery	Catharus fuscescens	occurs	breeds
Swainson's Thrush	Catharus ustulatus	occurs	breeds
Hermit Thrush	Catharus guttatus	occurs	breeds
American Robin	Turdus migratorius	occurs	breeds
Varied Thrush	Ixoreus naevius	occurs	breeds
Gray Catbird	Dumetella carolinensis	occurs	breeds
Northern Mockingbird	Mimus polyglottos	occurs	breeds
Sage Thrasher	Oreoscoptes montanus	occurs	breeds
European Starling	Sturnus vulgaris	non-native	breeds
American Pipit	Anthus rubescens	occurs	breeds
Bohemian Waxwing	Bombycilla garrulus	occurs	non-breeder
Cedar Waxwing	Bombycilla cedrorum	occurs	breeds
Orange-crowned Warbler	Vermivora celata	occurs	breeds
Nashville Warbler	Vermivora ruficapilla	occurs	breeds
Yellow Warbler	Dendroica petechia	occurs	breeds
Yellow-rumped Warbler	Dendroica coronata	occurs	breeds
Black-throated Gray Warbler	Dendroica nigrescens	occurs	breeds
Townsend's Warbler	Dendroica townsendi	occurs	breeds
Hermit Warbler	Dendroica occidentalis	occurs	breeds
American Redstart	Setophaga ruticilla	occurs	breeds
Northern Waterthrush	Seiurus noveboracensis	occurs	breeds
Macgillivray's Warbler	Oporornis tolmiei	occurs	breeds
Common Yellowthroat	Geothlypis trichas	occurs	breeds
Wilson's Warbler	Wilsonia pusilla	occurs	breeds
Yellow-breasted Chat	Icteria virens	occurs	breeds
Western Tanager	Piranga ludoviciana	occurs	breeds
Spotted Towhee	Pipilo maculatus	occurs	breeds
American Tree Sparrow	Spizella arborea	occurs	non-breeder
Chipping Sparrow	Spizella passerina	occurs	breeds
Brewer's Sparrow	Spizella breweri	occurs	breeds
Vesper Sparrow	Pooecetes gramineus	occurs	breeds
Lark Sparrow	Chondestes grammacus	occurs	breeds

	Common Name	Scientific Name	WA	WA Breeding
			Occurrence	Status
	Black-throated Sparrow	Amphispiza bilineata	occurs	breeds
	Sage Sparrow	Amphispiza belli	occurs	breeds
	Savannah Sparrow	Passerculus sandwichensis	occurs	breeds
	Grasshopper Sparrow	Ammodramus savannarum	occurs	breeds
	Fox Sparrow	Passerella iliaca	occurs	breeds
	Song Sparrow	Melospiza melodia	occurs	breeds
	Lincoln's Sparrow	Melospiza lincolnii	occurs	breeds
	White-crowned Sparrow	Zonotrichia leucophrys	occurs	breeds
	Dark-eyed Junco	Junco hyemalis	occurs	breeds
	Lapland Longspur	Calcarius Iapponicus	occurs	non-breeder
	Snow Bunting	Plectrophenax nivalis	occurs	non-breeder
	Black-headed Grosbeak	Pheucticus melanocephalus	occurs	breeds
	Lazuli Bunting	Passerina amoena	occurs	breeds
	Bobolink	Dolichonyx oryzivorus	occurs	breeds
	Red-winged Blackbird	Agelaius phoeniceus	occurs	breeds
	Western Meadowlark	Sturnella neglecta	occurs	breeds
	Yellow-headed Blackbird	Xanthocephalus xanthocephalus	occurs	breeds
	Brewer's Blackbird	Euphagus cyanocephalus	occurs	breeds
	Brown-headed Cowbird	Molothrus ater	occurs	breeds
	Bullock's Oriole	Icterus bullockii	occurs	breeds
	Gray-crowned Rosy-Finch	Leucosticte tephrocotis	occurs	breeds
	Pine Grosbeak	Pinicola enucleator	occurs	breeds
	Purple Finch	Carpodacus purpureus	occurs	breeds
	Cassin's Finch	Carpodacus cassinii	occurs	breeds
	House Finch	Carpodacus mexicanus	occurs	breeds
	Red Crossbill	Loxia curvirostra	occurs	breeds
	White-winged Crossbill	Loxia leucoptera	occurs	breeds
	Common Redpoll	Carduelis flammea	occurs	non-breeder
	Pine Siskin	Carduelis pinus	occurs	breeds
	American Goldfinch	Carduelis tristis	occurs	breeds
	Evening Grosbeak	Coccothraustes vespertinus	occurs	breeds
	House Sparrow	Passer domesticus	non-native	breeds
	Total Birds:	234		
Mammals				
	Virginia Opossum	Didelphis virginiana	non-native	breeds
	Masked Shrew	Sorex cinereus	occurs	breeds
	Vagrant Shrew	Sorex vagrans	occurs	breeds
	Montane Shrew	Sorex monticolus	occurs	breeds
	Water Shrew	Sorex palustris	occurs	breeds
	Pacific Water Shrew	Sorex bendirii	occurs	breeds
	Trowbridge's Shrew	Sorex trowbridgii	occurs	breeds
	Merriam's Shrew	Sorex merriami	occurs	breeds
	Shrew-mole	Neurotrichus gibbsii	occurs	breeds
L				

Common Name	Scientific Name	WA Occurrence	WA Breeding Status
Coast Mole	Scapanus orarius	occurs	breeds
California Myotis	Myotis californicus	occurs	breeds
Western Small-footed Myotis	Myotis ciliolabrum	occurs	breeds
Yuma Myotis	Myotis yumanensis	occurs	breeds
Little Brown Myotis	Myotis lucifugus	occurs	breeds
Long-legged Myotis	Myotis volans	occurs	breeds
Fringed Myotis	Myotis thysanodes	occurs	breeds
Long-eared Myotis	Myotis evotis	occurs	breeds
Silver-haired Bat	Lasionycteris noctivagans	occurs	breeds
Western Pipistrelle	Pipistrellus hesperus	occurs	breeds
Big Brown Bat	Eptesicus fuscus	occurs	breeds
Hoary Bat	Lasiurus cinereus	occurs	non-breeder
Spotted Bat	Euderma maculatum	occurs	breeds
Townsend's Big-eared Bat	Corynorhinus townsendii	occurs	breeds
Pallid Bat	Antrozous pallidus	occurs	breeds
American Pika	Ochotona princeps	occurs	breeds
Pygmy Rabbit	Brachylagus idahoensis	occurs	breeds
Eastern Cottontail	Sylvilagus floridanus	non-native	breeds
Nuttall's (Mountain) Cottontail	Sylvilagus nuttallii	occurs	breeds
Snowshoe Hare	Lepus americanus	occurs	breeds
White-tailed Jackrabbit	Lepus townsendii	occurs	breeds
Black-tailed Jackrabbit	Lepus californicus	occurs	breeds
Mountain Beaver	Aplodontia rufa	occurs	breeds
Least Chipmunk	Tamias minimus	occurs	breeds
Yellow-pine Chipmunk	Tamias amoenus	occurs	breeds
Townsend's Chipmunk	Tamias townsendii	occurs	breeds
Yellow-bellied Marmot	Marmota flaviventris	occurs	breeds
Hoary Marmot	Marmota caligata	occurs	breeds
Townsend's Ground Squirrel	Spermophilus townsendii	occurs	breeds
Washington Ground Squirrel	Spermophilus washingtoni	occurs	breeds
Columbian Ground Squirrel	Spermophilus columbianus	occurs	breeds
California Ground Squirrel	Spermophilus beecheyi	occurs	breeds
Golden-mantled Ground Squirrel	Spermophilus lateralis	occurs	breeds
Cascade Golden-mantled Ground Squirrel	Spermophilus saturatus	occurs	breeds
Eastern Fox Squirrel	Sciurus niger	non-native	breeds
Western Gray Squirrel	Sciurus griseus	occurs	breeds
Red Squirrel	Tamiasciurus hudsonicus	occurs	breeds
Douglas' Squirrel	Tamiasciurus douglasii	occurs	breeds
Northern Flying Squirrel	Glaucomys sabrinus	occurs	breeds
Northern Pocket Gopher	Thomomys talpoides	occurs	breeds
Great Basin Pocket Mouse	Perognathus parvus	occurs	breeds

Common Name	Scientific Name	WA Occurrence	WA Breeding Status
American Beaver	Castor canadensis	occurs	breeds
Western Harvest Mouse	Reithrodontomys megalotis	occurs	breeds
Deer Mouse	Peromyscus maniculatus	occurs	breeds
Columbian Mouse	Peromyscus keeni	occurs	breeds
Northern Grasshopper Mouse	Onychomys leucogaster	occurs	breeds
Bushy-tailed Woodrat	Neotoma cinerea	occurs	breeds
Southern Red-backed Vole	Clethrionomys gapperi	occurs	breeds
Heather Vole	Phenacomys intermedius	occurs	breeds
Meadow Vole	Microtus pennsylvanicus	occurs	breeds
Montane Vole	Microtus montanus	occurs	breeds
Long-tailed Vole	Microtus longicaudus	occurs	breeds
Creeping Vole	Microtus oregoni	occurs	breeds
Water Vole	Microtus richardsoni	occurs	breeds
Sagebrush Vole	Lemmiscus curtatus	occurs	breeds
Muskrat	Ondatra zibethicus	occurs	breeds
Northern Bog Lemming	Synaptomys borealis	occurs	breeds
Black Rat	Rattus rattus	non-native	breeds
Norway Rat	Rattus norvegicus	non-native	breeds
House Mouse	Mus musculus	non-native	breeds
Western Jumping Mouse	Zapus princeps	occurs	breeds
Pacific Jumping Mouse	Zapus trinotatus	occurs	breeds
Common Porcupine	Erethizon dorsatum	occurs	breeds
Nutria	Myocastor coypus	non-native	breeds
Coyote	Canis latrans	occurs	breeds
Gray Wolf	Canis lupus	occurs	breeds
Red Fox	Vulpes vulpes	occurs	breeds
Black Bear	Ursus americanus	occurs	breeds
Grizzly Bear	Ursus arctos	occurs	breeds
Raccoon	Procyon lotor	occurs	breeds
American Marten	Martes americana	occurs	breeds
Fisher	Martes pennanti	occurs	breeds
Ermine	Mustela erminea	occurs	breeds
Long-tailed Weasel	Mustela frenata	occurs	breeds
Mink	Mustela vison	occurs	breeds
Wolverine	Gulo gulo	occurs	breeds
American Badger	Taxidea taxus	occurs	breeds
Striped Skunk	Mephitis mephitis	occurs	breeds
Northern River Otter	Lutra canadensis	occurs	breeds
Mountain Lion	Puma concolor	occurs	breeds
Lynx	Lynx canadensis	occurs	breeds
Bobcat	Lynx rufus	occurs	breeds
Rocky Mountain Elk	Cervus elaphus nelsoni	occurs	breeds
Mule Deer	Odocoileus hemionus	occurs	breeds
White-tailed Deer	Odocoileus virginianus	occurs	breeds
Moose	Alces alces	occurs	breeds

	Common Name	Scientific Name	WA Occurrence	WA Breeding Status
	Mountain Goat	Oreamnos americanus	occurs	breeds
	Bighorn Sheep	Ovis canadensis	reintroduced	breeds
	Total Mammals:	97		
Reptiles				
	Painted Turtle	Chrysemys picta	occurs	breeds
	Northern Alligator Lizard	Elgaria coerulea	occurs	breeds
	Southern Alligator Lizard	Elgaria multicarinata	occurs	breeds
	Short-horned Lizard	Phrynosoma douglassii	occurs	breeds
	Sagebrush Lizard	Sceloporus graciosus	occurs	breeds
	Western Fence Lizard	Sceloporus occidentalis	occurs	breeds
	Side-blotched Lizard	Uta stansburiana	occurs	breeds
	Western Skink	Eumeces skiltonianus	occurs	breeds
	Rubber Boa	Charina bottae	occurs	breeds
	Racer	Coluber constrictor	occurs	breeds
	Sharptail Snake	Contia tenuis	occurs	breeds
	Ringneck Snake	Diadophis punctatus	occurs	breeds
	Night Snake	Hypsiglena torquata	occurs	breeds
	Striped Whipsnake	Masticophis taeniatus	occurs	breeds
	Gopher Snake	Pituophis catenifer	occurs	breeds
	Western Terrestrial Garter Snake	Thamnophis elegans	occurs	breeds
	Northwestern Garter Snake	Thamnophis ordinoides	occurs	breeds
	Common Garter Snake	Thamnophis sirtalis	occurs	breeds
	Western Rattlesnake	Crotalus viridis	occurs	breeds
	Total Reptiles:	19		
	Total Species:	367		

Table 25. Threatened and endangered species of the Columbia Cascade Ecoprovince, Washington (IBIS 2003).

	Common Name	Scientific Name	State Status		Federal Status
Amphibians					
•				Candidate	
	Dunn's Salamander	Plethodon dunni	WA	Species	
				Candidate	
	Western Toad	Bufo boreas	WA	Species	
				Candidate	
	Columbia Spotted Frog	Rana luteiventris	WA	Species	
	Northern Leopard Frog	Rana pipiens	WA	Endangered	
	Total Listed Amphibians:	4			
Birds					
	Common Loon	Gavia immer	WA	Sensitive	
		Aechmophorus		Candidate	
	Western Grebe	occidentalis	WA	Species	
				Candidate	
	Northern Goshawk	Accipiter gentilis	WA	Species	
	Ferruginous Hawk	Buteo regalis	WA	Threatened	
				Candidate	
	Golden Eagle	Aquila chrysaetos	WA	Species	
		Centrocercus			Anticipated
	Sage Grouse	urophasianus	WA	Threatened	Candidate
		Tympanuchus			
	Sharp-tailed Grouse	phasianellus	WA	Threatened	
		Brachyramphus			
	Marbled Murrelet	marmoratus	WA	Threatened	Threatened
	F		14/4	Candidate	
	Flammulated Owl	Otus flammeolus	WA	Species	
	Burrowing Owl	Athono ounicularia	WA	Candidate Species	
	Burrowing Owl	Athene cunicularia		<u>'</u>	Thursday
	Spotted Owl	Strix occidentalis	WA	Endangered Candidate	Threatened
	Vaux's Swift	Chaotura vauvi	WA	Species	
	Vaux s Swiit	Chaetura vauxi	VVA	Candidate	
	Lewis's Woodpecker	Melanerpes lewis	WA	Species	
	White-headed	Melanerpes lewis	VVA	Candidate	
	Woodpecker	Picoides albolarvatus	WA	Species	
	Black-backed	. 1001000 dibolal valuo	**/ \	Candidate	1
	Woodpecker	Picoides arcticus	WA	Species	
				Candidate	
	Pileated Woodpecker	Dryocopus pileatus	WA	Species	
	·			Candidate	
	Loggerhead Shrike	Lanius Iudovicianus	WA	Species	
				Candidate	
	Horned Lark	Eremophila alpestris	WA	Species	Candidate
				Candidate	
	White-breasted Nuthatch	Sitta carolinensis	WA	Species	
		Oreoscoptes		Candidate	
	Sage Thrasher	montanus	WA	Species	
		Pooecetes		Candidate	
	Vesper Sparrow	gramineus	WA	Species	

					Federal
	Common Name	Scientific Name	Sta	te Status	Status
				Candidate	
	Sage Sparrow	Amphispiza belli	WA	Species	
	Total Listed Birds:	22			
Mammals					
				Candidate	
	Merriam's Shrew	Sorex merriami	WA	Species	
	Townsend's Big-eared	Corynorhinus		Candidate	
	Bat	townsendii	WA	Species	
		Brachylagus			
	Pygmy Rabbit	idahoensis	WA	Endangered	Endangered
				Candidate	
	White-tailed Jackrabbit	Lepus townsendii	WA	Species	
				Candidate	
	Black-tailed Jackrabbit	Lepus californicus	WA	Species	
	Washington Ground	Spermophilus		Candidate	Anticipated
	Squirrel	washingtoni	WA	Species	Candidate
	Western Gray Squirrel	Sciurus griseus	WA	Threatened	
				Candidate	
	Northern Pocket Gopher	Thomomys talpoides	WA	Species	
	Gray Wolf	Canis lupus	WA	Endangered	Endangered
	Grizzly Bear	Ursus arctos	WA	Endangered	Threatened
	Fisher	Martes pennanti	WA	Endangered	
				Candidate	
	Wolverine	Gulo gulo	WA	Species	
	Lynx	Lynx canadensis	WA	Threatened	Threatened
		Odocoileus			
	White-tailed Deer	virginianus	WA	Endangered	Endangered
	Total Listed Mammals:	14			
Reptiles					
				Candidate	
	Sharptail Snake	Contia tenuis	WA	Species	
		Masticophis		Candidate	
	Striped Whipsnake	taeniatus	WA	Species	
	Total Listed Reptiles:	2		• •	
	Total Listed Species:	42			

Table 26. Partners in Flight species of the Columbia Cascade Ecoprovince, Washington (IBIS 2003).

Common Name	Scientific Name	PIF 1998- 1999 Continental	PIF Ranking by Super Region Draft 2002	WA PIF Priority & Focal Species
Northern Harrier	Circus cyaneus			Yes
Swainson's Hawk	Buteo swainsoni		MO (Intermountain West, Prairies)	Yes
Ferruginous Hawk	Buteo regalis			Yes
Rough-legged Hawk	Buteo lagopus		PR (Arctic)	
American Kestrel	Falco sparverius			Yes
Gyrfalcon	Falco rusticolus		PR (Arctic)	
Sage Grouse	Centrocercus urophasianus		MA (Intermountain West, Prairies)	
Spruce Grouse	Falcipennis canadensis		PR (Northern Forests)	
White-tailed Ptarmigan	Lagopus leucurus		MO (Arctic)	
Blue Grouse	Dendragapus obscurus		MA (Pacific, Intermountain West)	
Sharp-tailed Grouse	Tympanuchus phasianellus		MO (Prairies)	Yes
Long-billed Curlew	Numenius americanus	Yes		
Stilt Sandpiper	Calidris himantopus	Yes		
Flammulated Owl	Otus flammeolus		MO (Pacific, Intermountain West, Southwest)	Yes
Snowy Owl	Nyctea scandiaca		PR (Arctic)	
Northern Pygmy-owl	Glaucidium gnoma		PR (Pacific)	
Burrowing Owl	Athene cunicularia			Yes
Spotted Owl	Strix occidentalis		IM (Pacific, Intermountain West, Southwest)	
Great Gray Owl	Strix nebulosa			Yes
Short-eared Owl	Asio flammeus	Yes	MA (Arctic, Northern Forests, Intermountain West, Prairies)	Yes
Common Poorwill	Phalaenoptilus nuttallii			Yes
Black Swift	Cypseloides niger	Yes	IM (Pacific, Intermountain West)	Yes
Vaux's Swift	Chaetura vauxi		,	Yes
White-throated Swift	Aeronautes saxatalis		MA (Intermountain West, Southwest)	Yes
Calliope Hummingbird	Stellula calliope		MO (Intermountain West)	Yes
Rufous Hummingbird	Selasphorus rufus	Yes	MA (Pacific, Intermountain West)	Yes
Lewis's Woodpecker	Melanerpes lewis	Yes	MO (Intermountain	Yes

Common Name	mon Name Scientific Name 1999 Super Region Continental Draft 2002		Draft 2002	WA PIF Priority & Focal Species
			West, Prairies)	
Williamson's Sapsucker	Sphyrapicus thyroideus		MO (Intermountain West)	Yes
Red-naped Sapsucker	Sphyrapicus nuchalis		MO (Intermountain West)	Yes
Red-breasted Sapsucker	Sphyrapicus ruber		MO (Pacific)	Yes
Downy Woodpecker	Picoides pubescens			Yes
White-headed Woodpecker	Picoides albolarvatus	Yes	PR (Pacific, Intermountain West)	Yes
Three-toed Woodpecker	Picoides tridactylus		PR (Northern Forests)	
Black-backed Woodpecker	Picoides arcticus		PR (Northern Forests)	Yes
Pileated Woodpecker	Dryocopus pileatus			Yes
Olive-sided Flycatcher	Contopus cooperi		MA (Pacific, Northern Forests, Intermountain West)	Yes
Western Wood- pewee	Contopus sordidulus			Yes
Willow Flycatcher	Empidonax traillii		MA (Prairies, East)	Yes
Hammond's Flycatcher	Empidonax hammondii			Yes
Gray Flycatcher	Empidonax wrightii		PR (Intermountain West)	Yes
Dusky Flycatcher	Empidonax oberholseri		MA (Intermountain West)	Yes
Pacific-slope Flycatcher	Empidonax difficilis		PR (Pacific)	Yes
Loggerhead Shrike	Lanius Iudovicianus			Yes
Northern Shrike	Lanius excubitor		PR (Northern Forests)	
Warbling Vireo	Vireo gilvus			Yes
Red-eyed Vireo	Vireo olivaceus			Yes
Gray Jay	Perisoreus canadensis		PR (Northern Forests)	
Clark's Nutcracker	Nucifraga columbiana		PR (Intermountain West)	Yes
Horned Lark	Eremophila alpestris			Yes
Bank Swallow	Riparia riparia			Yes
Chestnut-backed Chickadee	Poecile rufescens		PR (Pacific)	
Boreal Chickadee	Poecile hudsonicus		MA (Northern Forests)	
White-breasted Nuthatch	Sitta carolinensis			Yes
Brown Creeper	Certhia americana			Yes
House Wren	Troglodytes aedon			Yes

Common Name	Scientific Name	PIF 1998- 1999 Continental	PIF Ranking by Super Region Draft 2002	WA PIF Priority & Focal Species
Winter Wren	Troglodytes troglodytes			Yes
American Dipper	Cinclus mexicanus			Yes
Western Bluebird	Sialia mexicana			Yes
Mountain Bluebird	Sialia currucoides		PR (Intermountain West)	
Townsend's Solitaire	Myadestes townsendi			Yes
Veery	Catharus fuscescens			Yes
Swainson's Thrush	Catharus ustulatus			Yes
Hermit Thrush	Catharus guttatus			Yes
Varied Thrush	Ixoreus naevius			Yes
Sage Thrasher	Oreoscoptes montanus		PR (Intermountain West)	Yes
American Pipit	Anthus rubescens		PR (Arctic)	Yes
Bohemian Waxwing	Bombycilla garrulus		MA (Northern Forests)	
Orange-crowned Warbler	Vermivora celata			Yes
Nashville Warbler	Vermivora ruficapilla		PR (Northern Forests)	Yes
Yellow Warbler	Dendroica petechia			Yes
Yellow-rumped Warbler	Dendroica coronata			Yes
Black-throated Gray Warbler	Dendroica nigrescens		MO (Pacific)	Yes
Townsend's Warbler	Dendroica townsendi			Yes
Hermit Warbler	Dendroica occidentalis	Yes	MO (Pacific)	Yes
Macgillivray's Warbler	Oporornis tolmiei			Yes
Wilson's Warbler	Wilsonia pusilla			Yes
Yellow-breasted Chat	Icteria virens			Yes
Western Tanager	Piranga ludoviciana			Yes
Chipping Sparrow	Spizella passerina			Yes
Brewer's Sparrow	Spizella breweri	Yes	MA (Intermountain West)	Yes
Vesper Sparrow	Pooecetes gramineus			Yes
Lark Sparrow	Chondestes grammacus			Yes
Black-throated Sparrow	Amphispiza bilineata			Yes
Sage Sparrow	Amphispiza belli	Yes	PR (Intermountain West)	Yes
Grasshopper Sparrow	Ammodramus savannarum		MA (Prairies)	Yes
Fox Sparrow	Passerella iliaca			Yes
Lincoln's Sparrow	Melospiza lincolnii		PR (Northern Forests)	Yes
Lapland Longspur Snow Bunting	Calcarius lapponicus Plectrophenax nivalis		PR (Arctic) PR (Arctic)	
Show building	riectroprienax nivalis	<u> </u>	PR (AICIIC)	

Common Name	Scientific Name	PIF 1998- 1999 Continental	PIF Ranking by Super Region Draft 2002	WA PIF Priority & Focal Species
Black-headed Grosbeak	Pheucticus melanocephalus			Yes
Bobolink	Dolichonyx oryzivorus	Yes		
Western Meadowlark	Sturnella neglecta			Yes
Bullock's Oriole	Icterus bullockii			Yes
Pine Grosbeak	Pinicola enucleator		MO (Northern Forests)	
Purple Finch	Carpodacus purpureus			Yes
Cassin's Finch	Carpodacus cassinii		MA (Intermountain West)	
Red Crossbill	Loxia curvirostra			Yes
White-winged Crossbill	Loxia leucoptera		PR (Northern Forests)	
Total Species:	98			

Table 27. Wildlife game species of the Columbia Cascade Ecoprovince, Washington (IBIS 2003).

	Common Name	Scientific Name	WA
Amphibians			
•	Bullfrog	Rana catesbeiana	Game Species
	Total Game Amphibians:	1	
Birds			
	Canada Goose	Branta canadensis	Game Bird
	Wood Duck	Aix sponsa	Game Bird
	Gadwall	Anas strepera	Game Bird
	American Wigeon	Anas americana	Game Bird
	Mallard	Anas platyrhynchos	Game Bird
	Blue-winged Teal	Anas discors	Game Bird
	Cinnamon Teal	Anas cyanoptera	Game Bird
	Northern Shoveler	Anas clypeata	Game Bird
	Northern Pintail	Anas acuta	Game Bird
	Green-winged Teal	Anas crecca	Game Bird
	Canvasback	Aythya valisineria	Game Bird
	Redhead	Aythya americana	Game Bird
	Ring-necked Duck	Aythya collaris	Game Bird
	Greater Scaup	Aythya marila	Game Bird
	Harlequin Duck	Histrionicus histrionicus	Game Bird
	Barrow's Goldeneye	Bucephala islandica	Game Bird
	Hooded Merganser	Lophodytes cucullatus	Game Bird
	Common Merganser	Mergus merganser	Game Bird
	Ruddy Duck	Oxyura jamaicensis	Game Bird
	Chukar	Alectoris chukar	Game Bird
	Gray Partridge	Perdix perdix	Game Bird
	Ring-necked Pheasant	Phasianus colchicus	Game Bird
	Ruffed Grouse	Bonasa umbellus	Game Bird
	Spruce Grouse	Falcipennis canadensis	Game Bird
	White-tailed Ptarmigan	Lagopus leucurus	Game Bird
	Blue Grouse	Dendragapus obscurus	Game Bird
	Wild Turkey	Meleagris gallopavo	Game Bird
	California Quail	Callipepla californica	Game Bird
	American Coot	Fulica americana	Game Bird
	Common Snipe	Gallinago gallinago	Game Bird
	Mourning Dove	Zenaida macroura	Game Bird
	Total Game Birds:	31	
Mammals			
	Eastern Cottontail	Sylvilagus floridanus	Game Mammal
	Nuttall's (Mountain) Cottontail	Sylvilagus nuttallii	Game Mammal
	Snowshoe Hare	Lepus americanus	Game Mammal
	White-tailed Jackrabbit	Lepus townsendii	Game Mammal
	Black-tailed Jackrabbit	Lepus californicus	Game Mammal
	American Beaver	Castor canadensis	Game Mammal
	Muskrat	Ondatra zibethicus	Game Mammal

Common Name	Scientific Name	WA
Red Fox	Vulpes vulpes	Game Mammal
Black Bear	Ursus americanus	Game Mammal
Raccoon	Procyon lotor	Game Mammal
American Marten	Martes americana	Game Mammal
Ermine	Mustela erminea	Game Mammal
Long-tailed Weasel	Mustela frenata	Game Mammal
Mink	Mustela vison	Game Mammal
American Badger	Taxidea taxus	Game Mammal
Northern River Otter	Lutra canadensis	Game Mammal
Mountain Lion	Puma concolor	Game Mammal
Bobcat	Lynx rufus	Game Mammal
Elk	Cervus elaphus	Game Mammal
Rocky Mountain Elk	Cervus elaphus nelsoni	Game Mammal
Mule Deer	Odocoileus hemionus	Game Mammal
Black-tailed Deer (westside)	Odocoileus hemionus columbianus	Game Mammal
Moose	Alces alces	Game Mammal
Mountain Goat	Oreamnos americanus	Game Mammal
Bighorn Sheep	Ovis canadensis	Game Mammal
Total Game Mammals:	25	
Total Game Species:	57	

Table 28. Wildlife species in the Columbia Cascade Ecoprovince that eat salmonids (IBIS 2003).

	Common Name	Scientific Name	Relationship Type	Salmonid Stage
Amphibians				
-	Pacific Giant Salamander	Dicamptodon tenebrosus	Recurrent	Incubation - eggs and alevin
	Pacific Giant Salamander	Dicamptodon tenebrosus	Recurrent	Freshwater rearing - fry, fingerling, and parr
	Total Amphibians:	1		
Birds	·	1		
	Common Loon	Gavia immer	Recurrent	Freshwater rearing - fry, fingerling, and parr
	Common Loon	Gavia immer	Rare	Carcasses
	Common Loon	Gavia immer	Recurrent	Saltwater - smolts, immature adults, and adults
	Pied-billed Grebe	Podilymbus podiceps	Recurrent	Freshwater rearing - fry, fingerling, and parr
	Red-necked Grebe	Podiceps grisegena	Rare	Carcasses
	Red-necked Grebe	Podiceps grisegena	Rare	Saltwater - smolts, immature adults, and adults
	Western Grebe	Aechmophorus occidentalis	Rare	Carcasses
	Western Grebe	Aechmophorus occidentalis	Recurrent	Freshwater rearing - fry, fingerling, and parr
	Western Grebe	Aechmophorus occidentalis	Recurrent	Saltwater - smolts, immature adults, and adults
	Clark's Grebe	Aechmophorus clarkii	Recurrent	Saltwater - smolts, immature adults, and adults
	Double-crested Cormorant	Phalacrocorax auritus	Recurrent	Freshwater rearing - fry, fingerling, and parr
	Double-crested Cormorant	Phalacrocorax auritus	Recurrent	Saltwater - smolts, immature adults, and adults
	Great Blue Heron	Ardea herodias	Recurrent	Freshwater rearing - fry, fingerling, and parr
	Great Blue Heron	Ardea herodias	Recurrent	Saltwater - smolts, immature adults, and adults
	Great Egret	Ardea alba	Rare	Freshwater rearing - fry, fingerling, and parr
	Great Egret	Ardea alba	Rare	Saltwater - smolts, immature adults, and adults
	Black-crowned Night- heron	Nycticorax nycticorax	Recurrent	Freshwater rearing - fry, fingerling, and parr

Common Name	Scientific Name	Relationship Type	Salmonid Stage
Black-crowned Night- heron	Nycticorax nycticorax	Recurrent	Saltwater - smolts, immature adults, and adults
Turkey Vulture	Cathartes aura	Recurrent	Carcasses
Mallard	Anas platyrhynchos	Rare	Incubation - eggs and alevin
Mallard	Anas platyrhynchos	Rare	Carcasses
Green-winged Teal	Anas crecca	Rare	Incubation - eggs and alevin
Canvasback	Aythya valisineria	Rare	Carcasses
Greater Scaup	Aythya marila	Rare	Incubation - eggs and alevin
Greater Scaup	Aythya marila	Rare	Carcasses
Harlequin Duck	Histrionicus histrionicus	Strong, consistent	Saltwater - smolts, immature adults, and adults
Harlequin Duck	Histrionicus histrionicus	Strong, consistent	Incubation - eggs and alevin
Harlequin Duck	Histrionicus histrionicus	Indirect	Carcasses
Barrow's Goldeneye	Bucephala islandica	Recurrent	Carcasses
Barrow's Goldeneye	Bucephala islandica	Recurrent	Incubation - eggs and alevin
Barrow's Goldeneye	Bucephala islandica	Rare	Saltwater - smolts, immature adults, and adults
Barrow's Goldeneye	Bucephala islandica	Recurrent	Freshwater rearing - fry, fingerling, and parr
Hooded Merganser	Lophodytes cucullatus	Rare	Freshwater rearing - fry, fingerling, and parr
Hooded Merganser	Lophodytes cucullatus	Rare	Carcasses
Hooded Merganser	Lophodytes cucullatus	Rare	Incubation - eggs and alevin
Common Merganser	Mergus merganser	Recurrent	Carcasses
Common Merganser	Mergus merganser	Strong, consistent	Incubation - eggs and alevin
Common Merganser	Mergus merganser	Strong, consistent	Freshwater rearing - fry, fingerling, and parr
Common Merganser	Mergus merganser	Strong, consistent	Saltwater - smolts, immature adults, and adults
Osprey	Pandion haliaetus	Strong, consistent	Freshwater rearing - fry, fingerling, and parr
Osprey	Pandion haliaetus	Strong, consistent	Spawning - freshwater
Osprey	Pandion haliaetus	Strong, consistent	Saltwater - smolts, immature adults, and adults
Red-tailed Hawk	Buteo jamaicensis	Rare	Carcasses
Golden Eagle	Aquila chrysaetos	Recurrent	Spawning - freshwater

Common	Scientific	Relationship	Salmonid
Name	Name	Type	Stage
Golden Eagle	Aquila chrysaetos	Recurrent	Carcasses Freshwater rearing -
Gyrfalcon	Falco rusticolus	Indirect	fry, fingerling, and parr
Gyrfalcon	Falco rusticolus	Indirect	Carcasses
Gyrfalcon	Falco rusticolus	Indirect	Saltwater - smolts, immature adults, and adults
Killdeer	Charadrius vociferus	Indirect	Carcasses
Greater Yellowlegs	Tringa melanoleuca	Rare	Incubation - eggs and alevin
Spotted Sandpiper	Actitis macularia	Indirect	Carcasses
Ring-billed Gull	Larus delawarensis	Recurrent	Carcasses
Ring-billed Gull	Larus delawarensis	Recurrent	Saltwater - smolts, immature adults, and adults
Ring-billed Gull	Larus delawarensis	Recurrent	Freshwater rearing - fry, fingerling, and parr
California Gull	Larus californicus	Recurrent	Carcasses
California Gull	Larus californicus	Recurrent	Saltwater - smolts, immature adults, and adults
Herring Gull	Larus argentatus	Recurrent	Freshwater rearing - fry, fingerling, and parr
Herring Gull	Larus argentatus	Recurrent	Saltwater - smolts, immature adults, and adults
Herring Gull	Larus argentatus	Recurrent	Carcasses
Thayer's Gull	Larus thayeri	Recurrent	Saltwater - smolts, immature adults, and adults
Glaucous Gull	Larus hyperboreus	Recurrent	Saltwater - smolts, immature adults, and adults
Glaucous Gull	Larus hyperboreus	Recurrent	Carcasses
Caspian Tern	Sterna caspia	Strong, consistent	Freshwater rearing - fry, fingerling, and parr
Caspian Tern	Sterna caspia	Strong, consistent	Saltwater - smolts, immature adults, and adults
Forster's Tern	Sterna forsteri	Recurrent	Saltwater - smolts, immature adults, and adults
Forster's Tern	Sterna forsteri	Recurrent	Freshwater rearing - fry, fingerling, and parr
Marbled Murrelet	Brachyramphus marmoratus	Recurrent	Freshwater rearing - fry, fingerling, and parr
Marbled Murrelet	Brachyramphus marmoratus	Recurrent	Saltwater - smolts, immature adults, and adults

Common Name	Scientific Name	Relationship Type	Salmonid Stage
Snowy Owl	Nyctea scandiaca	Indirect	Freshwater rearing - fry, fingerling, and parr
Belted Kingfisher	Ceryle alcyon	Recurrent	Spawning - freshwater
Belted Kingfisher	Ceryle alcyon	Recurrent	Freshwater rearing - fry, fingerling, and parr
Belted Kingfisher	Ceryle alcyon	Recurrent	Saltwater - smolts, immature adults, and adults
Willow Flycatcher	Empidonax traillii	Indirect	Carcasses
Gray Jay	Perisoreus canadensis	Rare	Carcasses
Steller's Jay	Cyanocitta stelleri	Recurrent	Carcasses
Black-billed Magpie	Pica pica	Recurrent	Freshwater rearing - fry, fingerling, and parr
Black-billed Magpie	Pica pica	Recurrent	Carcasses
American Crow	Corvus brachyrhynchos	Recurrent	Carcasses
American Crow	Corvus brachyrhynchos	Recurrent	Freshwater rearing - fry, fingerling, and parr
Northwestern Crow	Corvus caurinus	Recurrent	Saltwater - smolts, immature adults, and adults
Northwestern Crow	Corvus caurinus	Recurrent	Carcasses
Northwestern Crow	Corvus caurinus	Recurrent	Freshwater rearing - fry, fingerling, and parr
Common Raven	Corvus corax	Recurrent	Carcasses
Common Raven	Corvus corax	Recurrent	Freshwater rearing - fry, fingerling, and parr
Common Raven	Corvus corax	Recurrent	Spawning - freshwater
Tree Swallow	Tachycineta bicolor	Indirect	Carcasses
Violet-green Swallow	Tachycineta thalassina	Indirect	Carcasses
Northern Rough- winged Swallow	Stelgidopteryx serripennis	Indirect	Carcasses
Bank Swallow	Riparia riparia	Indirect	Carcasses
Cliff Swallow	Petrochelidon pyrrhonota	Indirect	Carcasses
Barn Swallow	Hirundo rustica	Indirect	Carcasses
Winter Wren	Troglodytes troglodytes	Rare	Carcasses
American Dipper	Cinclus mexicanus	Recurrent	Incubation - eggs and alevin
American Dipper	Cinclus mexicanus	Recurrent	Freshwater rearing - fry, fingerling, and parr
American Dipper	Cinclus mexicanus	Recurrent	Carcasses
American Dipper	Cinclus mexicanus	Indirect	Carcasses
American Robin	Turdus migratorius	Rare	Incubation - eggs and alevin
Varied Thrush	lxoreus naevius	Rare	Incubation - eggs and alevin

	Common	Scientific	Relationship	Salmonid
	Name	Name	Туре	Stage
	Varied Thrush	Ixoreus naevius	Rare	Carcasses
	Spotted Towhee	Pipilo maculatus	Rare	Carcasses
	Song Sparrow	Melospiza melodia	Rare	Carcasses
	Total Birds:	54		
Mammals				
	Virginia Opossum	Didelphis virginiana	Recurrent	Carcasses
	Masked Shrew	Sorex cinereus	Rare	Carcasses
	Masked Shrew	Sorex cinereus	Indirect	Carcasses
	Vagrant Shrew	Sorex vagrans	Indirect	Carcasses
	Vagrant Shrew	Sorex vagrans	Rare	Carcasses
	Montane Shrew	Sorex monticolus	Rare	Carcasses
	Montane Shrew	Sorex monticolus	Indirect	Carcasses
	Water Shrew	Sorex palustris	Recurrent	Carcasses
	Water Shrew	Sorex palustris	Recurrent	Incubation - eggs and alevin
	Water Shrew	Sorex palustris	Recurrent	Freshwater rearing - fry, fingerling, and parr
	Water Shrew	Sorex palustris	Indirect	Carcasses
	Pacific Water Shrew	Sorex bendirii	Indirect	Carcasses
	Pacific Water Shrew	Sorex bendirii	Rare	Carcasses
	Trowbridge's Shrew	Sorex trowbridgii	Indirect	Carcasses
	Trowbridge's Shrew	Sorex trowbridgii	Rare	Carcasses
	Douglas' Squirrel	Tamiasciurus douglasii	Rare	Carcasses
	Northern Flying Squirrel	Glaucomys sabrinus	Rare	Carcasses
	Deer Mouse	Peromyscus maniculatus	Rare	Carcasses
	Coyote	Canis latrans	Recurrent	Carcasses
	Gray Wolf	Canis lupus	Recurrent	Spawning - freshwater
	Gray Wolf	Canis lupus	Recurrent	Carcasses
	Red Fox	Vulpes vulpes	Rare	Carcasses
	Black Bear	Ursus americanus	Strong, consistent	Carcasses
	Black Bear	Ursus americanus	Strong, consistent	Spawning - freshwater
	Grizzly Bear	Ursus arctos	Strong, consistent	Spawning - freshwater
	Grizzly Bear	Ursus arctos	Strong, consistent	Carcasses
	Raccoon	Procyon lotor	Recurrent	Carcasses
	Raccoon	Procyon lotor	Recurrent	Freshwater rearing - fry, fingerling, and parr
	American Marten	Martes americana	Rare	Carcasses
	Fisher	Martes pennanti	Rare	Carcasses
	Long-tailed Weasel	Mustela frenata	Rare	Carcasses
	Mink	Mustela vison	Recurrent	Spawning - freshwater
	Mink	Mustela vison	Recurrent	Freshwater rearing - fry, fingerling, and parr

	Common	Scientific		Relationship	Salmonid
	Name		Name	Type	Stage
	Mink	Mustela vison		Recurrent	Carcasses
	Wolverine	Gulo	gulo	Rare	Carcasses
	Striped Skunk	Mepl	nitis mephitis	Rare	Carcasses
	Northern River Otter	Lutra	canadensis	Strong, consistent	Carcasses
	Northern River Otter	Lutra	canadensis	Strong, consistent	Freshwater rearing - fry, fingerling, and parr
	Northern River Otter	Lutra canadensis		Strong, consistent	Spawning - freshwater
	Mountain Lion	Puma	a concolor	Rare	Spawning - freshwater
	Bobcat	Lynx	rufus	Recurrent	Spawning - freshwater
	Bobcat	Lynx	rufus	Recurrent	Carcasses
	Total Mammals:	25			
Reptiles					
	Western Terrestrial Garter Snake	Thamnophis elegans		Rare	Freshwater rearing - fry, fingerling, and parr
	Common Garter Snake	Thamnophis sirtalis		Rare	Freshwater rearing - fry, fingerling, and parr
	Total Reptiles:	2			
	Total Species:	82			

Table 29. Wildlife species occurrence in ponderosa pine habitat in the Columbia Cascade Ecoprovince, Washington (IBIS 2003).

Entiat	Lake Chelan	Wenatchee	Methow	Okanogan	Columbia Upper Middle	Crab
American	American	American	American	American	American	American
Badger	Badger	Badger	Badger	Badger	Badger	Badger
American	American	American	American	American	American	American
Beaver	Beaver	Beaver	Beaver	Beaver	Beaver	Beaver
American Crow	American Crow	American Crow	American Crow	American Crow	American Crow	American Crow
American	American	American	American	American	American	American
Goldfinch	Goldfinch	Goldfinch	Goldfinch	Goldfinch	Goldfinch	Goldfinch
American	American	American	American	American	American	American
Kestrel	Kestrel	Kestrel	Kestrel	Kestrel	Kestrel	Kestrel
American	American	American	American	American	American	American
Marten	Marten	Marten	Marten	Marten	Marten	Robin
American	American	American	American	American	American	Bank
Robin	Robin	Robin	Robin	Robin	Robin	Swallow
Bank	Bank	Bank	Bank	Bank	Bank	D O II.
Swallow	Swallow	Swallow	Swallow	Swallow	Swallow	Barn Swallow
Barn Swallow	Barred Owl					
Barred Owl	Big Brown Bat					
Big Brown	Dat					
Bat	Bat	Bat	Bat	Bat	Bat	Black Bear
Bat	Bat	Dut	Dut	Bat	Dut	Black-backed
Black Bear	Woodpecker					
						Black-billed
Black Swift	Magpie					
Black-backed	Black-backed	Black-backed	Black-backed	Black-backed	Black-backed	Black-capped
Woodpecker	Woodpecker	Woodpecker	Woodpecker	Woodpecker	Woodpecker	Chickadee
Disable Bills at	Dia ala billa d	Disale billed	Dia ala billa d	Dia ala billa d	Disable billiand	Black-
Black-billed	Black-billed	Black-billed	Black-billed	Black-billed	Black-billed	chinned
Magpie Black-capped	Magpie Black-capped	Magpie Black-capped	Magpie Black-capped	Magpie Black-capped	Magpie Black-capped	Hummingbird Black-headed
Chickadee	Chickadee	Chickadee	Chickadee	Chickadee	Chickadee	Grosbeak
Black-	Black-	Black-	Black-	Black-	Black-	Crosscan
chinned	chinned	chinned	chinned	chinned	chinned	
Hummingbird	Hummingbird	Hummingbird	Hummingbird	Hummingbird	Hummingbird	Blue Grouse
Black-	Black-	Black-		_	_	
headed	headed	headed	Black-headed	Black-headed	Black-headed	
Grosbeak	Grosbeak	Grosbeak	Grosbeak	Grosbeak	Grosbeak	Bobcat
Black-	Black-	Black-	Black-			
throated	throated	throated	throated Gray	DI CONTRA	Black-tailed	Brewer's
Gray Warbler	Gray Warbler	Gray Warbler	Warbler	Blue Grouse	Deer	Blackbird
					Black-	Prower's
Blue Grouse	Blue Grouse	Blue Grouse	Blue Grouse	Bobcat	throated Gray Warbler	Brewer's Sparrow
blue Glouse	Blue Glouse	Blue Glouse	Blue Glouse	Brewer's	vvarbiei	Brown
Bobcat	Bobcat	Bobcat	Bobcat	Blackbird	Blue Grouse	Creeper
						Brown-
Brewer's	Brewer's	Brewer's	Brewer's	Brewer's		headed
Blackbird	Blackbird	Blackbird	Blackbird	Sparrow	Bobcat	Cowbird
Brewer's	Brewer's	Brewer's	Brewer's	Brown	Brewer's	
Sparrow	Sparrow	Sparrow	Sparrow	Creeper	Blackbird	Bullfrog
				Brown-		
Brown	Brown	Brown	Brown	headed	Brewer's	Bushy-tailed
Creeper	Creeper	Creeper	Creeper	Cowbird	Sparrow	Woodrat

Entiat	Lake Chelan	Wenatchee	Methow	Okanogan	Columbia Upper Middle	Crab
Brown-	Brown-	Brown-	Brown-			California
headed	headed	headed	headed		Brown	Ground
Cowbird	Cowbird	Cowbird	Cowbird	Bullfrog	Creeper	Squirrel
					Brown-	
D 114	D 116	5 "6	5 "6	Bushy-tailed	headed	California
Bullfrog	Bullfrog	Bullfrog	Bullfrog	Woodrat	Cowbird	Myotis
Bushy-tailed	Bushy-tailed	Bushy-tailed	Bushy-tailed	California	D. Ilfaa a	California
Woodrat	Woodrat	Woodrat California	Woodrat	Myotis	Bullfrog	Quail
California	California	Ground	California	California	Bushy-tailed	Calliope
Myotis	Myotis	Squirrel	Myotis	Quail	Woodrat	Hummingbird
iviyotis	IVIYOUS	Squirei	IVIYOUS	Quali	California	Tidilililigolid
California	California	California	California	Calliope	Ground	
Quail	Quail	Myotis	Quail	Hummingbird	Squirrel	Canyon Wren
Calliope	Calliope	California	Calliope	riaminingona	California	Cassin's
Hummingbird	Hummingbird	Quail	Hummingbird	Canyon Wren	Myotis	Finch
				Cascade	yeae	
				Golden-		
				mantled		
Canyon	Canyon	Calliope		Ground	California	Cassin's
Wren	Wren	Hummingbird	Canyon Wren	Squirrel	Quail	Vireo
Cascade	Cascade		Cascade			
Golden-	Golden-		Golden-			
mantled	mantled	_	mantled			
Ground	Ground	Canyon	Ground	Cassin's	Calliope	Cedar
Squirrel	Squirrel	Wren Cascade	Squirrel	Finch	Hummingbird	Waxwing
Cassin's Finch	Cassin's Finch	Golden- mantled Ground Squirrel	Cassin's Finch	Cassin's Vireo	Canyon Wren	Chipping Sparrow
Cassin's Vireo	Cassin's Vireo	Cassin's	Cassin's Vireo	Cedar Waxwing	Cascade Golden- mantled Ground Squirrel	Clark's Nutcracker
Cedar	Cedar	Cassin's	Cedar	Chipping	Cassin's	
Waxwing	Waxwing	Vireo	Waxwing	Sparrow	Finch	Cliff Swallow
Chipping	Chipping	Cedar	Chipping	Clark's	Cassin's	
Sparrow	Sparrow	Waxwing	Sparrow	Nutcracker	Vireo	Coast Mole
Clark's	Clark's	Chipping	Clark's		Cedar	Columbia
Nutcracker	Nutcracker	Sparrow	Nutcracker	Cliff Swallow	Waxwing	Spotted Frog
Cliff Swallow	Cliff Swallow	Clark's Nutcracker	Cliff Swallow	Coast Mole	Chipping Sparrow	Columbian Ground Squirrel
Coast Mole	Coast Mole	Cliff Swallow	Coast Mole	Columbia Spotted Frog	Clark's Nutcracker	Common Garter Snake
				Columbian		
Columbia	Columbia		Columbia	Ground	- ·	Common
Spotted Frog	Spotted Frog	Coast Mole	Spotted Frog	Squirrel	Cliff Swallow	Nighthawk
Columbian	Columbian	0.1	Columbian			
Ground	Ground	Columbia	Ground	Common	0	Common
Squirrel	Squirrel	Spotted Frog	Squirrel	Garter Snake	Coast Mole	Poorwill
Common Garter Snake	Common Garter Snake	Columbian Ground Squirrel	Common Garter Snake	Common Nighthawk	Columbia Spotted Frog	Common Porcupine
Common	Common	Common	Common	Common	Columbian	Common
Nighthawk	Nighthawk	Garter Snake	Nighthawk	Poorwill	Ground	Raven

Entiat	Lake Chelan	Wenatchee	Methow	Okanogan	Columbia Upper Middle	Crab
					Squirrel	
Common	Common	Common	Common	Common	Common	Cooper's
Poorwill	Poorwill	Nighthawk	Poorwill	Porcupine	Garter Snake	Hawk
Common	Common	Common	Common	Common	Common	_
Porcupine	Porcupine	Poorwill	Porcupine	Raven	Nighthawk	Coyote
Common	Common	Common	Common	Cooper's	Common	Dark-eyed
Raven	Raven	Porcupine	Raven	Hawk	Poorwill	Junco
Cooper's Hawk	Cooper's Hawk	Common Raven	Cooper's Hawk	Coyote	Common Porcupine	Deer Mouse
Coyote	Coyote	Cooper's Hawk	Coyote	Dark-eyed Junco	Common Raven	Douglas' Squirrel
Dark-eyed	Dark-eyed		Dark-eyed		Cooper's	Downy
Junco	Junco [*]	Coyote	Junco	Deer Mouse	Hawk	Woodpecker
Deer Mouse	Deer Mouse	Dark-eyed Junco	Deer Mouse	Downy Woodpecker	Coyote	Dusky Flycatcher
Douglas'	Douglas'		Douglas'	Dusky	Dark-eyed	Eastern
Squirrel	Squirrel	Deer Mouse	Squirrel	Flycatcher	Junco	Kingbird
Downy	Downy	Douglas'	Downy	Eastern		
Woodpecker	Woodpecker	Squirrel	Woodpecker	Kingbird	Deer Mouse	Ermine
Dusky	Dusky	Downy	Dusky		Douglas'	European
Flycatcher	Flycatcher	Woodpecker	Flycatcher	Ermine	Squirrel	Starling
Eastern	Eastern	Dusky	Eastern	European	Downy	Evening
Kingbird	Kingbird	Flycatcher	Kingbird	Starling	Woodpecker	Grosbeak
		Eastern		Evening	Dusky	Flammulated
Ermine	Ermine	Kingbird	Ermine	Grosbeak	Flycatcher	Owl
European	European		European		Eastern	
Starling	Starling	Ensatina	Starling	Fisher	Kingbird	Fox Sparrow
Evening	Evening		Evening	Flammulated		Fringed
Grosbeak	Grosbeak	Ermine	Grosbeak	Owl	Ensatina	Myotis
		European				
Fisher	Fisher	Starling	Fisher	Fox Sparrow	Ermine	Golden Eagle
	_, ,,,		_, ,,,		_	Golden-
Flammulated	Flammulated	Evening	Flammulated	Fringed	European	crowned
Owl	Owl	Grosbeak	Owl	Myotis	Starling	Kinglet
Fox Sparrow	Fox Sparrow	Fisher	Fox Sparrow	Golden Eagle	Evening Grosbeak	Golden- mantled Ground Squirrel
				Golden-		
Fringed	Fringed	Flammulated	Fringed	crowned		Gopher
Myotis	Myotis	Owl	Myotis	Kinglet	Fisher	Snake
				Golden- mantled Ground	Flammulated	Gray
Golden Eagle	Golden Eagle	Fox Sparrow	Golden Eagle	Squirrel	Owl	Flycatcher
Golden-	Golden-	. on opanow	Golden-		J	. 1300101
crowned	crowned	Fringed	crowned	Gopher		
Kinglet	Kinglet	Myotis	Kinglet	Snake	Fox Sparrow	Gray Jay
J	Golden-	, , , , ,	Golden-			· - J J
	mantled		mantled			
Gopher	Ground		Ground	Gray	Fringed	Great Basin
Snake	Squirrel	Golden Eagle	Squirrel	Flycatcher	Myotis	Spadefoot
	•	Golden-	•	-	-	
Gray	Gopher	crowned	Gopher			Great Horned
Flycatcher	Snake	Kinglet	Snake	Gray Jay	Golden Eagle	Owl
Gray Jay	Gray Flycatcher	Gopher Snake	Gray Flycatcher	Gray Wolf	Golden- crowned Kinglet	Hairy Woodpecker

Entiat	Lake Chelan	Wenatchee	Methow	Okanogan	Columbia Upper Middle	Crab
					Golden-	
		Gray		Great Basin	mantled Ground	Hammond's
Gray Wolf	Gray Jay	Flycatcher	Gray Jay	Spadefoot	Squirrel	Flycatcher
Great Basin		,		Great Gray	Gopher	Hermit
Spadefoot	Gray Wolf	Gray Jay	Gray Wolf	Owl	Snake	Thrush
Great Horned	Great Basin		Great Basin	Great Horned	Gray	
Owl	Spadefoot	Gray Wolf	Spadefoot	Owl	Flycatcher	Hoary Bat
Grizzly Bear	Great Gray Owl	Great Basin Spadefoot	Great Gray Owl	Grizzly Bear	Gray Jay	House Finch
Hairy	Great Horned	Great Horned	Great Horned	Hairy		
Woodpecker	Owl	Owl	Owl	Woodpecker	Gray Wolf	House Wren
Hammond's	Grizzly Boor	Grizzly Boor	Grizzly Bear	Hammond's Flycatcher	Great Basin Spadefoot	Killdeer
Flycatcher Hermit	Grizzly Bear Hairy	Grizzly Bear Hairy	Hairy	Hermit	Great Gray	Killueel
Thrush	Woodpecker	Woodpecker	Woodpecker	Thrush	Owl	Lark Sparrow
THIGON	Hammond's	Hammond's	Hammond's	1111 4011	Great Horned	Lazuli
Hoary Bat	Flycatcher	Flycatcher	Flycatcher	Hoary Bat	Owl	Bunting
	Hermit	Hermit	Hermit	_		Least
House Finch	Thrush	Thrush	Thrush	House Finch	Grizzly Bear	Chipmunk
					Hairy	Lewis's
House Wren	Hoary Bat	Hoary Bat	Hoary Bat	House Wren	Woodpecker	Woodpecker
IX:III-II	Usus Sinch	Harra Finals	Usus Sinch	IZ:II-I	Hammond's	Little Brown
Killdeer	House Finch	House Finch	House Finch	Killdeer	Flycatcher Hermit	Myotis
Lark Sparrow	House Wren	House Wren	House Wren	Lark Sparrow	Thrush	Long-eared Myotis
Lazuli	TIOUSE WICH	TIOUSE VIICH	TIOUSE WICH	Lazuli	THIGOTI	Long-eared
Bunting	Killdeer	Killdeer	Killdeer	Bunting	Hoary Bat	Owl
Least				Least	,	Long-legged
Chipmunk	Lark Sparrow	Lark Sparrow	Lark Sparrow	Chipmunk	House Finch	Myotis
Lewis's	Lazuli	Lazuli	Lazuli	Lewis's		Long-tailed
Woodpecker	Bunting	Bunting	Bunting	Woodpecker	House Wren	Vole
Little Brown	Least	Least	Least	Little Brown	Killdeer	Long-tailed Weasel
Myotis Long-eared	Chipmunk Lewis's	Chipmunk Lewis's	Chipmunk Lewis's	Myotis Long-eared	Kiliueei	Long-toed
Myotis	Woodpecker	Woodpecker	Woodpecker	Myotis	Lark Sparrow	Salamander
Long-eared	Little Brown	Little Brown	Little Brown	Long-eared	Lazuli	Macgillivray's
Owl	Myotis	Myotis	Myotis	Owl	Bunting	Warbler
Long-legged	Long-eared	Long-eared	Long-eared	Long-legged	Least	Masked
Myotis	Myotis	Myotis	Myotis	Myotis	Chipmunk	Shrew
Long-tailed	Long-eared	Long-eared	Long-eared	Long-tailed	Lewis's	N.41 . 1
Vole Long-tailed	Owl	Owl	Owl	Vole	Woodpecker Little Brown	Mink
Weasel	Long-legged Myotis	Long-legged Myotis	Long-legged Myotis	Long-tailed Weasel	Little Brown Myotis	Montane Vole
Long-toed	Long-tailed	Long-tailed	Long-tailed	Long-toed	Long-eared	Mountain
Salamander	Vole	Vole	Vole	Salamander	Myotis	Bluebird
Macgillivray's	Long-tailed	Long-tailed	Long-tailed	Macgillivray's	Long-eared	Mountain
Warbler	Weasel	Weasel	Weasel	Warbler	Owl	Chickadee
Masked	Long-toed	Long-toed	Long-toed	Masked	Long-legged	Mountain
Shrew	Salamander	Salamander	Salamander	Shrew	Myotis	Lion
Mink	Macgillivray's Warbler	Macgillivray's	Macgillivray's Warbler	Mink	Long-tailed Vole	Mourning Dove
Montane	Masked	Warbler Masked	Masked	Montane	Long-tailed	Dove
Vole	Shrew	Shrew	Shrew	Vole	Weasel	Mule Deer
Mountain	33	33	33	Mountain	Long-toed	Nashville
Bluebird	Mink	Mink	Mink	Bluebird	Salamander	Warbler
Mountain	Montane	Montane	Montane	Mountain	Macgillivray's	
Chickadee	Vole	Vole	Vole	Chickadee	Warbler	Night Snake

Entiat	Lake Chelan	Wenatchee	Methow	Okanogan	Columbia Upper Middle	Crab
						Northern
Mountain	Mountain	Mountain	Mountain Bluebird	Mountain	Masked	Alligator
Lion Mourning	Bluebird Mountain	Bluebird Mountain	Mountain	Lion Mourning	Shrew	Lizard Northern
Dove	Chickadee	Chickadee	Chickadee	Dove	Mink	Flicker
Dove	Chickagee	Chickagee	Chickagee	Dove	IVIIIIK	Northern
	Mountain	Mountain	Mountain		Montane	Flying
Mule Deer	Lion	Lion	Lion	Mule Deer	Vole	Squirrel
Nashville	Mourning	Mourning	Mourning	Nashville	Mountain	Northern
Warbler	Dove	Dove	Dove	Warbler	Bluebird	Goshawk
						Northern
					Mountain	Pocket
Night Snake	Mule Deer	Mule Deer	Mule Deer	Night Snake	Chickadee	Gopher
Northern				Northern		,
Alligator	Nashville	Nashville	Nashville	Alligator	Mountain	Northern
Lizard	Warbler	Warbler	Warbler	Lizard	Lion	Pygmy-owl
						Northern
						Rough-
Northern				Northern	Mourning	winged
Flicker	Night Snake	Night Snake	Night Snake	Flicker	Dove	Swallow
Northern	Northern	Northern	Northern	Northern		Northern
Flying	Alligator	Alligator	Alligator	Flying	Nashville	Saw-whet
Squirrel	Lizard	Lizard	Lizard	Squirrel	Warbler	Owl
Northern	Northern	Northern	Northern	Northern		Olive-sided
Goshawk	Flicker	Flicker	Flicker	Goshawk	Night Snake	Flycatcher
Northern	Northern	Northern	Northern	Northern	Northern	Orange-
Pocket	Flying	Flying	Flying	Pocket	Alligator	crowned
Gopher	Squirrel	Squirrel	Squirrel	Gopher	Lizard	Warbler
Northern	Northern	Northern	Northern	Northern	Northern	000000
Pygmy-owl Northern	Goshawk	Goshawk	Goshawk	Pygmy-owl Northern	Flicker	Osprey
	Northern	Northern	Northern		Northern	Pacific
Rough- winged	Pocket	Pocket	Pocket	Rough- winged	Flying	Chorus
Swallow	Gopher	Gopher	Gopher	Swallow	Squirrel	(Tree) Frog
Northern	Gopfiel	Gopriei	Gopfiel	Northern	Squiirei	(1166)110g
Saw-whet	Northern	Northern	Northern	Saw-whet	Northern	Painted
Owl	Pygmy-owl	Pygmy-owl	Pygmy-owl	Owl	Goshawk	Turtle
OWI	Northern	Northern	Northern	OWI	Cooriavik	Turtio
	Rough-	Rough-	Rough-		Northern	
Olive-sided	winged	winged	winged	Olive-sided	Pocket	
Flycatcher	Swallow	Swallow	Swallow	Flycatcher	Gopher	Pallid Bat
Orange-	Northern	Northern	Northern	Orange-	'	
crowned	Saw-whet	Saw-whet	Saw-whet	crowned	Northern	Pileated
Warbler	Owl	Owl	Owl	Warbler	Pygmy-owl	Woodpecker
					Northern	
					Rough-	
	Olive-sided	Northwestern	Olive-sided		winged	
Osprey	Flycatcher	Garter Snake	Flycatcher	Osprey	Swallow	Pine Siskin
Pacific	Orange-	O II	Orange-	Pacific	Northern	5
Chorus	crowned	Olive-sided	crowned	Chorus	Saw-whet	Prairie
(Tree) Frog	Warbler	Flycatcher	Warbler	(Tree) Frog	Owl	Falcon
Pacific		Orange-		Pacific	Namtherine	Disease
Jumping	0000000	crowned	00000000	Jumping	Northwestern	Pygmy
Mouse	Osprey	Warbler	Osprey	Mouse	Garter Snake	Nuthatch
Deinte -	Pacific		Pacific	Deinte -	المانية والمانية	Discourses
Painted	Chorus	Conroy	Chorus	Painted	Olive-sided	Pygmy
Turtle	(Tree) Frog	Osprey	(Tree) Frog	Turtle	Flycatcher	Shrew
Pallid Bat	Pacific	Pacific	Pacific	Pallid Bat	Orange-	Racer

Entiat	Lake Chelan	Wenatchee	Methow	Okanogan	Columbia Upper Middle	Crab
	Jumping Mouse	Chorus (Tree) Frog	Jumping Mouse		crowned Warbler	
Pileated Woodpecker	Painted Turtle	Pacific Jumping Mouse	Painted Turtle	Pileated Woodpecker	Osprey	Red Crossbill
		Painted			Pacific Chorus	
Pine Siskin	Pallid Bat	Turtle	Pallid Bat	Pine Siskin	(Tree) Frog Pacific	Red fox
Prairie Falcon	Pileated Woodpecker	Pallid Bat	Pileated Woodpecker	Prairie Falcon	Jumping Mouse	Red Squirrel
Pygmy		Pileated		Pygmy	Painted	Red-breasted
Nuthatch	Pine Siskin	Woodpecker	Pine Siskin	Nuthatch	Turtle	Nuthatch
Racer	Prairie Falcon	Pine Siskin	Prairie Falcon	Racer	Pallid Bat	Red-naped Sapsucker
Red Crossbill	Pygmy Nuthatch	Prairie Falcon	Pygmy Nuthatch	Red Crossbill	Pileated Woodpecker	Red-tailed Hawk
Red Fox	Racer	Purple Finch	Racer	Red Fox	Pine Siskin	Ringneck Snake
Dad Cautimal	Dad Craahiii	Pygmy	Dad Creekill	Dad Carrianal	Prairie	Ring-necked
Red Squirrel Red-breasted	Red Crossbill	Nuthatch	Red Crossbill	Red Squirrel Red-breasted	Falcon	Pheasant
Nuthatch	Red Fox	Racer	Red Fox	Nuthatch	Purple Finch	Rock Wren
Red-breasted Sapsucker	Red Squirrel	Red Crossbill	Red Squirrel	Red-breasted Sapsucker	Pygmy Nuthatch	Rocky Mountain Elk
Red-naped	Red-breasted	5 . 5	Red-breasted	Red-naped		Rough-
Sapsucker Red-tailed	Nuthatch Red-breasted	Red Fox	Nuthatch Red-breasted	Sapsucker Red-tailed	Racer	legged Hawk
Hawk	Sapsucker	Red Squirrel	Sapsucker	Hawk	Red Crossbill	Rubber Boa
Ring-necked Pheasant	Red-naped Sapsucker	Red-breasted Nuthatch	Red-naped Sapsucker	Ring-necked Pheasant	Red Fox	Ruby- crowned Kinglet
	Red-tailed	Red-breasted	Red-tailed			Ruffed
Rock Wren	Hawk	Sapsucker	Hawk	Rock Wren	Red Squirrel	Grouse
Rocky Mountain Elk	Ring-necked Pheasant	Red-naped Sapsucker	Ring-necked Pheasant	Rocky	Red-breasted Nuthatch	Rufous
Rough- legged Hawk	Rock Wren	Red-tailed Hawk	Rock Wren	Mountain Elk Rough- legged Hawk	Red-breasted Sapsucker	Hummingbird Sagebrush Lizard
Rough- skinned Newt	Rocky	Ringneck	Rocky Mountain Elk	Rubber Boa	Red-naped Sapsucker	Say's Phoebe
Rubber Boa	Mountain Elk Rough- legged Hawk	Snake Ring-necked Pheasant	Rough- legged Hawk	Ruby- crowned Kinglet	Red-tailed Hawk	Sharp- shinned Hawk
Ruby- crowned Kinglet	Rough- skinned Newt	Rock Wren	Rough- skinned Newt	Ruffed Grouse	Ringneck Snake	Sharptail Snake
Ruffed	CRITICA INCIVI	Rocky	ORITICA INCIVI	Rufous	Ring-necked	Short-horned
Grouse	Rubber Boa	Mountain Elk	Rubber Boa	Hummingbird	Pheasant	Lizard
Rufous Hummingbird	Ruby- crowned Kinglet	Rough- legged Hawk	Ruby- crowned Kinglet	Sagebrush Lizard	Rock Wren	Silver-haired Bat
Sagebrush Lizard	Ruffed Grouse	Rough- skinned Newt	Ruffed Grouse	Say's Phoebe	Rough- legged Hawk	Snowshoe Hare
Say's	Rufous		Rufous	Sharp- shinned	Rough-	Song
Phoebe	Hummingbird	Rubber Boa	Hummingbird	Hawk	skinned Newt	Sparrow
Sharp- shinned	Sagebrush Lizard	Ruby- crowned	Sagebrush Lizard	Short-horned Lizard	Rubber Boa	Spotted Bat

Entiat	Lake Chelan	Wenatchee	Methow	Okanogan	Columbia Upper Middle	Crab
Hawk		Kinglet				
					Ruby-	
Sharptail	Say's	Ruffed	Say's	Silver-haired	crowned	Spotted
Snake	Phoebe	Grouse	Phoebe	Bat	Kinglet	Towhee
Obs. (bosses	Sharp-	D (Sharp-	0	D (()	
Short-horned Lizard	shinned Hawk	Rufous	shinned Hawk	Snowshoe Hare	Ruffed Grouse	Stoller's lay
Silver-haired	Sharptail	Hummingbird Sagebrush	Sharptail	Song	Rufous	Steller's Jay Striped
Bat	Snake	Lizard	Snake	Sparrow	Hummingbird	Skunk
Snowshoe	Short-horned	Say's	Short-horned	- opanon	Sagebrush	Striped
Hare	Lizard	Phoebe	Lizard	Spotted Bat	Lizard	Whipsnake
		Sharp-				
Song	Silver-haired	shinned	Silver-haired		Say's	Tiger
Sparrow	Bat	Hawk	Bat	Spotted Owl	Phoebe	Salamander
	0	011-1	0	0	Sharp-	T
Cnattad Dat	Snowshoe	Sharptail	Snowshoe	Spotted Towhee	shinned	Townsend's
Spotted Bat	Hare Song	Snake Short-horned	Hare Song	Townee	Hawk Sharptail	Big-eared Bat Townsend's
Spotted Owl	Sparrow	Lizard	Sparrow	Steller's Jay	Snake	Solitaire
Spotted	Ораном	Silver-haired	Oparrow	Striped	Short-horned	Townsend's
Towhee	Spotted Bat	Bat	Spotted Bat	Skunk	Lizard	Warbler
		Snowshoe			Silver-haired	
Steller's Jay	Spotted Owl	Hare	Spotted Owl	Tailed Frog	Bat	Tree Swallow
Striped	Spotted	Song	Spotted	Three-toed	Snowshoe	Turkey
Skunk	Towhee	Sparrow	Towhee	Woodpecker	Hare	Vulture
		Southern				
Striped	Challania Jav	Alligator	Ctallaria las	Tiger	Song	Vagrant
Whipsnake	Steller's Jay	Lizard	Steller's Jay	Salamander	Sparrow Southern	Shrew
	Striped		Striped	Townsend's	Alligator	Varied
Tailed Frog	Skunk	Spotted Bat	Skunk	Big-eared Bat	Lizard	Thrush
Three-toed	Striped		Striped	Townsend's		
Woodpecker	Whipsnake	Spotted Owl	Whipsnake	Solitaire	Spotted Bat	Vaux's Swift
Tiger		Spotted		Townsend's		Violet-green
Salamander	Tailed Frog	Towhee	Tailed Frog	Warbler	Spotted Owl	Swallow
Townsend's						
Big-eared	Three-toed	Otallaria Iau	Three-toed	T 0!	Spotted	Warbling
Bat Townsend's	Woodpecker	Steller's Jay Striped	Woodpecker	Tree Swallow Trowbridge's	Towhee	Vireo Western
Solitaire	Tiger Salamander	Skunk	Tiger Salamander	Shrew	Steller's Jay	Bluebird
Contaire	Townsend's	ORUTIK	Galamanaci	Officw	Otelier 3 day	Western
Townsend's	Big-eared	Striped	Townsend's	Turkey	Striped	Jumping
Warbler	Bat	Whipsnake	Big-eared Bat	Vulture	Skunk	Mouse
	Townsend's		Townsend's	Vagrant	Striped	Western
Tree Swallow	Solitaire	Tailed Frog	Solitaire	Shrew	Whipsnake	Kingbird
Trowbridge's	Townsend's	Three-toed	Townsend's	Varied		Western
Shrew	Warbler	Woodpecker	Warbler	Thrush	Tailed Frog	Pipistrelle
Turkey	Troo Cwallow	Tiger Salamander	Troc Cwellow	Vaux's Swift	Three-toed	Western
Vulture	Tree Swallow	Townsend's	Tree Swallow	vaux 5 SWIIL	Woodpecker	Rattlesnake
Vagrant	Trowbridge's	Big-eared	Trowbridge's	Violet-green	Tiger	Western
Shrew	Shrew	Bat	Shrew	Swallow	Salamander	Screech-owl
Varied	Turkey	Townsend's	Turkey	Warbling	Townsend's	Western
Thrush	Vulture	Solitaire	Vulture	Vireo	Big-eared Bat	Skink
					_	Western
	Vagrant	Townsend's	Vagrant	Western	Townsend's	Small-footed
Vaux's Swift	Shrew	Warbler	Shrew	Bluebird	Solitaire	Myotis

Entiat	Lake Chelan	Wenatchee	Methow	Okanogan	Columbia Upper Middle	Crab
Violet-green	Varied		Varied	Western	Townsend's	Western
Swallow	Thrush	Tree Swallow	Thrush	Fence Lizard	Warbler	Tanager
						Western
Warbling	Variable Original	Trowbridge's	\/	Western	T 0!	Terrestrial
Vireo	Vaux's Swift	Shrew	Vaux's Swift	Gray Squirrel	Tree Swallow	Garter Snake
Mostowa	\/ialat avaan	Turkey	\/ialat avaan	Western	Tuassiduala	Western
Western Bluebird	Violet-green Swallow	Turkey Vulture	Violet-green Swallow	Jumping Mouse	Trowbridge's Shrew	Toad
Western	Warbling	Vagrant	Warbling	Western	Turkey	Western
Fence Lizard	Vireo	Shrew	Vireo	Kingbird	Vulture	Wood-pewee
1 CHCC LIZARA	VIICO	Officw	VIICO	Tungona	Valtare	White-
Western	Western	Varied	Western	Western	Vagrant	breasted
Gray Squirrel	Bluebird	Thrush	Bluebird	Pipistrelle	Shrew	Nuthatch
Western						White-
Jumping	Western		Western	Western	Varied	headed
Mouse	Fence Lizard	Vaux's Swift	Fence Lizard	Rattlesnake	Thrush	Woodpecker
Western	Western	Violet-green	Western	Western		White-
Kingbird	Gray Squirrel	Swallow	Gray Squirrel	Screech-owl	Vaux's Swift	throated Swift
	Western		Western			
Western	Jumping	Warbling	Jumping	Western	Violet-green	
Pipistrelle	Mouse	Vireo	Mouse	Skink	Swallow	Wild Turkey
				Western		
Western	Western	Western	Western	Small-footed	Warbling	Willow
Rattlesnake	Kingbird	Bluebird	Kingbird	Myotis	Vireo	Flycatcher
Western	Western	Western	Western	Western	Western	Wilson's
Screech-owl	Pipistrelle	Fence Lizard	Pipistrelle	Tanager	Bluebird	Warbler
Western	Western	Western	Western	Western Terrestrial	Western	Yellow- bellied
Skink	Rattlesnake	Gray Squirrel	Rattlesnake	Garter Snake	Fence Lizard	Marmot
Western	raticonate	Western	raticonarc	Garter Griake	1 CHCC LIZATA	Warriot
Small-footed	Western	Jumping	Western	Western	Western	Yellow-pine
Myotis	Screech-owl	Mouse	Screech-owl	Toad	Gray Squirrel	Chipmunk
					Western	Yellow-
Western	Western	Western	Western	Western	Jumping	rumped
Tanager	Skink	Kingbird	Skink	Wood-pewee	Mouse	Warbler
Western	Western		Western	White-		
Terrestrial	Small-footed	Western	Small-footed	breasted	Western	
Garter Snake	Myotis	Pipistrelle	Myotis	Nuthatch	Kingbird	Yuma Myotis
				White-		
Western	Western	Western	Western	crowned	Western	
Toad	Tanager Western	Rattlesnake	Tanager Western	Sparrow White-	Pipistrelle	
Western	Terrestrial	Western	Terrestrial	headed	Western	
Wood-pewee	Garter Snake	Screech-owl	Garter Snake	Woodpecker	Rattlesnake	
White-	Curtor Criano	Corccon own	Curtor Criano	vvocapcokor	ratticoriano	
breasted	Western	Western	Western	White-	Western	
Nuthatch	Toad	Skink	Toad	throated Swift	Screech-owl	
White-		Western				
crowned	Western	Small-footed	Western		Western	
Sparrow	Wood-pewee	Myotis	Wood-pewee	Wild Turkey	Skink	
White-	White-		White-		Western	
headed	breasted	Western	breasted	Williamson's	Small-footed	
Woodpecker	Nuthatch	Tanager	Nuthatch	Sapsucker	Myotis	
White-	White-	Western	White-	1460		
throated	crowned	Terrestrial	crowned	Willow	Western	
Swift	Sparrow	Garter Snake	Sparrow	Flycatcher	Tanager	
Mild Today	White-	Western	White-	Wilson's	Western	
Wild Turkey	headed	Toad	headed	Warbler	Terrestrial	

Entiat	Lake Chelan	Wenatchee	Methow	Okanogan	Columbia Upper Middle	Crab
	Woodpecker		Woodpecker		Garter Snake	
	White-			Yellow-		
Williamson's Sapsucker	throated Swift	Western Wood-pewee	White- throated Swift	bellied Marmot	Western Toad	
Willow Flycatcher	Wild Turkey	White- breasted Nuthatch	Wild Turkey	Yellow-pine Chipmunk	Western Wood-pewee	
Wilson's Warbler	Williamson's Sapsucker	White- crowned Sparrow	Williamson's Sapsucker	Yellow- rumped Warbler	White- breasted Nuthatch	
Yellow-	Оарэцског	White-	Оарэйског	VVaiblei	White-	
bellied Marmot	Willow Flycatcher	headed Woodpecker	Willow Flycatcher	Yuma Myotis	crowned Sparrow	
Yellow-pine Chipmunk	Wilson's Warbler	White- throated Swift	Wilson's Warbler		White- headed Woodpecker	
Yellow- rumped	Yellow- bellied		Yellow- bellied		White-	
Warbler	Marmot Yellow-pine	Wild Turkey Williamson's	Marmot Yellow-pine		throated Swift	
Yuma Myotis	Chipmunk	Sapsucker	Chipmunk		Wild Turkey	
	Yellow- rumped Warbler	Willow Flycatcher	Yellow- rumped Warbler		Williamson's Sapsucker	
	Yuma Myotis	Wilson's Warbler	Yuma Myotis		Willow Flycatcher	
		Yellow- bellied Marmot			Wilson's Warbler	
		Yellow-pine Chipmunk			Yellow- bellied Marmot	
		Yellow- rumped Warbler			Yellow-pine Chipmunk	
		Yuma Myotis			Yellow- rumped Warbler	
					Yuma Myotis	

Table 30. Wildlife species occurrence in shrubsteppe habitat in the Columbia Cascade Ecoprovince, Washington (IBIS 2003).

Entiat	Lake Chelan	Wenatchee	Methow	Okanogan	Columbia Upper Middle	Crab
American	American	American	American	American	American	American
Avocet	Avocet	Crow	Avocet	Avocet	Avocet	Avocet
American	American	American	American	American	American	American
Badger	Badger	Goldfinch	Badger	Badger	Badger	Badger
American	American	American	American	American	American	American
Crow	Crow	Kestrel	Crow	Crow	Crow	Crow
American	American	American	American	American	American	American
Goldfinch	Goldfinch	Robin	Goldfinch	Goldfinch	Goldfinch	Goldfinch
American	American		American	American	American	American
Kestrel	Kestrel	Bank Swallow	Kestrel	Kestrel	Kestrel	Kestrel
American	American		American	American	American	American
Robin	Robin	Barn Owl	Robin	Robin	Robin	Robin
Bank	Bank	Buill Owi	Bank	Bank	Bank	Bank
Swallow	Swallow	Barn Swallow	Swallow	Swallow	Swallow	Swallow
Swallow	Swallow		Swallow	Swallow	Swallow	Swallow
Dama Oud	Dama Oud	Barrow's	Dama Oud	Dama Oud	Dama Oud	Dama Oud
Barn Owl	Barn Owl	Goldeneye	Barn Owl	Barn Owl	Barn Owl	Barn Owl
		Big Brown				
Barn Swallow	Barn Swallow	Bat	Barn Swallow	Barn Swallow	Barn Swallow	Barn Swallow
Barrow's	Barrow's		Barrow's	Barrow's	Barrow's	Barrow's
Goldeneye	Goldeneye	Black Bear	Goldeneye	Goldeneye	Goldeneye	Goldeneye
Big Brown	Big Brown	Black-billed	Big Brown	Big Brown	Big Brown	Big Brown
Bat	Bat	Magpie	Bat	Bat	Bat	Bat
		Black-				
		chinned				
Black Bear	Black Bear	Hummingbird	Black Bear	Black Bear	Black Bear	Black Bear
Black-billed	Black-billed	Black-tailed	Black-billed	Black-billed	Black-billed	Black-billed
Magpie	Magpie	Jackrabbit	Magpie	Magpie	Magpie	Magpie
Black-	Black-	Black-	Black-	Black-	Black-	Black-
chinned	chinned	throated	chinned	chinned	chinned	chinned
Hummingbird	Hummingbird	Sparrow	Hummingbird	Hummingbird	Hummingbird	Hummingbird
Black-tailed	Black-tailed	DI O	Black-tailed	Black-tailed	Black-necked	Black-necked
Jackrabbit	Jackrabbit	Blue Grouse	Jackrabbit	Jackrabbit	Stilt	Stilt
Black-	Black-		Black-			
throated	throated		throated		Black-tailed	Black-tailed
Sparrow	Sparrow	Bobcat	Sparrow	Blue Grouse	Jackrabbit	Jackrabbit
					Black-	Black-
		Brewer's			throated	throated
Blue Grouse	Blue Grouse	Blackbird	Blue Grouse	Bobcat	Sparrow	Sparrow
		Brewer's		Brewer's		
Bobcat	Bobcat	Sparrow	Bobcat	Blackbird	Blue Grouse	Blue Grouse
•		Brown-		-		
Brewer's	Brewer's	headed	Brewer's	Brewer's		
Blackbird	Blackbird	Cowbird	Blackbird	Sparrow	Bobcat	Bobcat
	2.0.010110	2224	2.0.0.0.0.0	Brown-	202000	
Brewer's	Brewer's		Brewer's	headed	Brewer's	Brewer's
Sparrow	Sparrow	Bullfrog	Sparrow	Cowbird	Blackbird	Blackbird
		Dunitog	Brown-	JOWDIIG	שומטאטווע	שומטאטווע
Brown-	Brown-	Durre	-		Drovicaria	Drowerts
headed	headed	Burrowing	headed	Dullfro :	Brewer's	Brewer's
Cowbird	Cowbird	Owl	Cowbird	Bullfrog	Sparrow	Sparrow
					Brown-	Brown-
		Bushy-tailed		Burrowing	headed	headed
Bullfrog	Bullfrog	Woodrat	Bullfrog	Owl	Cowbird	Cowbird
Burrowing	Burrowing	California	Burrowing	Bushy-tailed		
Owl	Owl	Myotis	Owl	Woodrat	Bullfrog	Bullfrog

Entiat	Lake Chelan	Wenatchee	Methow	Okanogan	Columbia Upper Middle	Crab
Bushy-tailed Woodrat	Bushy-tailed Woodrat	California Quail	Bushy-tailed Woodrat	California Myotis	Burrowing Owl	Burrowing Owl
California Myotis	California Myotis	Canada Goose	California Myotis	California Quail	Bushy-tailed Woodrat	Bushy-tailed Woodrat
California Quail	California Quail	Canyon Wren	California Quail	Canada Goose	California Myotis	California Myotis
Canada Goose	Canada Goose	Chipping Sparrow	Canada Goose	Canyon Wren	California Quail	California Quail
Canyon Wren	Canyon Wren	Chukar	Canyon Wren	Chipping Sparrow	Canada Goose	Canada Goose
Chipping Sparrow	Chipping Sparrow	Cliff Swallow	Chipping Sparrow	Chukar	Canyon Wren	Canyon Wren
Chukar	Chukar	Columbia Spotted Frog	Chukar	Cliff Swallow	Chipping Sparrow	Chipping Sparrow
Cliff Swallow	Cliff Swallow	Columbian Ground Squirrel	Cliff Swallow	Columbia Spotted Frog	Chukar	Chukar
Columbia Spotted Frog	Columbia Spotted Frog	Common Garter Snake	Columbia Spotted Frog	Columbian Ground Squirrel	Cliff Swallow	Cliff Swallow
Columbian Ground Squirrel	Columbian Ground Squirrel	Common Nighthawk	Columbian Ground Squirrel	Common Garter Snake	Columbia Spotted Frog	Columbia Spotted Frog
Common Garter Snake	Common Garter Snake	Common Poorwill	Common Garter Snake	Common Nighthawk	Columbian Ground Squirrel	Columbian Ground Squirrel
Common Nighthawk	Common Nighthawk	Common Porcupine	Common Nighthawk	Common Poorwill	Common Garter Snake	Common Garter Snake
Common Poorwill	Common Poorwill	Common Raven	Common Poorwill	Common Porcupine	Common Nighthawk	Common Nighthawk
Common Porcupine	Common Porcupine	Cooper's Hawk	Common Porcupine	Common Raven	Common Poorwill	Common Poorwill
Common Raven	Common Raven	Coyote	Common Raven	Cooper's Hawk	Common Porcupine	Common Porcupine
Cooper's Hawk	Cooper's Hawk	Deer Mouse	Cooper's Hawk	Coyote	Common Raven	Common Raven
Coyote	Coyote	Eastern Kingbird	Coyote	Deer Mouse	Cooper's Hawk	Cooper's Hawk
Deer Mouse	Deer Mouse	European Starling	Deer Mouse	Eastern Kingbird	Coyote	Coyote
Eastern Kingbird	Eastern Kingbird	Ferruginous Hawk	Eastern Kingbird	European Starling	Deer Mouse	Deer Mouse
European Starling	European Starling	Fringed Myotis	European Starling	Fringed Myotis	Eastern Kingbird	Eastern Kingbird
Ferruginous Hawk	Fringed Myotis	Golden Eagle	Fringed Myotis	Golden Eagle	European Starling	European Starling
Fringed Myotis	Golden Eagle	Gopher Snake	Golden Eagle	Golden- mantled Ground Squirrel	Ferruginous Hawk	Ferruginous Hawk
Golden Eagle	Golden- mantled Ground Squirrel	Grasshopper Sparrow	Golden- mantled Ground Squirrel	Gopher Snake	Fringed Myotis	Fringed Myotis
Gopher Snake	Gopher Snake	Gray Flycatcher	Gopher Snake	Grasshopper Sparrow	Golden Eagle	Golden Eagle

Entiat	Lake Chelan	Wenatchee	Methow	Okanogan	Columbia Upper Middle	Crab
					Golden-	Golden-
Crassbannar	Crassbanner	Cray	Crassbanner	Cravi	mantled	mantled
Grasshopper Sparrow	Grasshopper Sparrow	Gray Partridge	Grasshopper Sparrow	Gray Flycatcher	Ground Squirrel	Ground Squirrel
Sparrow	Sparrow	Great Basin	Sparrow	Flycalcher	Squirei	Squirrei
Gray	Gray	Pocket	Gray	Gray	Gopher	Gopher
Flycatcher	Flycatcher	Mouse	Flycatcher	Partridge	Snake	Snake
Gray	Gray	Great Basin	Gray	Great Basin Pocket	Grasshopper	Grasshopper
Partridge	Partridge Great Basin	Spadefoot	Partridge Great Basin	Mouse	Sparrow	Sparrow
Great Basin Pocket	Pocket	Great Horned	Pocket	Great Basin	Gray	Gray
Mouse	Mouse	Owl	Mouse	Spadefoot	Flycatcher	Flycatcher
Great Basin	Great Basin	Greater	Great Basin	Great Horned	Gray	Gray
Spadefoot	Spadefoot	Yellowlegs	Spadefoot	Owl	Partridge	Partridge
Great Horned Owl	Great Horned Owl	Hoary Bat	Great Horned Owl	Greater Yellowlegs	Great Basin Pocket Mouse	Great Basin Pocket Mouse
Greater	Greater		Greater		Great Basin	Great Basin
Yellowlegs	Yellowlegs	Horned Lark	Yellowlegs	Hoary Bat	Spadefoot	Spadefoot
Hoary Bat	Hoary Bat	Killdeer	Hoary Bat	Horned Lark	Great Horned Owl	Great Horned Owl
Horned Lark	Horned Lark	Lark Sparrow	Horned Lark	Killdeer	Greater Yellowlegs	Greater Yellowlegs
Homeu Laik	HOHIEU Laik	Lark Sparrow Least	TIOTHEU Laik	Killueel	reliowiegs	reliowiegs
Killdeer	Killdeer	Chipmunk Lesser	Killdeer	Lark Sparrow Least	Hoary Bat	Hoary Bat
Lark Sparrow	Lark Sparrow	Yellowlegs	Lark Sparrow	Chipmunk	Horned Lark	Horned Lark
Least	Least	Little Brown	Least	Lesser		
Chipmunk	Chipmunk	Myotis	Chipmunk	Yellowlegs	Killdeer	Killdeer
Lesser Yellowlegs	Lesser Yellowlegs	Loggerhead Shrike	Lesser Yellowlegs	Little Brown Myotis	Lark Sparrow	Lark Sparrow
Little Brown	Little Brown	Long-billed	Little Brown	Loggerhead	Least	Least
Myotis	Myotis	Curlew	Myotis	Shrike	Chipmunk	Chipmunk
Loggerhead Shrike Long-billed	Loggerhead Shrike Long-billed	Long-eared Myotis	Loggerhead Shrike Long-billed	Long-billed Curlew	Lesser Yellowlegs Little Brown	Lesser Yellowlegs Little Brown
Curlew	Curlew	Long-eared Owl	Curlew	Long-eared Myotis	Myotis	Myotis
Long-eared	Long-eared	Long-legged	Long-eared	Long-eared	Loggerhead	Loggerhead
Myotis	Myotis	Myotis	Myotis	Owl	Shrike	Shrike
Long-eared Owl	Long-eared Owl	Long-tailed Vole	Long-eared Owl	Long-legged Myotis	Long-billed Curlew	Long-billed Curlew
Long-legged Myotis	Long-legged Myotis	Long-tailed Weasel	Long-legged Myotis	Long-tailed Vole	Long-eared Myotis	Long-eared Myotis
Long-tailed Vole	Long-tailed Vole	Long-toed Salamander	Long-tailed Vole	Long-tailed Weasel	Long-eared Owl	Long-eared Owl
Long-tailed Weasel	Long-tailed Weasel	Mallard	Long-tailed Weasel	Long-toed Salamander	Long-legged Myotis	Long-legged Myotis
Long-toed Salamander	Long-toed Salamander	Merriam's Shrew	Long-toed Salamander	Mallard	Long-tailed Vole	Long-tailed Vole
Mallard	Mallard	Mink	Mallard	Merriam's Shrew	Long-tailed Weasel	Long-tailed Weasel
Merriam's	Merriam's	1411111	Merriam's	3111044	Long-toed	Long-toed
Shrew	Shrew	Montane Vole	Shrew	Mink	Salamander	Salamander
Mink	Mink	Mountain Bluebird	Mink	Montane Vole	Mallard	Mallard
Montane	Montane	Mourning	Montane	Mountain	Merriam's	Merriam's
Vole	Vole	Dove	Vole	Bluebird	Shrew	Shrew

Entiat	Lake Chelan	Wenatchee	Methow	Okanogan	Columbia Upper Middle	Crab
Mountain	Mountain	Mada Daan	Mountain	Mourning	N 4:	NA:I-
Bluebird	Bluebird	Mule Deer	Bluebird	Dove	Mink Montane	Mink
Mourning Dove	Mourning Dove	Nashville Warbler	Mourning Dove	Mule Deer	Vole	Montane Vole
DOVC	Bove	VVAIDICI	Dove	Nashville	Mountain	Mountain
Mule Deer	Mule Deer	Night Snake	Mule Deer	Warbler	Bluebird	Bluebird
Nashville	Nashville	Northern	Nashville		Mourning	Mourning
Warbler	Warbler	Flicker	Warbler	Night Snake	Dove	Dove
Night Chalca	Night Chalca	Northern	Night Chalca	Northern	Nashville	Mula Daar
Night Snake	Night Snake	Goshawk Northern	Night Snake	Flicker	Warbler	Mule Deer
Northern	Northern	Grasshopper	Northern	Northern		Nashville
Flicker	Flicker	Mouse	Flicker	Goshawk	Night Snake	Warbler
· nonoi	1 Holton		1 HORO	Northern	Triging Critical	110101
Northern	Northern	Northern	Northern	Grasshopper	Northern	
Goshawk	Goshawk	Harrier	Goshawk	Mouse	Flicker	Night Snake
Northern	Northern	Northern	Northern			
Grasshopper	Grasshopper	Pocket	Grasshopper	Northern	Northern	Northern
Mouse	Mouse	Gopher	Mouse	Harrier	Goshawk	Flicker
		Northern		NI - utla - uu	NI - otlo - oo	
Northern	Northern	Rough-	Northern	Northern Pocket	Northern Grasshopper	Northern
Harrier	Harrier	winged Swallow	Harrier	Gopher	Mouse	Goshawk
Tidifici	Tiamer	Owallow	Tiarrici	Northern	Wiouse	Cosnawk
Northern	Northern		Northern	Rough-		Northern
Pocket	Pocket	Northern	Pocket	winged	Northern	Grasshopper
Gopher	Gopher	Shrike	Gopher	Swallow	Harrier	Mouse
Northern	Northern		Northern			
Rough-	Rough-	Nuttall's	Rough-			
winged	winged	(Mountain)	winged	Northern	Northern	Northern
Swallow	Swallow	Cottontail	Swallow	Shrike	Leopard Frog	Harrier
N a while a war	N a with a wa	Orange- crowned	N l a while a war	Nuttall's	Northern Pocket	Monthouse
Northern Shrike	Northern Shrike	Warbler	Northern Shrike	(Mountain) Cottontail	Gopher	Northern Leopard Frog
SHIKE	SHIRE	vvarbiei	Silike	Collonian	Northern	Leopard Flog
Nuttall's	Nuttall's		Nuttall's	Orange-	Rough-	Northern
(Mountain)	(Mountain)		(Mountain)	crowned	winged	Pocket
Cottontail	Cottontail	Osprey	Cottontail	Warbler	Swallow	Gopher
						Northern
Orange-	Orange-	Pacific	Orange-			Rough-
crowned	crowned	Chorus (Tree)	crowned		Northern	winged
Warbler	Warbler	Frog	Warbler	Osprey	Shrike	Swallow
				Pacific Chorus	Nuttall's (Mountain)	Northern
Osprey	Osprey	Painted Turtle	Osprey	(Tree) Frog	Cottontail	Shrike
Pacific	Pacific	7 amilea rurue	Pacific	(1100)110g	Orange-	Nuttall's
Chorus	Chorus		Chorus	Painted	crowned	(Mountain)
(Tree) Frog	(Tree) Frog	Pallid Bat	(Tree) Frog	Turtle	Warbler	Cottontail
						Orange-
Painted	Painted		Painted			crowned
Turtle	Turtle	Prairie Falcon	Turtle	Pallid Bat	Osprey	Warbler
				Desirio	Pacific	
Dollid Dot	Dollid Dot	Deser	Dollid Det	Prairie	Chorus	Conroli
Pallid Bat	Pallid Bat	Racer	Pallid Bat	Falcon	(Tree) Frog	Osprey
Prairie	Prairie	Red-tailed	Prairie		Painted	Pacific Chorus
Falcon	Falcon	Hawk	Falcon	Racer	Turtle	(Tree) Frog
Pygmy	Racer	Ringneck	Racer	Red-tailed	Pallid Bat	Painted
ı ygılıy	1\acci	Mingrieck	1\ac c i	i ven-rallen	ı aiiiu Dal	ı anı c u

Entiat	Lake Chelan	Wenatchee	Methow	Okanogan	Columbia Upper Middle	Crab
Rabbit		Snake		Hawk		Turtle
Racer	Red-tailed Hawk	Ring-necked Pheasant	Red-tailed Hawk	Ring-necked Pheasant	Prairie Falcon	Pallid Bat
Red-tailed Hawk	Ring-necked Pheasant	Rock Dove	Ring-necked Pheasant	Rock Dove	Pygmy Rabbit	Prairie Falcon
Ring-necked Pheasant	Rock Dove	Rock Wren	Rock Dove	Rock Wren	Racer	Pygmy Rabbit
Rock Dove	Rock Wren	Rocky Mountain Elk	Rock Wren	Rocky Mountain Elk	Red-tailed Hawk	Racer
Rock Wren	Rocky Mountain Elk	Rough- legged Hawk	Rocky Mountain Elk	Rough- legged Hawk	Ringneck Snake	Red-tailed Hawk
Rocky Mountain Elk	Rough- legged Hawk	Rough- skinned Newt	Rough- legged Hawk	Rubber Boa	Ring-necked Pheasant	Ringneck Snake
Rough- legged Hawk	Rough- skinned Newt	Rubber Boa	Rough- skinned Newt	Sage Sparrow	Rock Dove	Ring-necked Pheasant
Rough- skinned Newt	Rubber Boa	Sage Grouse	Rubber Boa	Sage Thrasher	Rock Wren	Rock Dove
Rubber Boa	Sage Sparrow	Sage Sparrow	Sage Sparrow	Sagebrush Lizard	Rough- legged Hawk	Rock Wren
Sage Grouse	Sage Thrasher	Sage Thrasher	Sage Thrasher	Sagebrush Vole	Rough- skinned Newt	Rocky Mountain Elk
Sage Sparrow	Sagebrush Lizard	Sagebrush Lizard	Sagebrush Lizard	Savannah Sparrow	Rubber Boa	Rough- legged Hawk
Sage Thrasher	Sagebrush Vole	Sagebrush Vole	Sagebrush Vole	Say's Phoebe	Sage Grouse	Rubber Boa
Sagebrush Lizard	Savannah Sparrow	Savannah Sparrow	Savannah Sparrow	Sharp- shinned Hawk	Sage Sparrow	Sage Grouse
Sagebrush Vole	Say's Phoebe	Say's Phoebe	Say's Phoebe	Sharp-tailed Grouse	Sage Thrasher	Sage Sparrow
Savannah Sparrow	Sharp- shinned Hawk	Sharp- shinned Hawk	Sharp- shinned Hawk	Short-eared Owl	Sagebrush Lizard	Sage Thrasher
Say's Phoebe	Sharp-tailed Grouse	Short-eared Owl	Sharp-tailed Grouse	Short-horned Lizard	Sagebrush Vole	Sagebrush Lizard
Sharp- shinned Hawk	Short-eared Owl	Short-horned Lizard	Short-eared Owl	Snow Bunting	Savannah Sparrow	Sagebrush Vole
Sharp-tailed Grouse	Short-horned Lizard	Side-blotched Lizard	Short-horned Lizard	Solitary Sandpiper	Say's Phoebe	Savannah Sparrow
Short-eared Owl	Side- blotched Lizard	Snow Bunting	Side- blotched Lizard	Spotted Bat	Sharp- shinned Hawk	Say's Phoebe
Short-horned Lizard	Snow Bunting	Solitary Sandpiper	Snow Bunting	Spotted Sandpiper	Sharp-tailed Grouse	Sharp- shinned Hawk
Side- blotched Lizard	Solitary Sandpiper	Spotted Bat	Solitary Sandpiper	Swainson's Hawk	Short-eared Owl	Sharp-tailed Grouse
Snow Bunting	Spotted Bat	Spotted Sandpiper	Spotted Bat	Tiger Salamander	Short-horned Lizard	Short-eared Owl
Solitary Sandpiper	Spotted Sandpiper	Striped Whipsnake	Spotted Sandpiper	Townsend's Big-eared Bat	Side- blotched Lizard	Short-horned Lizard
Spotted Bat	Striped Whipsnake	Swainson's Hawk	Striped Whipsnake	Townsend's Solitaire	Snow Bunting	Side- blotched Lizard

Entiat	Lake Chelan	Wenatchee	Methow	Okanogan	Columbia Upper Middle	Crab
Spotted	Swainson's	Tiger	Swainson's	Turkey	Solitary	Snow
Sandpiper	Hawk	Salamander	Hawk	Vulture	Sandpiper	Bunting
Striped	Tiger	Townsend's	Tiger	Vagrant		Solitary
Whipsnake	Salamander	Big-eared Bat	Salamander	Shrew	Spotted Bat	Sandpiper
	Townsend's	Townsend's	Townsend's			
Swainson's	Big-eared	Ground	Big-eared	Vesper	Spotted	
Hawk	Bat	Squirrel	Bat	Sparrow	Sandpiper	Spotted Bat
Tiger	Townsend's	Townsend's	Townsend's	Western	Striped	Spotted
Salamander	Solitaire	Solitaire	Solitaire	Fence Lizard	Whipsnake	Sandpiper
Townsend's	Turkey	Turkey	Turkey	Western Harvest	Cursinaanla	Chrim and
Big-eared Bat	Turkey	Turkey	Turkey	Mouse	Swainson's	Striped
Townsend's	Vulture Vagrant	Vulture Vagrant	Vulture Vagrant	Western	Hawk Tiger	Whipsnake Swainson's
Solitaire	Shrew	Shrew	Shrew	Kingbird	Salamander Townsend's	Hawk
Turkey	Vocanor	Vocanor	Vooner	Western	Big-eared	Tigor
Vulture	Vesper Sparrow	Vesper Sparrow	Vesper Sparrow	Meadowlark	Bat	Tiger Salamander
v uitul C	Washington	Washington	Washington	MICAUUWIAIK	Townsend's	Townsend's
Vagrant	Ground	Ground	Ground	Western	Ground	Big-eared
Shrew	Squirrel	Squirrel	Squirrel	Pipistrelle	Squirrel	Bat
Officer	Oquinoi	Oquiiroi	Oquiror	1 ipiotrene	Oquiroi	Townsend's
Vesper	Western	Western	Western	Western	Townsend's	Ground
Sparrow	Fence Lizard	Fence Lizard	Fence Lizard	Rattlesnake	Solitaire	Squirrel
Washington	Western	Western	Western	- tattioonano		- 4
Ground	Harvest	Harvest	Harvest	Western	Turkey	Townsend's
Squirrel	Mouse	Mouse	Mouse	Skink	Vulture	Solitaire
				Western		
Western	Western	Western	Western	Small-footed	Vagrant	Turkey
Fence Lizard	Kingbird	Kingbird	Kingbird	Myotis	Shrew	Vulture
Western				Western		
Harvest	Western	Western	Western	Terrestrial	Vesper	Vagrant
Mouse	Meadowlark	Meadowlark	Meadowlark	Garter Snake	Sparrow	Shrew
					Washington	
Western	Western	Western	Western	Western	Ground	Vesper
Kingbird	Pipistrelle	Pipistrelle	Pipistrelle	Toad	Squirrel	Sparrow
				White-		Washington
Western	Western	Western	Western	crowned	Western	Ground
Meadowlark	Rattlesnake	Rattlesnake	Rattlesnake	Sparrow	Fence Lizard	Squirrel
14/	10/2 24 2 222	\\/ t - ···-	10/	\A/I=:4==4=:1==1	Western	Western
Western	Western	Western Skink	Western	White-tailed Jackrabbit	Harvest	Harvest
Pipistrelle	Skink Western	Western	Skink Western	White-	Mouse	Mouse
Western	Small-footed	Small-footed	Small-footed	throated	Western	Western
Rattlesnake	Myotis	Myotis	Myotis	Swift	Kingbird	Kingbird
Nationand	Western	Western	Western	Yellow-	Tangona	Milgolia
Western	Terrestrial	Terrestrial	Terrestrial	bellied	Western	Western
Skink	Garter Snake	Garter Snake	Garter Snake	Marmot	Meadowlark	Meadowlark
Western	Saito: Oriano	Janes Grano	Saito: Oriano		Moddowidik	Moddowidik
Small-footed	Western	Western	Western		Western	Western
Myotis	Toad	Toad	Toad	Yuma Myotis	Pipistrelle	Pipistrelle
Western	White-	White-	White-			
Terrestrial	crowned	crowned	crowned		Western	Western
Garter Snake	Sparrow	Sparrow	Sparrow		Rattlesnake	Rattlesnake
Western	White-tailed	White-tailed	White-tailed		Western	Western
Toad	Jackrabbit	Jackrabbit	Jackrabbit		Skink	Skink
White-	White-		White-		Western	Western
crowned	throated	White-	throated		Small-footed	Small-footed
Sparrow	Swift	throated Swift	Swift		Myotis	Myotis

Entiat	Lake Chelan	Wenatchee	Methow	Okanogan	Columbia Upper Middle	Crab
	Yellow-		Yellow-		Western	Western
White-tailed	bellied	Woodhouse's	bellied		Terrestrial	Terrestrial
Jackrabbit	Marmot	Toad	Marmot		Garter Snake	Garter Snake
White- throated Swift	Yuma Myotis	Yellow-bellied Marmot	Yuma Myotis		Western Toad	Western Toad
Yellow- bellied Marmot		Yuma Myotis			White- crowned Sparrow	White-tailed Jackrabbit
					White-tailed	White- throated
Yuma Myotis					Jackrabbit	Swift
					White- throated Swift	Woodhouse's Toad
						Yellow-
					Woodhouse's	bellied
					Toad	Marmot
					Yellow-	
					bellied Marmot	Yuma Myotis
					Yuma Myotis	

Table 31. Wildlife species occurrence in riparian wetland habitat in the Columbia Cascade Ecoprovince, Washington (IBIS 2003).

Entiat	Lake Chelan	Wenatchee	Methow	Okanogan	Columbia Upper Middle	Crab
American	American	American	American	American	American	American
Badger	Badger	Badger	Badger	Badger	Badger	Badger
American Beaver	American Beaver	American Beaver	American Beaver	American Beaver	American Beaver	American Beaver
American	American	American	American	American	American	American
Crow	Crow	Crow	Crow	Crow	Crow	Crow
American	American	American	American	American	American	American
Dipper	Dipper	Dipper	Dipper	Dipper	Dipper	Dipper
American Goldfinch	American Goldfinch	American Goldfinch	American Goldfinch	American Goldfinch	American Goldfinch	American Goldfinch
American	American	American	American	American	American	American
Kestrel	Kestrel	Kestrel	Kestrel	Kestrel	Kestrel	Kestrel
American	American	American	American	American	American	American
Marten	Marten	Marten	Marten	Marten	Marten	Redstart
American	American	American	American	American	American	American
Robin	Redstart	Robin	Redstart	Redstart	Redstart	Robin
American	American	American	American	American	American	American
Tree Sparrow	Robin	Tree Sparrow	Robin	Robin	Robin	Tree Sparrow
American	American	Bank	American	American	American	American
Wigeon	Tree Sparrow	Swallow	Tree Sparrow	Tree Sparrow	Tree Sparrow	Wigeon
Bank	American		American	American	American	Bank
Swallow	Wigeon	Barn Owl	Wigeon	Wigeon	Wigeon	Swallow
	Bank		Bank	Bank	Bank	
Barn Owl	Swallow	Barn Swallow	Swallow	Swallow	Swallow	Barn Owl
Barn Swallow	Barn Owl	Barred Owl	Barn Owl	Barn Owl	Barn Owl	Barn Swallow
Barred Owl	Barn Swallow	Belted Kingfisher	Barn Swallow	Barn Swallow	Barn Swallow	Barred Owl
Belted		Big Brown				Belted
Kingfisher	Barred Owl	Bat	Barred Owl	Barred Owl	Barred Owl	Kingfisher
Big Brown	Belted		Belted	Belted	Belted	Big Brown
Bat	Kingfisher	Black Bear	Kingfisher	Kingfisher	Kingfisher	Bat
D D	Big Brown	DI 10 'ff	Big Brown	Big Brown	Big Brown	5 5
Black Bear	Bat	Black Swift	Bat	Bat	Bat	Black Bear
Black Swift	Black Bear	Black-backed Woodpecker	Black Bear	Black Bear	Black Bear	Black-backed Woodpecker
Black-backed		Black-billed				Black-billed
Woodpecker	Black Swift	Magpie	Black Swift	Black Swift	Black Swift	Magpie
Black-billed	Black-backed	Black-capped	Black-backed	Black-backed	Black-backed	Black-capped
Magpie	Woodpecker	Chickadee	Woodpecker	Woodpecker	Woodpecker	Chickadee
Diagraphical	Dlook billed	Black-	Dlook billed	Dlook billed	Dlack billed	Black-
Black-capped	Black-billed	chinned	Black-billed	Black-billed	Black-billed	chinned
Chickadee Black-	Magpie	Hummingbird Black-	Magpie	Magpie	Magpie	Hummingbird Black-
chinned	Black-capped	crowned	Black-capped	Black-capped	Black-capped	crowned
Hummingbird	Chickadee	Night-heron	Chickadee	Chickadee	Chickadee	Night-heron
Black-	Black-	Black-	Black-	Black-	Black-	. ngit noron
crowned	chinned	headed	chinned	chinned	chinned	Black-headed
Night-heron	Hummingbird	Grosbeak	Hummingbird	Hummingbird	Hummingbird	Grosbeak
<u> </u>	Black-	Black-	Black-	Black-	Black-	
Black-headed	crowned	throated	crowned	crowned	crowned	
Grosbeak	Night-heron	Gray Warbler	Night-heron	Night-heron	Night-heron	Blue Grouse
Black-				Black-	Black-	
throated Gray	Black-headed Grosbeak	Blue Grouse	Black-headed Grosbeak	headed Grosbeak	headed Grosbeak	Bobcat

Entiat	Lake Chelan	Wenatchee	Methow	Okanogan	Columbia Upper Middle	Crab
	Black-		Black-		5	
Dius Crauss	throated Gray Warbler	Bobcat	throated Gray	Divo Crouse	Black-tailed	Dobolink
Blue Grouse	vvarbier	Bobcat	Warbler	Blue Grouse	Deer Black-	Bobolink
		Bohemian			throated	Bohemian
Bobcat	Blue Grouse	Waxwing	Blue Grouse	Bobcat	Gray Warbler	Waxwing
Bohemian	Dide Glouse	Brewer's	Blue Glouse	Борсаг	Gray Warbler	Brewer's
Waxwing	Bobcat	Blackbird	Bobcat	Bobolink	Blue Grouse	Blackbird
Brewer's	Dobcat	Brown	Dobcat	Bohemian	Dide Grouse	Brown
Blackbird	Bobolink	Creeper	Bobolink	Waxwing	Bobcat	Creeper
Diackbild	DODOMIK	Brown-	DODOMIK	vvaxviiig	Dobcat	Brown-
Brown	Bohemian	headed	Bohemian	Brewer's		headed
Creeper	Waxwing	Cowbird	Waxwing	Blackbird	Bobolink	Cowbird
Brown-	vvaxviiig	OOWDIIG	vvaxwing	DidCKDII'd	DODOMIN	OOWDIIG
headed	Brewer's		Brewer's	Brown	Bohemian	
Cowbird	Blackbird	Bullfrog	Blackbird	Creeper	Waxwing	Bullfrog
OOWDIIG	Didokbird	Daining	Didokbird	Brown-	vvaxviiig	Dailiog
	Brown	Bullock's	Brown	headed	Brewer's	Bullock's
Bullfrog	Creeper	Oriole	Creeper	Cowbird	Blackbird	Oriole
Dailirog	Brown-	Official	Brown-	COWDIIG	Diackbild	Offoic
Bullock's	headed	Bushy-tailed	headed		Brown	Bushy-tailed
Oriole	Cowbird	Woodrat	Cowbird	Bullfrog	Creeper	Woodrat
Officie	COWDIIG	vvoodrat	COWDIIG	Dulliog	Brown-	vvoodiat
Bushy-tailed		California		Bullock's	headed	California
Woodrat	Bullfrog	Myotis	Bullfrog	Oriole	Cowbird	Myotis
California	Bullock's	California	Bullock's	Bushy-tailed	Cowbiid	California
	Oriole	Quail	Oriole	Woodrat	Bullfrog	Quail
Myotis California	Bushy-tailed	Calliope	Bushy-tailed	California	Bullock's	Calliope
Quail	Woodrat	Hummingbird	Woodrat	Myotis	Oriole	Hummingbird
Calliope	California	Canada	California	California	Bushy-tailed	Canada
Hummingbird	Myotis	Goose	Myotis	Quail	Woodrat	Goose
Canada	California	Canyon	California	Calliope	California	Goose
Goose	Quail	Wren	Quail	Hummingbird	Myotis	Canyon Wren
Goose	Calliope	Cascade	Calliope	Canada	California	Carryon Wien
Canyon Wren	Hummingbird	Frog	Hummingbird	Goose	Quail	Finch
Cascade	Canada	Cassin's	Canada	Canyon	Calliope	Cassin's
	Goose	Finch	Goose	Wren	Hummingbird	Vireo
Frog Cassin's	Goose	Cassin's	Goose	Cascade	Canada	Cedar
Finch	Canyon Wren	Vireo	Canyon Wren	Frog	Goose	Waxwing
Cassin's	<u> </u>	-		Cassin's	_	O
Vireo	Cascade Frog	Cedar Waxwing	Frog	Finch	Canyon Wren	Chipping Sparrow
Cedar	Cassin's	Chipping	Cassin's	Cassin's	Cascade	Sparrow
Waxwing	Finch	Sparrow	Finch	Vireo	Frog	Chukar
Chipping	Cassin's	ораноw	Cassin's	Cedar	Cassin's	Jilukai
Sparrow	Vireo	Chukar	Vireo	Waxwing	Finch	Cliff Swallow
Opariow	Cedar	Oriukai	Cedar	Chipping	Cassin's	JIII JWAIIUW
Chukar	Waxwing	Cliff Swallow	Waxwing	Sparrow	Vireo	Coast Mole
Oliukal	Chipping	Cilli Swallow	Chipping	Opariow	Cedar	Columbia
Cliff Swallow	Sparrow	Coast Mole	Sparrow	Chukar	Waxwing	Spotted Frog
OIIII SWAIIUW	Opariow	COAST MICH	Opariow	Oriunai	vvanwiiiy	Columbian
		Columbia			Chipping	Ground
Coast Mole	Chukar	Spotted Frog	Chukar	Cliff Swallow	Sparrow	Squirrel
COAST MICH	Oliukai		Oliukai	Cilli Swallow	Sparrow	Squiitei
Columbia		Columbian				Common
	Cliff Swallow	Ground Squirrel	Cliff Swallow	Coast Mole	Chukar	Garter Snake
Spotted Frog	CIIII SWAIIOW	Squiitel	CIIII SWallOW	COAST MIDIE	Cilukai	Garter Strake
Columbian Ground		Columbian		Columbia		Common
	Coast Mole	Columbian	Coast Mole	Columbia	Cliff Swallow	Common
Squirrel	COASI MOIE	Mouse	COASI MOLE	Spotted Frog	Cilli Swallow	Merganser

Entiat	Lake Chelan	Wenatchee	Methow	Okanogan	Columbia Upper Middle	Crab
Calumahian	Calumahia	Camana an	Calumahia	Columbian		Common
Columbian Mouse	Columbia Spotted Frog	Common Garter Snake	Columbia Spotted Frog	Ground Squirrel	Coast Mole	Common Nighthawk
Wiouse	Columbian	Garter Shake	Columbian	Squiirei	Coast Mole	Nigritiawk
Common	Ground	Common	Ground	Columbian	Columbia	Common
Garter Snake	Squirrel	Merganser	Squirrel	Mouse	Spotted Frog	Porcupine
		J			Columbian	
Common	Columbian	Common	Columbian	Common	Ground	Common
Merganser	Mouse	Nighthawk	Mouse	Garter Snake	Squirrel	Raven
Common	Common	Common	Common	Common	Columbian	Common
Nighthawk	Garter Snake	Porcupine	Garter Snake	Merganser	Mouse	Redpoll
Common Porcupine	Common	Common Raven	Common	Common Nighthawk	Common Garter Snake	Common Yellowthroat
Common	Merganser Common	Common	Merganser Common	Common	Common	Cooper's
Raven	Nighthawk	Redpoll	Nighthawk	Porcupine	Merganser	Hawk
Common	Common	Common	Common	Common	Common	Cordilleran
Redpoll	Porcupine	Yellowthroat	Porcupine	Raven	Nighthawk	Flycatcher
Common	Common	Cooper's	Common	Common	Common	
Yellowthroat	Raven	Hawk	Raven	Redpoll	Porcupine	Coyote
Cooper's	Common	Cordilleran	Common	Common	Common	Dark-eyed
Hawk	Redpoll	Flycatcher	Redpoll	Yellowthroat	Raven	Junco
Cordilleran	Common		Common	Cooper's	Common	
Flycatcher	Yellowthroat	Coyote	Yellowthroat	Hawk	Redpoll	Deer Mouse
	Cooper's	Crooning	Cooper's	Cordilleran	Common	Double- crested
Coyote	Cooper's Hawk	Creeping Vole	Cooper's Hawk	Flycatcher	Yellowthroat	Cormorant
Creeping	Cordilleran	Dark-eyed	Cordilleran	Tycatorici	Cooper's	Downy
Vole	Flycatcher	Junco	Flycatcher	Coyote	Hawk	Woodpecker
Dark-eyed				Creeping	Cordilleran	Dusky
Junco	Coyote	Deer Mouse	Coyote	Vole	Flycatcher	Flycatcher
	Creeping	Downy	Creeping	Dark-eyed		Eastern
Deer Mouse	Vole	Woodpecker	Vole	Junco	Coyote	Cottontail
Downy	Dark-eyed	Dusky	Dark-eyed	D M.	Creeping	Eastern
Woodpecker	Junco	Flycatcher Eastern	Junco	Deer Mouse	Vole	Kingbird
Dusky Flycatcher	Deer Mouse	Cottontail	Deer Mouse	Downy Woodpecker	Dark-eyed Junco	Ermine
Eastern	Deer Mouse	Eastern	Downy	Dusky	Julico	European
Kingbird	Woodpecker	Kingbird	Woodpecker	Flycatcher	Deer Mouse	Starling
9~		·g	Trocuposito.	yeare.re.	Double-	
	Dusky		Dusky	Eastern Fox	crested	Evening
Ermine	Flycatcher	Ermine	Flycatcher	Squirrel	Cormorant	Grosbeak
European	Eastern Fox	European	Eastern Fox	Eastern	Downy	Flammulated
Starling	Squirrel	Starling	Squirrel	Kingbird	Woodpecker	Owl
Evening	Eastern	Evening	Eastern	-	Dusky	F
Grosbeak	Kingbird	Grosbeak	Kingbird	Ermine	Flycatcher	Fox Sparrow
Fisher	Ermine	Fisher	Ermine	European Starling	Eastern Cottontail	Fringed
Flammulated	European	Flammulated	European	Evening	Eastern Fox	Myotis
Owl	Starling	Owl	Starling	Grosbeak	Squirrel	Golden Eagle
÷ · · ·						Golden-
	Evening		Evening		Eastern	crowned
Fox Sparrow	Grosbeak	Fox Sparrow	Grosbeak	Fisher	Kingbird	Kinglet
						Golden-
						mantled
Fringed		Fringed		Flammulated		Ground
Myotis	Fisher	Myotis	Fisher	Owl	Ermine	Squirrel
Oaldon FI	Flammulated	Coldon Family	Flammulated		European	Gopher
Golden Eagle	Owl	Golden Eagle	Owl	Fox Sparrow	Starling	Snake

Entiat	Lake Chelan	Wenatchee	Methow	Okanogan	Columbia Upper Middle	Crab
Golden-		Golden-				
crowned	F. 0	crowned	F	Fringed	Evening	0
Kinglet	Fox Sparrow	Kinglet	Fox Sparrow	Myotis	Grosbeak	Gray Catbird
Gopher Snake	Fringed Myotis	Gopher Snake	Fringed Myotis	Coldon Eagla	Eighor	Croy lov
Silake	IVIYOUS	Silake	iviyotis	Golden Eagle Golden-	Fisher	Gray Jay
				crowned	Flammulated	Great Basin
Gray Catbird	Golden Eagle	Gray Catbird	Golden Eagle	Kinglet	Owl	Spadefoot
City Catolia	Colden Edgic	Cray Catona	Colden Edgle	Golden-	OWI	Opadoloot
	Golden-		Golden-	mantled		
	crowned		crowned	Ground		Great Blue
Gray Jay	Kinglet	Gray Jay	Kinglet	Squirrel	Fox Sparrow	Heron
	Golden-		Golden-			
	mantled		mantled			
Great Basin	Ground	Great Basin	Ground	Gopher	Fringed	
Spadefoot	Squirrel	Spadefoot	Squirrel	Snake	Myotis	Great Egret
Great Blue	Gopher	Great Blue	Gopher			Great Horned
Heron	Snake	Heron	Snake	Gray Catbird	Golden Eagle	Owl
0		0			Golden-	0
Great Horned	Gray Catbird	Great Horned	Cray Cathind	Cray lay	crowned	Greater
Owl	Gray Calbird	Owl	Gray Catbird	Gray Jay	Kinglet Golden-	Yellowlegs
					mantled	
Greater		Greater		Great Basin	Ground	Green-
Yellowlegs	Gray Jay	Yellowlegs	Gray Jay	Spadefoot	Squirrel	winged Teal
Green-	Great Basin	Green-	Great Basin	Great Blue	Gopher	Hairy
winged Teal	Spadefoot	winged Teal	Spadefoot	Heron	Snake	Woodpecker
gearean	Great Blue	gearea	Great Blue	Great Horned		
Grizzly Bear	Heron	Grizzly Bear	Heron	Owl	Gray Catbird	Heather Vole
Hairy	Great Horned	Hairy	Great Horned	Greater		Hermit
Woodpecker	Owl	Woodpecker	Owl	Yellowlegs	Gray Jay	Thrush
Harlequin	Greater	Harlequin	Greater	Green-	Great Basin	
Duck	Yellowlegs	Duck	Yellowlegs	winged Teal	Spadefoot	Hoary Bat
	Green-		Green-	0	Great Blue	Hooded
Heather Vole	winged Teal	Heather Vole	winged Teal	Grizzly Bear	Heron	Merganser
Hermit	Orik Daar	Hermit	OriIII Daar	Hairy	O t t	Harra Final
Thrush	Grizzly Bear	Thrush	Grizzly Bear	Woodpecker Harlequin	Great Egret Great Horned	House Finch
Hoary Bat	Hairy Woodpecker	Hoary Bat	Hairy Woodpecker	Duck	Owl	House Wren
Hooded	Harlequin	Hooded	Harlequin	Duck	Greater	Tiouse Wieii
Merganser	Duck	Merganser	Duck	Heather Vole	Yellowlegs	Killdeer
Weiganoei	Buok	Weiganoei	Duok	Hermit	Green-	Lazuli
House Finch	Heather Vole	House Finch	Heather Vole	Thrush	winged Teal	Bunting
	Hermit		Hermit		J	Least
House Wren	Thrush	House Wren	Thrush	Hoary Bat	Grizzly Bear	Chipmunk
				Hooded	Hairy	Lesser
Killdeer	Hoary Bat	Killdeer	Hoary Bat	Merganser	Woodpecker	Yellowlegs
Lazuli	Hooded	Lazuli	Hooded		Harlequin	Lewis's
Bunting	Merganser	Bunting	Merganser	House Finch	Duck	Woodpecker
Least		Least				Lincoln's
Chipmunk	House Finch	Chipmunk	House Finch	House Wren	Heather Vole	Sparrow
Lesser	11. 34.	Lesser	11	1231.1	Hermit	Little Brown
Yellowlegs	House Wren	Yellowlegs	House Wren	Killdeer	Thrush	Myotis
Lewis's	Killdoor	Lewis's	Killdoo-	Lazuli	Hoon, Dot	Long-eared
Woodpecker	Killdeer	Woodpecker	Killdeer	Bunting	Hoary Bat	Myotis
Lincoln's	Lazuli	Lincoln's	Lazuli	Least	Hooded	Long-eared Owl
Sparrow	Bunting	Sparrow	Bunting	Chipmunk	Merganser	
Little Brown	Least	Little Brown	Least	Lesser	House Finch	Long-legged

Entiat	Lake Chelan	Wenatchee	Methow	Okanogan	Columbia Upper Middle	Crab
Myotis	Chipmunk	Myotis	Chipmunk	Yellowlegs		Myotis
Long-eared Myotis	Lesser Yellowlegs	Long-eared Myotis	Lesser Yellowlegs	Lewis's Woodpecker	House Wren	Long-tailed Vole
Long-eared Owl	Lewis's Woodpecker	Long-eared Owl	Lewis's Woodpecker	Lincoln's Sparrow	Killdeer	Long-tailed Weasel
Long-legged Myotis	Lincoln's Sparrow	Long-legged Myotis	Lincoln's Sparrow	Little Brown Myotis	Lazuli Bunting	Long-toed Salamander
Long-tailed Vole	Little Brown Myotis	Long-tailed Vole	Little Brown Myotis	Long-eared Myotis	Least Chipmunk	Macgillivray's Warbler
Long-tailed Weasel	Long-eared Myotis	Long-tailed Weasel	Long-eared Myotis	Long-eared Owl	Lesser Yellowlegs	Mallard
Long-toed Salamander	Long-eared Owl	Long-toed Salamander	Long-eared Owl	Long-legged Myotis	Lewis's Woodpecker	Masked Shrew
Macgillivray's Warbler	Long-legged Myotis	Macgillivray's Warbler	Long-legged Myotis	Long-tailed Vole	Lincoln's Sparrow	Meadow Vole
Mallard	Long-tailed Vole	Mallard	Long-tailed Vole	Long-tailed Weasel	Little Brown Myotis	Mink
Masked Shrew	Long-tailed Weasel	Masked Shrew	Long-tailed Weasel	Long-toed Salamander	Long-eared Myotis	Montane Shrew
Meadow Vole	Long-toed Salamander	Mink	Long-toed Salamander	Macgillivray's Warbler	Long-eared Owl	Montane Vole
Mink	Macgillivray's Warbler	Montane Shrew	Macgillivray's Warbler	Mallard	Long-legged Myotis	Moose
Montane Shrew	Mallard	Montane Vole	Mallard	Masked Shrew	Long-tailed Vole	Mountain Bluebird
Montane Vole	Masked Shrew	Mountain Bluebird	Masked Shrew	Meadow Vole	Long-tailed Weasel	Mountain Chickadee
Mountain Bluebird	Meadow Vole	Mountain Chickadee	Meadow Vole	Mink	Long-toed Salamander	Mountain Lion
Mountain Chickadee	Mink	Mountain Lion	Mink	Montane Shrew	Macgillivray's Warbler	Mourning Dove
Mountain Lion	Montane Shrew	Mourning Dove	Montane Shrew	Montane Vole	Mallard	Mule Deer
Mourning Dove	Montane Vole	Mule Deer	Montane Vole	Moose	Masked Shrew	Muskrat
Mule Deer	Moose	Muskrat	Moose	Mountain Bluebird	Meadow Vole	Nashville Warbler
Muskrat	Mountain Bluebird	Nashville Warbler	Mountain Bluebird	Mountain Chickadee	Mink	Northern Alligator Lizard
Nashville Warbler	Mountain Chickadee	Northern Alligator Lizard	Mountain Chickadee	Mountain Lion	Montane Shrew	Northern Flicker
Northern Alligator Lizard	Mountain Lion	Northern Flicker	Mountain Lion	Mourning Dove	Montane Vole	Northern Flying Squirrel
Northern Flicker	Mourning Dove	Northern Flying Squirrel	Mourning Dove	Mule Deer	Moose	Northern Goshawk
Northern Flying Squirrel	Mule Deer	Northern Goshawk	Mule Deer	Muskrat	Mountain Bluebird	Northern Harrier
Northern Goshawk	Muskrat	Northern Harrier	Muskrat	Nashville Warbler	Mountain Chickadee	Northern Leopard Frog
Northern Harrier	Nashville Warbler	Northern Pocket Gopher	Nashville Warbler	Northern Alligator Lizard	Mountain Lion	Northern Pocket Gopher

Lake Chelan	Wenatchee	Methow	Okanogan	Columbia Upper Middle	Crab
Northern Alligator Lizard	Northern Pygmy-owl	Northern Alligator Lizard	Northern Flicker	Mourning Dove	Northern Pygmy-owl
Northern Flicker	Northern River Otter	Northern Flicker	Northern Flying Squirrel	Muskrat	Northern River Otter
Northern Flying Squirrel	Northern Rough- winged Swallow	Northern Flying Squirrel	Northern Goshawk	Nashville Warbler	Northern Rough- winged Swallow
Northern Goshawk	Northern Saw-whet Owl	Northern Goshawk	Northern Harrier	Northern Alligator Lizard	Northern Saw-whet Owl
Northern Harrier	Northwestern Salamander	Northern Harrier	Northern Pocket Gopher	Northern Flicker	Northern Waterthrush
Northern Pocket Gopher	Olive-sided Flycatcher	Northern Pocket Gopher	Northern Pygmy-owl	Northern Flying Squirrel	Olive-sided Flycatcher
Northern Pygmy-owl	Orange- crowned Warbler	Northern Pygmy-owl	Northern River Otter	Northern Goshawk	Orange- crowned Warbler
Northern River Otter	Osprey	Northern River Otter	Northern Rough- winged Swallow	Northern Harrier	Osprey
Rough- winged Swallow	Pacific Chorus (Tree) Frog	Rough- winged Swallow	Northern Saw-whet Owl	Northern Leopard Frog	Pacific Chorus (Tree) Frog
Saw-whet Owl	Jumping Mouse	Saw-whet Owl	Northern Waterthrush	Pocket Gopher	Painted Turtle
Northern Waterthrush	Pacific Water Shrew	Northern Waterthrush	Flycatcher	Northern Pygmy-owl	Pallid Bat
Olive-sided Flycatcher	Painted Turtle	Olive-sided Flycatcher	crowned Warbler	Northern River Otter	Pied-billed Grebe
Orange- crowned Warbler	Pallid Bat	Orange- crowned Warbler	Osprey	Northern Rough- winged Swallow	Pileated Woodpecker
Osprey	Pied-billed Grebe	Osprey	Chorus (Tree) Frog	Northern Saw-whet Owl	Pine Siskin
Chorus (Tree) Frog	Pileated Woodpecker	Chorus (Tree) Frog	Pacific Jumping Mouse	Northern Waterthrush	Prairie Falcon
Jumping Mouse	Pine Siskin	Jumping Mouse	Painted Turtle	Northwestern Salamander	Pygmy Nuthatch
Shrew	Falcon	Shrew	Pallid Bat	Flycatcher	Raccoon
Painted Turtle	Pygmy Nuthatch	Painted Turtle	Pied-billed Grebe	crowned Warbler	Racer Red Crossbill
	Northern Alligator Lizard Northern Flicker Northern Flying Squirrel Northern Goshawk Northern Harrier Northern Pocket Gopher Northern Pygmy-owl Northern River Otter Northern Rough-winged Swallow Northern Saw-whet Owl Northern Saw-whet Owl Northern Vaterthrush Olive-sided Flycatcher Orange- crowned Warbler Osprey Pacific Chorus (Tree) Frog Pacific Jumping Mouse Pacific Water Shrew Painted	Northern Alligator Lizard Northern Pygmy-owl Northern Flicker Northern Flicker Northern Rough- winged Squirrel Northern Saw-whet Goshawk Northern Pocket Gopher Northern Pocket Pacific Swallow (Tree) Frog Northern Waterthrush Northern Pacific Swallow (Tree) Frog Northern Waterthrush Nouse Northern Pacific Water Waterthrush Pacific Water Waterthrush Pied-billed Grebe Pacific Chorus (Tree) Frog Pacific Jumping Mouse Pileated Woodpecker Pacific Jumping Mouse Pine Siskin Pacific Water Shrew Prairie Falcon Painted Pygmy Turtle Pygmy Nuthatch	Northern Alligator Lizard Northern Alligator Lizard Northern Pygmy-owl Lizard Northern Flicker Northern River Otter Northern Flying Squirrel Northern Saw-whet Goshawk Northern Harrier Northern Harrier Northern Harrier Northern Harrier Northern Harrier Northern Harrier Northern Horthern Pocket Gopher Flycatcher Gopher Flycatcher Flycatcher Orange- crowned Warbler Northern Rough- winged Swallow Northern River Otter Northern Rough- winged Swallow Northern Rough- Worthern Rough- Worthern Saw-whet Owl Northern Pacific Swallow Northern Saw-whet Owl N	Northern Alligator Lizard Pygmy-owl Lizard Northern Flicker Northern Flicker Northern Flicker River Otter Flicker Northern Flying Squirrel Northern Soshawk Northern Soshawk Northern Northern Saw-whet Goshawk Northern Northern Northern Northern Northern Saw-whet Goshawk Northern Northern Northern Northern Northern Northern Northern Harrier Salamander Pocket Gopher Flycatcher Flygmy-owl Northern Pogmy-owl Northern Northern Pygmy-owl Northern Northern Northern Pogmy-owl Northern Pogmy-owl Northern Northern Northern Pogmy-owl Northern Northern Northern Pogmy-owl Northern Northern Northern Northern Northern Pogmy-owl Northern Nort	Northern Alligator Lizard Pygmy-owl Lizard Flicker Dove Northern Rough- River Otter Saw-whet Orange- crowned Warbler Pygmy-owl Warbern Pygmy-owl Pacific Water Saw-whet Owl Warbern Pygmy-owl Pacific Pycatcher Pygmy-owl Pacific Pycatcher Pygmy-owl Pacific Pycatcher Pacific Pycatcher Pygmy-owl Pygmy-owl Pygmy-owl Pacific Pycatcher Pygmy-owl P

Entiat	Lake Chelan	Wenatchee	Methow	Okanogan	Columbia Upper Middle	Crab
				Woodpecker		
					Pacific	
_	Pied-billed	_	Pied-billed		Chorus	
Racer	Grebe	Racer	Grebe	Pine Siskin	(Tree) Frog	Red fox
	Director I		Director I	D	Pacific	D. H
Red Crossbill	Pileated	Red Crossbill	Pileated	Prairie Falcon	Jumping Mouse	Red-breasted Nuthatch
Red Crossbill	Woodpecker	Red Crossbill	Woodpecker	Pygmy	Pacific Water	Red-eyed
Red Fox	Pine Siskin	Red Fox	Pine Siskin	Nuthatch	Shrew	Vireo
Red-breasted	Prairie	Red-breasted	Prairie	radiatori	Painted	Red-naped
Nuthatch	Falcon	Nuthatch	Falcon	Raccoon	Turtle	Sapsucker
Red-breasted	Pygmy	Red-breasted	Pygmy			Red-tailed
Sapsucker	Nuthatch	Sapsucker	Nuthatch	Racer	Pallid Bat	Hawk
Red-eyed		Red-eyed			Pied-billed	Red-winged
Vireo	Raccoon	Vireo	Raccoon	Red Crossbill	Grebe	Blackbird
Red-naped		Red-naped			Pileated	Ring-necked
Sapsucker	Racer	Sapsucker	Racer	Red Fox	Woodpecker	Duck
Red-tailed	D 10 1 111	Red-tailed	D 10 13	Red-breasted	D. O. I.	Ring-necked
Hawk	Red Crossbill	Hawk	Red Crossbill	Nuthatch	Pine Siskin	Pheasant
Red-winged	Dod Foy	Red-winged	Dod Foy	Red-breasted	Prairie	Rocky
Blackbird	Red Fox Red-breasted	Blackbird	Red Fox Red-breasted	Sapsucker Red-eyed	Falcon	Mountain Elk
Ring-necked Duck	Nuthatch	Ring-necked Duck	Nuthatch	Vireo	Pygmy Nuthatch	Rough- legged Hawk
Ring-necked	Red-breasted	Ring-necked	Red-breasted	Red-naped	Nutriatori	legged Hawk
Pheasant	Sapsucker	Pheasant	Sapsucker	Sapsucker	Raccoon	Rubber Boa
THOUGHT	Сироионог	Tricacant	Сироионог	Сироионог	raccoon	Ruby-
Rocky	Red-eyed	Rocky	Red-eyed	Red-tailed		crowned
Mountain Elk	Vireo	Mountain Elk	Vireo	Hawk	Racer	Kinglet
Rough-	Red-naped	Rough-	Red-naped	Red-winged		Ruffed
legged Hawk	Sapsucker	legged Hawk	Sapsucker	Blackbird	Red Crossbill	Grouse
Rough-	Red-tailed	Rough-	Red-tailed	Ring-necked		Rufous
skinned Newt	Hawk	skinned Newt	Hawk	Duck	Red Fox	Hummingbird
	Red-winged		Red-winged	Ring-necked	Red-breasted	Savannah
Rubber Boa	Blackbird	Rubber Boa	Blackbird	Pheasant	Nuthatch	Sparrow
Ruby-	Diamondo	Ruby-	Dina nadad	Dealer	Dad basastad	0
crowned	Ring-necked	crowned	Ring-necked Duck	Rocky	Red-breasted	Say's
Kinglet Ruffed	Duck Ring-necked	Kinglet Ruffed	Ring-necked	Mountain Elk Rough-	Sapsucker Red-eyed	Phoebe Sharptail
Grouse	Pheasant	Grouse	Pheasant	legged Hawk	Vireo	Snake
Rufous	Rocky	Rufous	Rocky	legged Hawk	Red-naped	Sharp-tailed
Hummingbird	Mountain Elk	Hummingbird	Mountain Elk	Rubber Boa	Sapsucker	Grouse
				Ruby-	Соргания	0.0000
Savannah	Rough-	Savannah	Rough-	crowned	Red-tailed	Silver-haired
Sparrow	legged Hawk	Sparrow	legged Hawk	Kinglet	Hawk	Bat
Say's	Rough-	Say's	Rough-	Ruffed	Red-winged	Snowshoe
Phoebe	skinned Newt	Phoebe	skinned Newt	Grouse	Blackbird	Hare
Sharptail		Sharptail		Rufous	Ring-necked	Solitary
Snake	Rubber Boa	Snake	Rubber Boa	Hummingbird	Duck	Sandpiper
Observation to the state of	Ruby-		Ruby-	0	Diam'r de d	0
Sharp-tailed	crowned	Shrew-mole	crowned	Savannah	Ring-necked	Song
Grouse	Kinglet	SHIEW-HIDE	Kinglet	Sparrow	Pheasant	Sparrow Southern
	Ruffed	Silver-haired	Ruffed	Say's	Rough-	Red-backed
Shrew-mole	Grouse	Bat	Grouse	Phoebe	legged Hawk	Vole
Silver-haired	Rufous	Snowshoe	Rufous	Sharp-tailed	Rough-	
Bat	Hummingbird	Hare	Hummingbird	Grouse	skinned Newt	Spotted Bat
Snowshoe	Savannah	Solitary	Savannah	Silver-haired		Spotted
Hare	Sparrow	Sandpiper	Sparrow	Bat	Rubber Boa	Sandpiper

Entiat	Lake Chelan	Wenatchee	Methow	Okanogan	Columbia Upper Middle	Crab
Solitary	Say's	Song	Say's	Snowshoe	Ruby- crowned	Spotted
Sandpiper	Phoebe	Sparrow	Phoebe	Hare	Kinglet	Towhee
- Cuup.pc.		Southern		110.10	- tg.ot	
Song	Sharptail	Alligator	Sharptail	Solitary	Ruffed	
Sparrow	Snake	Lizard	Snake	Sandpiper	Grouse	Steller's Jay
Southern		Southern				
Red-backed	Sharp-tailed	Red-backed	Sharp-tailed	Song	Rufous	Striped
Vole	Grouse	Vole	Grouse	Sparrow Southern	Hummingbird	Skunk
				Red-backed	Savannah	Swainson's
Spotted Bat	Shrew-mole	Spotted Bat	Shrew-mole	Vole	Sparrow	Hawk
Spotted	Silver-haired	Spotted	Silver-haired		Say's	Swainson's
Sandpiper	Bat	Sandpiper	Bat	Spotted Bat	Phoebe	Thrush
Spotted	Snowshoe	Spotted	Snowshoe	Spotted	Sharptail	Tiger
Towhee	Hare	Towhee	Hare	Sandpiper	Snake	Salamander
Otallaria Iau	Solitary	Otaliania Iau	Solitary	Spotted	Sharp-tailed	Townsend's
Steller's Jay Striped	Sandpiper Song	Steller's Jay Striped	Sandpiper Song	Towhee	Grouse	Big-eared Bat Townsend's
Skunk	Sparrow	Skunk	Sparrow	Steller's Jay	Shrew-mole	Solitaire
OKUTIK	Southern	OKUIIK	Southern	Stoller 5 day	Chiew mole	Contaire
Swainson's	Red-backed	Swainson's	Red-backed	Striped	Silver-haired	Townsend's
Hawk	Vole	Hawk	Vole	Skunk	Bat	Warbler
Swainson's		Swainson's		Swainson's	Snowshoe	
Thrush	Spotted Bat	Thrush	Spotted Bat	Hawk	Hare	Tree Swallow
Talled Face	Spotted	Talled Face	Spotted	Swainson's	Solitary	Turkey
Tailed Frog Three-toed	Sandpiper Spotted	Tailed Frog Three-toed	Sandpiper Spotted	Thrush	Sandpiper Song	Vulture Vagrant
Woodpecker	Towhee	Woodpecker	Towhee	Tailed Frog	Sparrow	Shrew
**************************************	Townso	**************************************	Townso	ranoarrog	Southern	C.II.G.
Tiger		Tiger		Three-toed	Alligator	
Salamander	Steller's Jay	Salamander	Steller's Jay	Woodpecker	Lizard	Vaux's Swift
		Townsend's			Southern	
Townsend's Big-eared Bat	Striped	Big-eared	Striped	Tiger	Red-backed	Voor
big-eared bat	Skunk	Bat	Skunk	Salamander Townsend's	Vole	Veery
Townsend's	Swainson's	Townsend's	Swainson's	Big-eared		Violet-green
Solitaire	Hawk	Solitaire	Hawk	Bat	Spotted Bat	Swallow
Townsend's	Swainson's	Townsend's	Swainson's	Townsend's	Spotted	Virginia
Warbler	Thrush	Warbler	Thrush	Solitaire	Sandpiper	Opossum
				Townsend's	Spotted	Warbling
Tree Swallow	Tailed Frog	Tree Swallow	Tailed Frog	Warbler	Towhee	Vireo
Trowbridge's	Three-toed	Trowbridge's Shrew	Three-toed Woodpecker	Troo Swallow	Stollor's lay	Water Shrew
Shrew Turkey	Woodpecker Tiger	Turkey	Tiger	Tree Swallow Trowbridge's	Steller's Jay Striped	Western
Vulture	Salamander	Vulture	Salamander	Shrew	Skunk	Bluebird
	5			2111211		Western
Vagrant	Townsend's	Vagrant	Townsend's	Turkey	Swainson's	Harvest
Shrew	Big-eared Bat	Shrew	Big-eared Bat	Vulture	Hawk	Mouse
	Tanaga a		Tavers "	\/a===+	Coursi-service	Western
Vauy's Swift	Townsend's	Vaux's Swift	Townsend's Solitaire	Vagrant	Swainson's	Jumping
Vaux's Swift	Solitaire Townsend's	vaux 5 SWIII	Townsend's	Shrew	Thrush	Mouse Western
Veery	Warbler	Veery	Warbler	Vaux's Swift	Tailed Frog	Pipistrelle
Violet-green		Violet-green			Three-toed	Western
Swallow	Tree Swallow	Swallow	Tree Swallow	Veery	Woodpecker	Rattlesnake
Virginia	Trowbridge's	Virginia	Trowbridge's	Violet-green	Tiger	Western
Opossum	Shrew	Opossum	Shrew	Swallow	Salamander	Screech-owl

Entiat	Lake Chelan	Wenatchee	Methow	Okanogan	Columbia Upper Middle	Crab
\A/ - 1.15		\A/- 1.15		NAC ALL .	Townsend's	Western
Warbling Vireo	Turkey Vulture	Warbling Vireo	Turkey Vulture	Warbling Vireo	Big-eared Bat	Small-footed Myotis
VIIEO	Vagrant	VIIEO	Vagrant	VIIEO	Townsend's	Western
Water Shrew	Shrew	Water Shrew	Shrew	Water Shrew	Solitaire	Tanager
vvater ernew	C.III CVI	vvator ornew	oou	Water errew	Containe	Western
					Townsend's	Terrestrial
Water Vole	Vaux's Swift	Water Vole	Vaux's Swift	Water Vole	Warbler	Garter Snake
Western		Western		Western		Western
Bluebird	Veery	Bluebird	Veery	Bluebird	Tree Swallow	Toad
Western		Western		Western		
Harvest	Violet-green	Harvest	Violet-green	Harvest	Trowbridge's	Western
Mouse	Swallow	Mouse	Swallow	Mouse	Shrew	Wood-pewee
Western	\/inaiaia	Western	\/inninin	Western	Totalogo	White-
Jumping	Virginia	Jumping	Virginia	Jumping	Turkey	breasted
Mouse	Opossum	Mouse	Opossum	Mouse	Vulture	Nuthatch White-
Western	Warbling	Western	Warbling	Western	Vagrant	headed
Pipistrelle	Vireo	Pipistrelle	Vireo	Pipistrelle	Shrew	Woodpecker
Western	VIICO	Western	VIICO	Western	Sillew	White-tailed
Rattlesnake	Water Shrew	Rattlesnake	Water Shrew	Rattlesnake	Vaux's Swift	Jackrabbit
Western	Water officw	Western	Water officw	Western	Vaax 3 OWIII	White-
Screech-owl	Water Vole	Screech-owl	Water Vole	Screech-owl	Veery	throated Swift
Western	vater voic	Western	vater vere	Western	VCCIY	tinoatoa ovint
Small-footed	Western	Small-footed	Western	Small-footed	Violet-green	
Myotis	Bluebird	Myotis	Bluebird	Myotis	Swallow	Wild Turkey
,	Western	,	Western	,		
Western	Harvest	Western	Harvest	Western	Virginia	Willow
Tanager	Mouse	Tanager	Mouse	Tanager	Opossum	Flycatcher
Western	Western	Western	Western	Western		
Terrestrial	Jumping	Terrestrial	Jumping	Terrestrial	Warbling	Wilson's
Garter Snake	Mouse	Garter Snake	Mouse	Garter Snake	Vireo	Warbler
Western	Western	Western	Western	Western		
Toad	Pipistrelle	Toad	Pipistrelle	Toad	Water Shrew	Winter Wren
Western	Western	Western	Western	Western		
Wood-pewee	Rattlesnake	Wood-pewee	Rattlesnake	Wood-pewee	Water Vole	Wood Duck
White-		White-		White-		
breasted	Western	breasted	Western	breasted	Western	Woodhouse's
Nuthatch	Screech-owl	Nuthatch White-	Screech-owl Western	Nuthatch	Bluebird	Toad
White-	Western Small-footed	crowned	Small-footed	White-	Western Harvest	Yellow
crowned Sparrow	Myotis	Sparrow	Myotis	crowned Sparrow	Mouse	Warbler
White-	iviyotis	White-	iviyotis	White-	Western	Yellow-
headed	Western	headed	Western	headed	Jumping	bellied
Woodpecker	Tanager	Woodpecker	Tanager	Woodpecker	Mouse	Marmot
Trocuposito.	Western	1100upoono.	Western			Yellow-
White-tailed	Terrestrial	White-tailed	Terrestrial	White-tailed	Western	breasted
Jackrabbit	Garter Snake	Jackrabbit	Garter Snake	Jackrabbit	Pipistrelle	Chat
		White-		White-		
White-	Western	throated	Western	throated	Western	Yellow-pine
throated Swift	Toad	Swift	Toad	Swift	Rattlesnake	Chipmunk
						Yellow-
	Western		Western		Western	rumped
Wild Turkey	Wood-pewee	Wild Turkey	Wood-pewee	Wild Turkey	Screech-owl	Warbler
	White-		White-		Western	
Williamson's	breasted	Williamson's	breasted	Williamson's	Small-footed	
Sapsucker	Nuthatch	Sapsucker	Nuthatch	Sapsucker	Myotis	Yuma Myotis
Willow	White-	Willow	White-	Willow	Western	1

Entiat	Lake Chelan	Wenatchee	Methow	Okanogan	Columbia Upper Middle	Crab
Flycatcher	crowned Sparrow	Flycatcher	crowned Sparrow	Flycatcher	Tanager	
Wilson's Warbler	White- headed Woodpecker	Wilson's Warbler	White- headed Woodpecker	Wilson's Warbler	Western Terrestrial Garter Snake	
Winter Wren	White-tailed Jackrabbit	Winter Wren	White-tailed Jackrabbit	Winter Wren	Western Toad	
Wood Duck	White- throated Swift	Wood Duck	White- throated Swift	Wood Duck	Western Wood-pewee	
Yellow Warbler	Wild Turkey	Woodhouse's Toad	Wild Turkey	Yellow Warbler	White- breasted Nuthatch	
Yellow- bellied Marmot	Williamson's Sapsucker	Yellow Warbler	Williamson's Sapsucker	Yellow- bellied Marmot	White- crowned Sparrow	
Yellow- breasted Chat	Willow Flycatcher	Yellow- bellied Marmot	Willow Flycatcher	Yellow- breasted Chat	White- headed Woodpecker	
Yellow-pine Chipmunk	Wilson's Warbler	Yellow- breasted Chat	Wilson's Warbler	Yellow-pine Chipmunk	White-tailed Jackrabbit	
Yellow- rumped Warbler	Winter Wren	Yellow-pine Chipmunk	Winter Wren	Yellow- rumped Warbler	White- throated Swift	
Yuma Myotis	Wood Duck Yellow	Yellow- rumped Warbler	Wood Duck Yellow	Yuma Myotis	Wild Turkey Williamson's	
	Warbler Yellow-	Yuma Myotis	Warbler Yellow-		Sapsucker	
	bellied Marmot		bellied Marmot		Willow Flycatcher	
	Yellow- breasted Chat		Yellow- breasted Chat		Wilson's Warbler	
	Yellow-pine Chipmunk		Yellow-pine Chipmunk		Winter Wren	
	Yellow- rumped Warbler		Yellow- rumped Warbler		Wood Duck	
	Yuma Myotis		Yuma Myotis		Woodhouse's Toad Yellow	
					Warbler Yellow-	
					bellied Marmot	
					Yellow- breasted Chat	
					Yellow-pine Chipmunk Yellow-	
					rumped Warbler	
					Yuma Myotis	

Table 32. Wildlife species occurrence in agricultural habitat in the Columbia Cascade Ecoprovince, Washington (IBIS 2003).

Entiat	Lake Chelan	Wenatchee	Methow	Okanogan	Columbia Upper Middle	Crab
Long-toed	Long-toed	Long-toed	Long-toed	Long-toed	Long-toed	Long-toed
Salamander	Salamander	Salamander	Salamander	Salamander	Salamander	Salamander
Great Basin	Great Basin		Great Basin	Great Basin		Great Basin
Spadefoot	Spadefoot	Ensatina	Spadefoot	Spadefoot	Ensatina	Spadefoot
Pacific	Pacific		Pacific	Pacific		Pacific
Chorus	Chorus	Great Basin	Chorus	Chorus	Great Basin	Chorus
(Tree) Frog	(Tree) Frog	Spadefoot	(Tree) Frog	(Tree) Frog	Spadefoot	(Tree) Frog
		Pacific			Pacific	
Painted	Painted	Chorus	Painted	Painted	Chorus	Painted
Turtle	Turtle	(Tree) Frog	Turtle	Turtle	(Tree) Frog	Turtle
Western	Western	Painted	Western	Western	Painted	Western
Fence Lizard	Fence Lizard	Turtle	Fence Lizard	Fence Lizard	Turtle	Skink
		Southern			Southern	
Western	Western	Alligator	Western	Western	Alligator	
Skink	Skink	Lizard	Skink	Skink	Lizard	Rubber Boa
		Western			Western	
Rubber Boa	Rubber Boa	Fence Lizard	Rubber Boa	Rubber Boa	Fence Lizard	Racer
		Western			Western	Sharptail
Racer	Racer	Skink	Racer	Racer	Skink	Snake
Sharptail	Sharptail		Sharptail	Gopher		Ringneck
Snake	Snake	Rubber Boa	Snake	Snake	Rubber Boa	Snake
				Western		
Gopher	Gopher		Gopher	Terrestrial		Gopher
Snake	Snake	Racer	Snake	Garter Snake	Racer	Snake
Western	Western		Western			Western
Terrestrial	Terrestrial	Sharptail	Terrestrial	Common	Sharptail	Terrestrial
Garter Snake	Garter Snake	Snake	Garter Snake	Garter Snake	Snake	Garter Snake
Common	Common	Ringneck	Common	Western	Ringneck	Common
Garter Snake	Garter Snake	Snake	Garter Snake	Rattlesnake	Snake	Garter Snake
Western	Western	Gopher	Western	American	Gopher	Western
Rattlesnake	Rattlesnake	Snake	Rattlesnake	Bittern	Snake	Rattlesnake
		Western			Western	
Turkey	American	Terrestrial	American	Turkey	Terrestrial	American
Vulture	Bittern	Garter Snake	Bittern	Vulture	Garter Snake	Bittern
	Turkey	Northwestern	Turkey		Northwestern	Turkey
Gadwall	Vulture	Garter Snake	Vulture	Gadwall	Garter Snake	Vulture
American		Common		American	Common	T GINGS IN G
Wigeon	Gadwall	Garter Snake	Gadwall	Wigeon	Garter Snake	Gadwall
	American	Western	American	J	Western	American
Mallard	Wigeon	Rattlesnake	Wigeon	Mallard	Rattlesnake	Wigeon
Blue-winged	J	Turkey	J	Blue-winged	American	J
Teal	Mallard	Vulture	Mallard	Teal	Bittern	Mallard
Green-	Blue-winged		Blue-winged	Green-	Turkey	Blue-winged
winged Teal	Teal	Gadwall	Teal	winged Teal	Vulture	Teal
Northern	Green-		Green-	Northern		Green-
Harrier	winged Teal	Mallard	winged Teal	Harrier	Gadwall	winged Teal
Swainson's	Northern	Blue-winged	Northern	Swainson's	American	Northern
Hawk	Harrier	Teal	Harrier	Hawk	Wigeon	Harrier
Red-tailed	Swainson's	Green-	Swainson's	Red-tailed	55511	Swainson's
Hawk	Hawk	winged Teal	Hawk	Hawk	Mallard	Hawk
Ferruginous	Red-tailed	Northern	Red-tailed	American	Blue-winged	Red-tailed
Hawk	Hawk	Harrier	Hawk	Kestrel	Teal	Hawk
American	American	Swainson's	American	Prairie	Green-	Ferruginous
Kestrel	Kestrel	Hawk	Kestrel	Falcon	winged Teal	Hawk
	†		†		_	
Prairie	Prairie	Red-tailed	Prairie	Chukar	Northern	American

Entiat	Lake Chelan	Wenatchee	Methow	Okanogan	Columbia Upper Middle	Crab
Falcon	Falcon	Hawk	Falcon		Harrier	Kestrel
		Ferruginous		Gray	Swainson's	Prairie
Chukar	Chukar	Hawk	Chukar	Partridge	Hawk	Falcon
Gray	Gray	American	Gray	Ring-necked	Red-tailed	
Partridge	Partridge	Kestrel	Partridge	Pheasant	Hawk	Chukar
Ring-necked	Ring-necked	Prairie	Ring-necked	Ruffed	Ferruginous	Gray
Pheasant	Pheasant	Falcon	Pheasant	Grouse	Hawk	Partridge
Ruffed	Ruffed		Ruffed	Sharp-tailed	American	Ring-necked
Grouse	Grouse	Chukar	Grouse	Grouse	Kestrel	Pheasant
	Sharp-tailed	Gray	Sharp-tailed		Prairie	Ruffed
Sage Grouse	Grouse	Partridge	Grouse	Wild Turkey	Falcon	Grouse
Sharp-tailed		Ring-necked		California		
Grouse	Wild Turkey	Pheasant	Wild Turkey	Quail	Chukar	Sage Grouse
	California	Ruffed	California		Gray	Sharp-tailed
Wild Turkey	Quail	Grouse	Quail	Virginia Rail	Partridge	Grouse
California					Ring-necked	
Quail	Virginia Rail	Sage Grouse	Virginia Rail	Sora	Pheasant	Wild Turkey
				American	Ruffed	California
Virginia Rail	Sora	Wild Turkey	Sora	Coot	Grouse	Quail
	American	California	American			
Sora	Coot	Quail	Coot	Killdeer	Sage Grouse	Virginia Rail
American				American	Sharp-tailed	
Coot	Killdeer	Virginia Rail	Killdeer	Avocet	Grouse	Sora
	American		American	Long-billed		American
Killdeer	Avocet	Sora	Avocet	Curlew	Wild Turkey	Coot
American	Long-billed	American	Long-billed	Wilson's	California	
Avocet	Curlew	Coot	Curlew	Snipe	Quail	Killdeer
Long-billed	Wilson's		Wilson's	Ring-billed		Black-necked
Curlew	Snipe	Killdeer	Snipe	Gull	Virginia Rail	Stilt
Wilson's	Ring-billed	Long-billed	Ring-billed		_	American
Snipe	Gull	Curlew	Gull	Rock Dove	Sora	Avocet
Ring-billed		Wilson's		Mourning	American	Long-billed
Gull	Rock Dove	Snipe	Rock Dove	Dove	Coot	Curlew
	Mourning	Ring-billed	Mourning			Wilson's
Rock Dove	Dove	Gull	Dove	Barn Owl	Killdeer	Snipe
Mourning				Western	Black-necked	Ring-billed
Dove	Barn Owl	Rock Dove	Barn Owl	Screech-owl	Stilt	Gull
	Western	Mourning	Western	Great Horned	American	
Barn Owl	Screech-owl	Dove	Screech-owl	Owl	Avocet	Rock Dove
Western	Great Horned		Great Horned	Burrowing	Long-billed	Mourning
Screech-owl	Owl	Barn Owl	Owl	Owl	Curlew	Dove
Great Horned	Burrowing	Western	Burrowing	Long-eared	Wilson's	
Owl	Owl	Screech-owl	Owl	Owl	Snipe	Barn Owl
Burrowing	Long-eared	Great Horned	Long-eared	Short-eared	Ring-billed	Western
Owl	Owl	Owl	Owl	Owl	Gull	Screech-owl
Long-eared	Short-eared	Burrowing	Short-eared	Common		Great Horned
Owl	Owl	Owl	Owl	Nighthawk	Rock Dove	Owl
Short-eared	Common	Long-eared	Common	Common	Mourning	Burrowing
Owl	Nighthawk	Owl	Nighthawk	Poorwill	Dove	Owl
				Black-		
Common	Common	Short-eared	Common	chinned		Long-eared
Nighthawk	Poorwill	Owl	Poorwill	Hummingbird	Barn Owl	Owl
_	Black-		Black-	Ĭ		
Common	chinned	Common	chinned	Rufous	Western	Short-eared
Poorwill	Hummingbird	Nighthawk	Hummingbird	Hummingbird	Screech-owl	Owl
Black-	Rufous	Common	Rufous	Lewis's	Great Horned	Common
					Owl	

Entiat	Lake Chelan	Wenatchee	Methow	Okanogan	Columbia Upper Middle	Crab
Hummingbird						
		Black-				
Rufous	Lewis's	chinned	Lewis's	Red-breasted	Burrowing	Common
Hummingbird	Woodpecker	Hummingbird	Woodpecker	Sapsucker	Owl	Poorwill
						Black-
Lewis's	Red-breasted	Rufous	Red-breasted	Downy	Long-eared	chinned
Woodpecker	Sapsucker	Hummingbird	Sapsucker	Woodpecker	Owl	Hummingbird
Red-breasted	Downy	Lewis's	Downy	Hairy	Short-eared	Rufous
Sapsucker	Woodpecker	Woodpecker	Woodpecker	Woodpecker	Owl	Hummingbird
Downy	Hairy	Red-breasted	Hairy	Northern	Common	Lewis's
Woodpecker	Woodpecker	Sapsucker	Woodpecker	Flicker	Nighthawk	Woodpecker
Hairy	Northern	Downy	Northern	Western	Common	Downy
Woodpecker	Flicker	Woodpecker	Flicker	Wood-pewee	Poorwill	Woodpecker
N I a while a war	Mostowa	l laim.	Montown	VA/:II.a.v.	Black-	l laim.
Northern	Western	Hairy	Western	Willow	chinned	Hairy
Flicker	Wood-pewee	Woodpecker	Wood-pewee	Flycatcher	Hummingbird	Woodpecker
Western	Willow Flycatcher	Northern Flicker	Willow	Say's Phoebe	Rufous Hummingbird	Northern Flicker
Wood-pewee			Flycatcher			
Willow	Say's Phoebe	Western	Say's Phoebe	Western	Lewis's	Western
Flycatcher		Wood-pewee Willow	Western	Kingbird	Woodpecker Red-breasted	Wood-pewee Willow
Say's	Western	Flycatcher		Eastern		
Phoebe	Kingbird		Kingbird Eastern	Kingbird	Sapsucker	Flycatcher
Western	Eastern Kingbird	Say's Phoebe		Loggerhead Shrike	Downy Woodpecker	Say's Phoebe
Kingbird Eastern		Western	Kingbird	Warbling	Hairy	Western
	Loggerhead Shrike		Loggerhead Shrike	Vireo	Woodpecker	
Kingbird	Warbling	Kingbird Eastern	Warbling	VIIEU	Northern	Kingbird Eastern
Loggerhead Shrike	Vireo	Kingbird	Vireo	Steller's Jay	Flicker	Kingbird
Warbling	VIIEO	Loggerhead	VIIEO	Black-billed	Western	Loggerhead
Vireo	Steller's Jay	Shrike	Steller's Jay	Magpie	Wood-pewee	Shrike
VIIEU	Black-billed	Warbling	Black-billed	American	Willow	Warbling
Steller's Jay	Magpie	Vireo	Magpie	Crow	Flycatcher	Vireo
Black-billed	American	VIICO	American	Common	Say's	VIICO
Magpie	Crow	Steller's Jay	Crow	Raven	Phoebe	Steller's Jay
American	Common	Black-billed	Common	ravon	Western	Black-billed
Crow	Raven	Magpie	Raven	Horned Lark	Kingbird	Magpie
Common	ravon	American	ravon	Tiomica Laik	Eastern	American
Raven	Horned Lark	Crow	Horned Lark	Tree Swallow	Kingbird	Crow
ravon	Tiomod Lank	Common	Tiomica Eant	Violet-green	Loggerhead	Common
Horned Lark	Tree Swallow	Raven	Tree Swallow	Swallow	Shrike	Raven
	Violet-green		Violet-green		Warbling	
Tree Swallow	Swallow	Horned Lark	Swallow	Cliff Swallow	Vireo	Horned Lark
Violet-green						
Swallow	Cliff Swallow	Tree Swallow	Cliff Swallow	Barn Swallow	Steller's Jay	Tree Swallow
		Violet-green		Black-capped	Black-billed	Violet-green
Cliff Swallow	Barn Swallow	Swallow	Barn Swallow	Chickadee	Magpie	Swallow
	Black-capped	-	Black-capped	Red-breasted	American	
Barn Swallow	Chickadee	Cliff Swallow	Chickadee	Nuthatch	Crow	Cliff Swallow
				White-		
Black-capped	Red-breasted		Red-breasted	breasted	Common	
Chickadee	Nuthatch	Barn Swallow	Nuthatch	Nuthatch	Raven	Barn Swallow
	White-		White-	-		2 2 2 2
Red-breasted	breasted	Black-capped	breasted	Brown		Black-capped
Nuthatch	Nuthatch	Chickadee	Nuthatch	Creeper	Horned Lark	Chickadee
White-						1 - 1
breasted	Brown	Red-breasted	Brown			Red-breasted

Entiat	Lake Chelan	Wenatchee	Methow	Okanogan	Columbia Upper Middle	Crab
		White-				White-
Brown		breasted	1	Western	Violet-green	breasted
Creeper	House Wren	Nuthatch	House Wren	Bluebird	Swallow	Nuthatch
11	Western	Brown	Western	Mountain	Olitt O	Brown
House Wren	Bluebird	Creeper	Bluebird	Bluebird	Cliff Swallow	Creeper
Western	Mountain	Llaves Mass	Mountain	Swainson's Thrush	Dam Cuallan	Llaves a Massa
Bluebird	Bluebird	House Wren	Bluebird		Barn Swallow	House Wren
Mountain	Swainson's Thrush	Western	Swainson's Thrush	American Robin	Black-capped	Western
Bluebird Swainson's	American	Bluebird Mountain	American	RODIII	Chickadee Red-breasted	Bluebird Mountain
Thrush	Robin	Bluebird	Robin	Cray Cathird	Nuthatch	Bluebird
THUSH	RODIII	Blueblia	RODIII	Gray Catbird	White-	Blueblia
American Robin	Gray Catbird	Swainson's Thrush	Gray Catbird	European Starling	breasted Nuthatch	Swainson's Thrush
	European	American	European	Cedar	Brown	American
Gray Catbird	Starling	Robin	Starling	Waxwing	Creeper	Robin
European	Cedar	0 0 11:1	Cedar	Orange- crowned		0 0 11:1
Starling	Waxwing	Gray Catbird	Waxwing	Warbler	House Wren	Gray Catbird
Coder	Orange-	Furences	Orange-	Noobyille	Mosts	
Cedar	crowned Warbler	European	crowned	Nashville	Western	European
Waxwing	vvarbier	Starling	Warbler	Warbler	Bluebird	Starling
Orange- crowned	Nashville	Cedar	Nashville	Macgillivray's	Mountain	Cedar
Warbler	Warbler	Waxwing	Warbler	Warbler	Bluebird	Waxwing
vvarbiei	Black-	Orange-	Black-	vvarbiei	Bluebliu	Orange-
Nashville	throated	crowned	throated Gray	Common	Swainson's	crowned
Warbler	Gray Warbler	Warbler	Warbler	Yellowthroat	Thrush	Warbler
Black-	Cray Warbici	VVAIDICI	VVarbici	TCIIOWITTOAL	THUSH	VVAIDICI
throated	Macgillivray's	Nashville	Macgillivray's	Wilson's	American	Nashville
Gray Warbler	Warbler	Warbler	Warbler	Warbler	Robin	Warbler
Gray Transier	TTGI DIGI	Black-	TTGI DIGI	Yellow-	1100111	110101
Macgillivray's	Common	throated	Common	breasted		Macgillivray's
Warbler	Yellowthroat	Gray Warbler	Yellowthroat	Chat	Gray Catbird	Warbler
Common	Wilson's	Macgillivray's	Wilson's	Spotted	European	Common
Yellowthroat	Warbler	Warbler	Warbler	Towhee	Starling	Yellowthroat
	Yellow-		Yellow-			
Wilson's	breasted	Common	breasted	Chipping	Cedar	Wilson's
Warbler	Chat	Yellowthroat	Chat	Sparrow	Waxwing	Warbler
Yellow-					Orange-	Yellow-
breasted	Spotted	Wilson's	Spotted	Brewer's	crowned	breasted
Chat	Towhee	Warbler	Towhee	Sparrow	Warbler	Chat
		Yellow-				
Spotted	Chipping	breasted	Chipping	Vesper	Nashville	Spotted
Towhee	Sparrow	Chat	Sparrow	Sparrow	Warbler	Towhee
					Black-	
Chipping	Brewer's	Spotted	Brewer's	Savannah	throated Gray	Chipping
Sparrow	Sparrow	Towhee	Sparrow	Sparrow	Warbler	Sparrow
Brewer's	Vesper	Chipping	Vesper	Grasshopper	Macgillivray's	Brewer's
Sparrow	Sparrow	Sparrow	Sparrow	Sparrow	Warbler	Sparrow
Vesper	Savannah	Brewer's	Savannah	Song	Common	Vesper
Sparrow	Sparrow	Sparrow	Sparrow	Sparrow	Yellowthroat	Sparrow
				White-		
Savannah	Grasshopper	Vesper	Grasshopper	crowned	Wilson's	Savannah
Sparrow	Sparrow	Sparrow	Sparrow	Sparrow	Warbler	Sparrow
					Yellow-	
Grasshopper	Song	Savannah	Song	Dark-eyed	breasted	Grasshopper
Sparrow	Sparrow	Sparrow	Sparrow	Junco	Chat	Sparrow

Entiat	Lake Chelan	Wenatchee	Methow	Okanogan	Columbia Upper Middle	Crab
Cong	White- crowned	Crossbonner	White- crowned	Black-headed	Cnotted	Cong
Song		Grasshopper			Spotted Towhee	Song
Sparrow	Sparrow	Sparrow	Sparrow	Grosbeak	rownee	Sparrow
White-	Davids assert	0	David accord	1	Objection	David accord
crowned	Dark-eyed	Song	Dark-eyed	Lazuli	Chipping	Dark-eyed
Sparrow	Junco	Sparrow	Junco	Bunting	Sparrow	Junco
	Black-	White-				
Dark-eyed	headed	crowned	Black-headed	D. L. P. I	Brewer's	Black-headed
Junco	Grosbeak	Sparrow	Grosbeak	Bobolink	Sparrow	Grosbeak
Black-			l	l	.,	l
headed	Lazuli	Dark-eyed	Lazuli	Red-winged	Vesper	Lazuli
Grosbeak	Bunting	Junco	Bunting	Blackbird	Sparrow	Bunting
		Black-				
Lazuli	D. L. P. I	headed	D. L. P. I	Western	Savannah	D. L. P. I
Bunting	Bobolink	Grosbeak	Bobolink	Meadowlark	Sparrow	Bobolink
				Yellow-		l
Red-winged	Red-winged	Lazuli	Red-winged	headed	Grasshopper	Red-winged
Blackbird	Blackbird	Bunting	Blackbird	Blackbird	Sparrow	Blackbird
Western	Western	Red-winged	Western	Brewer's	Song	Western
Meadowlark	Meadowlark	Blackbird	Meadowlark	Blackbird	Sparrow	Meadowlark
Yellow-	Yellow-		Yellow-	Brown-	White-	Yellow-
headed	headed	Western	headed	headed	crowned	headed
Blackbird	Blackbird	Meadowlark	Blackbird	Cowbird	Sparrow	Blackbird
		Yellow-	_			_
Brewer's	Brewer's	headed	Brewer's	Bullock's	Dark-eyed	Brewer's
Blackbird	Blackbird	Blackbird	Blackbird	Oriole	Junco	Blackbird
Brown-	Brown-		Brown-			Brown-
headed	headed	Brewer's	headed	l <u>_</u>	Black-headed	headed
Cowbird	Cowbird	Blackbird	Cowbird	House Finch	Grosbeak	Cowbird
		Brown-				
Bullock's	Bullock's	headed	Bullock's	American	Lazuli	Bullock's
Oriole	Oriole	Cowbird	Oriole	Goldfinch	Bunting	Oriole
		Bullock's	l <u>-</u>	House	5	l <u>-</u>
House Finch	House Finch	Oriole	House Finch	Sparrow	Bobolink	House Finch
American	American		American	Vagrant	Red-winged	American
Goldfinch	Goldfinch	House Finch	Goldfinch	Shrew	Blackbird	Goldfinch
House	House	American	House	Trowbridge's	Western	House
Sparrow	Sparrow	Goldfinch	Sparrow	Shrew	Meadowlark	Sparrow
					Yellow-	
Virginia	Virginia	House	Virginia	0	headed	Virginia
Opossum	Opossum	Sparrow	Opossum	Coast Mole	Blackbird	Opossum
Vagrant	Vagrant	Virginia	Vagrant	California	Brewer's	Vagrant
Shrew	Shrew	Opossum	Shrew	Myotis	Blackbird	Shrew
Tanadadadada	Taxanda da da ad	\/	Tanada da da da		Brown-	
Trowbridge's	Trowbridge's	Vagrant	Trowbridge's		headed	
Shrew	Shrew	Shrew	Shrew	Yuma Myotis	Cowbird	Coast Mole
		Trowbridge's		Little Brown	Bullock's	California
Shrew-mole	Shrew-mole	Shrew	Shrew-mole	Myotis	Oriole	Myotis
0	0	Ob many to	0	Long-legged	Harris Fred	V
Coast Mole	Coast Mole	Shrew-mole	Coast Mole	Myotis	House Finch	Yuma Myotis
California	California	Cooot Mala	California	Fringed	American	Little Brown
Myotis	Myotis	Coast Mole	Myotis	Myotis	Goldfinch	Myotis
	\ \ \ \ \ \ \ \ \ \ \ \ \ \ \ \ \ \ \	California		Long-eared	House	Long-legged
Yuma Myotis	Yuma Myotis	Myotis	Yuma Myotis	Myotis	Sparrow	Myotis
Little Brown	Little Brown		Little Brown	Big Brown	Virginia	Fringed
Myotis	Myotis	Yuma Myotis	Myotis	Bat	Opossum	Myotis
Long-legged	Long-legged	Little Brown	Long-legged		Vagrant	Long-eared
Myotis	Myotis	Myotis	Myotis	Spotted Bat	Shrew	Myotis

Entiat	Lake Chelan	Wenatchee	Methow	Okanogan	Columbia Upper Middle	Crab
Fringed Myotis	Fringed Myotis	Long-legged Myotis	Fringed Myotis	Townsend's Big-eared Bat	Trowbridge's Shrew	Big Brown Bat
Long-eared Myotis	Long-eared Myotis	Fringed Myotis	Long-eared Myotis	Pallid Bat	Shrew-mole	Spotted Bat
Big Brown Bat	Big Brown Bat	Long-eared Myotis	Big Brown Bat	Nuttall's (Mountain) Cottontail	Coast Mole	Townsend's Big-eared Bat
Spotted Bat	Spotted Bat	Big Brown Bat	Spotted Bat	Snowshoe Hare	California Myotis	Pallid Bat
Townsend's Big-eared Bat	Townsend's Big-eared Bat	Spotted Bat	Townsend's Big-eared Bat	White-tailed Jackrabbit	Yuma Myotis	Eastern Cottontail
Pallid Bat	Pallid Bat	Townsend's Big-eared Bat	Pallid Bat	Black-tailed Jackrabbit	Little Brown Myotis	Nuttall's (Mountain) Cottontail
Nuttall's (Mountain) Cottontail	Nuttall's (Mountain) Cottontail	Pallid Bat	Nuttall's (Mountain) Cottontail	Least Chipmunk	Long-legged Myotis	Snowshoe Hare
Snowshoe Hare	Snowshoe Hare	Eastern Cottontail	Snowshoe Hare	Yellow- bellied Marmot	Fringed Myotis	White-tailed Jackrabbit
White-tailed Jackrabbit	White-tailed Jackrabbit	Nuttall's (Mountain) Cottontail	White-tailed Jackrabbit	Columbian Ground Squirrel	Long-eared Myotis	Black-tailed Jackrabbit
Black-tailed Jackrabbit	Black-tailed Jackrabbit	Snowshoe Hare	Black-tailed Jackrabbit	Golden- mantled Ground Squirrel	Big Brown Bat	Least Chipmunk
Least Chipmunk	Least Chipmunk	White-tailed Jackrabbit	Least Chipmunk	Eastern Fox Squirrel	Spotted Bat	Yellow- bellied Marmot
Yellow- bellied Marmot	Yellow- bellied Marmot	Black-tailed Jackrabbit	Yellow- bellied Marmot	Northern Pocket Gopher	Townsend's Big-eared Bat	Washington Ground Squirrel
Washington Ground Squirrel	Washington Ground Squirrel	Least Chipmunk	Washington Ground Squirrel	Great Basin Pocket Mouse	Pallid Bat	Columbian Ground Squirrel
Columbian Ground Squirrel	Columbian Ground Squirrel	Yellow- bellied Marmot	Columbian Ground Squirrel	Western Harvest Mouse	Eastern Cottontail	California Ground Squirrel
Northern Pocket Gopher	Golden- mantled Ground Squirrel	Washington Ground Squirrel	Golden- mantled Ground Squirrel	Deer Mouse	Nuttall's (Mountain) Cottontail	Golden- mantled Ground Squirrel
Great Basin Pocket Mouse	Eastern Fox Squirrel	Columbian Ground Squirrel	Eastern Fox Squirrel	Northern Grasshopper Mouse	Snowshoe Hare	Northern Pocket Gopher
Western Harvest Mouse	Northern Pocket Gopher Great Basin	California Ground Squirrel Northern	Northern Pocket Gopher Great Basin	Bushy-tailed Woodrat	White-tailed Jackrabbit	Great Basin Pocket Mouse Western
Deer Mouse Northern	Pocket Mouse Western	Pocket Gopher Great Basin	Pocket Mouse Western	Montane Vole	Black-tailed Jackrabbit	Harvest Mouse
Grasshopper Mouse	Harvest Mouse	Pocket Mouse	Harvest Mouse	Long-tailed Vole	Least Chipmunk	Deer Mouse
Bushy-tailed Woodrat	Deer Mouse	Western Harvest	Deer Mouse	Creeping Vole	Yellow- bellied	Northern Grasshopper

Entiat	Lake Chelan	Wenatchee	Methow	Okanogan	Columbia Upper Middle	Crab
		Mouse			Marmot	Mouse
Montane Vole	Northern Grasshopper Mouse	Deer Mouse	Northern Grasshopper Mouse	Muskrat	Washington Ground Squirrel	Bushy-tailed Woodrat
Long-tailed Vole	Bushy-tailed Woodrat	Northern Grasshopper Mouse	Bushy-tailed Woodrat	Norway Rat	Columbian Ground Squirrel	Montane Vole
Creeping Vole	Montane Vole	Bushy-tailed Woodrat	Montane Vole	House Mouse	California Ground Squirrel	Long-tailed Vole
Muskrat	Long-tailed Vole	Montane Vole	Long-tailed Vole	Western Jumping Mouse	Golden- mantled Ground Squirrel	Muskrat
Black Rat	Creeping Vole	Long-tailed Vole	Creeping Vole	Pacific Jumping Mouse	Eastern Fox Squirrel	Norway Rat
Norway Rat	Muskrat	Creeping Vole	Muskrat	Nutria	Northern Pocket Gopher	House Mouse
House Mouse	Black Rat	Muskrat	Black Rat	Coyote	Great Basin Pocket Mouse	Western Jumping Mouse
Western Jumping Mouse	Norway Rat	Black Rat	Norway Rat	Red Fox	Western Harvest Mouse	Nutria
Pacific Jumping Mouse	House Mouse	Norway Rat	House Mouse	Raccoon	Deer Mouse	Coyote
Nutria	Western Jumping Mouse	House Mouse	Western Jumping Mouse	Ermine	Northern Grasshopper Mouse	Red Fox
Coyote	Pacific Jumping Mouse	Western Jumping Mouse	Pacific Jumping Mouse	Long-tailed Weasel	Bushy-tailed Woodrat	Raccoon
Red Fox	Nutria	Pacific Jumping Mouse	Nutria	American Badger	Montane Vole	Ermine
Raccoon	Coyote	Coyote	Coyote	Striped Skunk	Long-tailed Vole	Long-tailed Weasel
Ermine Long-tailed	Red Fox	Red Fox	Red Fox	Bobcat Rocky	Creeping Vole	American Badger Striped
Weasel American	Raccoon	Raccoon	Raccoon	Mountain Elk	Muskrat	Skunk
Badger Striped	Ermine Long-tailed	Ermine Long-tailed	Ermine Long-tailed	Mule Deer	Black Rat	Bobcat Rocky
Skunk	Weasel American	Weasel American	Weasel American		Norway Rat House	Mountain Elk
Bobcat	Badger	Badger	Badger		Mouse Western	Mule Deer
Rocky Mountain Elk	Striped Skunk	Striped Skunk	Striped Skunk		Jumping Mouse	
Mulo Door	Pohost	Pohoat	Pohost		Pacific Jumping	
Mule Deer White-tailed Deer	Bobcat Rocky Mountain Elk	Bobcat Rocky Mountain Elk	Rocky Mountain Elk		Mouse Nutria	

Entiat	Lake Chelan	Wenatchee	Methow	Okanogan	Columbia Upper Middle	Crab
	Mule Deer	Mule Deer	Mule Deer		Coyote	
					Red Fox	
					Raccoon	
					Ermine	
					Long-tailed Weasel	
					American Badger	
					Striped Skunk	
					Bobcat	
					Roosevelt Elk	



Pygmy Rabbit (*Brachylagus idahoensis*)

Introduction

The pygmy rabbit (*Brachylagus idahoensis*) is the smallest native rabbit in North America. The Columbia Basin pygmy rabbit has been isolated from other pygmy rabbit populations for thousands of years, is genetically unique, and occupies an unusual ecological setting compared to other pygmy rabbit populations. Adults weigh approximately 1 pound and measure less than 1 foot in length. They are one of only two rabbit species in North America that dig their own burrows. Pygmy rabbits are usually found in areas of dense sagebrush cover with relatively deep, loose soils.

The number of Columbia Basin pygmy rabbits and active burrows in Washington State has declined dramatically over the past decade. The entire wild Columbia Basin pygmy rabbit population is now considered to consist of fewer than 30 individuals from just one known site. This population segment is imminently threatened by its small population size and fragmentation, coupled with habitat loss, disease, predation, and inbreeding. Barely hanging on in the wild, these pygmy rabbits have been collected for a captive breeding program in the hopes of building up numbers and reintroducing them. For a successful reintroduction, habitat needs to be identified, connected, and protected, and grazing and off-road vehicle use should be curtailed.

Because of low numbers and limited distribution, pygmy rabbit populations in Washington are vulnerable to fire, disease, intense predation, and the random variation in birth and death rates, sex ratios, and combinations of demographic parameters that sometimes cause the collapse of small populations. Habitat degradation and loss are likely to continue without active prevention efforts. Before the pygmy rabbit can be considered at low risk of extirpation in Washington, numbers and distribution must be increased. In addition, adequate habitat must be managed for the long-term protection of features that support pygmy rabbits.

Recovery strategies for this species include protection of existing habitat, identification and management of lands for creation of new habitat, monitoring of the pygmy rabbit population, and research to better understand the effects of management actions. Grazing, if it occurs in pygmy rabbit areas, should be managed to be compatible with pygmy rabbit habitat needs. In all pygmy rabbit areas, steps should be taken to reduce the risk of range fire. To increase the extent of pygmy rabbit habitat, efforts should be directed at identifying lands where soil conditions are suitable for pygmy rabbits. If necessary, lands with appropriate soil conditions should be restored or enhanced to provide pygmy rabbit habitat. Pygmy rabbits should be introduced to selected vacant habitat. Other strategies, including enforcement, data management, cooperative work with landowners and other agencies, research, and public information should all play a role in pygmy rabbit recovery efforts.

Pygmy Rabbit Life History, Key Environmental Correlates, and Habitat Requirements Life History

Diet

The diet of Idaho pygmy rabbits was studied by analysis of fecal pellets (Green and Flinders 1980b). Sagebrush (*Artemisia spp.*) comprised 99% of the winter diet. During spring and summer, sagebrush continued to be important in the diet (51% relative density), though grasses (39%) and forbs (10%) increased in importance. Preference indices (PI) indicated that pygmy rabbits ate sagebrush in the same proportion as found in their environment (PI=1). The highest preference indices, indicating food items eaten in greater proportion than their occurrence in the

habitat, were obtained for wheatgrass (*Agropyron spp.*) (PI=37) and bluegrass (*Poa spp.*) (PI=14).

Fecal pellets were collected adjacent to pygmy rabbit burrows at two sites in Washington (Burton Draw and Coyote Canyon) during November and December 1988 (Dobler pers. comm.). The Washington State University Wildlife Habitat Laboratory completed a diet analysis and provided a report (Davitt pers. comm.). Based on an analysis of plant cell proportions, shrubs were the most important food, comprising a mean 81.5% of the diet. Mean forb content was 13.1% and mean grass content was 4.4%. Big sagebrush was the most important shrub species (67.0% of diet) and rabbitbrush (*Chrysothamnus spp.*) was the next most important shrub, comprising a mean 12.8% of the diet.

At Sagebrush Flat, Gahr (1993) evaluated diet based on visual observations of feeding. Each observation of feeding on an identifiable plant species was given equal importance with an observation of feeding on another plant species. Therefore, the amount eaten was not taken into consideration. Rabbits were observed feeding 82 times and the food item was identified in 53 cases. The rabbits ate shrubs during each month except September, when only one observation of feeding was made. Grasses were the most frequently observed food and were eaten during each month, March through September. Forbs were only observed to be eaten from April through June. There was no difference in feeding activity by plant class between areas grazed and areas not currently grazed (grazed area: shrubs 32%, grasses 45%, forbs 23%; area not currently grazed: shrubs 39%, grasses 45%, forbs 16%).

Reproduction

Sexual development in males begins in January, peaks in March and declines in June (Janson1946, Wilde 1978). Females are fertile from late February through March in Utah (Janson 1946) and from late March through late May in Idaho (Wilde *et al.* 1976). In Washington, males are reproductively active from January through June, females can be pregnant from February through August, and some females are nursing young from March through September (Gahr 1993). Gestation has been estimated at 39 days (Fisher 1979). Pygmy rabbits are able to breed during their second spring or summer. They do not breed during the year of their birth (Wilde 1978, Fisher 1979).

Bradfield (1974) reports that young are born in the burrows. However, nests are unknown. Excavated burrows do not reveal chambers or nesting material and burrows excavated where lactating females are taken also reveal no young (Janson 1946, Bradfield 1975, Gahr 1993). Wilde (1978) found two small (90 g) juvenile pygmy rabbits underneath separate clumps of sagebrush, far removed from any burrows. He theorized that young are not raised in burrows but are individually hidden at the bases of separate and scattered shrubs.

Litter size ranges from four to eight and averages six (Davis 1939, Wilde *et al.* 1976, Wilde 1978, Fisher 1979). Females reportedly produce up to three litters per year (Green 1978, Wilde 1978), though Fisher (1979) found no histological evidence of three litters. Two litters had been produced by the five females examined. Based on the observed length of the breeding season and histological determination of conception dates, a maximum of 17 and 29% of the adult female population could have produced three litters in 1975 and 1976, respectively. Wilde (1978) described the existence of a third cohort during 1976 and 1977 in the same study area where Fisher did his work.

In Idaho, Fisher (1979) estimated that 13.0 and 13.7 young were produced per female during 1975 and 1976, respectively. Wilde (1978) reported that the number of young captured per adult

female before September 1 was 3.6 in 1976 and 4.9 in 1976. Breeding appears to be highly synchronous within the population and juveniles belong to recognizable cohorts (Wilde 1978, Fisher 1979). In monitoring recaptures of juveniles from 1976 cohorts, Wilde found that 33% the first cohort survived for 20 weeks, reduced to 23% for the second cohort. In the third cohort, none were recaptured after 5 weeks.

Burrowing

The pygmy rabbit is a burrowing species that digs relatively simple burrows in soil and often extensive burrows in snow (Bradfield 1974). Unlike other species of rabbits native to North America, this species usually digs its own burrows (Borell and Ellis 1934, Walker *et al.* 1964). Burrow systems usually consist of two to seven openings, with the main entrance concealed at the base of a sagebrush plant (Olterman 1972, Green 1979). Gahr (1993) found that Washington burrows contained an average of 2.7 entrances (range 1-10) and entrance diameter averaged 19 cm (8 in) with a range of 10-35 cm (4-14 in) (n=82). A small trench or terrace was present outside burrow entrances and no chambers or enlarged areas were found along the tunnels. Janson (1946) reports that in Utah four or five entrances are typical, but 10 are sometimes observed. In Idaho, two entrances are most often found (Wilde 1978). Tunnels usually extend to no more than 1 m (3 ft) in depth (Green and Flinders 1980a, Kehne 1991, Gahr 1993). Three burrows excavated in Idaho extended below the hardpan and never showed evidence of water (Wilde 1978).

During the winter months the rabbits burrow through the snow to forage. Snow burrows are constructed to lead from one sagebrush plant to another (Bradfield 1974).

Mortality

The chief cause of mortality is predation (Green 1979). Wilde (1978) found that mean annual adult mortality could be as high as 88%. The period of greatest mortality begins in January and extends through March. The survival of juveniles is initially very low, with more than 50% disappearing within 5 weeks of emergence. Complete loss of a cohort is possible as Wilde reports during a year of his study. Starvation and environmental stress probably account for some loss.

Predators of pygmy rabbits include long-tailed weasel (*Mustela frenata*), coyote (*Canis latrans*), and badger (*Taxidea taxus*), which may enter or dig up pygmy rabbit burrows (Wilde 1978). Other predators, which will take pygmy rabbits encountered above ground, include bobcats (*Felis rufus*), great horned owls (*Bubo virginianus*), long-eared owls (*Asio otus*), ferruginous hawks (*Buteo regalis*), and northern harriers (*Circus cyaneus*) (Gashwiler *et al.* 1960, Borell and Ellis 1934, Hall 1946, Janson 1946, Ingles 1965, Green 1978, Wilde 1978, Olendorff 1993). In Washington, burrows frequently show signs of being dug out by badgers or coyotes (Dobler and Dixon 1990). Short-eared owls (*Asio flammeus*) and northern harriers frequently hunt over pygmy rabbit colonies (Friesz and Dobler, pers. comm.). Gahr (1993) concluded that at least two cases of pygmy rabbit mortality at Sagebrush Flat were due to predation by raptors. Potential predators seen in the area included great-horned owls, northern harriers, prairie falcons (*Falco mexicanus*), and golden eagles (*Aquila chrysaetos*).

Pygmy rabbits are protected by law and cannot be legally killed. However, discussions with hunters in the Columbia Basin indicate most hunters do not distinguish pygmy from cottontail rabbits. This suggests that pygmy rabbits could be accidentally taken by hunters. However, sites that are currently known to have pygmy rabbits are infrequently visited by hunters. Disease is probably not a significant mortality factor (Green 1979).

Habitat Requirements

This section should tie back into the priority habitat for which the focal species is an indicator. **Vegetative Characteristics**

The pygmy rabbit is dependent upon sagebrush, primarily big sagebrush (*Artemisia tridentata*), and is usually found in areas where big sagebrush grows in very dense stands. Tall, dense sagebrush clumps are essential (Orr 1940).

At Sagebrush Flat, Washington, big sagebrush is the dominant shrub species (Gahr 1993). In one pygmy rabbit area in Idaho, bitterbrush (*Purshia tridentata*) and big sagebrush are present in equal amounts (19% coverage of each) (Green and Flinders 1980b). In Oregon, sagebrush species account for 23.7% of the cover at pygmy rabbit sites. Overall shrub cover at pygmy rabbit sites averaged 28.8% with a range of 21.0-36.2%. When 10 habitat variables were submitted to discriminant analysis, shrub cover best distinguished sites occupied by pygmy rabbits from adjacent sites (r = 0.71), followed by soil depth (r = 0.48) and mean shrub height (r = 0.48) = 0.46) (Weiss and Verts 1984).

Several studies have compared shrub cover and height between burrow locations and randomly selected locations (Table 1). While the values reported by these studies are not the same, partly a product of different techniques of measurement, all indicate that sagebrush cover is a major habitat feature selected by pygmy rabbits. Where measured, burrow sites always had greater shrub cover and taller shrubs than random sites. 1 Historically, conditions suitable for pygmy rabbits were probably uncommon, limited to areas with deep, moisture-retaining soil or areas where disturbance provided opportunities for sagebrush to invade and flourish, relieved from the competition of grasses. Daubenmire (1970) concluded that the pristine condition of the Artemisia tridentata-Agropyron association was characterized by 5-26% coverage in big sagebrush. Subsoil conditions probably account for much of the variation. On moist, sandy loams big sagebrush may exceed 2 m in height. Ellison (1960) and Tisdale and Hironaka (1981) indicated that disturbed conditions, grazed or abandoned cultivation, can also contribute to the development of heavy sagebrush cover.

Table 1. Comparisons of shrub cover and density between pygmy rabbit burrow sites and non-

burrow sites (WDFW 1995)

Location	Mean shrub cover (%)	Mean shrub height (cm)	Reference
Sagebrush Flat burrow sites	32.7	82	Gahr (1993)
Sagebrush Flat random sites	17	53.4	
Idaho burrow sites	46	56	Green and Flinders (1980b)
ldaho random sites	unknown	25	
Oregon burrow sites	28.8	84	Weiss and Verts (1984)
Oregon random sites	17.7	53	

Most typically, heavy grazing increases the density of big sagebrush. Most of Washington's pygmy rabbit sites have a long history of grazing. One pygmy rabbit site in Washington (Burton Draw) has a history of cultivation. When cultivation ended years ago, big sagebrush invaded the fields and provided heavy shrub cover (Dobler and Dixon 1990). The burrowing and grazing activity of pygmy rabbits may increase sagebrush cover. The area around active pygmy rabbit burrows is heavily grazed by the rabbits (Wilde 1978). In Wilde's words, "growth and reproduction of sagebrush at pygmy rabbit burrows may be increased (Janson 1946, Wilde in

prep.). Whether this is due to burrowing activity, per se, or to browsing(Pearson 1965) is unknown." Gahr found that percent cover of bunchgrasses was less at burrow sites (3.2%) than at random sites around burrows (8.9%). The removal of grasses and the disturbance of the soil can create conditions suitable for colonization by sagebrush seedlings. In addition, sagebrush growth may increase with the increase in available moisture which occurs when competing grasses and forbs are removed. The extent to which seedling survival is effected by the browsing of pygmy rabbits is unknown.

Burrows

Habitat suitable for pygmy rabbits must allow the animals to burrow. Burrows provide protection during periods of severe weather conditions, safety from predators, and may be used for raising young (Bradfield 1974). Burrows are usually under big sagebrush and only rarely are located in an opening in the vegetation (Green 1978, Wilde 1978). However, pygmy rabbits have been observed using abandoned badger and yellow-bellied marmot (*Marmota flaviventris*) burrows, as well as natural cavities, holes in volcanic rock, rock piles, and around abandoned buildings (Green 1979, 1980; Wilde 1978; Dobler, pers. comm.). These are used in association with typical burrows in deep soil amidst sagebrush. They probably do not represent a habitat alternative capable of totally replacing dense sagebrush and deep soils.

Soil Characteristics

Since pygmy rabbits excavate their own burrows, soil structure is a key habitat feature. Generally, soft, deep soils are required for burrowing. However, three burrows excavated by Wilde (1978) extended below the hardpan. Alluvial fans may provide the soil requirement in some cases (Orr 1940, Green and Flinders 1980b). Oregon burrow sites are located where soils are significantly deeper and looser than adjacent sites (Weiss and Verts 1984). Pygmy rabbits will select sites where wind-borne soil deposits are deeper (Wilde 1978).

A study in Oregon measured habitat variables at sites occupied by pygmy rabbits and adjacent unoccupied sites. When 10 habitat variables were submitted to discriminant analysis, soil depth was the second most important variable distinguishing sites occupied by pygmy rabbits from adjacent sites (r = 0.48). Shrub cover was the only variable of greater importance (r = 0.71) (Weiss and Verts 1984).

Kehne (1991) documented soil and other characteristics at 80 active burrow sites at Sagebrush Flat. The soils at Sagebrush Flat are derived from loess, or wind-borne parent materials. Carbonates, which make soils less compact, looser and generally easier to dig, were found at an average of 72 cm (28 in) deep. This depth is shallower than expected in this precipitation zone. Burrows at Sagebrush Flat tend to be in deep soils; 96% are in soils at least 51 cm (20 in) deep. A limiting layer of basalt, duripan, weak pan, or gravel often underlays the soil. A family control characterization of soil types indicates that burrows are found in coarse-silty (46%), fine-loamy (28%), ashy (17%), and coarse-loamy (9%) soils.

Topography

Landform, as well as soil characteristics, plays a part in burrow site selection. The rabbits use the contours of the soil, most often digging into a slope (Wilde 1978; Kehne 1991). At Sagebrush Flat, 77% of 80 active burrows were on mound/intermound or dissected topography (Kehne 1991). Although they do use level sites, even here they often utilize a small rise or change in contour for the burrow entrance. Gahr (1993) found that topography influenced the distribution and abundance of burrow sites at Sagebrush Flat. The study area was divided along 12 and 18 m contour intervals with drainage bottoms defining the base elevation. More burrows were found along four main drainage systems running northeast to southwest. There was

almost a four-fold increase in burrow density in the 0-12 m (0-39 ft) interval compared to the 18 m (59 ft) interval.

Kehne (1991) observed that the most common similarity between the known pygmy rabbit sites is mound/intermound topography with dissected hillslopes adjacent to narrowly dissected alluvial areas. Soils can be derived from loess, as is the case at Sagebrush Flat, or glacial parent materials.

Cattle Grazing

The influence of cattle grazing on pygmy rabbit habitat is not well understood. There have been no studies specifically designed to determine the influences of grazing or grazing management strategies on pygmy rabbit habitat or population conditions. Green (1978) speculated that the preference of cattle for grasses might result in competition during the spring and summer when pygmy rabbits preferentially select grasses.

In general, grazing is known to affect the characteristics of sagebrush communities. The effects depend on a variety of factors including timing and intensity of grazing, stocking densities, locations of water or salt, and other factors that would concentrate cattle use. In some cases grazing can increase cover of sagebrush (Ellison 1960, Daubenmire 1970, Tisdale and Hironaka 1981, Stevens 1984). Tisdale and Hironaka (1981) found that grazing reduced the more palatable herbaceous species, allowing the shrubs to flourish. This resulted in a dense and vigorous stand of sagebrush with a relatively sparse understory of annuals and unpalatable perennials. Ellison (1960) found that grazing by either cattle or sheep reduced the production of perennial forbs and grasses and increased the volume of sagebrush. Annual grasses also increased. Daubenmire (1970) indicated that sagebrush population density becomes static at only 5-25% coverage when there is good cover of perennial grasses but increases when these grasses are removed. Daubenmire added that sagebrush suffers from breakage when the concentration of cattle or horses is high. Habitat can be rendered unsuitable for pygmy rabbits when broken shrubs result in open canopy conditions.

Pygmy rabbits have evolved in the presence of ungulate grazing. During the 100,000 plus years that pygmy rabbits have inhabited eastern Washington, mule deer, elk, bison, antelope, and bighorn sheep have shared portions of their range. Like the pygmy rabbit, bison and antelope have declined in this region over the past several thousand years (Buechner 1953, Daubenmire 1970). The abundance of grazing ungulates likely never approached the levels found in the grasslands east of the Rocky Mountains and this is evidenced by the lower resilience of eastern Washington plant communities to the effects of heavy grazing (Daubenmire 1970).

Gahr (1993) was able to partition some of the data collected in her study of pygmy rabbits at Sagebrush Flat. The occupied habitat at Sagebrush Flat has been divided by a fence for many years. The approximately 1,133 ha (2,800 ac) area north of the fence has been grazed by cattle and horses at varying intensities and duration for many decades. At the time of Gahr's study, the area was being grazed by cattle for 3 months each fall. The 272 ha (680 ac) area south of the fence has not been grazed since at least 1957 (Guinn 1993). Gahr found no differences in the densities of burrow systems and burrow sites between the grazed and not recently grazed areas at Sagebrush Flat. Both burrow systems and burrow sites were distributed proportional to the area available in each type. However, there are differences in proportions of the areas in different soil conditions. Guinn (1993) reported these differences in terms of "range sites" which have not been characterized for their value to pygmy rabbits. The northern unit of the grazed section was estimated to be about 80% loamy sites, the southern section about 60% loamy and

25% shallow sites. The area not recently grazed was estimated to be comprised of about one third each shallow and loamy sites.

Gahr also found that the average home range size of adult males in the grazed area was significantly larger than that of adult males in the area not recently grazed. Adult males in the grazed area made more frequent long distance movements to search out females for breeding. This suggested that the density of adult females may have been lower in the grazed area. The ratio of animals trapped in the grazed and not recently grazed areas was lower than expected based on land area. Trapping effort for the two areas was not standardized so this result is not conclusive.

Seasonal

Pygmy rabbit diet changes somewhat with season. Sagebrush is eaten to the virtual exclusion of all other foods during winter. Grasses and forbs become more important in spring and summer (Bradfield 1974, Green 1979, Gahr 1993). Pygmy rabbits are not known to move seasonally to exploit new or different habitats. During winter, pygmy rabbits excavate extensive snow burrows which are heavily utilized for foraging (Bradfield 1974).

Pygmy Rabbit Population and Distribution

Population

Historic

Paleontological investigations suggest shrinkage of the pygmy rabbit's Pacific Northwest range over the past 7,000 years. This shrinkage may be the result of changes in climatic conditions which affect sagebrush plant communities (Butler 1972, Lyman 1991).

Within the past 75 years, available evidence suggests a marked decline in the pygmy rabbit's Washington range, now believed to be restricted to Douglas County and Grant County north of Quincy. Verified localities (Figure 2) indicate a past distribution which included portions of five counties. Virtually nothing is known about the abundance of the pygmy rabbit at any of these localities or the extent of area they occupied.

Published information does little to clarify the situation. Taylor and Shaw (1929) reported the pygmy rabbit as fairly common in the coulees and slopes of Adams County. Booth (1947) reported them very scarce, occurring only in small, limited areas in the arid parts of Adams and Grant counties. Dalquest (1948) considered the species rare and of local occurrence, restricted to the central portion of the Columbia Plateau. Buechner (1953), in reviewing the dramatic agricultural changes occurring in eastern Washington, predicted that the pygmy rabbit would disappear entirely in Washington. Maughn and Poelker (1976) indicated that due to its specialized habitat requirements, the pygmy rabbit was suffering a decline in numbers from habitat destruction.

There were no verified pygmy rabbit collections or reports between 1962 and 1979. In 1979, Washington Department of Fish and Wildlife biologists found pygmy rabbits at Sulphur Canyon in Douglas County (Lloyd 1979). Surveys of this area during 1985 found no signs of an extant colony (Poole 1985). It is likely that the Sagebrush Flat population identified in 1949-62 still existed at this time, but the specific location for the historic records was not known when the surveys were conducted. Because the 1985 searches failed to find pygmy rabbits anywhere in Washington, there was speculation that the species may have been extirpated. In December 1987, Department biologists discovered a colony of pygmy rabbits at Burton Draw in Douglas County (Table 2). Intensive surveys conducted in 1988 found colonies at four additional sites (Sagebrush Flat, Coyote Canyon, Whitehall, and Clay Site).

The five pygmy rabbit populations found during the late 1980s existed in pockets of suitable habitat in Douglas County. These populations were probably isolated from one another since there is little to no sagebrush landscape connecting them. Gahr (1993) suggested that although maximum movement distances found at Sagebrush Flat may not represent the absolute maximum possible of pygmy rabbits, movement of rabbits between the occupied sites was unlikely.

Three of the populations were extremely small (estimated at fewer than 30 active burrows), and one is estimated to comprise from 70 to 80 active burrows. The Sagebrush Flat population was the largest known population in Washington, with an estimated 588 active burrows (Table 3). Since pygmy rabbits use multiple burrows and share some burrows, the number of rabbits is fewer than the number of active burrows. Gahr (1993) used two techniques to estimate rabbit numbers at Sagebrush Flat. Using data on shared and unshared burrows, she estimated the Sagebrush Flat population to be 78 pygmy rabbits, with a possible range of 55 to 142. Using a second, independent technique based on radio telemetry data, she estimated the population to be 107 pygmy rabbits.

Table 2. Historic pygmy rabbit localities in Washington based on museum specimens and reliable reports. Map # refers to Figure 2 (WDFW 1995).

Location	County	Map#	Date(s)	Source ^a
Schrag	Adams	7	1956	WSU 56-45 (Drake)
Lind	"	8	1923	USNM 243294, 243344 (Finley)
Lind	"	8	1924	CSUF #643 (Lane)
Rattlesnake slope	Benton	9	1979	R. Fitzner (pers. comm.)
Hanford Reservation				
10 km E of Mansfield	Douglas	1	1950	PSM 2300 (Clanton)
Sulphur Canyon	"	2	1979	PSM 25856 (Lloyd)
Sagebrush Flat	"	3	1949	PSM 1992-7 (Clanton)
Sagebrush Flat	"	3	1949	WSU 49-357-362, 49-375 (Hudson)
Sagebrush Flat	"	3	1952	WSU 52-40, UBC 3058 (Hudson)
Sagebrush Flat	"	3	1962	PSM 8955-6 (Johnson)
Sagebrush Flat	"	3	1988	F. Dobler (pers. comm.)
Burton Draw	"	shaded	1987	R. Friesz (pers. comm.)
Coyote Canyon	"	shaded	1988	R. Friesz (pers. comm.)
Whitehall	"	shaded	1988	C. Garber (pers. comm.)
Clay Site	"	shaded	1988	R. Friesz (pers. comm.)
4.8 km NW of Ephrata	Grant	4	1949	PSM 2229 (Clanton)
Warden	"	5	1921	Couch (1923)
13 km W of Odessa	Lincoln	6	1949	PSM 2230 (Clanton)
2			.310	

Museum abbreviations as follows: James R. Slater Museum of Natural History, University of Puget Sound, Tacoma, Washington (PSM); Conner Museum, Washington State University, Pullman, Washington (WSU); University of British Columbia, Vancouver, B.C. (UBC); U.S National Museum, Washington D.C. (USNM); California State University, Fresno (CSUF). Specimen numbers are followed by collector's name in parentheses.

Current

The number of populations and numbers of pygmy rabbits have been declining since 1997. In 1995, five pygmy rabbit populations were known to exist in Douglas County and a sixth population was found in 1997. Between 1997 and 2000 five of the six populations disappeared; by March 2001, only one area, Sagebrush Flat, was known to still have rabbits. Small populations at several sites were extirpated for unknown reasons; other populations were extirpated by known wildfires. Numbers of active burrows on standardized plots at Sagebrush Flat have declined from 229 in 1995 to zero in 2001. Random searches did reveal some active burrows at Sagebrush Flat in March and April 2001. WDFW monitored known active burrows during December 2002 and found active burrows in one of the 3 general areas previously known. In this area, 6 of 7 burrows active during the 2001-2002 survey were still active, and in addition 5 newly active or constructed burrows were located. Additional scattered unknown active burrow may occur through movement of rabbits throughout the year.

Distribution

Historic

The population segment of pygmy rabbits in central Washington is believed to have been physically separated from the remainder of the species' range for the past 7,000 to 10,000 years. Columbia Basin pygmy rabbits historically occurred only in central Washington, including portions of Douglas, Grant, Lincoln, Adams, and Benton Counties. Currently, they are only known from a single site in southern Douglas County.

Current

North America

The pygmy rabbit is found throughout much of the sagebrush area of the Great Basin as well as some of the adjacent intermountain areas (Figure 1) (Green and Flinders 1980a). The eastern boundary extends to southwestern Montana and western Wyoming (Campbell *et al.* 1982). The southeastern boundary extends to southwestern Utah (Janson 1946, Pritchett *et al.* 1987) and includes the only occurrence of the species outside the limits of the Pleistocene Lake Bonneville (Columbia River) drainage. Central Nevada (Nelson 1909) and northeastern California (Orr 1940) form the southern and western limits. The northern boundary of the species' core range historically reached to the southern foothills of the Blue Mountain Plateau in eastern Oregon (Bailey 1936). However, Washington populations are farther north, extending into Douglas County. Within its range, the pygmy rabbit's distribution is far from continuous. It is patchily distributed, being found only in areas where sagebrush is tall and dense, and the soil is relatively deep.

Washington

The pygmy rabbit's Washington range is disjunct from the core range of the species, and likely has been for some time (Lyman 1991, Grayson 1987). The pygmy rabbit's current range is thought to be smaller than during its post-glacial population high, which occurred more than 7,000 years ago (Butler 1972). In the Northwest, a discontinuity developed when the pygmy rabbit's core range shrunk southward toward the central part of eastern Oregon (Weiss and Verts 1984). This discontinuity has left Washington populations isolated in a portion of their prehistoric range (Lyman 1991). The paleontological record verifies pygmy rabbits in Washington over 100,000 years ago. Documented localities of prehistoric occurrence indicate a former range slightly larger than what is documented from historic times. These records do not establish the prehistoric link to populations in either Oregon or Idaho, a link which must have occurred (Lyman 1991). Habitat changes, which reflect climate change over thousands of years, likely account for the isolation of Washington populations.

Table 2 lists reliable historic pygmy rabbit locations in Washington. In most cases voucher specimens are available in museums. The basis for much of our understanding of the pygmy rabbit's historic range in Washington comes from a 1949-50 study of the occurrence of campestral plague in rodents (Dobler, pers. comm.). W. Clanton was the field investigator for this study. One of Clanton's collection localities, Sagebrush Flat, was also a collection site of G. Hudson of the Charles R. Conner museum at Washington State University and M. Johnson, a mammalogist with the University of Puget Sound. The museum records associated with these collections describe the location differently, resulting in the mistaken impression that several localities were involved. Conversations with M. Johnson, examination of Hudson's field notes and Clanton's field maps have resulted in a clear understanding that all specimens were collected at Sagebrush Flat (Dobler, pers. comm.).

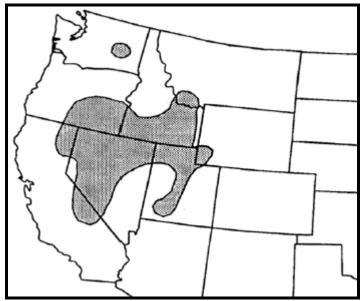


Figure 1. Current range of the pygmy rabbit (WDFW 1995).

Written information has contributed to confusion about the pygmy rabbit's former distribution in Washington. Couch (1923) described J. Finley's collection of pygmy rabbits as "near Ritzville" in Adams County. Hall (1981) referenced a record at Lind, also in Adams County. Rather than two separate locales, both of these published sources refer to J. Finley's collection of two pygmy rabbits which is part of the U.S. National Museum collection in Washington D.C. (Table 2). Booth (1947) reported collecting a pygmy rabbit from Crab Creek in Grant County. Recent examination of the specimen verifies that it is a Nuttall's cottontail (*Sylvilagus nuttallii*).

Williams (1975) was likely mistaken in reporting contemporary occurrence of pygmy rabbits in the Juniper Forest of Franklin County. He identified remains found in great horned owl (*Bubo virginianus*) pellets as those of pygmy rabbits and attributed an abundance of tracks observed in the area to pygmy rabbits. He also described pygmy rabbit sub-fossils from wind eroded dunes in the Juniper Forest. However, while Williams' work was an attempt at characterizing the complete bird and mammal fauna of the Juniper Forest, it did not recognize the presence of Nuttall's cottontails. Since there is considerable evidence that Nuttall's cottontails are the only abundant rabbit at the Juniper Forest (Miller 1977, Dobler pers. comm.), it is likely that Williams misidentified the remains from the owl pellets and the tracks he observed. The skeletal remains recovered from owl pellets could not be found in the University of Idaho's collection so they cannot be examined for verification of species (D. Johnson, pers. comm.).

Miller (1977) examined bones from erosion sites similar to the sites where Williams recovered sub-fossils. The bones found in these sites, where the wind has scoured away the sand, were left by animals inhabiting the Juniper Forest prior to sand dune formation. Pygmy rabbit bones were not uncommon and their occurrence provided evidence that pygmy rabbits have inhabited the area during the late Holocene (between 3,000 years ago and present). Miller trapped small mammals in the Juniper Forest but did not catch pygmy rabbits. He caught Nuttall's cottontails and considered them locally common. State biologists have surveyed portions of the area and have not found suitable pygmy rabbit habitat in the areas examined (Dobler, pers. comm.). Recent Department of Fish and Wildlife field inventories verify pygmy rabbits at five sites (all within the shaded area of Figure 2) within Douglas County, including the largest known Washington population at the Sagebrush Flat site where Clanton, Hudson, and Johnson collected.

The range of extant populations in Washington is provided in Figure 2.

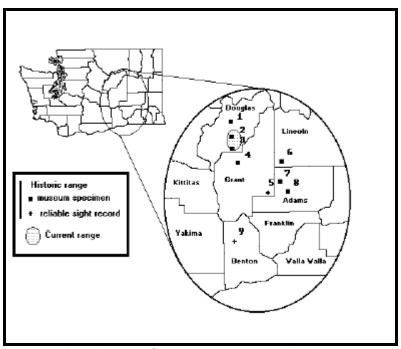


Figure 2. Distribution of the pygmy rabbit in Washington. Numbers refer to entries in Table 2 (WDFW 1995).

Pygmy Rabbit Status and Abundance Trends Status

The U.S. Fish and Wildlife Service (USFWS) listed the pygmy rabbits in the Columbia Basin of Washington under emergency provisions of the Endangered Species Act in November 2001. Emergency provisions were for an 8 month period, pending review and development of a final status decision. A final decision to list the Columbia Basin pygmy rabbit as federally endangered was issued in March 2003. A state recovery plan for the rabbit was written in 1995 and efforts have been underway to implement the plan despite less than full funding. In 1995, five pygmy rabbit populations were known to exist in Douglas and northern Grant Counties; a sixth population was found in 1997. Between 1997 and 2001 five of the six populations disappeared; by March 2001, only one area, Sagebrush Flat, was known to still have rabbits (Figure 3). Small populations at several sites were extirpated for unknown reasons; other populations were extirpated by known wildfires.




Figure 3. Pygmy rabbit population decline.

Detectable population cycles have been documented for some lagomorphs, such as the snowshoe hare (*Lepus americanus*) (Green and Evans 1940). Such predictable cycles are not known for pygmy rabbit populations.

Wilde (1978) concluded that pygmy rabbits have a lower potential for rapid increase in numbers than other lagomorphs. Unlike many lagomorphs, pygmy rabbits do not appear to be able to produce extra litters in response to favorable environmental conditions. It is, perhaps, their dependence upon a long-lived, slow-recovering food source (sagebrush) which has produced this population inertia. There is, however, evidence of marked population fluctuations in some areas. Local population declines have been reported during studies in Idaho, Utah, Oregon, and Wyoming (Janson 1946, Bradfield 1975, Weiss and Verts 1984, Katzner pers. comm.).

Trends

With the collapse of the pygmy rabbit population in the wild, WDFW evaluated a number of options. Leaving a few remaining rabbits in the wild would encumber the population with extreme risk. WDFW biologists believed the best option was to maintain the unique Washington pygmy rabbit was to collect rabbits from the wild that represent the unique genetic makeup of Washington pygmy rabbits and begin a captive breeding program to raise and release Washington pygmy rabbits.

A decision was made in May 2001 that the WDFW would work to maintain the unique genetics represented by Washington pygmy rabbits and would collect rabbits from the wild to begin a captive breeding program. The goal is to develop a captive population to ensure the maintenance of Washington's unique pygmy rabbits and to reintroduce sufficient numbers of captive-bred rabbits to re-establish populations in suitable habitat. Not all pygmy rabbits were collected from the wild; the decision was only to take enough rabbits to begin a captive breeding program. This decision was supported by the Wildlife Diversity Advisory Council and the Pygmy Rabbit Working Group. WDFW continued to follow those same goals in 2002.

Factors Affecting Pygmy Rabbit Population Status Key Factors Inhibiting Populations and Ecological Processes Present and Threatened Habitat Loss

Most of the former pygmy rabbit habitat in Washington has been altered to the point that it can no longer support pygmy rabbits. Additional losses may occur in the future through conversion

of shrub-steppe to cropland, sagebrush removal for cattle grazing, or wildfire. This is especially likely in areas where pygmy rabbits occur but have not yet been discovered.

Low Population

Even if the five existing pygmy rabbit habitats are maintained in their current condition, populations will remain vulnerable to extirpation. The historic pressures of habitat loss appear to be less important today, mainly due to recognition of the pygmy rabbit's endangered status. However, existing populations are believed to be below the level necessary for long-term viability. Populations comprised of few individuals are vulnerable to extirpation from a variety of factors, often acting in concert. Shaffer (1981) grouped threats to small populations into four categories: demographic stochasticity, environmental stochasticity, natural catastrophies, and genetic stochasticity. Demographic stochasticity is the natural random variation in survival and reproductive success of individuals in a population. Environmental stochasticity is variation in environmental factors such as food sources, disease vectors, predator and parasite populations, climate, and so forth. Natural catastrophes include fire, volcano eruptions, floods, landslides, and other devastating events. Genetic stochasticity results from changes in gene frequencies due to founder effect, random fixation, or inbreeding. Many of these factors vary naturally over time and do not pose a threat to large populations. However, small populations can be extinguished by unfavorable extremes of one or a combination of these factors.

Comparisons of initial population sizes for extant and extinct rabbit populations suggest that populations for this group need to be much larger than those of many other mammals to be secure (Soulé 1987). The wide fluctuations that have been evident in pygmy rabbit populations (Janson 1946, Bradfield 1975, Weiss and Verts 1984, Katzner, pers. comm.) suggest that it is a species, like other lagomorphs, that needs to be maintained at higher population levels than many other vertebrates to be considered secure.

From 2001 through 2003 Dr. Kenneth Warheit, WDFW conservation geneticist conducted population genetic analyses of pygmy rabbits from Washington, Oregon, Idaho, and Montana (WDFW; unpublished data). These analyses were based on muscle (ear punches) or blood tissue collected in the field, and skin tissue collected from museum specimens. Warheit (unpublished data) analyzed two types of DNA data: molecular sequences from the mitochondrial cytochrome <u>b</u> locus, and DNA fragment sizes from nine nuclear microsatellite loci. The cytochrome <u>b</u> locus or gene evolves more slowly than that of any of the microsatellite loci, and can provide a measure of genetic isolation at long temporal scales (thousand to millions of years).

Based on the samples analyzed thus far, the cytochrome \underline{b} type (haplotype) from Washington is invariant (i.e., only one haplotype present) and different from the three haplotypes shared among Montana, Idaho, and Oregon populations. The cytochrome \underline{b} and microsatellite data conclusively demonstrate that the Washington pygmy rabbit is isolated and very distinct from other pygmy rabbits and may have been isolated and distinct for thousands of years.

The Washington pygmy rabbit has reduced genetic variability compared with other pygmy rabbit populations. Based on a microsatellite analysis of museum skin samples from Sagebrush Flats, it appears that this reduction in genetic variability has existed for at least 50 years. Furthermore, genetic variability within Washington has continued to decline during the past 50 years in wild pygmy rabbits.

Genetic variability of captive animals has declined since the breeding program was initiated in 2001. In less than two years the captive pygmy rabbit population has lost a total of two

microsatellite alleles, and one of the microsatellite loci has become fixed at a single allele. Observed heterozygosity, a measure of genetic diversity, has declined nearly one-third from 0.35 in the founding population to 0.24 today. Moreover, since genetic drift occurs rather swiftly in small populations, many alleles are now present in only a few individuals, and one locus is now one individual away from fixation at a single allele. If this locus becomes fixed, three of the nine microsatellite loci will contain no genetic variability. Finally, the average relatedness among individuals in the captive Columbia Basin pygmy rabbit population is now 0.33, which represents a pairwise relatedness between a full (0.50) and half (0.25) sibling.

Habitat Linkages

Green and Flinders (1980b) noted the importance of habitat connectivity and travel corridors. The ability of pygmy rabbits to rebound after periods of unfavorable conditions depends, in part, on landscape features that allow animals to disperse and recolonize suitable habitats. Long-term population maintenance, without human intervention, will likely depend upon establishment of habitat corridors linking the existing small, isolated populations. Such habitat linkages would increase the probability that the habitat which now supports a population would continue to be occupied by pygmy rabbits in the future.

Fire

Range fires can eliminate sagebrush from large areas and are a potential threat to existing pygmy rabbit populations. Sagebrush is slow to re-establish after a range fire. A Benton County pygmy rabbit habitat discovered by R. Fitzner in 1979 was destroyed by fire soon after its discovery. Sagebrush Flat, which contains Washington's largest known pygmy rabbit population, is an area penetrated by open, poor quality roads that are used for night-time parties and other social activities where fires are sometimes built.

Interspecific Relationships

Because existing pygmy rabbit colonies are mostly small in size and found in isolated patches of habitat, predators may be a significant factor in reducing or limiting populations. Davis (1939) states that pygmy rabbits are infested with endoparasites as well as ectoparasites. Ticks, fleas, and lice may be found on every animal examined (Davis 1939). Fleas are abundant on some specimens. Gahr (1993) observed fleas on pygmy rabbits at Sagebrush Flat year-round, with the greatest infestations occurring from February to May. Ticks were seen on rabbits from March to September with the highest infestation in the spring. Bot fly larvae (*Cuterebra maculata*) were found on two pygmy rabbits in grazed portions of Sagebrush Flat during September. Bot fly larvae were also found on three cottontail rabbits in the grazed area.

Although Gahr cautioned that the sample size was too small to draw conclusions, she suggested that cows may act as a vector for spreading the parasites or that the bot flies might be attracted to the grazed area by cow manure. At the Idaho National Engineering Laboratory site, 19% of pygmy rabbits trapped during a 1975-1977 study had bot fly larvae. The study area had been closed to grazing since 1953 (Wilde 1978). Bot fly larvae develop under a rabbit's skin, dropping out through a hole in the skin during late summer or fall. In general, bot fly larvae do not result in serious injury or death (Hall, pers. comm.).

- Ashley, P. 1992. Grand Coulee Dam wildlife mitigation program pygmy rabbit programmatic management plan, Douglas County, Washington. Bonneville Power Admin. Portland, Oreg. 87pp.
- Bailey, V. 1936. The mammals and life zones of Oregon. North Am. Fauna 55:1-416.
- Baird, C. R. 1972. Development of Cuterebra ruficrus (Diptera: Cuterebridae) in six species of rabbits and rodents with a morphological comparison of C. ruficrus and C. jellisoni third instars. J. Med. Entomol. 9:81-85.
- Blackburn, D. F. 1968. Behavior of white-tailed and black-tailed jackrabbits of mideastern Oregon, M.S. Thesis, Univ. Idaho, Moscow. 47pp.
- Blaisdell, J. P. 1953. Ecological effects of planned burning of sagebrush-grass range on the Upper Snake River Plains. U.S. Dept. Agr. Tech. Bull. 1075. 39pp.
- Booth, E. S. 1947. Systematic review of the land mammals of Washington. Ph.D. Thesis, State Coll. Wash., Pullman. 646pp.
- Borell, A. E., and R. Ellis. 1934. Mammals of the Ruby Mountains region of northeastern Nevada. J. Wildl. Manage. 15:12-44.
- Bradfield, T. D. 1974. On the behavior and ecology of the pygmy rabbit Sylvilagus idahoensis. M.S. Thesis, Idaho State Univ., Pocatello. 43pp.
- Buechner, H. K. 1953. Some biotic changes in the state of Washington, particularly during the century 1853-1953. Res. Stud. State Coll. Wash. 21:154-192.
- Butler, B. R. 1972. The Holocene or postglacial ecological crises on the eastern Snake River plain. Tebiwa 15:49-63.
- Burt, W. H., and R. P. Grossenheider. 1964. A field guide to mammals. Houghton- Mifflin Co., Boston, Mass. 282pp.
- Campbell, T. M., III, T. W. Clark, and C. R. Groves. 1982. First record of pygmy rabbits (Brachylagus idahoensis) in Wyoming. Great Basin Nat. 42(1):100.
- Caras, R. A. 1967. North American mammals. Meredith Press, New York. 578pp.
- Couch, L. K. 1923. Pygmy rabbit in eastern Washington. Murrelet 4(2):16.
- Dalquest, W. W. 1948. Mammals of Washington, Univ. Kans., Lawrence. 444pp.
- Daubenmire, R. 1970. Steppe vegetation of Washington. Wash. Agric. Exp. Stn., Tech. Bull. 62. 131pp.
- Davis, W. B. 1939. The recent mammals of Idaho. Cayton Printers, Ltd., Caldwell, Idaho. 400pp.
- Dobler, F. C. 1992. The shrub-steppe ecosystem of Washington: a brief summary of knowledge and nongame wildlife conservation needs. Unpubl. Rep. Wash. Dept. Wildl., Olympia. 17pp.
- _____, and K. R. Dixon. 1990. The pygmy rabbit Brachylagus idahoensis. Pages 111-115 in J. A. Chapman and J. E. C. Flux, eds. Rabbits, hares and pikas--Status survey and conservation action plan. IUCN/SSC Lagomorph Specialist Group.
- Ellison, L. 1960. Influence of grazing on plant succession of rangelands. Botan. Rev. 26:1-76. Fisher, J. S. 1979. Reproduction in the pygmy rabbit in southeastern Idaho. M. S. Thesis. Idaho State Univ. Pocatello. 33pp.

- Gahr, M. L. 1993. Natural history, burrow habitat and use, and home range of the pygmy rabbit (Brachylagus idahoensis) of Sagebrush Flat, Washington. M.S. Thesis., Univ. Wash., Seattle, 125pp.
- Gashwiler, J. S., W. L. Robinette, and O. W. Morris. 1960. Food of bobcats in Utah and eastern Nevada. J. Wildl. Manage. 24:226-229.
- Grayson, D. K. 1987. The biogeographic history of small mammals in the Great Basin: observations on the last 20,000 years. J. Mammal. 68:359-375.
- Green, J. S. 1978. Pygmy rabbit and coyote investigations in southeastern Idaho. Ph.D. Diss., Brigham Young Univ., Provo, Utah. . 1979. Seen any Lepus idahoensis lately? Idaho Wildl. 1:24-25.
- , and J. T. Flinders. 1979a. Homing by a pygmy rabbit. Great Basin Nat. 39:88.
 - _____, and _____. 1979b. Techniques for capturing pygmy rabbits. Murrelet 60:112-113.
- ____, and _____. 1980a. Brachylagus idahoensis. Amer. Soc. Mammal. Mammalian Species No. 125:1-4.
- , and 1980b. Habitat and dietary relationships of the pygmy rabbit. J. Range Manage. 33(2):136-142.
- Green, R. G., and C. A. Evans. 1940. Studies on a population cycle of snowshoe hares on the Lake Alexander area. II. Mortality according to age groups and seasons. J. Wildl. Manage. 4: 267-278.
- Guinn, K. 1993. Pygmy rabbit livestock coordinated resource management plan for Sagebrush Flat. Unpubl. Rept. Wash. Dept. Nat. Res., Wash. Dept. Fish and Wildl., Soil Conserv. Serv., Ephrata. 59pp.
- Hall, E. R. 1946. Mammals of Nevada. Univ. Calif. Press, Berkeley. 710pp.
- _____. 1951. A symposium of the North American Lagomorpha. Univ. Kans., Lawrence. 202pp.
- . 1981. Mammals of North America. Vol. 1 & 2. Ronald Press Co., New York, New York. 1162pp.
- ____, and K. R. Kelson. 1959. Mammals of North America. Ronald Press Co., New York, N.Y. 1083pp.
- Hibbard, C. W. 1963. The origin of the P3 pattern of Sylvilagus, Caprolagus, Oryctolagus and Lepus. J. Mammal. 44:1-15.
- Ingles, L. G. 1965. Mammals of the Pacific states. Stanford Univ. Press, Stanford, Calif. 506pp.
- Janson, R. G. 1946. A survey of the native rabbits of Utah with reference to their classification, distribution, life histories and ecology. M.S. Thesis., Utah State Univ., Logan.
- Johnson, M. J. 1968. Application of blood protein electrophoretic studies to problems in mammalian taxonomy. Syst. Zool. 17:23-30.
- , P. W. Cheney, and T. H. Scheffer. 1950. Mammals of the Grand Coulee, Washington. Murrelet 31:39-42.
- Jones, F. L. 1957. Southern extension of the range of the pygmy rabbit in California. J. Mammal. 38:274.
- Kehne, J. 1991. Sagebrush Flat pygmy rabbit project--soils report. Unpubl. Rep. Wash. Dept. Wildl., Olympia. 119pp.
- Kritzman, E. B. 1977. Little mammals of the Pacific Northwest. Pacific Search Press, Seattle. 120pp.

- Larrison, E. J. 1970. Washington mammals. Seattle Audubon Soc. 243pp.
- . 1976. Mammals of the northwest. Seattle Audubon Soc. 256pp.
- Lloyd, T. 1979. Pygmy rabbit. Unpubl. Rep. Wash. Dept. Wildl., Olympia. 14pp.
- Lyman, R. L. 1991. Late quaternary biogeography of the pygmy rabbit (Brachylagus idahoensis) in eastern Washington. J. Mammal. 72(1):110-117.
- Maughn, E., and R. J. Poelker. 1976. A contribution towards a list of species requiring special environmental consideration in Washington. Unpubl. Rep. Wash. Dept. Game, Olympia.
- Merriam, C. H. 1891. Results of a biological reconnaissance of south-central Idaho. USDA Biol. Surv. North Am. Fauna 5:1-416.
- Miller, S.M. 1977. Mammalian remains from the Juniper Forest Preserve, Franklin County, Washington. M.S. Thesis., Univ. Idaho, Moscow. 40pp.
- Nagy, J. G., H. W. Steinhoff, and C. M. Ward. 1964. Effects of essential oils of sagebrush on deer rumen microbial function. J. Wildl. Manage. 28:785-790.
- Nelson, E. W. 1909. The rabbits of North America. North Am. Fauna 29:11-314.
- Olendorff, R. R. 1993. Status, biology, and management of ferruginous hawks: a review. Raptor Res. and Tech. Asst. Cen., Spec. Rep. U. S. Dep. Interior, Bur. Land Manage., Boise, Id. 84pp.
- Olterman, J. H. 1972. Rare, endangered, and recently extirpated mammals in Oregon. M.S. Thesis., Oreg. State Univ., Corvallis.
- Orr, R. T. 1940. The rabbits of California. Occas. Pap. Calif. Acad. Sci. 19:1-227.
- Poole, L. 1985. Pygmy rabbit investigation--Region 2. Unpubl. Rep. Wash. Dept. Wildl., Olympia. 15pp.
- Pritchett, C. L., J. A. Nilsen, M. P. Coffeen, and H. D. Smith. 1987. Pygmy rabbits in the Colorado River drainage. Great Basin Nat. 47:231-233.
- Regnery, D. C., and I. D. Marshall. 1971. The susceptibility of six leporid species to California myxoma virus and the relative infectivity of their tumors for mosquitoes. Am. J. Epidemiol. 94(5):508-513.
- Salwasser, H., S. P. Mealey, and K. Johnson. 1984. Wildlife population viability a question of risk. Trans. North Am. Wildl. and Natural Resour. Conf. 49:421-439.
- Shaffer, M. L. 1981. Minimum population sizes for species conservation. BioScience 31(2):131-134.
- Schantz, V. S. 1947. Extension of the range of Brachylagus idahoensis. J. Mammal. 28:187-188.
- Severaid, J. H. 1950. The pygmy rabbit (Sylvilagus idahoensis) in Mono County, California. J. Mammal. 31:1-4.
- Soulé, M. E. 1987. Where do we go from here? Pages 175-183 in M. E. Soulé, ed. Viable Populations for Conservation. Cambridge Univ. Press, Cambridge.
- Stevens, R. 1984. Population dynamics of two sagebrush species and rubber rabbitbrush over 22 years of grazing use by three animal classes. Paper presented at the symposium: Biology of Artemisia and Chrysthamnus. Provo, Utah. July 9-13, 1984.
- Taylor, W. P., and W. T. Shaw. 1929. Provisional list of land mammals of the state of Washington. Occas. Pap. No. 2. Charles R. Conner Museum, Wash. State Univ., Pullman.

- Tisdale, E. W. and M. Hironaka. 1981. The sagebrush-grass region: A review of the ecological literature. Bull. 33. Coll. For., Wildl. and Range Sci. Univ. of Idaho, Moscow. 31pp.
- U.S. Department of Energy. 1992a. Sharp-tailed grouse and pygmy rabbit wildlife mitigation project. Draft environmental assessment. Bonneville Power Admin., Portland, Oregon. 32pp.
- _____. 1992b. Sharp-tailed grouse and pygmy rabbit wildlife mitigation project. Environmental assessment. Bonneville Power Admin., Portland, Oregon. 39pp.
- Walker, E. P., F. Warnick, K. I. Lange, H. E. Uible, S. E. Hamlet, M. A. Davis, and P. F. Wright. 1964. Mammals of the world. Johns Hopkins Press, Baltimore, Md.
- Washington Department of Fish and Wildlife. 1995. Washington state recovery plan for the pygmy rabbit. Wildlife Management Program, Wash. Dep. Fish and Wildl., Olympia. 73pp.
- Weiss, N. T., and B. J. Verts. 1984. Habitat and distribution of pygmy rabbits (Sylvilagus idahoensis) in Oregon. Great Basin Nat. 44(4):563-571.
- White, S. M., B. L. Welch, and J. T. Flinders. 1982. Monoterpenoid content of pygmy rabbit stomach ingesta. J. Range Manage. 35(1):107-109.
- Wilde, D. B. 1978. A population analysis of the pygmy rabbit (Sylvilagus idahoensis) on the INEL site. Ph.D. Diss., Idaho State Univ., Pocatello.
- _____, J. S. Fisher, and B. L. Keller. 1976. A demographic analysis of the pygmy rabbit, Sylvilagus idahoensis. Pages 88-105 in 1975 Progress Report, Idaho National Engineering Laboratory Site Radioecology-ecology Programs, IDO-12080. Natl. Tech. Info. Serv., Springfield, Virg.
- Williams, E. C. 1975. The birds and mammals of the Juniper Forest--A study of their ecology and distribution. M.S. Thesis., Univ. Idaho., Moscow. 73pp.
- Yahner, R. H. 1982. Microhabitat use by small mammals in farmstead shelter-belts. J. Mammal. 63:440-445.

Personal Communications

- Dr. Bruce B. Davitt Todd E. Katzner, Wash. State Univ. Nat. Res. Sci., Wildl. Habitat Lab., Pullman, Washington
- Fred C. Dobler, Area Wildlife Biologist, Wash. Dept. of Fish and Wildl., Ephrata, Washington John Doremus, Wildlife Management Biologist, Bureau of Land Management, Boise, Idaho
- Dr. Richard Fitzner, Research Ecologist, Battelle Pacific Northwest Laboratories, Richland, Washington
- Ron Friesz, Area Habitat Biologist, Wash. Dept. of Fish and Wildl., Ephrata, Washington Chris Garber, Wildlife Biologist, Wash. Dept. of Fish and Wildl., Ephrata, Washington
- Dr. Briggs Hall, D. V. M., Wash. Dept. of Fish and Wildl., Olympia, Washington
- Dr. Donald R. Johnson, Professor of Zoology, Department of Biological Sciences, University of Idaho, Moscow, Idaho
- Dr. M. L. Johnson, Curator of Mammals, Thomas Burke Memorial Washington State Museum, University of Washington, Seattle, Washington
- Morie Whalen, Wildlife Biologist, Wash. Dept. of Fish and Wildl., Olympia, Washington

Sage Grouse (Scientific Name) Introduction

Sage grouse inhabit the shrub steppe and meadow steppe region of eastern Washington. Typically, low rolling hills and adjacent valleys provide the best topography and habitat for sage grouse. Suitable sage grouse habitat contains medium to dense sagebrush stands with tall and short sagebrush plants along with a variety of forbs and grasses.

Sage grouse were historically distributed throughout much of the western United States and the southern border of three western Canadian provinces. Their range followed the distribution of sagebrush in the climax sagebrush and prairie ecosystems. From 1900 to the 1930's, sage grouse populations steadily declined throughout North America. From 1940 to 1950, sage grouse declines stabilized but remained permanently reduced because of habitat loss and degradation.

In Washington, sage grouse historically ranged from the Columbia River, north to Oroville, west to the foothills of the Cascade, and east to the Spokane River. By 1860, sage grouse had declined and were rarely seen in some areas that had formerly contained numerous birds. By the early 1900s, sage grouse had been extirpated from Spokane, Columbia, and Walla Walla Counties and perhaps other counties that historically contained small populations. The breeding population in Lincoln County was essentially eliminated by 1985 because of habitat alteration. The sage grouse population on the Fitzner and Eberhardt Arid Lands Ecology Reserve at Hanford (Hanford Site) in Benton County has evidently been extirpated due to catastrophic fires in 1981 and 1984. No sage grouse have been found there in recent surveys. The Badger Pocket area of Kittitas County historically supported large numbers of sage grouse, but they were extirpated by 1987 due to conversion of shrub steppe to agriculture in the 1970's and 1980's.

Recent surveys indicate there are 2 relatively isolated sage grouse populations remaining in Washington. One population is found in Douglas and Grant counties, predominantly on private land. The other population is found on the federally managed Yakima Training Center in Kittitas and Yakima counties which, together with the Hanford site, comprise the largest block of shrub steppe remaining in Washington. These sage grouse populations are isolated from surrounding populations in Idaho and Oregon.

The reduction in sage grouse numbers and distribution in Washington is primarily attributed to loss and degradation of habitat through conversion to agriculture and other land uses. Before the arrival of early settlers, the climax condition in the shrub steppe region of eastern Washington consisted of tracts of native sagebrush and bunchgrass species. Agricultural expansion, overgrazing, and sagebrush control through burning, mechanical removal, and chemical control, severely degraded sage grouse habitat. Approximately 40% remains of the estimated 4.16 million ha (10.4 million acres) of shrub steppe that existed in eastern Washington before European settlement. Sage grouse habitat is a subset of this remaining acreage, and factors affecting occupancy include elevation, slope, soil type, size of shrub steppe patch, and habitat quality.

Sources of mortality of sage grouse include predation, weather, accidents, disease and parasitism, and environmental hazards such as pesticides. These natural and man-influenced factors become more important management issues with small populations. Predation is a limiting factor throughout the annual sage grouse cycle, but its severity depends on habitat quality. Raptors and coyotes are the primary predators of sage grouse while corvids, badgers, and ground squirrels are the most important nest predators. Weather can influence nesting success and survival of young chicks. Diseases and parasites do not appear to be a significant source of mortality.

Sage grouse have survived in Washington in part because portions of the land in Douglas County are poorly suited to agriculture, and in part because military ownership of the Yakima Training Center prevented agriculture and most other development. Sage grouse habitat has improved on lands under the federal Conservation Reserve Program (CRP). Sage grouse populations have increased in Douglas County since 1992. This may represent improving habitat conditions or the cyclical nature of sage grouse populations evident in past years. Listing sage grouse may be of concern for private landowners due to fears of regulation. However, listing will be a benefit to many landowners interested in enrolling lands in the federal CRP program, as concerns for sage grouse habitat increase the likelihood of land being enrolled. CRP contracts for approximately 785,000 acres in Washington expired in 1997. Applications for re-enrollment were submitted for 591,000 acres, and 483,000 were accepted (82%). The removal of important habitat in Grant and Douglas counties from the CRP program would reverse habitat gains in recent years, and could cause further declines in sage grouse numbers.

Lek counts and harvest information indicate a serious decline in the sage grouse population in Washington. Harvests averaged 1,842 sage grouse from 1951 to 1973, moved below 1,000 after 1974, and declined to 18 in 1987. The season was closed in 1988. The number of males per active lek declined statewide from 35 males/lek in 1970 to 16 males/lek in 1997. One factor that may exaggerate this trend is that the leks added to the count later in the period may have been smaller.

The statewide breeding population of sage grouse in Washington in 1997 was estimated to be approximately 900-1000 birds. About 600 sage grouse are located in Douglas County and 300 - 400 are located in Kittitas and Yakima counties. Scattered sage grouse also exist on the periphery of the range but are not believed to play a significant role in the dynamics of the population in Washington.

Management activities in Washington include annual surveys by the Department of Fish and Wildlife to monitor populations, development of a management plan for sage grouse, acquisition and restoration of habitat, and coordination of activities with other land management agencies. Research has and will continue to be conducted on both populations. A conservation agreement with the U.S. Army and U.S. Fish and Wildlife Service has been developed for management of sage grouse habitat on the Yakima Training Center.

The sage grouse population and corresponding sage grouse habitat in Washington has declined significantly. Sage grouse range has declined to about 8 - 10 % of historic range. Local populations were extirpated as recently as the mid-1980's. Major threats that remain to the two small populations include the potential for catastrophic fire, impacts of military training, impacts of intensive grazing, continued conversion of shrub steppe to cropland or residential development, and the uncertain long term future of the federal Conservation Reserve Program.

Sage Grouse Life History, Key Environmental Correlates, and Habitat Requirem Life History Diet	ents
Reproduction	

Migration

Nesting

Mortality
Harvest Historic
Current
Habitat Requirements
Sage Grouse Population and Distribution Population Historic
Current
Captive Breeding Programs, Transplants, Introductions Historic
Current
Distribution Historic
Current
Sage Grouse Status and Abundance Trends Status
Trends
Factors Affecting Sage Grouse Populations and Ecological Processes

References

Sage Thrasher (Oreoscoptes montanus)

Introduction

Sage thrasher (*Oreoscoptes montanus*) appears to be stable or increasing in much of its range. Sage thrashers can likely persist with moderate grazing and other land management activities that maintain sagebrush cover, tall vigorous shrubs, and the quality and integrity of native vegetation. Sage thrashers are vulnerable where sagebrush habitats are severely degraded or converted to annual grasslands or to other land uses.

There is a high probability of sustaining sage thrashers wherever native sagebrush habitats are maintained with high shrub vigor, tall shrubs, horizontal shrub patchiness, and an open understory of bare ground and native bunchgrasses and forbs.

Sage Thrasher Life History, Key Environmental Correlates, and Habitat Requirements Life History

Diet

Sage thrashers forage on the ground for a variety of insect prey, especially ants, ground beetles, and grasshoppers (Vander Haegen 2003). Birds may also eat other arthropods, berries, and plant material (Reynolds *et al.* 1999). All foraging activity occurs during the day. Little information is available on the importance of access to free water (Reynolds *et al.* 1999). Sage thrashers may occasionally predate nests of other shrub-steppe bird species (Vander Haegen *et al.* 2002).

Reproduction

Sage thrasher clutch size is four to seven (usually three to five). The incubation period is about 15 days, by both sexes. Sage thrasher nestlings are altricial and downy. Sage thrashers can probably raise two broods per season, but probably only one brood per year in British Columbia (Cannings 1992). In Oregon, reproductive parameters were not associated with climatic variation (Rotenberry and Wiens 1989).

Chicks fledge when 10 - 11 days of age (Howe 1992; Reynolds 1999). Both parents brood and feed the young. Juveniles continue to be fed by parents for about a week after fledging, during which time they remain close to the nest (Reynolds *et al.* 1999).

Nestina

In Idaho, nest success (number of nests producing 1 fledgling) averaged 46%. The mean number of young fledged per successful nest varied from an average of 2.2 - 3.5 (Reynolds and Rich 1978; Reynolds 1981; Howe 1992). In eastern Washington, nest success is 38 % (Altman and Holmes 2000).

Females usually lay one clutch per breeding season but will lay a replacement clutch if the first nest is predated (Reynolds and Rich 1978). In Washington, egg laying commences in early April (Reynolds *et al.* 1999). A five-year study of sage thrashers in central Oregon found significant differences in clutch size among years (Rotenberry and Wiens 1989).

Migration

Sage thrasher populations in Washington are migratory. Birds arrive in late March to establish breeding territories and leave in August - September. Territory size averaged 0.96 ha (2.4 ac) and ranged from 0.6 to 1.6 ha (1.5 - 4.0 ac) in south central Idaho (Reynolds and Rich 1978).

Mortality

Little information is available regarding sage thrasher survivorship or longevity. Snakes, particularly gopher snakes (*Pituophis melanoleucus*) and Townsend's ground squirrels (*Spermophilus townsendi*) are known nest predators (Rotenberry and Wiens 1989). Presumed

nest predators include common ravens (*Corvus corax*), loggerhead shrike (*Lanius Iudovicianus*), and long-tailed weasels (*Mustela frenata*) (Rotenberry and Wiens 1989, Reynolds *et al.* 1999).

Habitat Requirements

Sage thrashers are considered a shrub-steppe obligate species and are dependent upon areas of tall, dense sagebrush (*Artemisia tridentata*) within large tracts of shrub-steppe habitat (Knock and Rotenberry 1995; Paige and Ritter 1999; Vander Haegen 2003). In shrub-steppe communities in eastern Washington, sage thrashers are more abundant on loamy and shallow soils than areas of sandy soils, and on rangelands in good and fair condition than those of poor condition (Vander Haegen *et al.* 2000; Vander Haegen 2003). The presence of sage thrashers is positively associated with percent shrub cover and negatively associated with increased annual grass cover (Dobler *et al.* 1996). Total shrub cover and abundance of shrub species, especially sage brush are important habitat features for sage thrashers. Occurrence of sage thrashers in sagebrush habitat has been correlated with increasing sagebrush, shrub cover, shrub patch size, and decreasing disturbance (Knick and Rotenberry 1995).

Nesting

Sage thrasher nests are constructed either in or under sagebrush shrubs. Twenty-one of 34 (62%) nests located in south central Idaho were constructed on the ground. Elevated nests were constructed 4-16 in. above ground in sagebrush 30-45 in. tall while ground nests were constructed under sagebrush 22-35 in. tall (Reynolds and Rich 1978). Sagebrush shrubs selected for nesting are usually taller, and have greater crown height and width than random (Reynolds *et al.* 1999). In Washington, nests are usually located in tall sagebrush shrubs, average height 40 in. (Vander Haegen 2003).

Breeding

Sage thrashers breed in sagebrush plains, primarily in arid or semi-arid situations, rarely around towns (AOU 1998). The birds usually breed between 1,300 and 2,000 meters above sea level (Reynolds and Rich 1978). In eastern Washington, sage thrashers showed the strongest correlation to the amount of sagebrush cover of all shrub-steppe birds and were most abundant where sagebrush percent cover was 11%, which is similar to estimated historic sagebrush cover (Dobler 1992, Dobler *et al.* 1996). In northern Great Basin, the sage thrasher breeds and forages in tall sagebrush/bunchgrass, juniper/sagebrush/bunchgrass, mountain mahogany/shrub, and aspen/sagebrush/bunchgrass communities (Maser *et al.* 1984). Sage thrashers are positively correlated with shrub cover, shrub height, bare ground, and horizontal heterogeneity (patchiness). They are negatively correlated with spiny hopsage, budsage, and grass cover (Rotenberry and Wiens 1980, Wiens and Rotenberry 1981). In Idaho, sage thrashers are more likely to occur in sites with higher sagebrush cover and greater spatial similarity within a one-kilometer radius (Knick and Rotenberry 1995). In Nevada, sage thrashers are found most often on plots with taller, denser sagebrush (Medin 1992).

Sage thrashers usually nests within 1 meter of the ground in a fork of shrub (almost always sagebrush) and sometimes nest on the ground (Harrison 1978; Reynolds 1981; Rich 1980). In southeastern Idaho, sage thrashers nested in clumps of tall big sagebrush, with dense foliage overhead, invariably a depth of 0.5 meter from nest to shrub crown, and nests tending to be on the southeast side of the shrub (Petersen and Best 1991). Reynolds (1981) recorded a mean nest shrub height of 89 cm, a mean nest height 18 cm, and a mean distance between nest and shrub crown of 58 cm. For nests placed within shrubs, Rich (1980) observed a mean nest shrub height of 83 cm, a mean nest height of 23 cm, and a mean distance between nest and shrub crown of 60 cm (n = 114 nests). The distance between nest and shrub crown is nearly always the same (58 to 60 cm) whether the nest is placed on the ground or within a shrub, presumably for optimum shading and shelter (Reynolds 1981; Rich 1980).

Non-breeding

In winter, sage thrashers use arid and semi-arid scrub, brush and thickets.

Sage Thrasher Population and Distribution

Population

Historic

The only historic population estimate found was Jewett *et al.* (1953) given by Kennedy (1914: 252) who estimated there were 5 pairs/mi² through the Yakima Valley.

Current

Breeding density rarely exceeds 30 per km² (Rotenberry and Wiens 1989). In eastern Washington sagebrush shrub-steppe, mean breeding densities were reported at 0.09-0.2 individuals/ha (Dobler *et a.l* 1996). Medin (1990) reported breeding densities of 0.05 individuals/ha or less in shadscale habitat in eastern Nevada. Territory size in eastern Idaho averaged 8 territories/1.86 ha in one year, and 11 territories/1.14 ha the following year (Revnolds 1981).

On the Yakima Training Center density estimates ranged from 17-31 birds/km² in sagebrush habitat (Shapiro and Associates 1996), whereas Schuler *et al.* (1993) on Hanford Reservation, reported density from 0.17-0.23 birds/km².

The relative abundance of sage thrashers is significantly positively correlated with the following species in the western U.S., based on North American Breeding Bird Survey data (T.D. Rich, unpubl. data): Brewer's sparrow (*Spizella breweri*) (r = 0.87, P < 0.001), sage sparrow (*Amphispiza belli*) (r = 0.73, P < 0.001), gray flycatcher (Empidonax wrightii) (r = 0.73, P < 0.001), sage grouse (*Centrocercus urophasianus*) (r = 0.71, P < 0.001), rock wren (*Salpinctes obsoletus*) (r = 0.61, P < 0.001), vesper sparrow (*Pooecetes gramineus*) (r = 0.53, P < 0.001), prairie falcon (*Falco mexicanus*) (r = 0.53, P < 0.001), and green-tailed towhee (*Pipilo chlorurus*) (r = 0.51, P < 0.001).

Distribution

Historic

Jewett *et al.* (1953) described the distribution of the sage thrasher as a summer resident at least from March to August irregularly through the sagebrush of the Upper Sonoran Zone in eastern Washington. They describe its summer range as north to Soap Lake, Almira, St. Andrews and Withrow; east to Sprague and Spokane; south to Bickleton, Wallula, Horse Heaven, and Kiona; and west to Ellensburg and Yakima Valley. Jewett *et al.* (1953) also note that Snodgrass observed none in the desert of Franklin and western Walla Walla counties, but found it rather numerous on the west side of the Columbia River between White Bluffs and Yakima, a few inhabiting tree-covered area along the Yakima River, and abundant in the arid Horse Heaven country. They note that the species has been reported as far east as Sprague and Riverside. Hudson and Yocom (1954) described the sage thrasher as uncommon and locally distributed summer resident in sagebrush areas. They note it presence was recorded by Taylor around Spokane and also that one record exits near Pullman.

Sage thrashers inhabited large, lowland areas of southeast Washington when it consisted of shrub-steppe habitat. Conversion of shrub-step to agricultural use has greatly reduced the habitat available to the sage thrasher, resulting in localized populations associated with existing sagebrush habitat in eastern Walla Walla and northeast Asotin counties (Smith *et al.* 1997).

Current

Sage thrashers are a migratory species in the state of Washington; birds are present only during the breeding season. Confirmed breeding evidence has been recorded in Douglas, Grant,

Lincoln, Adams, Yakima, and Kittitas counties. Core habitats also occur in Okanogan, Chelan, Whitman, Franklin, Walla Walla, Benton, Klickitat, and Asotin counties (Smith *et al.* 1997). Estimates of sage thrasher density in eastern Washington during 1988-89 was 0.5 birds/ac (Dobler *et al.* 1996).

Breeding

During the breeding season, sage thrashers are found in southern British Columbia, central Idaho, and south-central Montana south through the Great Basin to eastern California, northeastern Arizona, and west-central and northern New Mexico (AOU 1983; Reynolds *et al.* 1999). Sage thrashers breed at least irregularly in southern Alberta and southern Saskatchewan (Cannings 1992) (Figure 1).

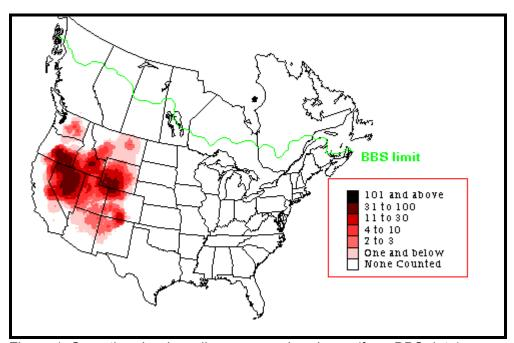


Figure 1. Sage thrasher breeding season abundance (from BBS data).

Non-breeding

Sage thrashers are found in central California, southern Nevada, northern Arizona, central New Mexico, and central Texas south to southern Baja California, northern Sonora, Chihuahua, Durango, Guanajuato, northern Nuevo Leon, and northern Tamaulipas (AOU 1983; Reynolds *et al.* 1999) (Figure 2).

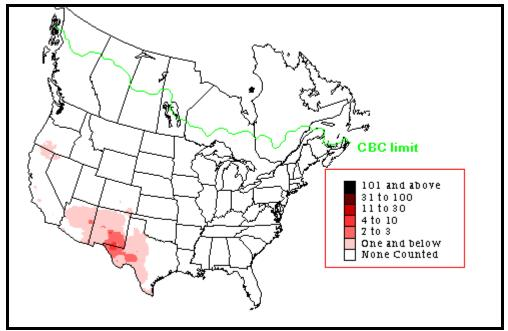


Figure 2. Sage thrasher winter season abundance (from CBC data).

Sage Thrasher Status and Abundance Trends Status

The sage thrasher is considered a 'state candidate' species by the Washington Department of Fish and Wildlife. In Canada, sage thrashers are on the British Columbia Environment Red List (review for endangered and threatened status). They are considered a priority species by the Oregon-Washington Chapter of Partners in Flight and are on the Audubon Society Watch List for Washington State. Sage thrashers are listed as a species of high management concern by the Interior Columbia River Basin Ecosystem Management Project (Saab and Rich 1997).

Trends

North American Breeding Bird Survey (BBS) data (1966-1996) show a non-significant sage thrasher survey-wide increase (n = 268 survey routes) (Figure 3). There have been increasing trends in all areas except Idaho (-1.0 average decline per year, non-significant, n = 29) and the Intermountain Grassland physiographic region (-4.0 average decline per year, significant, n = 26) for 1966-1996. BBS data indicate a significant decline in Intermountain Grassland for 1980-1996 (-8.8 average per year decrease, n = 22). Significant long-term increases in sage thrashers are evident in Colorado (4.4% average per year, n = 24) and Oregon (2.6% average per year, n = 28), 1966-1996. The sample sizes are small or trends are not significant in other states. The BBS data (1966-1996) for the Columbia Plateau are illustrated in Figure 4.

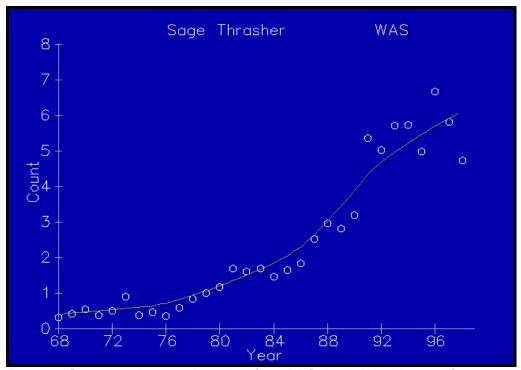


Figure 3. Sage thrasher trend results (from BBS data), Washington (Sauer et al. 2003).

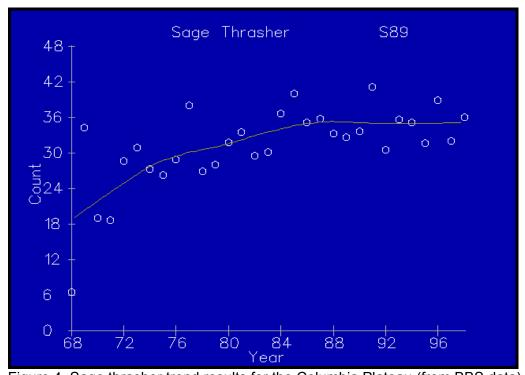


Figure 4. Sage thrasher trend results for the Columbia Plateau (from BBS data) (Sauer *et al.* 2003).

Christmas Bird Count (CBC) show stable trends for the period 1959-1988 (0.0% average annual change, n = 161 survey circles) survey-wide, but a significant decline in Texas (-2.8% average annual decline, n = 59) and a significant increase in New Mexico (2.4% average per year, n = 19). Sage thrasher winter abundance is highest in west Texas and southeastern New Mexico (Sauer *et al.* 1996).

Sage thrasher is positively correlated with the presence of Brewer's sparrow, probably due to similarities in habitat relations (Wiens and Rotenberry 1981), and does not exhibit the steep and widespread declines evident from BBS data for Brewer's sparrow (see Sauer *et al.* 1997).

Factors Affecting Sage Thrasher Populations and Ecological Processes Habitat Loss and Fragmentation

Removal of sagebrush and conversion to other land uses is detrimental (Castrale 1982). Large-scale reduction and fragmentation of sagebrush habitats is occurring in many areas due to land conversion to tilled agriculture, urban and suburban development, and road and powerline right-of-ways. Range management practices such as mowing, burning, herbicide treatments, and residential and agricultural development have reduced the quantity and quality of sagebrush habitat (Braun *et al.* 1976, Cannings 1992, Reynolds *et al.* 1999). Range improvement programs remove sagebrush (particularly once grazed sagebrush becomes overly dense) by burning, herbicide application, and mechanical treatment, replacing sagebrush with annual grassland to promote forage for livestock. Burning can result in longer-lasting sagebrush control than chaining (Castrale 1982).

In Washington, the conversion of native shrub-steppe to agriculture has resulted in a 50% loss in historic breeding habitat. Concomitant with habitat loss has been fragmentation of remaining shrub-steppe. Research in Washington suggests that sage thrashers may be less sensitive to habitat fragmentation than other shrub-steppe obligates as birds were found to nest in shrub-steppe patches <10 ha (24 ac) (Vander Haegen *et al.* 2000). However, birds nesting in small habitat fragments may experience higher rates of nest predation than birds nesting in larger areas of contiguous habitat (Vander Haegen 2003).

Recommended habitat conditions for sage thrashers include areas of shrub-steppe >16 ha (40 ac) where average sagebrush cover is 5-20 % and height is >80 cm (31 in), sagebrush should be patchily distributed rather than dispersed, and mean herbaceous cover 5-20% with <10% cover of non-native annuals (Altman and Holmes 2000).

According to the ICBEMP terrestrial vertebrate habitat analyses, historical source habitats for sage thrasher occurred throughout most of the three ERUs within our planning unit (Wisdom et al. in press). Declines in source habitats were moderately high in the Columbia Plateau (40%), but relatively low in the Owyhee Uplands (15%) and Northern Great Basin (5%). However, declines in big sagebrush (e.g., 50% in Columbia Plateau ERU), which is likely higher quality habitat, are masked by an increase in juniper sagebrush (>50% in Columbia Plateau ERU), which is likely reduced quality habitat. Within the entire Interior Columbia Basin, over 48% of watersheds show moderately or strongly declining trends in source habitats for this species (Wisdom et al. in press) (from Altman and Holmes 2000).

Grazina

Although sage thrashers are found on grazed range land, the effects of long-term grazing by livestock are not known. The response by sage thrashers to grazing is mixed as studies have reported both positive and negative population responses to moderate grazing of big sage/bluebunch wheatgrass communities (Saab *et al.* 1995). There is some evidence that sage thrasher density may be lower in grazed habitats as the average distance between neighboring nests was found to be significantly lower in ungrazed vs. grazed shrub-steppe habitats in south-central Idaho, 64 m (209 ft) and 84 m (276 ft) respectively (Reynolds and Rich 1978). Altman and Holmes (2000) suggest maintaining >50% of annual vegetative growth of perennial bunchgrasses through the following growing season.

Grazing can increase sagebrush density, positively affecting thrasher abundance. Dense stands of sagebrush, however, are considered degraded range for livestock and may be treated to

reduce or remove sagebrush. Grazing may also encourage the invasion of non-native grasses, which escalates the fire cycle and converts shrublands to annual grasslands. West (1988, 1996) estimates less than 1% of sagebrush steppe habitats remain untouched by livestock; 20% is lightly grazed, 30% moderately grazed with native understory remaining, and 30% heavily grazed with understory replaced by invasive annuals. The effects of grazing in sagebrush habitats are complex, and depend on intensity, season, duration and extent of alteration to native vegetation.

Invasive Grasses

Cheatgrass readily invades disturbed sites, and has come to dominate the grass-forb community of more than half the sagebrush region in the West, replacing native bunchgrasses (Rich 1996). Cheatgrass can create a more continuous grass understory than native bunchgrasses. Dense cheatgrass cover can possibly affect foraging ability for ground foragers, and more readily carries fire than native bunchgrasses. Crested wheatgrass and other non-native annuals have also altered the grass-forb community in many areas of sagebrush shrubsteppe.

Fire

Cheatgrass has altered the natural fire regime on millions of acres in the western range, increasing the frequency, intensity, and size of range fires. Fire kills sagebrush and where non-native grasses dominate, the landscape can be converted to annual grassland as the fire cycle escalates (Paige and Ritter 1998).

Predation

Sage thrashers are preyed upon by loggerhead shrikes (*Lanius Iudovicianus*); predation can be a major factor in breeding success of sagebrush birds (Reynolds 1979).

Brood parasitism

Sage thrashers coexist with brown-headed cowbirds (*Molothrus ater*) at various points throughout their range and have been observed to reject cowbird eggs by ejecting eggs from the nest (Rich and Rothstein 1985).

Out-of-Subbasin Effects and Assumptions

No data could be found on the migration and wintering grounds of the sage thrasher. It is a short distance migrant, wintering in the southwestern U.S. and northern Mexico, and as a result faces a complex set of potential effects during it annual cycle. Habitat loss or conversions is likely happening along its entire migration route (H. Ferguson, WDFW, pers. comm., 2003). Management requires the protection shrub, shrub-steppe, desert scrub habitats, and the elimination or control of noxious weeds. Migration routes, corridors, and wintering grounds need to be identified and protected just as its breeding areas.

- American Ornithologists' Union (AOU), Committee on Classification and Nomenclature. 1983. Check-list of North American Birds. Sixth Edition. American Ornithologists' Union, Allen Press, Inc., Lawrence, Kansas.
- American Ornithologists' Union (AOU). 1998. Checklist of North American birds. Seventh edition. American Ornithologists' Union, Washington, DC. 829 pp.
- Braun, C.E., M.F. Baker, R.L. Eng, J.S. Gashwiler, and M.H. Schroeder. 1976. Conservation committee report on effects of alteration of sagebrush communities on the associated avifauna. Wilson Bulletin 88:165-171.
- Cannings, R.J. 1992. Status report on the sage thrasher (Oreoscoptes montanus) in Canada. Committee on the Status of Endangered Wildlife in Canada. 24 pp.
- Castrale, J.S. 1982. Effects of two sagebrush control methods on nongame birds. Journal of Wildlife Management 46:945-952.
- Dobler, F.C. 1992. Washington State shrub-steppe ecosystem studies with emphasis on the relationship between nongame birds and shrub and grass cover densities. Paper presented at the symposium on Ecology, Management, and Restoration of Intermountain Annual Grasslands, May 18-22, 1992. Washington Department of Wildlife, Olympia, WA.
- Dobler, F.C., J. Elby, C. Perry, S. Richardson, and M. Vander Haegen. 1996. Status of Washington's shrub-steppe ecosystem: extent, ownership, and wildlife/vegetation relationships. Washington Department of Fish and Wildlife, Wildlife Management Program, Olympia, WA. 39 pp.
- Harrison, C. 1978. A field guide to the nests, eggs and nestlings of North American birds. Collins, Cleveland, Ohio.
- Howe, F. P. 1992. Effects of Protocalliphora braueri (Diptera: Calliphoridae) parasitism and inclement weather on nestling sage thrashers. Journal of Wildlife Diseases 28:141-143.
- Howe, F.P., R.L. Knight, L.C. McEwen, and T.L. George. 1996. Direct and indirect effects of insecticide applications on growth and survival of nestling passerines. Ecological Applications 6:1314-1324.
- Kerley, L.L., and S.H. Anderson. 1995. Songbird responses to sagebrush removal in a high elevation sagebrush steppe ecosystem. Prairie Naturalist 27:129-146.
- Knick, S. T., and J. T. Rotenberry. 1995. Landscape characteristics of fragmented shrub-steppe habitats and breeding passerine birds. Conservation Biology 9:1059-1071.
- Knowlton, G.F., and F.C. Harmston. 1943. Grasshopper and crickets eaten by Utah birds. Auk 60:589-591.
- Maser, C., J.W. Thomas, and R.G. Anderson. 1984. Wildlife habitats in managed rangelands -The Great Basin of southeastern Oregon. The relationship of terrestrial vertebrates to
 plant communities. USDA Forest Service, Pacific Northwest Research Station, USDI
 Bureau of Land Management, General Technical Report PNW-172. LaGrande, OR.
- Medin, D.E. 1990. Birds of a shadscale (Atriplex confertifolia) habitat in east central Nevada. Great Basin Naturalist 50:295-298.
- Medin, D.E. 1992. Birds of a Great Basin sagebrush habitat in East-Central Nevada. USDA Forest Service, Intermountain Research Station Research Paper INT-452, Ogden, UT.

- Page, J.L., N. Dodd, T.O. Osborne, and J.A. Carson. 1978. The influence of livestock grazing on non-game wildlife. Cal. Nev. Wildl. 1978:159-173. Paige, C., and S.A. Ritter. 1998. Birds in a sagebrush sea: managing sagebrush habitats for bird communities. Western Working Group of Partners in Flight, Boise, ID. Petersen, K.L., and L.B. Best. 1987. Effects of prescribed burning on nongame birds in a sagebrush community. Wildlife Society Bulletin 15:317-329. and L.B. Best. 1991. Nest-site selection by sage thrashers in southeastern Idaho. Great Basin Naturalist 51:261-266. Reynolds, T.D. 1979. The impact of loggerhead shrikes on nesting birds in a sagebrush environment. Auk 96:798-800. . 1980. Effects of some different land management practices on small mammal populations. Journal of Mammalogy 61:558-561. . 1981. Nesting of the sage thrasher, sage sparrow, and Brewer's sparrow in southeastern Idaho. Condor 83:61-64. , and C.H. Trost. 1980. The response of native vertebrate populations to crested wheatgrass planting and grazing by sheep. Journal of Range Management 33:122-125. , and T.D. Rich. 1978. Reproductive ecology of the sage thrasher (Oreoscoptes montanus) on the Snake River Plain in south-central Idaho. Auk 95:580-582. , T.D. Rich, and D.A. Stephens. 1999. Sage Thrasher (Oreoscoptes montanus). In A. Poole and F. Gill, editors, The Birds of North America, No. 463. The Birds of North America, Inc., Philadelphia, PA. 24 pp. Rich, T.D. 1980. Territorial behavior of the sage sparrow: spatial and random aspects. Wilson Bulletin 92:425-438. . 1996. Degradation of shrub-steppe vegetation by cheatgrass invasion and livestock grazing: effect on breeding birds. Abstract only. Columbia Basin Shrub-steppe Symposium. April 23-25, 1996. Spokane, WA. , and S.I. Rothstein. 1985. Sage thrashers reject cowbird eggs. Condor 87:561-562. Rotenberry, J.T., and J.A. Wiens. 1980. Habitat structure, patchiness, and avian communities in North American steppe vegetation: a multivariate analysis. Ecology 61:1228-1250. , and J.A. Wiens. 1989. Reproductive biology of shrub-steppe passerine birds: geographical and temporal variation in clutch size, brood size, and fledging success. Condor 91:1-14. Ryser, F.A. 1985. Birds of the Great Basin: a natural history. University of Nevada Press, Reno, NV.
- Saab, V. A, and T. Rich. 1997. Large-scale conservation assessment for neotropical migratory land birds in the Interior Columbia River Basin. USDA Forest Service, Pacific Research Station, General Technical Report PNW-GTR-399. Portland, OR.
- , C.E. Bock, T.D. Rich, and D.S. Dobkin. 1995. Livestock grazing effects in western North America. Pages 311-353 in T.E. Martin and D.M. Finch, editors. Ecology and management of Neotropical migratory birds. Oxford University Press, New York, NY.
- Sauer, J.R., J.E. Hines, G. Gough, I. Thomas, and B.G. Peterjohn. 2003. The North American Breeding Bird Survey Results and Analysis. Version 2003.1. Online. Patuxent Wildlife Research Center, Laurel, MD. Available: http://www.mbr.nbs.gov/bbs/bbs.html.

,	S. Schwartz, and B. Hoover. 1996. The Christmas Bird Count Home Page. Version 95.1 U.S.G.S. Biological Resource Division, Patuxent Wildlife Research Center, Laurel, MD. Online. Available: http://www.mbr.nbs.gov/bbs/cbc.html.
Smith,	M. R., P. W. Mattocks, Jr., and K. M. Cassidy. 1997. Breeding birds of Washington State Volume 4 In Washington State Gap Analysis - Final Report (K. M. Cassidy, C.E. Grue, M. R. Smith, and K. M. Dvornich, eds). Seattle Audubon Society Publications in Zoology No. 1, Washington. 538p.
Vande	r Haegen, W. M. 2003. Sage thrasher (Oreoscoptes montanus). Volume IV Birds. Washington Department of Fish and Wildlife, Olympia.
,	F. C. Dobler, and D. J. Pierce. 2000. Shrubsteppe bird response to habitat and landscape variables in eastern Washington. Conservation Biology 14:1145-1160.
,	M.A. Schroeder, and R. M. DeGraaf. 2002. Predation on real and artificial nests in shrubsteppe landscapes fragmented by agriculture. Condor 104:496-506.
West, I	N.E. 1988. Intermountain deserts, shrub steppes and woodlands. Pages 209-230 in M.G. Barbour and W.D. Billings, editors. North American terrestrial vegetation. Cambridge University Press, Cambridge, UK.
	1996. Strategies for maintenance and repair of biotic community diversity on rangelands. Pages 326-346 in R.C. Szaro and D.W. Johnston, editors. Biodiversity in managed landscapes. Oxford University Press, New York, NY.
Wiens,	J.A., and J.T. Rotenberry. 1981. Habitat associations and community structure of birds in shrubsteppe environments. Ecological Monographs 51:21-41.
	1985. Response of breeding passerine birds to rangeland alteration in a North American shrubsteppe locality. Journal of Applied Ecology 22:655-668.

Mule Deer Introduction

Mule Deer Life History, Key Environmental Correlates, and Habitat Requirements Life History Diet

Reproduction

Nesting

Migration

Mortality

Habitat Requirements Breeding

Mule Deer Population and Distribution Population Historic

Current

Distribution Historic

Current

Mule Deer Status and Abundance Trends Status

Trends

Factors Affecting Mule Deer Populations and Ecological Processes

References

Sharp-tailed grouse Introduction

Sharp-tailed Grouse Life History, Key Environmental Correlates, and Habitat Requirements Life History

Diet

Reproduction

Nesting

Migration

Mortality

Habitat Requirements Breeding

Sharp-tailed Grouse Population and Distribution Population Historic

Current

Distribution Historic

Current

Sharp-tailed Grouse Status and Abundance Trends Status

Trends

Factors Affecting Sharp-tailed Grouse Populations and Ecological Processes

References

Brewer's Sparrow (SPIZELLA BREWERI) Introduction

Although not currently listed, Brewer's sparrows have significantly declined across their breeding range in the last 25 years, a cause for concern because this species is one of the most widespread and ubiquitous birds in shrub-steppe ecosystems (Saab et al. 1995). Brewer's sparrow is a sagebrush obligate where sagebrush cover is abundant (Altman and Holmes 2000). However, in recent decades many of the shrub-steppe habitats in Washington have changed as a result of invasion by exotic annuals, especially cheatgrass. Cheatgrass-dominated areas have an accelerated fire regime that effectively eliminates the sagebrush shrub component of the habitat, a necessary feature for Brewer's sparrows (Vander Haegen et al. 2000).

Conservation practices that retain deep-soil shrub-steppe communities, reduce further fragmentation of native shrub-steppe, and restore annual grasslands and low-productivity agricultural lands are all important (Vander Haegen et al. 2000). A patchy distribution of sagebrush clumps is more desirable than dense uniform stands. Removal of sagebrush cover to <10% has a negative impact on populations (Altman and Holmes 2000). Recommended habitat objectives include the following: patches of sagebrush cover 10-30%, mean sagebrush height > 64cm (24 in), high foliage density of sagebrush, average cover of native herbaceous plants > 10%, bare ground >20% (Altman and Holmes 2000).

Brewer's Sparrow Life History, Key Environmental Correlates, and Habitat Requirements Life History

Diet

Brewer's sparrows forage by gleaning a wide variety of small insects from the foliage and bark of shrubs. Occasionally, seeds are taken from the ground. They will drink free-standing water when available but are physiologically able to derive adequate water from food and oxidative metabolism (Rotenberry *et al.* 1999). Lepidopterans (butterflies and moths, 90% larvae), araneans (spiders), hemipterans (bugs), and homopterans (hoppers, aphids, etc.) make up 72 % of the nestling diet (Petersen and Best 1986).

Reproduction

Breeding begins in mid-April in the south to May or early June in the north. Clutch size is usually three to four. Nestlings are altricial. Brewer's sparrow reproductive success is correlated with climatic variation and with clutch size; success increasing in wetter years (Rotenberry and Wiens 1989, 1991).

Brewer's sparrows are able to breed the first year following hatch and may produce two broods a year. In southeastern Idaho, the probability of nest success was estimated at 9% (n = 7; Reynolds 1981). In eastern Washington 31 of 59 (53%) pairs were unsuccessful, 25 (42%) fledged one brood, 3 (5%) fledged two broods (Mahony *et al.* 2001). The probability of nest success was an estimated 39% for 495 nests monitored in eastern Washington; reproductive success was lower in fragmented landscapes (M. Vander Haegen unpubl. data in Altman and Holmes 2000). The number of fledglings produced/nest varies geographically and temporally. The average number of fledglings/nest range from 0.5-3.4 but may be zero in years with high nest predation (Rotenberry *et al.* 1999).

Nesting

Brewer's sparrow pair bonds are established soon after females arrive on breeding areas, usually in late March but pair formation may be delayed by colder than average spring weather. Not all males successfully acquire mates. In Washington, 51% of 55 males monitored in the breeding season were observed incubating eggs, especially during inclement weather (Mahony

et al. 2001). Pairs may start a second clutch within 10 days after fledging the young from their first brood (Rotenberry et al. 1999).

Brown-headed cowbirds (*Molothrus ater*) are known to lay eggs in Brewer's sparrow nests; parasitized nests are usually abandoned (Rich 1978, Biermann *et al.* 1987, Rotenberry *et al.* 1999). Parasitism of Brewer's sparrows nest by cowbirds is only about 5% in eastern Washington (Altman and Holmes 2000).

Both parents feed the nestlings, 90% of foraging trips are < 50 m (164 ft) from the nest site. Fledglings are unable to fly for several days after leaving the nest and continue to be dependent upon the parents. During this period they remain perched in the center of a shrub often < 10 m (33 ft) from the nest and quietly wait to be fed (Rotenberry *et al.* 1999).

Migration

Brewer's sparrow is a neotropical migrant. Birds breed primarily in the Great Basin region and winter in the southwestern U.S., Baja, and central Mexico. North-south oriented migration routes are through the Intermountain West. Brewer's sparrows are an early spring migrant. Birds arrive in southeastern Oregon by mid-late March. The timing of spring arrival may vary among years due to weather conditions. Birds generally depart breeding areas for winter range in mid-August through October (Rotenberry *et al.* 1999).

Mortality

Nest predators include gopher snake (*Pituophis catenifer*), western rattlesnake (*Crotalus viridis*), common raven (*Corvus corax*), black-billed magpie (*Pica pica*), loggerhead shrike (*Lanius ludovicianus*), long-tailed weasel (*Mustela frenata*), Townsend's ground squirrel (*Spermophilus townsendii*), and least chipmunk (*Tamias minimus*). Predators of juvenile and adult birds include loggerhead shrike, American kestrel (*Falco sparverius*), sharp-shinned (*Accipiter striatus*) and Cooper's (*A. cooperi*) hawks (Rotenberry 1999).

Habitat Requirements

In eastern Washington, abundance of Brewer's sparrows (based on transect surveys) was negatively associated with increasing annual grass cover; higher densities occurred in areas where annual grass cover was <20% (Dobler 1994). Vander Haegen *et al.* (2000) determined that Brewer's sparrows were more abundant in areas of loamy soil than areas of sandy or shallow soil, and on rangelands in good or fair condition than those in poor condition. Additionally, abundance of Brewer's sparrows was positively associated with increasing shrub cover. In southwestern Idaho, the probability of habitat occupancy by Brewer's sparrows increased with increasing percent shrub cover and shrub patch size; shrub cover was the most important determinant of occupancy (Knick and Rotenberry 1995).

Nestina

Brewer's sparrows construct an open cup shaped nest generally in a live big sagebrush shrub (Petersen and Best 1985, Rotenberry *et al.* 1999). In southeastern Idaho, mean sagebrush height (54 cm, 21 in) and density (29% cover) were significantly higher near Brewer's sparrow nest sites than the habitat in general while herbaceous cover (8%) and bare ground (46%) were significantly lower (Petersen and Best 1985). The average height of nest shrubs in southeastern Idaho was 69 cm (27 in). Ninety percent (n = 58) of Brewer's sparrows nests were constructed at a height of 20-50 cm (8-20 in) above the ground (Petersen and Best 1985).

Breeding

Brewer's sparrow is strongly associated with sagebrush over most of its range, in areas with scattered shrubs and short grass. They can also be found to a lesser extent in mountain mahogany, rabbit brush, bunchgrass grasslands with shrubs, bitterbrush, ceonothus, manzanita and large openings in pinyon-juniper (Knopf *et al.* 1990; Rising 1996; Sedgwick 1987; USDA

Forest Service 1994). In Canada, the subspecies *taverneri* is found in balsam-willow habitat and mountain meadows.

The average canopy height is usually < 1.5 meter (Rotenberry *et al.* 1999). Brewer's sparrow is positively correlated with shrub cover, above-average vegetation height, bare ground, and horizontal habitat heterogeneity (patchiness). They are negatively correlated with grass cover, spiny hopsage, and budsage (Larson and Bock 1984; Rotenberry and Wiens 1980; Wiens 1985; Wiens and Rotenberry 1981). Brewer's sparrows prefer areas dominated by shrubs rather than grass. They prefer sites with high shrub cover and large patch size, but thresholds for these values are not quantified (Knick and Rotenberry 1995). In Montana, preferred sagebrush sites average 13 percent sagebrush cover (Bock and Bock 1987). In eastern Washington, Brewer's sparrow abundance significantly increased on sites as sagebrush cover approached historic 10 percent level (Dobler *et al.* 1996). Brewer's sparrows are strongly associated throughout their range with high sagebrush vigor (Knopf *et al.* 1990).

Adults are territorial during the breeding season. Territory size is highly variable among sites and years. In central Oregon and northern Nevada, territory size was not correlated with 17 habitat variables but was negatively associated with increasing Brewer's sparrow density. The average size of territories ranges from 0.5-2.4 ha (1.2-5.9 ac, n = 183) in central Oregon. The reported territory size in central Washington is much lower, 0.1 ha (0.2 ac) (Rotenberry *et al.* 1999).

Non-breeding

In migration and winter, Brewer's sparrows use low, arid vegetation, desert scrub, sagebrush, creosote bush (Rotenberry *et al.* 1999).

Brewer's Sparrow Population and Distribution Population
Historic
No data are available.

Current

Brewer's sparrows can be abundant in sagebrush habitat and will breed in high densities (Great Basin and Pacific slopes), but densities may vary greatly from year to year (Rotenberry *et al.* 1999). Dobler *et al.* (1996) reported densities of 50-80 individuals/km² in eastern Washington. In the Great Basin, density usually ranged from 150-300/km², sometimes exceeding 500/km² (Rotenberry and Wiens 1989). Brewer's sparrow breeding density ranges from 0.08 to 0.10 individuals/ha in shadscale habitat in eastern Nevada (Medin 1990). Breeding territory usually averages between 0.6-1.25 hectares and will contract as densities of breeding birds increase (Wiens *et al.* 1985).

In southeastern Oregon, densities have ranged from 150-300 birds/km² (390-780/mi²), but can exceed 500/km² (1,295/mi²) (Weins and Rotenberry 1981, Rotenberry and Weins 1989).

Distribution

Historic

Jewett *et al.* (1953) described the distribution of the Brewer's sparrow as a fairly common migrant and summer resident at least from March 29 to August 20, chiefly in the sagebrush of the Upper Sonoran Zone in eastern Washington. They describe its summer range as north to Brewster and Concully; east to Spokane and Pullman; south to Walla Walla, Kiona, and Lyle; and west to Wenatchee and Yakima. Jewett *et al.* (1953) also noted that Snodgrass (1904: 230) pointed out its rarity in Franklin and Yakima counties. Snodgrass also reported that where the vesper sparrow was common, as in Lincoln and Douglas counties, the Brewer's sparrow

was also common (Jewett *et al.* 1953). Hudson and Yocom (1954) described the Brewer's sparrow as an uncommon summer resident and migrant in open grassland and sagebrush. They also reported occupied nests near Pullman.

Undoubtedly, the Brewer's sparrow was widely distributed throughout the lowlands of southeast Washington when it consisted of vast expanses of shrub-steppe habitat. Large scale conversion of shrub-steppe habitat to agriculture has resulted in populations becoming localized in the last vestiges of available habitat (Smith *et al.* 1997). A localized population existed in small patches of habitat in northeast Asotin County. Brewer's sparrow may also occur in western Walla Walla County, where limited sagebrush habitat still exists.

Current

Washington is near the northwestern limit of breeding range for Brewer's sparrows. Birds occur primarily in Okanogan, Douglas, Grant, Lincoln, Kittitas, and Adams counties (Smith *et al.* 1997).

There is high annual variation in breeding season density estimates. A site may be unoccupied one year and have densities of up to 150 birds/km² the next. Because of this variation, short-term and/or small scale studies of Brewer's sparrow habitat associations must be viewed with caution (Rotenberry *et al.* 1999).

Breeding

The subspecies *breweri* is found in southeast Alberta, southwestern Saskatchewan, Montana, and southwestern North Dakota, south to southern California (northern Mojave Desert), southern Nevada, central Arizona, northwestern New Mexico, central Colorado, southwestern Kansas, northwestern Nebraska, and southwestern South Dakota (AOU 1983, Rotenberry *et al.* 1999) (Figure 1). The subspecies *taverneri* is found in southwest Alberta, northwest British Columbia, southwest Yukon, and southeast Alaska (Rotenberry *et al.* 1999).

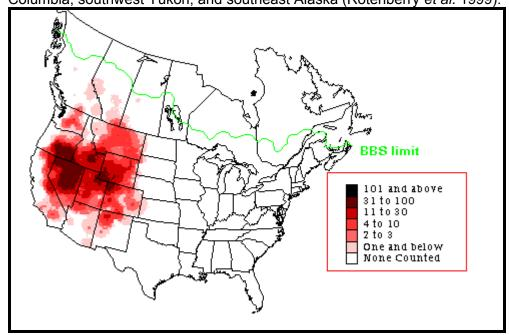


Figure 1. Brewer's sparrow breeding season abundance (from BBS data) (Sauer et al. 2003).

Non-breeding

During the non-breeding season, Brewer's sparrows are found in southern California, southern Nevada, central Arizona, southern New Mexico, and west Texas, south to southern Baja

California, Sonora, and in highlands from Chihuahua, Coahuila, and Nuevo Leon south to northern Jalisco and Guanajuato (Terres 1980, AOU 1983, Rotenberry *et al.* 1999).

Brewer's Sparrow Status and Abundance Trends Status

Brewer's sparrow is often the most abundant bird species in appropriate sagebrush habitats. However, widespread long-term declines and threats to shrub-steppe breeding habitats have placed it on the Partners in Flight Watch List of conservation priority species (Muehter 1998). Saab and Rich (1997) categorize it as a species of high management concern in the Columbia River Basin.

Considered a shrub-steppe obligate, the Brewer's sparrow is one of several species closely associated with landscapes dominated by big sagebrush (*Artemisia tridentate*) (Rotenberry 1999, Paige and Ritter 1999). Historically, the Brewer's sparrow may have been the most abundant bird in the Intermountain West (Paige and Ritter 1999) but Breeding Bird Survey trend estimates indicate a range-wide population decline during the last twenty-five years (Peterjohn *et al.* 1995). Brewer's sparrows are not currently listed as threatened or endangered on any state or federal list. Oregon-Washington Partners in Flight consider the Brewer's sparrow a focal species for conservation strategies for the Columbia Plateau (Altman and Holmes 2000).

Trends

Breeding Bird Survey (BBS) data for 1966-1996 show significant and strong survey-wide declines averaging -3.7 percent per year (n = 397 survey routes) (Figure 2). The BBS data (1966-1996) for the Columbia Plateau are illustrated in Figure 3. Significant declines in Brewer's sparrow are evident in California, Colorado, Montana, Nevada, Oregon, and Wyoming, with the steepest significant decline evident in Idaho (-6.0 percent average per year; n = 39). These negative trends appear to be consistent throughout the 30-year survey period. Only Utah shows an apparently stable population. Sample sizes for Washington are too small for an accurate estimate. Mapped BBS data show centers of summer abundance in the Great Basin and Wyoming Basin (Sauer *et al.* 1997).

Christmas Bird Count (CBC) data for the U.S. for the period 1959-1988 indicate a stable surveywide trend (0.2 percent average annual increase; n = 116 survey circles), and a significantly positive trend in Texas (6.7 percent average annual increase; n = 33). Arizona shows a non-significant decline (-1.4 percent average annual decline; n = 34). Mapped CBC data show highest wintering abundances in the U.S. in the borderlands of southern Arizona, southern New Mexico, and west Texas (Sauer *et al.* 1996).

Note that although positively correlated with presence of sage thrashers (*Oreoscoptes montanus*), probably due to similarities in habitat relations (Wiens and Rotenberry 1981), thrashers are not exhibiting the same steep and widespread declines evident in BBS data (see Sauer *et al.* 1997).

According to the ICBEMP terrestrial vertebrate habitat analyses, historical source habitats for Brewer's sparrow occurred throughout most of the three ERUs within our planning unit (Wisdom et al. in press). Declines in source habitats were moderately high in the Columbia Plateau (39%), but relatively low in the Owyhee Uplands (14%) and Northern Great Basin (5%). However, declines in big sagebrush (e.g., 50% in Columbia Plateau ERU), which is likely higher quality habitat, are masked by an increase in juniper sagebrush (>50% in Columbia Plateau ERU), which is likely reduced quality habitat. Within the entire Interior Columbia Basin, over 48% of watersheds show moderately or strongly declining trends in source habitats for this species (Wisdom *et al.* in press) (from Altman and Holmes 2000).

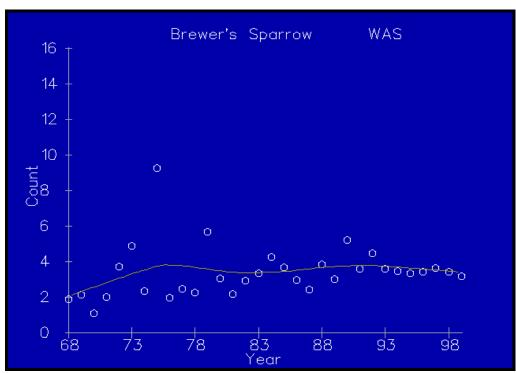


Figure 2. Brewer's sparrow trend results (from BBS data), Washington (Sauer et al. 2003).

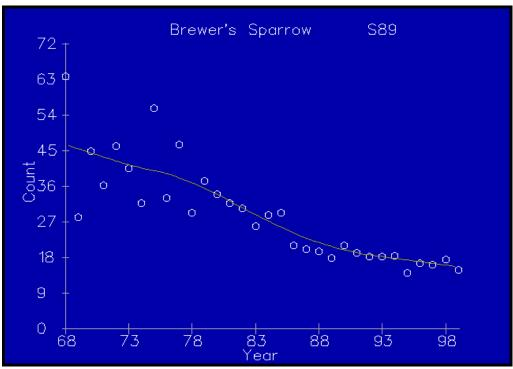


Figure 3. Brewer's sparrow trend results for the Columbia Plateau (from BBS data) (Sauer *et al.* 2003).

Factors Affecting Brewer's Sparrow Populations and Ecological Processes Habitat Loss and Fragmentation

Large scale reduction and fragmentation of sagebrush habitats occurring due to a number of activities, including land conversion to tilled agriculture, urban and suburban development, and road and power-line rights of way. Range improvement programs remove sagebrush by burning, herbicide application, and mechanical treatment, replacing sagebrush with annual grassland to promote forage for livestock.

Grazing

Rangeland in poor condition is less likely to support Brewer's sparrows than rangeland in good and fair condition. Grazing practices that prevent overgrazing, reduce or eliminate invasion of exotic annuals, and restore degraded range are encouraged (Vander Haegen *et al.* 2000). Brewer's sparrow response to various levels of grazing intensity is mixed. Brewer's sparrows respond negatively to heavy grazing of greasewood/great basin wild rye and low sage/Idaho fescue communities; they respond positively to heavy grazing of shadscale/Indian ricegrass, big sage/bluebunch wheatgrass, and Nevada bluegrass/sedge communities; they respond negatively to moderate grazing of big sage/bluebunch wheatgrass community; and they respond negatively to unspecified grazing intensity of big sage community (see review by Saab *et al.* 1995).

Grazing can trigger a cascade of ecological changes, the most dramatic of which is the invasion of non-native grasses escalating the fire cycle and converting sagebrush shrublands to annual grasslands. Historical heavy livestock grazing altered much of the sagebrush range, changing plant composition and densities. West (1988, 1996) estimates less than 1 percent of sagebrush steppe habitats remain untouched by livestock; 20 percent is lightly grazed, 30 percent moderately grazed with native understory remaining, and 30 percent heavily grazed with understory replaced by invasive annuals. The effects of grazing in sagebrush habitats are complex, depending on intensity, season, duration and extent of alteration to native vegetation.

Invasive Grasses

Cheatgrass readily invades disturbed sites, and has come to dominate the grass-forb community of more than half the sagebrush region in the West, replacing native bunchgrasses (Rich 1996). Crested wheatgrass and other non-native annuals have also fundamentally altered the grass-forb community in many areas of sagebrush shrub-steppe, altering shrubland habitats.

Fire

Cheatgrass has altered the natural fire regime in the western range, increasing the frequency, intensity, and size of range fires. Fire kills sagebrush and where non-native grasses dominate, the landscape can be converted to annual grassland as the fire cycle escalates, removing preferred habitat (Paige and Ritter 1998).

Brood Parasitism

Brewer's sparrow nests are an occasional host for brown-headed cowbird (*Molothrus ater*); nests usually abandoned, resulting in loss of clutch (Rotenberry *et al.* 1999). Prior to European-American settlement, Brewer's sparrows were probably largely isolated from cowbird parasitism, but are now vulnerable as cowbird populations increase throughout the West and where the presence of livestock and pastures, land conversion to agriculture, and fragmentation of shrublands creates a contact zone between the species (Rich 1978, Rothstein 1994).

Frequency of parasitism varies geographically; the extent of impact on productivity unknown (Rotenberry *et al.* 1999). In Alberta, in patchy sagebrush habitat interspersed with pastures and riparian habitats, a high rate of brood parasitism reported. Usually abandoned parasitized nests and cowbird productivity was lower than Brewer's (Biermann *et al.* 1987). Rich (1978) also observed cowbird parasitism on two nests in Idaho, both of which were abandoned.

Predators

Documented nest predators (of eggs and nestlings) include gopher snake (*Pituophis melanoleucus*), Townsend's ground squirrel (*Spermohpilus townsendii*); other suspected predators include loggerhead shrike (*Lanius Iudovicianus*), common raven (*Corvus corax*), black-billed magpie (*Pica pica*), long-tailed weasel (*Mustela frenata*), least chipmunk (*Eutamias minimus*), western rattlesnake (*Crotalus viridis*), and other snake species. Nest predation significant cause of nest failure. American kestrel (*Falco sparverius*), prairie falcon (*Falco mexicanus*), coachwhip (*Masticophis flagellum*) reported preying on adults (Rotenberry *et al.* 1999). Wiens and Rotenberry (1981) observed significant negative correlation between loggerhead shrike and Brewer's sparrow density.

Pesticides/Herbicides

Aerial spraying of the herbicide 2,4-D did not affect nest success of Brewer's sparrows during the year of application. However, bird densities were 67% lower one year, and 99% lower two years, after treatment. Birds observed on sprayed plots were near sagebrush plants that had survived the spray. No nests were located in sprayed areas one and two years post application (Schroeder and Sturges 1975).

Out-of-Subbasin Effects and Assumptions

No data could be found on the migration and wintering grounds of the Brewer's sparrow. It is a short-distance migrant, wintering in the southwestern U.S. and northern Mexico, and as a result faces a complex set of potential effects during it annual cycle. Habitat loss or conversions is likely happening along its entire migration route (H. Ferguson, WDFW, pers. comm., 2003). Management requires the protection shrub, shrub-steppe, desert scrub habitats, and the elimination or control of noxious weeds. Wintering grounds need to be identified and protected just as its breeding areas. Migration routes and corridors need to be identified and protected.

- American Ornithologists' Union (AOU), Committee on Classification and Nomenclature. 1983. Check-list of North American Birds. Sixth Edition. American Ornithologists' Union, Allen Press, Inc., Lawrence, Kansas.
- Altman, B., and A. Holmes. 2000. Conservation strategy for landbirds in the Columbia Plateau of eastern Oregon and Washington. Oregon-Washington Partners in Flight.
- Best, L.B. 1972. First-year effects of sagebrush control on two sparrows. Journal of Wildlife Management 36:534-544.
- Biermann, G. C., W. B. McGillivray, and K. E. Nordin. 1987. The effect of cowbird parasitism on Brewer's sparrow productivity in Alberta. Journal of Field Ornithology 58:350-354.
- Bock, C.E., and J.E. Bock. 1987. Avian habitat occupancy following fire in a Montana shrubsteppe. Prairie Naturalist 19:153-158.
- Castrale, J.S. 1982. Effects of two sagebrush control methods on nongame birds. Journal of Wildlife Management 46:945-952.
- Castrale, J.S. 1983. Selection of song perches by sagebrush-grassland birds. Wilson Bulletin 95:647-655.
- Dawson, W.R., C. Carey, C.S. Adkisson, and R.D. Ohmart. 1979. Responses of Brewer's and chipping sparrow to water restriction. Physiological Zoology 52:529-541.
- Dobler, F. C. 1994. Washington state shrub-steppe ecosystem studies with emphasis on the relationship between nongame birds and shrubs and grass cover densities. Pages 149-161 In.(S. B. Monsen and S. G. Kitchen, compilers). Proceedings Ecology and management of annual rangelands. U.S. Department of Agriculture, Forest Service General Technical Report. INT-GTR 313.
- Dobler, F.C., J. Elby, C. Perry, S. Richardson, and M. Vander Haegen. 1996. Status of Washington's shrub-steppe ecosystem: extent, ownership, and wildlife/vegetation relationships. Washington Department of Fish and Wildlife, Wildlife Management Program, Olympia, WA. 39 pp.
- Dunning, J.B., Jr., and J.H. Brown. 1982. Summer rainfall and winter sparrow densities: a test of the food limitation hypothesis. Auk 99:123-129.
- Howe, F.P., R.L. Knight, L.C. McEwen, and T.L. George. 1996. Direct and indirect effects of insecticide applications on growth and survival of nestling passerines. Ecological Applications 6:1314-1324.
- Jewett, S.G., W.P. Taylor, W.T. Shaw, and J.W. Aldrich. 1953. Birds of Washington State. University of Washington Press, Seattle, WA. 767pp.
- Kerley, L.L., and S.H. Anderson. 1995. Songbird responses to sagebrush removal in a high elevation sagebrush steppe ecosystem. Prairie Naturalist 27:129-146.
- Knick, S. T., and J. T. Rotenberry. 1995. Landscape characteristics of fragmented shrubsteppe habitats and breeding passerine birds. Conservation Biology 9:1059-1071.
- Knopf, F.L., J.A. Sedgwick, and D.B. Inkley. 1990. Regional correspondence among shrubsteppe bird habitats. Condor 92:45-53.
- Medin, D. E. 1990. Birds of a shadscale (ATRIPLEX CONFERTIFOLIA) habitat in east central Nevada. Great Basin Nat. 50:295-298.
- Muehter, V.R. 1998. WatchList Website, National Audubon Society, Version 97.12. Online. Available: http://www.audubon.org/bird/watch/.

- Page, J.L., N. Dodd, T.O. Osborne, and J.A. Carson. 1978. The influence of livestock grazing on non-game wildlife. Cal. Nev. Wildl. 1978:159-173.
- Paige, C., and S.A. Ritter. 1998. Birds in a sagebrush sea: managing sagebrush habitats for bird communities. Western Working Group of Partners in Flight, Boise, ID.
- Paige, C., and S. A. Ritter. 1999. Birds in a sagebrush sea: managing sagebrush habitats for bird communities. Partners in Flight Working Group, Boise, ID.
- Peterjohn, B. G., J. R. Sauer, and C. S. Robbins. 1995. Population trends from the North American Breeding Bird Survey. In. (T. E. Martin and D. M. Finch, eds.). Ecology and management of neotropical migratory birds. Oxford University Press, New York.
- Petersen, K. L., and L. B. Best. 1985. Brewer's sparrow nest-site characteristics in a sagebrush community. Journal of Field Ornithology 56:23-27.
- Petersen, K. L., and L. B. Best. 1986. Diets of nestling sage sparrows and Brewer's sparrows in an Idaho sagebrush community. Journal of Field Ornithology 57:283-294.
- Petersen, K.L., and L.B. Best. 1987. Effects of prescribed burning on nongame birds in a sagebrush community. Wildlife Society Bulletin 15:317-329.
- Reynolds, T.D. 1980. Effects of some different land management practices on small mammal populations. Journal of Mammalogy 61:558-561.
- Reynolds, T. D. 1981. Nesting of the sage thrasher, sage sparrow, and Brewer's sparrow in southeastern Idaho. Condor 83:61-64.
- Reynolds, T.D., and C.H. Trost. 1980. The response of native vertebrate populations to crested wheatgrass planting and grazing by sheep. Journal of Range Management 33:122-125.
- Rich, T. G. 1978. Cowbird parasitism of sage and Brewer's sparrows. Condor 80:348.
- Rich, T.D. 1980. Territorial behavior of the sage sparrow: spatial and random aspects. Wilson Bulletin 92:425-438.
- Rich, T.D. 1996. Degradation of shrubsteppe vegetation by cheatgrass invasion and livestock grazing: effect on breeding birds. Abstract only. Columbia Basin Shrubsteppe Symposium. April 23-25, 1996. Spokane, WA.
- Rising, J.D. 1996. A guide to the identification and natural history of the sparrows of the United States and Canada. Academic Press, San Diego.
- Rotenberry, J. T., M. A. Patten, and K. L. Preston. 1999. Brewer's Sparrow (Spizella breweri). In The Birds of North America, No. 390 (A. Poole and F. Gill, eds.). The Birds of North America, Inc., Philadelphia, PA.
- Rotenberry, J.T., and J.A. Wiens. 1980. Habitat structure, patchiness, and avian communities in North American steppe vegetation: a multivariate analysis. Ecology 61:1228-1250.
- Rotenberry, J.T., and J.A. Wiens. 1989. Reproductive biology of shrubsteppe passerine birds: geographical and temporal variation in clutch size, brood size, and fledging success. Condor 91:1-14.
- Rotenberry, J.T., and J.A. Wiens. 1991. Weather and reproductive variation in shrubsteppe sparrows: a hierarchical analysis. Ecology 72:1325-1335.
- Rothstein, S.I. 1994. The cowbird's invasion of the Far West: history, causes and consequences experienced by host species. Pages 301-315 in J.R. Jehl and N.K. Johnson, editors. A century of avifaunal change in western North America. Studies in Avian Biology No. 15. Cooper Ornithological Society, Sacramento, CA.

- Ryder, R.A. 1980. Effects of grazing on bird habitats. Pages 51-66 in R.M. DeGraff and N.G. Tilghman, editors. Workshop proceedings: management of western forests and grasslands for nongame birds. USDA Forest Service, General Technical Report INT-86.
- Saab, V., and T. Rich. 1997. Large-scale conservation assessment for neotropical migratory land birds in the Interior Columbia River Basin. USDA Forest Service, Pacific Research Station, General Technical Report PNW-GTR-399. Portland, OR.
- Saab, V. A., C. E. Bock, T. D. Rich, and D. S. Dobkin. 1995. Livestock grazing effects in western North America. Pages 311-353. In. (T. E. Martin and D. M. Finch, eds). Ecology and management of neotropical migratory birds. Oxford University Press, New York.
- Sauer, J.R., J.E. Hines, G. Gough, I. Thomas, and B.G. Peterjohn. 2003. The North American Breeding Bird Survey Results and Analysis. Version 2003.1. Online. Patuxent Wildlife Research Center, Laurel, MD. Available: http://www.mbr.nbs.gov/bbs/bbs.html.
- Sauer, J.R., S. Schwartz, and B. Hoover. 1996. The Christmas Bird Count Home Page. Version 95.1 U.S.G.S. Biological Resource Division, Patuxent Wildlife Research Center, Laurel, MD. Online. Available: http://www.mbr.nbs.gov/bbs/cbc.html.
- Schroeder, M. H., and D. L. Sturges. 1975. The effect on the Brewer's sparrow of spraying big sagebrush. Journal of Range Management 28:294-297.
- Sedgwick, J.A. 1987. Avian habitat relationships in pinyon-juniper woodland. Wilson Bulletin 99:413-431.
- Short, H.L. 1984. Habitat suitability models: Brewer's sparrow. U.S.D.I. Fish and Wildlife Service, Biological Report FWS/OBS-82/10.83. 16 pp.
- Small, A. 1974. The birds of California. Collier Books, New York. 310 pp.
- Smith, M. R., P. W. Mattocks, Jr., and K. M. Cassidy. 1997. Breeding birds of Washington state. Volume 4 In. Washington State Gap Analysis - Final Report (K. M. Cassidy, C. E. Grue, M. R. Smith, and K. M. Dvornich, eds.). Seattle Audubon Society Publication in Zoology No. 1, Seattle, 538pp.
- Terres, J.K. 1980. The Audubon Society encyclopedia of North American birds. Alfred A. Knopf, New York.
- USDA Forest Service (USFS). 1994. Neotropical Migratory Bird Reference Book. USDA Forest Service, Pacific Southwest Region. 832 pp.
- Vander Haegen, M. W., F. C. Dobler, and D. J. Pierce. 2000. Shrubsteppe bird response to habitat and landscape variables in eastern Washington, USA. Conservation Biology 14:1145-1160.
- West, N.E. 1988. Intermountain deserts, shrub steppes and woodlands. Pages 209-230 in M.G. Barbour and W.D. Billings, editors. North American terrestrial vegetation. Cambridge University Press, Cambridge, UK.
- West, N.E. 1996. Strategies for maintenance and repair of biotic community diversity on rangelands. Pages 326-346 in R.C. Szaro and D.W. Johnston, editors. Biodiversity in managed landscapes. Oxford University Press, New York, NY.
- Wiens, J.A. 1985. Habitat selection in variable environments: shrub-steppe birds. Pages 227-251 in M.L. Cody, editor. Habitat selection in birds. Academic Press, Inc. San Diego, CA.
- Wiens, J.A., J.T. Rotenberry, and B. Van Horne. 1985. Territory size variations in shrubsteppe birds. Auk 102:500-505.
- Wiens, J.A., J.T. Rotenberry, and B. Van Horne. 1986. A lesson in the limitation of field experiments: shrubsteppe birds and habitat alteration. Ecology 67:365-376.

- Wiens, J.A., and J.T. Rotenberry. 1981. Habitat associations and community structure of birds in shrubsteppe environments. Ecological Monographs 51:21-41.
- Wiens, J.A., and J.T. Rotenberry. 1985. Response of breeding passerine birds to rangeland alteration in a North American shrubsteppe locality. Journal of Applied Ecology 22:655-668.
- Hudson, G.E., and C. F. Yocom. 1954. A distributional list of the birds of southeastern Washington. Research studies of the State College of WA 22(1):1-56.

grasshopper sparrow Introduction
Grasshopper Sparrow Life History, Key Environmental Correlates, and Habitat Requirements Life History Diet
Reproduction
Nesting
Migration
Mortality
Habitat Requirements Breeding
Grasshopper Sparrow Population and Distribution Population Historic
Current
Distribution Historic
Current
Grasshopper Sparrow Status and Abundance Trends Status
Trends
Factors Affecting Grasshopper Sparrow Populations and Ecological Processes

Willow Flycatcher (*EMPIDONAX TRAILLII*) Introduction

Willow Flycatcher Life History, Key Environmental Correlates, and Habitat Requirements Life History

Diet

Willow flycatchers feed primarily on insects but occasionally eat fruit. Flycatchers are aerial foragers (i.e. they feed while flying) exhibiting both hawking and hover-gleaning hunting strategies (Sedgewick 2000). Hawking is the capture of a flying insect, hover-gleaning is the capture of an insect sitting on a leaf, branch etc. Foraging flights are nearly horizontal from perches 1-3 m in height primarily in openings away from trees and bushes. Most foraging flights are short, <1-3m from original perch to point of prey capture (Frakes and Johnson 1982).

Reproduction

Willow flycatchers are capable of breeding the first spring after hatch. In Washington, 93% (63 of 68) eggs hatched, and 45% (21 of 47) of hatchlings fledged (King 1955). In southeastern Oregon approximately 65% of pairs (n=875) produce more than one fledgling. Willow flycatchers form monogamous pair bonds soon after arriving on their breeding territory. Adult birds display relatively high fidelity to breeding territories as about half of males and females return to the same general area between years. Additionally, birds often pair with the same partner between years; in southeastern Oregon, 27% of all pairings were with the same mates.

Nesting

Females select the nest site and build the nest, usually low in a shrub or small tree 2.9-4.9 feet (.9-1.5 m.) above the ground. Females typically lay one clutch a season, usually of 4 eggs. Although birds may renest if they lose eggs during incubation only one brood is raised per year (Sedgwick 2000). Nest parasitism by brown-headed cowbirds can be a major factor affecting seasonal productivity in some areas (Sedgwick and Knopf 1988, Sedgwick and Iko 1999, Sedgwick 2000). One study of willow flycatchers (n=882 pairs) in southeastern Oregon concluded that parasitized pairs had lower nest success, fewer eggs survived to hatching, lost more eggs and hatchlings, and reared fewer young than non-parasitized pairs (Sedgwick 2000).

Clutches are incubated for approximately 14 days, incubation and brooding is mostly by the female. Chicks are altricial and dependent on the parents for food and care. Although both parents provide food for the chicks most provisioning is done by the female. Chicks fledge at 14-15 days of age and remain close to the nest while parents continue to provide food. In southeastern Oregon fledglings remain on their natal territory for approximately 14 days before dispersing (Sedgwick 2000).

Migration

Neotropicalmigrants; Willow flycatchers w

Mortality

Based on data from Oregon, mean life span (not accounting for dispersal) of males was approximately 1 year, females 0.9 year (Sedgwick 2000). Predation and brood parasitism are the two major factors responsible loss of young. Little information regarding predation levels but nest predators include a wide range of mammalian and avian species (Sedgwick 2000). In southeastern Oregon, parasitism of willow flycatchers nests averaged 23% over 10 years (range 11-41 percent) (Sedgwick and Iko 1999).

Habitat Requirements General Willow flycatchers are restricted to riparian habitats with dense patches of shrubs interspersed with openings (Altman and Holmes 2000). In southeastern Oregon birds were most abundant in riparian habitats where the willow vegetation measured >5,000 m³/ha and less abundant in areas where willow was <1,187m³/ha (Sanders and Edge 1998 in Altman and Holmes 2000). The following habitat features of riparian areas in the Columbia Plateau are recommended: patch size >10m² of dense native shrubs interspersed with openings of herbaceous vegetation; 40-80% shrub layer cover; shrub layer height > 1m high; tree cover <30% (Altman and Holmes 2000). Suitable habitat patches should be >8 ha within a matrix of habitat where < 10% is agricultural land that is subject to moderate-heavy grazing as such areas support higher brownheaded cowbird densities

Breeding

Nests are usually constructed in dense shrubs, out from the main stem and low to the ground (between 0.5 and 1.0 m above ground; Sedgwick 2000). One study in eastern Washington (near Pullman) found birds nesting in ninebark (*Physocarpus malvaceous*) brush habitat, willow (*Salix sp.*), hawthorn (*Crataegus douglasii*), and chokecherry (*Prunus virginiana*) also were present (Frakes and Johnson 1982). In southeastern Washington nests have been located in rose (*Rosa sp.*), hawthorn, cow parsnip, and chokecherry (Sedgwick 2000).

Willow Flycatcher Population and Distribution Population
Historic
No data are available.

Current

Distribution
Historic
No data are available

Current

Washington

Willow flycatchers are common on the west side of the state in wetlands, shrubby areas, and clearcuts. In the central Columbia Basin willow flycatchers are rare primarily because of hotter, drier conditions than what is typically found west of the Cascade. Shrub-steppe habitats are generally considered peripheral breeding range but birds may be found in areas of low density development, forest patches, and wetlands (Smith *et al.* 1997).

Breeding Bird Survey (BBS) data for Washington show a significant population decrease from 1966-1996 (Sauer *et al.* 2003).

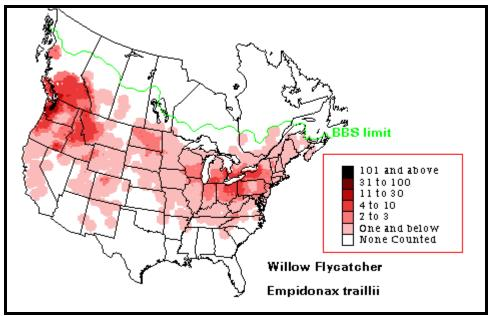


Figure 1. Willow flycatcher breeding distribution (from BBS data) (Sauer et al. 2003).

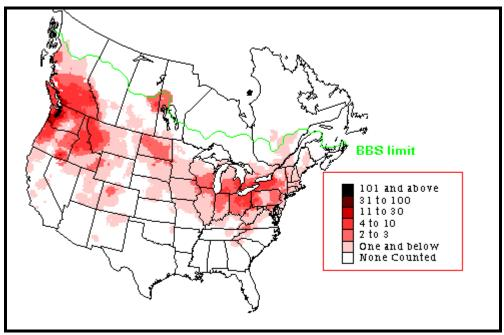


Figure 2. Willow flycatcher summer distribution (from BBS data) (Sauer et al. 2003).

Douglas County

Willow flycatchers are rare to uncommon but breeding and migrating birds have been found in suitable willow and riparian habitats. Documented areas where willow flycatchers have been sighted in the county include West Foster Creek, Central Ferry Canyon (both observations in June, M. Schroeder personal communication), McCartney Creek, Douglas Creek, and Alstown (observations in June and July, D. Stevens personal communication).

Willow Flycatcher Status and Abundance Trends Status

The southwestern subspecies, *E. t. extrimus*, was listed in 1995 as endangered by the U.S. Fish and Wildlife Service (USFWS). In Washington the willow flycatcher is listed on the Audubon Society Watchlist. It is not listed by the Washington Department of Fish and Wildlife (WDFW).

Breeding Bird Survey data (BBS) indicate a continent wide decline in willow flycatcher numbers between 1966 and 1996. Habitat loss, degradation and overgrazing by livestock are cited as the major causes of this decline (Sedgwick 2000).

Trends

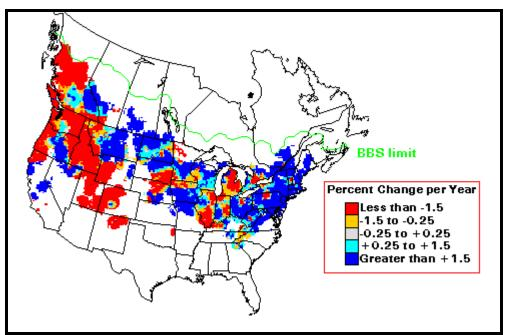


Figure 3. Willow flycatcher Breeding Bird Survey (BBS) population trend: 1966-1996 (Sauer *et al.* 2003).

Factors Affecting Willow Flycatcher Populations and Ecological Processes Habitat Loss

Flycatchers are vulnerable to a variety of human influences such as damming, dredging, channelization, urbanization, and de-watering of streams as in many cases they will not nest in the absence of flowing water (Sedgwick 2000). Channeling of riparian areas is discouraged as this reduces the riparian floodplain and the associated shrub habitat.

Grazing

Belsky *et al.* (1999:419) summarized available literature concerning the major effect of livestock grazing on riparian systems in arid rangelands in the western U.S. and concluded, "Livestock grazing was found to negatively affect water quality and seasonal quantity, steam channel morphology, hydrology, riparian zone soils, instream and streambank vegetation, and aquatic and riparian wildlife." For willow flycatchers, excessive or improper livestock grazing can reduce the recruitment of shrub vegetation in riparian areas used by willow flycatchers (Altman and Holmes 2000). Grazing results in negative impacts to willow flycatchers, including soil compaction and gullying (resulting in a drying of wet meadows), grazing of willow vegetation, and changes in vegetation height. In some cases cattle activity may disturb or trample nests constructed low in the vegetation (Sedgwick 2000). Brood Parasitism

Willow flycatchers are particularly vulnerable to nest parasitism by brown-headed cowbirds resulting in reduced productivity, even in suitable areas. Concentration of livestock in riparian areas attracts cowbirds to these sites potentially impacting willow flycatchers (Altman and Holmes 2000). In Oregon, willow flycatchers were more abundant in rarely grazed/undisturbed willow habitats than grazed habitats. Additionally, dramatic increases in flycatcher densities

followed reduction in cattle-grazing and elimination of willow cutting and spraying (Sedgwick 2000).

- Altman, B., and A. L. Holmes. 2000. Conservation strategy for landbirds in the Columbia Plateau of eastern Oregon and Washington. Prepared for Oregon and Washington Partners in Flight. The American Bird Conservancy and Point Reyes Bird Observatory.
- Belsky, A. J., A. Matzke, and S. Uselman. 1999. Survey of livestock influences on stream and riparian ecosystems in the western United States. Journal of Soil and Water Conservation. 54:419-431.
- Frakes, R. A., and R. E. Johnson. 1982. Niche convergence in Empidonax flycatchers. Condor 84:286-291.
- King, J. R. 1955. Notes on the life history of Traill's flycatcher (Empidonax traillii) in southeastern Washington. Auk 72:148-173.
- Sauer, J. R., J. E. Hines, and J. Fallon. 2003. The North American Breeding Bird Survey, Results and Analysis 1966 2002. Version 2003.1, USGS Patuxent Wildlife Research Center, Laurel, MD
- Sedgwick, J. A., 2000. Willow Flycatcher (Empidonax traillii). In The Birds of North America, No. 533 (A. Poole and F. Gill, eds.). The Birds of North America, Inc., Philadelphia, PA.
- Sedgwick, J. A., and F. L. Knopf. 1988. A high incidence of brown-headed cowbird parasitism of willow flycatchers. Condor 90:253-256.
- Sedgwick, J. A., and W. M. Iko. 1999. Costs of brown-headed cowbird parasitism to willow flycatchers. Studies in Avian Biology 18:167-181.
- Smith, M. R., P. W. Mattocks, Jr., and K. M. Cassidy. 1997. Breeding birds of Washington state. Volume 4 in Washington State Gap Analysis-Final Report (K. M. Cassidy, C. E. Grue, M. R. Smith, and K. M. Dvornich, eds.). Seattle Audubon Society Publications in Zoology No.1, Seattle.

American beaver (Castor Canadensis) Introduction

The American beaver (*Castor canadensis*) is a large, highly specialized aquatic rodent found in the immediate vicinity of aquatic habitats (Hoffman and Pattie 1968). The species occurs in streams, ponds, and the margins of large lakes throughout North America, except for peninsular Florida, the Arctic tundra, and the southwestern deserts (Jenkins and Busher 1979). Beavers construct elaborate lodges and burrows and store food for winter use. The species is active throughout the year and is usually nocturnal in its activities. Adult beavers are nonmigratory.

American Beaver Life History, Key Environmental Correlates, and Habitat Requirements Life History

Diet

Beavers are exclusively vegetarian in diet. A favorite food item is the cambial, or growing, layer of tissue just under the bark of shrubs and trees. Many of the trees that are cut are stripped of bark, or carried to the pond for storage under water as a winter food cache. Buds and roots are also consumed, and when they are needed, a variety of plant species are accepted. The animals may travel some distance from water to secure food. When a rich food source is exploited, canals may be dug from the pond to the pasture to facilitate the transportation of the items to the lodge.

Much of the food ingested by a beaver consists of cellulose, which is normally indigestible by mammals. However, these animals have colonies of microorganisms living in the cecum, a pouch between the large and small intestine, and these symbionts digest up to 30 percent of the cellulose that the beaver takes in. An additional recycling of plant food occurs when certain fecal pellets are eaten and run through the digestive process a second time (Findley 1987). Woody and herbaceous vegetation comprise the diet of the beaver. Herbaceous vegetation is a highly preferred food source throughout the year, if it is available. Woody vegetation may be consumed during any season, although its highest utilization occurs from late fall through early spring. It is assumed that woody vegetation (trees and/or shrubs) is more limiting than herbaceous vegetation in providing an adequate food source.

Denney (1952) summarized the food preferences of beavers throughout North America and reported that, in order of preference, beavers selected aspen (*Populus tremuloides*), willow (*Salix spp.*), cottonwood (*P. balsamifera*), and alder (*Alnus spp.*). Although several tree species have often been reported to be highly preferred foods, beavers can inhabit, and often thrive in, areas where these tree species are uncommon or absent (Jenkins 1975). Aspen and willow are considered preferred beaver foods; however, these are generally riparian tree species that may be more available for beaver foraging but are not necessarily preferred over all other deciduous tree species (Jenkins 1981). Beavers have been reported to subsist in some areas by feeding on coniferous trees, generally considered a poor quality source of food (Brenner 1962; Williams 1965). Major winter foods in North Dakota consisted principally of red-osier dogwood (*Cornus stolonifera*), green ash (*Fraxinus pennsylvanica*), and willow (Hammond 1943). Rhizomes and roots of aquatic vegetation also may be an important source of winter food (Longley and Moyle 1963; Jenkins pers. comm.). The types of food species present may be less important in determining habitat quality for beavers than physiographic and hydrologic factors affecting the site (Jenkins 1981).

Aquatic vegetation, such as duck potato (*Sagittaria spp.*), duckweed (*Lemna spp.*), pondweed (*Potamogeton spp.*), and water weed (Elodea spp.), are preferred foods when available (Collins 1976a). Water lilies (Nymphaea spp.), with thick, fleshy rhizomes, may be used as a food source throughout the year (Jenkins 1981). If present in adequate amounts, water lily rhizomes may provide an adequate winter food source, resulting in little or no tree cutting or food caching of woody materials. Jenkins (1981) compared the rate of tree cutting by beavers adjacent to two

Massachusetts ponds that contained stands of water lilies. A pond dominated by yellow water lily (*y. variegatum*) and white water lily (*N. odorata*), which have thick rhizomes, had low and constant tree cutting activity throughout the fall. Conversely, the second pond, dominated by watershield (*Brasenia schreberi*), which lacks thick rhizomes, had increased fall tree cutting activity by beavers.

Reproduction

The basic composition of a beaver colony is the extended family, comprised of a monogamous pair of adults, subadults (young of the previous year), and young of the year (Svendsen 1980). Female beavers are sexually mature at 2.5 years old. Females normally produce litters of three to four young with most kits being born during May and June. Gestation is approximately 107 days (Linzey 1998). Kits are born with all of their fur, their eyes open, and their incisor teeth erupted.

Dispersal of subadults occurs during the late winter or early spring of their second year and coincides with the increased runoff from snowmelt or spring rains. Subadult beavers have been reported to disperse as far as 236 stream km (147 mi) (Hibbard 1958), although average emigration distances range from 8 to 16 stream km (5 to 10 mi) (Hodgdon and Hunt 1953; Townsend 1953; Hibbard 1958; Leege 1968). The daily movement patterns of the beaver centers around the lodge or burrow and pond (Rutherford 1964). The density of colonies in favorable habitat ranges from 0.4 to 0.8/km2 (1 to 2/mi2) (Lawrence 1954; Aleksiuk 1968; Voigt et al. 1976; Bergerud and Miller 1977 cited by Jenkins and Busher 1979).

Home Range

The mean distance between beaver colonies in an Alaskan riverine habitat was 1.59 km (1 mi) (Boyce 1981). The closest neighbor was 0.48 km (0.3 mi) away. The size of the colony's feeding range is a function of the interaction between the availability of food and water and the colony size (Brenner 1967). The average feeding range size in Pennsylvania, excluding water, was reported to be 0.56 ha (1.4 acre). The home range of beaver in the Northwest Territory was estimated as a 0.8 km (0.5 mi) radius of the lodge (Aleksiuk 1968). The maximum foraging distance from a food cache in an Alaskan riverine habitat was approximately 800 m (874 yds) upstream, 300 m (323 yds) downstream, and 600 m (656 yds) on oxbows and sloughs (Boyce 1981).

Mortality

Beavers live up to 11 years in the wild, 15 to 21 years in captivity (Merritt 1987, Rue 1967). Beavers have few natural predators. However, in certain areas, beavers may face predation pressure from wolves (*Canis lupus*), coyotes (*Canis latrans*), lynx (*Felis lynx*), fishers (*Martes pennanti*), wolverines (*Gulo gulo*), and occasionally bears (*Ursus spp.*). Alligators, minks (*Mustela vison*), otters (*Lutra canadensis*), hawks, and owls periodically prey on kits (Lowery 1974, Merritt 1987, Rue 1967).

Beavers often carry external parasites, one of which, *Platypsylla castoris*, is a beetle found only on beavers.

Harvest

Historic

Because of the high commercial value of their pelts, beavers figured importantly in the early exploration and settlement of western North America. Thousands of their pelts were harvested annually, and it was not many years before beavers were either exterminated entirely or reduced to very low populations over a considerable part of their former range. By 1910 their populations were so low everywhere in the United States that strict regulation of the harvest or complete protection became imperative. In the 1930s live trapping and restocking of depleted

areas became a widespread practice which, when coupled with adequate protection, has made it possible for the animals to make a spectacular comeback in many sections.

Current

Habitat Requirements

All wetland cover types (e.g., herbaceous wetland and deciduous forested wetland) must have a permanent source of surface water with little or no fluctuation in order to provide suitable beaver habitat (Slough and Sadleir 1977). Water provides cover for the feeding and reproductive activities of the beaver. Lakes and reservoirs that have extreme annual or seasonal fluctuations in the water level will be unsuitable habitat for beaver. Similarly, intermittent streams, or streams that have major fluctuations in discharge (e.g., high spring runoff) or a stream channel gradient of 15% or more, will have little year-round value as beaver habitat. Assuming that there is an adequate food source available, small lakes [< 8 ha (20 acres) in surface area] are assumed to provide suitable habitat. Large lakes and reservoirs [> 8 ha (20 acres) in surface area] must have irregular shorelines (e.g., bays, coves, and inlets) in order to provide optimum habitat for beaver.

Beavers can usually control water depth and stability on small streams, ponds, and lakes; however, larger rivers and lakes where water depth and/or fluctuation cannot be controlled are often partially or wholly unsuitable for the species (Murray 1961; Slough and Sadleir 1977). Rivers or streams that are dry during some parts of the year are assumed to be unsuitable beaver habitat. Beavers are absent from sizable portions of rivers in Wyoming, due to swift water and an absence of suitable dwelling sites during periods of high and low water levels (Collins 1976b).

In riverine habitats, stream gradient is the major determinant of stream morphology and the most significant factor in determining the suitability of habitat for beavers (Slough and Sadleir 1977). Stream channel gradients of 6% or less have optimum value as beaver habitat. Retzer *et al.* (1956) reported that 68% of the beaver colonies recorded in Colorado were in valleys with a stream gradient of less than 6%, 28% were associated with stream gradients from 7 to 12%, and only 4% were located along streams with gradients of 13 to 14%. No beaver colonies were recorded in streams with a gradient of 15% or more. Valleys that were only as wide as the stream channel were unsuitable beaver habitat, while valleys wider than the stream channel were frequently occupied by beavers. Valley widths of 46 m (150 ft) or more were considered the most suitable. Marshes, ponds, and lakes were nearly always occupied by beavers when an adequate supply of food was available.

Foraging

Beavers are generalized herbivores; however, they show strong preferences for particular plant species and size classes (Jenkins 1975; Collins 1975a; Jenkins 1979). The leaves, twigs, and bark of woody plants are eaten, as well as many species of aquatic and terrestrial herbaceous vegetation. Food preferences may vary seasonally, or from year to year, as a result of variation in the nutritional value of food sources (Jenkins 1979).

An adequate and accessible supply of food must be present for the establishment of a beaver colony (Slough and Sadleir 1977). The actual biomass of herbaceous vegetation will probably not limit the potential of an area to support a beaver colony (Boyce 1981). However, total biomass of winter food cache plants (woody plants) may be limiting. Low marshy areas and streams flowing in and out of lakes allow the channelization and damming of water, allowing access to, and transportation of, food materials. Steep topography prevents the establishment of a food transportation system (Williams 1965; Slough and Sadleir 1977). Trees and shrubs closest to the pond or stream periphery are generally utilized first (Brenner 1962; Rue 1964).

Jenkins (1980) reported that most of the trees utilized by beaver in his Massachusetts study area were within 30 m (98.4 ft) of the water's edge. However, some foraging did extend up to 100 m (328 ft). Foraging distances of up to 200 m (656 ft) have been reported (Bradt 1938). In a California study, 90% of all cutting of woody material was within 30 m (98.4 ft) of the water's edge (Hall 1970).

Woody stems cut by beavers are usually less than 7.6 to 10.1 cm (3 to 4 inches) dbh (Bradt 1947; Hodgdon and Hunt 1953; Longley and Moyle 1963; Nixon and Ely 1969). Jenkins (1980) reported a decrease in mean stem size cut and greater selectivity for size and species with increasing distance from the water's edge. Trees of all size classes were felled close to the water's edge, while only smaller diameter trees were felled farther from the shore. Beavers rely largely on herbaceous vegetation, or on the leaves and twigs of woody vegetation, during the summer (Bradt 1938, 1947; Brenner 1962; Longley and Moyle 1963; Brenner 1967; Aleksiuk 1970; Jenkins 1981). Forbs and grasses comprised 30% of the summer diet in Wyoming (Collins 1976a). Beavers appear to prefer herbaceous vegetation over woody vegetation during all seasons of the year, if it is available (Jenkins 1981).

Cover

Lodges or burrows, or both, may be used by beavers for cover (Rue 1964). Lodges may be surrounded by water or constructed against a bank or over the entrance to a bank burrow. Water protects the lodges from predators and provides concealment for the beaver when traveling to and from food gathering areas and caches.

The lodge is the major source of escape, resting, thermal, and reproductive cover (Jenkins and Busher 1979). Mud and debarked tree stems and limbs are the major materials used in lodge construction although lesser amounts of other woody, as well as herbaceous vegetation, may be used (Rue 1964). If an unexploited food source is available, beavers will reoccupy abandoned lodges rather than build new ones (Slough and Sadleir 1977). On lakes and ponds, lodges are frequently situated in areas that provide shelter from wind, wave, and ice action. A convoluted shoreline, which prevents the buildup of large waves or provides refuge from waves, is a habitat requirement for beaver colony sites on large lakes.

American Beaver Population and Distribution Population Historic

Current

Captive Breeding Programs, Transplants, Introductions Historic

Current

Distribution Historic

Current

The beaver is found throughout most of North America except in the Arctic tundra, peninsular Florida, and the Southwestern deserts (Figure 1) (Allen 1983, VanGelden 1982, Zeveloff 1988).



Figure 1. Geographic distribution of American beaver (*Castor canadensis*) (From Linzey and Brecht 2002).

American Beaver Status and Abundance Trends Status

Trends

Factors Affecting American Beaver Populations and Ecological Processes

- Aleksiuk, M. 1968. Scent-mound communication, territoriality and population regulation in beaver. J. Mammal. 49(4):759-762.
- _____1970. The seasonal food regime of arctic beavers. Ecology. 51:264-270.
- Allen, A. W. 1983. Habitat suitability index models: beaver. FWS/OBS-82/10.30 (Revised). Washingtion, DC: U.S. Department of the Interior, Fish and Wildlife Service. 20 p.
- Bergerud, A. T., and D. R. Miller. 1977. Population dynamics of Newfoundland beaver. Can. J. Zool. 55(2):1480-1492. Cited by Jenkins and Busher 1979.
- Boyce, M. S. 1981. Habitat ecology of an unexploited population of beavers in interior Alaska. Pages 155-186 in J. A. Chapman and D. Pursley, eds. Worldwide Furbearer Conf. Proc. Vol. I.
- Bradt, G. W. 1938. A study of beaver colonies in Michigan. J. Mammal. 19:139-162.
- 1947. Michigan beaver management. Mich. Dept. Conserv., Lansing. 56 pp.
- Brenner F. J. 1962. Food consumed by beavers in Crawford County, Pennsylvania. 3. Wildl. Manage. 26(1):104-107.
- _____. 1967. Spatial and energy requirements of beaver. Ohio J. Sci. 67(4):242-246.
- Collins, T. C. 1976a. Population characteristics and habitat relationships of beaver in Northwest Wyoming. Ph.D. Diss., Univ. Wyoming, Laramie [Abstract only, from Diss. Abst. Int. B Sci. Eng. 37(11):5459, 19771.
- _____. 1976b. Stream flow effects on beaver populations in Grand Teton National Park. Pages 349-352 in Proceedings of the First Conference on Scientific Research in the National Parks, U.S. Dept. Int. Nat. Park Serv., Trans. Proc. Series 5. Vol. I.
- Denney, R. N. 1952. A summary of North American beaver management. 1946-1948. Colo. Fish Game Dept. Rep. 28, Colo. Div. Wildl. 14 pp.
- Findley, J.S. 1987. The Natural History of New Mexican Mammals. University of New Mexico Press, Albuquerque, p85-88.
- Hall, J. G. 1970. Willow and aspen in the ecology of beaver in Sagehen Creek, California. Ecology 41(3):484-494.
- Hammond, M. C. 1943. Beaver on the Lower Souris Refuge. J. Wildl. Manage. 7(3):316-321.
- Hays, R. L., C. S. Summers, and W. Seitz. 1981. Estimating wildlife habitat variables. U.S. Dept. Int., Fish and Wildl. Serv. FWS/OBS-81/47. 111 pp.
- Hibbard, E. A. 1958. Movements of beaver transplanted in North Dakota. J. Wildl. Manage. 22(2):209-211.
- Hodgdon, H. W., and J. H. Hunt. 1953. Beaver management in Maine. Maine Dept. Inland Fish Game, Game Div. Bu 11. 3. 102 pp.
- Hoffman, R. S., and D. L. Pattie. 1968. A guide to Montana mammals: identification, habitat, distribution and abundance. Univ. Montana Printing Services, Missoula. 333 pp.
- Howard, R. J. 1982. Beaver habitat classification in Massachusetts. M.S. Thesis. Univ. Mass., Amherst. 67 pp.
- Jenkins, S. H. 1975. Food selection by beavers: a multidimensional contingency table analysis. Oecologia 21:157-173.

- 1979. Seasonal and year-to-year differences in food selection by beavers. Oecologia. (Berl.) 44:112-116.
 1980. A size-distance relation in food selection by beavers. Ecology 61(4):740-746.
 1981. Problems, progress, and prospects in studies of food selection by beavers. Pages 559-579 in J. A. Chapman and D. Pursley, eds. Worldwide Furbearer Conf. Proc., Vol I.
 Personnal communication (letter dated 4 January 1982). University of Nevada, Reno, NV.
- Jenkins, S. H., and P. E. Busher. 1979. Castor canadensis. Am. Sot. Mammal, New York. Mammalian Species 120:1-8.
- Lawrence, W. H. 1954. Michigan beaver populations as influenced by fire and logging. Ph.D. Diss., Univ. Michigan, Ann Arbor. 219 pp. Cited by Jenkins and Busher 1979.
- Leege, T. A. 1968. Natural movements of beavers in southeastern Idaho. J. Wildl. Manage. 32(4):973-976.
- Linzey, D. W. 1998. The Mammals of Virginia. Blacksburg, Virginia: The McDonald & Wood ward Publishing Company, Inc.
- Linzey, D. and C. Brecht. 2002. Website accessed on 26 June 2003.
- http://www.discoverlife.org/nh/tx/Vertebrata/Mammalia/Castoridae/Castor/canadensis/
- Longley, W. H., and J. B. Moyle. 1963. The beaver in Minnesota. Minn. Dept. Conserv. Tech. Bull. 6. 87 pp.
- Lowery, G. H., Jr. 1974. The mammals of Louisiana and its adjacent waters. Shreveport, LA: Louisiana State University Press. 565 p.
- Merritt, J. F. 1987. Guide to the mammals of Pennsylvania. Pittsburg, PA: University of Pittsburgh Press. 408 p.
- Murray, D. F. 1961. Some factors affecting the production and harvest of beaver in the upper Tanana River Valley, Alaska. M.S. Thesis, Univ. Alaska, Anchorage. 140 pp.
- Nixon, C. M., and J. Ely. 1969. Foods eaten by a beaver colony in southeastern Ohio. Ohio J. Sci. 69(5):313-319.
- Retzer, J. L., H. M. Swope, J. 0. Remington, and W. H. Rutherford. 1956. Suitability of physical factors for beaver management in the Rocky Mountains of Colorado. Colo. Dept. Game, Fish and Parks, Tech. Bull. 2:1-32.
- Rue, L. E., III. 1964. The world of the beaver. J. B. Lippincott Co., Philadelphia and New York. 155 pp.
- Rue, L. E., III. 1967. Pictorial guide to the mammals of North America. New York: Thomas Y. Crowell Company. 299 p.
- Rutherford, W. H. 1964. The beaver in Colorado. Colo. Dept. Game, Fish and Parks Dept., Tech. Publ. 17. 49 pp.
- Slough, B. G., and R. M. F. S. Sadleir. 1977. A land capability classification system for beaver (Castor canadensis Kuhl). Can. J. Zool. 55(8):1324-1335.
- Svendsen, G. E. 1980. Population parameters and colony composition of beaver (Castor canadensis) in southeast Ohio. Am. Midl. Nat. 104(1):47-56.
- Townsend, J. E. 1953. Beaver ecology in western Montana with special reference to movements. J. Mammal. 34(1):459-479.

- U.S. Fish and Wildlife Service. 1981. Standards for the development of habitat suitability index models. 103 ESM. U.S. Dept. Int., Fish Wildl. Serv., Div. Ecol. Serv. n.p.
- Van Gelden, R. G. 1982. Mammals of the National Parks. Baltimore, MD: Johns Hopkins University Press. 310 p.
- Voigt, D. R., G. B. Kolenosky, and D. H. Pimlott. 1976. Changes in summer foods of wolves in central Ontario. J. Wildl. Manage. 40(4):663-668.
- Williams, R. M. 1965. Beaver habitat and management. Idaho Wildl. Rev. 17(4):3-7.
- Zeveloff, S. I. 1988. Mammals of the Intermountain West. Salt Lake City, UT: University of Utah Press. 365 p.

Lewis' woodpecker Introduction Lewis' Woodpecker Life History, Key Environmental Correlates, and Habitat Requirements Life History Diet Reproduction Nesting Migration Mortality **Habitat Requirements** Breeding Lewis' Woodpecker Population and Distribution Population Historic Current Distribution Historic Current Lewis' Woodpecker Status and Abundance Trends Status

Factors Affecting Lewis' Woodpecker Populations and Ecological Processes

Trends

Red-eyed Vireo (Vireo Olivaceus)

Introduction

There has been a major focus over the past several years on songbirds and the reasons for their declines. Many species of Neotropical migrant birds are experiencing population declines mainly because of the loss and fragmentation of breeding, wintering, and migratory stopover habitats. These long distance migrants tend to be more vulnerable to habitat loss and fragmentation than birds that are resident or those that migrate only short distances within North America. Tropical deforestation, forest fragmentation on their breeding grounds and increases in brood parasites like the brown-headed cowbird (*Molothrus ater*) have all been blamed in part for these declines. At least 49 species are highly associated breeding species in riparian forest and shrub habitats. Many of these species are generalists that also occur as breeders in other habitat types [e.g., American robin (*Turdus migratorius*), Bewick's wren (*Thryomanes bewickii*), and Swainson's thrush (*Catharus ustulatus*)]. However, others such as red-eyed vireo, yellow warbler (*Dendroica petechia*), yellow-breasted chat (*Iceteria virens*), warbling vireo (*Vireo gilvus*), and Bullock's oriole (*Icterus galbula*) are obligate or near obligate to riparian habitat.

Most species are primarily insectivores that take advantage of the high insect productivity that occurs in riparian habitats. In general, the greater the structural layering and complexity of the habitat, the greater the insect productivity and the greater the bird species diversity. Many studies have reported higher species richness, abundance, or diversity in riparian zones than adjacent habitats, particularly at lower elevations (Stauffer and Best 1980; Knopf 1985). Other riparian associated bird species are tied to unique features such as nesting cavities provided by snags [e.g., downy woodpecker (*Picoides pubescens*), black-capped chickadee (*Parus atricapillus*), tree swallow (*Tachycineta bicolor*)], nectar of flowering plants in the understory [e.g., rufous hummingbird (*Selasphorus rufus*)], fruit from berry producing plants in the understory and subcanopy [e.g., cedar waxwing (*Bombycilla cedrorum*)], or a dense, diverse shrub layer (e.g., Swainson's thrush). It is sometimes useful to choose an index species to represent a habitat used by many other species. The red-eyed vireo is a focus species for large canopy trees in riparian deciduous woodland.

The red-eyed vireo is a locally common species in riparian growth and strongly associated tall, somewhat extensive, closed canopy forests of cottonwood, maple, or alder in the Puget Lowlands (C. Chappell pers. comm.) and along the Columbia River in Clark and Skamania Counties.

This vireo has been one of the most abundant birds in North America, although its numbers seem to have declined recently, possibly as a result of the destruction of wintering habitat in the neotropics, fragmentation of northern breeding forests, or other causes. Its principal habitat, broad-leaved forests, often supports one pair per acre. The red-eyed vireo is a fierce fighter around its nest and can intimidate even the large pileated woodpecker (*Dryocopus pileatus*). Its horizontal posture and slow movement through the understory of broad-leaved woods make it an easy bird to study.

Focal Species Life History, Key Environmental Correlates, and Habitat Requirements Life History

Diet

Vireos are primarily insectivorous, with 85% of its diet composed of insects and only 15% of its diet vegetable, mostly fruits and berries eaten in August to October. A third of the total food is composed of caterpillars and moths, mainly the former. Beetles, hymenoptera bugs and flies rank next to lepidoptera in importance as food items for the red-eyed vireo.

Reproduction

Courtship begins in May, with the peak of egg laying in the first half of June.

Nesting

The nest is a thin-walled pendant cup of bark strips and plant fibers, decorated with lichen and attached to a forked twig, usually containing 3 or 4 white eggs, sparsely marked with dark brown. It is usually found 5 to 10 feet above the ground, although nests as low a 2 feet and as high as 60 feet are reported (Bent 1965). Both sexes share in incubation and the young hatch in 12 to 14 days. Occasionally a pair may raise two broods in a season (Bent 1965).

Migration

The red-eyed vireo is known in Central America as a transient, journeying between its breeding range in North America and its winter home in South America. September is the month when these vireos pass southward through the Isthmus of Panama in the greatest numbers, but stragglers have been recorded in Costa Rica as late as October 28 and November 10 (Bent 1965). The northward passage begins in late March and is at its height in April, while an occasional straggler may be seen early in May (Bent 1965). As they pass through Central America they are met singly or in small flocks.

Mortality

The red-eyed vireo typically lays 3 to 4 eggs. However it is commonly parasitized by the brown-headed cowbird. The host bird incubates and cares for these interlopers, commonly to the detriment of its own young. Often the young cowbird will push the young of the host out of the nest causing failure of the host's nesting. This parasitism may compromise productivity especially in areas where habitat modification creates openings close to the riparian zone.

Habitat Requirements

Partners in Flight have established biological objectives for this species in the lowlands of western Oregon and western Washington. These include providing habitats that meet the following definition: mean canopy tree height >15 m (50 ft), mean canopy closure >60%, young (recruitment) sapling trees >10% cover in the understory, riparian woodland >50 m (164 ft) wide (Altman 2001). Red-eyed vireos are closely associated with riparian woodlands and black cottonwood stands and may use mixed deciduous stands.

The patchy distribution in Washington for this species correlates with the distribution of large black cottonwood (*Populus tnchocarrpa*) groves, which are usually limited to riparian areas. The Red-eyed vireo is one of the most abundant species in northeastern United States, but is much less common in Washington due to limited habitat.

Focal Species Population and Distribution Population
Historic

Current

Little is known about population size, although the red-eyed vireo is one of the most abundant species in northeastern United States; it is much less common in Washington due to limited habitat.

Distribution

Describe current and historic distribution. It is particularly important to identify areas that were accessible historically but have been rendered not accessible due to anthropogenic modifications.

For avian species, there generally is not enough information to break this down into "historic" and "current." For game species or ESA species or for other species for which historic and current population data are available, it should be identified.

Historic

Current

The North American breeding range of the red-eyed vireo extends from British Columbia to Nova Scotia, north through parts of the Northwest Territories, and throughout most of the lower United States (Figure 1). They migrate to the tropics for the winter.

The patchy distribution in Washington for this species correlates with the distribution of large black cottonwood (*Populus trichocarpa*) groves, which are usually limited to riparian areas. The red-eyed vireo is one of the most abundant species in the northeastern United States, but is much less common in Washington due to limited habitat.

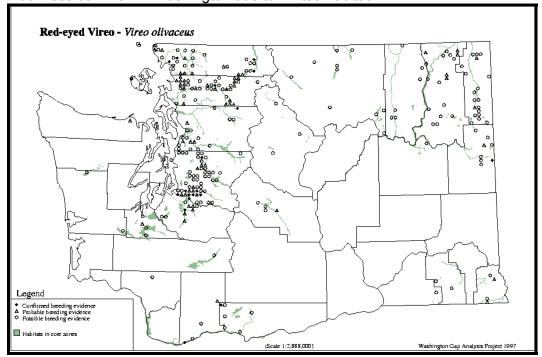


Figure 1. Breeding bird atlas data (1987-1995) and species distribution for red-eyed vireo (Washington GAP Analysis Project 1997).

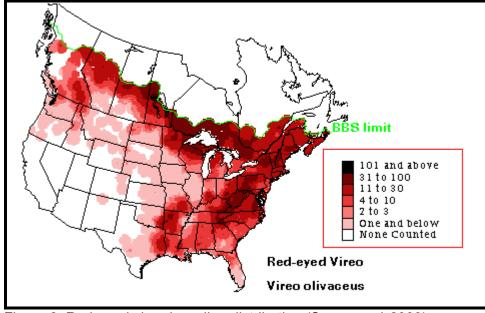


Figure 2. Red-eyed vireo breeding distribution (Sauer et al. 2003).

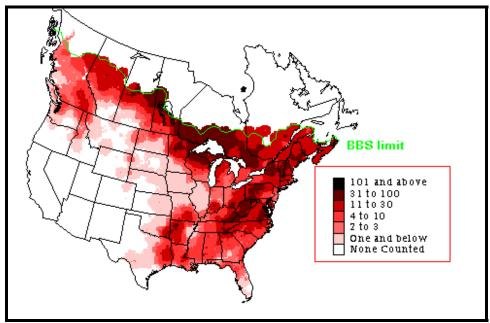


Figure 3. Red-eyed vireo summer distribution (Sauer et al. 2003).

Focal Species Status and Abundance Trends Status

The red-eyed vireo is secure, particularly in the eastern United States. Within the state of Washington, the red-eyed vireo is locally common, more widespread in northeastern and southeastern Washington and not a conservation concern (Altman 1999).

Red-eyed vireos are currently protected throughout their breeding range by the Migratory Bird Treaty Act (1918) in the United States, the Migratory Bird Convention Act (1916) in Canada, and the Convention for the Protection of Migratory Birds and Game Mammals (1936) in Mexico.

Trends

In Washington, Breeding Bird Survey (BBS) data show a significant population increase of 4.9% per year from 1982 to 1991 (Peterjohn 1991) (Figure 4). However, long-term, this has been a population decline in Washington of 2.6% per year, although the change is not statistically significant largely because of scanty data (Sauer *et al.* 2003). Because the BBS dates back only about 30 years, population declines in Washington resulting from habitat loss dating prior to the survey would not be accounted for by that effort.

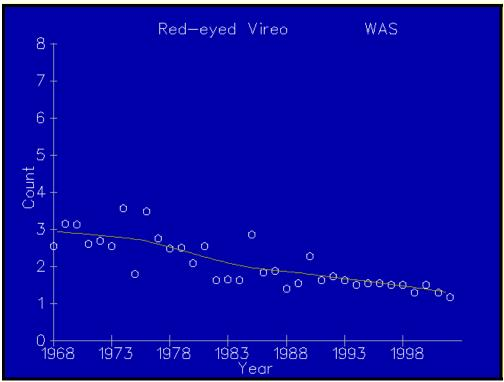


Figure 4. Red-eyed vireo trend results (from BBS data), Washington (Sauer et al. 2003).

Factors Affecting Red-eyed Vireo Populations and Ecological Processes Habitat Loss

Habitat loss due to hydrological diversions and control of natural flooding regimes (e.g., dams) has resulted in an overall reduction of riparian habitat for red-eyed vireos through the conversion of riparian habitats and inundation from impoundments.

Habitat Degradation

Like other neotropical migratory birds, red-eyed vireos suffer from habitat degradation resulting from the loss of vertical stratification in riparian vegetation, lack of recruitment of young cottonwoods, ash (*Fraxinus latifolia*), willows (*Salix spp.*), and other subcanopy species.

Streambank stabilization (e.g., riprap), which narrows stream channel, reduces the flood zone and extent of riparian vegetation. The invasion of exotic species such as canarygrass (*Phalaris spp.*) and blackberry (*Rubus spp.*) also contributes to a reduction in available habitat for the redeyed vireo. Habitat loss can also be attributed to overgrazing, which can reduce understory cover. Reductions in riparian corridor widths may decrease suitability of riparian habitat and may increase encroachment of nest predators and nest parasites to the interior of the stand.

Human Disturbance

Hostile landscapes, particularly those in proximity to agricultural and residential areas, may have high density of nest parasites, such as brown-headed cowbirds and domestic predators (cats), and can be subject to high levels of human disturbance. Recreational disturbances, particularly during nesting season, and particularly in high-use recreation areas may have an impact on red-eyed vireos.

Pesticides/Herbicides

Increased use of pesticide and herbicides associated with agricultural practices may reduce the insect food base for red-eyed vireos.

- NHI (Northwest Habitat Institute). 2001. Interactive Biodiversity Information System. http://www.nwhi.org/ibis/subbasin/subs1.asp
- Partners in Flight. 2001. Westside Lowlands and Valleys Bird Conservation Plan. http://community.gorge.net/natres/pif/con-plans/west-low/west-low-page1.html
- Rolph, D.N. 1998. Assessment of neotropical migrant landbirds on McChord Air Force Base, Washington. Unpubl. rep. The Nature Conservancy of Washington, Seattle.
- (USGS Patuxent Wildlife Research Center. 2003. http://www.mbr-pwrc.usgs.gov/). http://www.mbr-pwrc.usgs.gov/). <a href="http://www.mbr-pwr
- Partners in Flight. 2001. Westside Lowlands and Valleys Bird Conservation Plan. http://community.gorge.net/natres/pif/con_plans/west_low/west_low_page1.html
- Sauer, J. R., J. E. Hines, and J. Fallon. 2003. The North American Breeding Bird Survey, Results and Analysis 1966 2002. Version 2003.1, USGS Patuxent Wildlife Research Center, Laurel, MD.

Yellow-breasted Chat Introduction Yellow-breasted Chat Life History, Key Environmental Correlates, and Habitat Requirements Life History Diet Reproduction Nesting Migration Mortality **Habitat Requirements** Breeding Yellow-breasted Chat Population and Distribution Population Historic Current Distribution Historic Current Yellow-breasted Chat Status and Abundance Trends Status

Factors Affecting Yellow-breasted Chat Populations and Ecological Processes

Trends

Red-winged Blackbird

Introduction

The red-winged blackbird (Agelaius phoeniceus L.) nests in fresh water and brackish herbaceous wetlands, bushes and small trees alng watercourses, and certain upland cover types (AOU 1983:723).

The red-winged blackbird traditionally was considered to be a wetland nesting bird. It has adapted, within the last century, to habitat changes brought about by man; it now commonly nests in hayfields, along roadsides and ditches, and in other upland sites (Bolbeer 1980).

Red-winged Blackbird Life History, Key Environmental Correlates, and Habitat Requirements Life History

Diet

Red-winged blackbirds vary their diet throughout the year, presumably in response to the nutritive demands of reproduction. The percent of waste grain and seeds in the diet of male blackbirds in one study in Ontario, Canada, was at least 80 to 87% in March and April, 46% in May, only 10% in July, and 85% in late July to October (McNicol et al. 1982). Insects amounted to 51 to 84% of the diet during May and July. The diet of female birds varied between 67 and 79% insect parts in May and July but was only 15% insectivorous in late July-Ocotober, after fledging had occurred.

Reproduction

Nesting

Migration

Mortality

Habitat Requirements Breeding

Red-winged Blackbird Population and Distribution Population
Historic

Current

Distribution Historic

Current

Red-winged Blackbird Status and Abundance Trends Status

Trends

Factors Affecting Red-winged Blackbird Populations and Ecological Processes

White-headed Woodpecker (Picoides Albolarvatus) Introduction

The white-headed woodpecker (*Picoides albolarvatus*) is a year round resident in the Ponderosa pine (*Pinus ponderosa*) forests found at the lower elevations (generally below 950m). White-headed woodpeckers are particularly vulnerable due to their highly specialized winter diet of Ponderosa pine seeds and the lack of alternate, large cone producing, pine species.

Nesting and foraging requirements are the two critical habitat attributes limiting the population growth of this species of woodpecker. Both of these limiting factors are very closely linked to the habitat attributes contained within mature open stands of Ponderosa pine. Past land use practices, including logging and fire suppression, have resulted in significant changes to the forest structure within the Ponderosa pine ecosystem.

White-headed Woodpecker Life History, Key Environmental Correlates, and Habitat Requirements

Life History

Diet

White-headed woodpeckers feed primarily on the seeds of large Ponderosa pines. This is makes the white-headed woodpecker quite different from other species of woodpeckers who feed primarily on wood boring insects (Blood 1997, Cannings 1987 and 1995). The existence of only one suitable large pine (Ponderosa pine) is likely the key limiting factor to the white-headed woodpecker's distribution and abundance.

Other food sources include insects (on the ground as well as hawking), mullein seeds and suet feeders (Blood 1997, Joe *et al.* 1995). These secondary food sources are used throughout the spring and summer. By late summer, white-headed woodpeckers shift to their exclusive winter diet of Ponderosa pine seeds.

Reproduction

White-headed woodpeckers are monogamous and may remain associated with their mate throughout the year. They build their nests in old trees, snags or fallen logs but always in dead wood. Every year the pair bond constructs a new nest. This may take three to four weeks. The nests are, on average 3m off the ground. The old nests are used for overnight roosting by the birds.

The woodpeckers fledge about 3-5 birds every year. During the breeding season (May to July) the male roosts in the cavity with the young until they are fledged. The incubation period usually lasts for 14 days and the young leave the nest after about 26 days. White-headed woodpeckers have one brood per breeding season and there is no replacement brood if the first brood is lost. The woodpeckers are not very territorial except during the breeding season. They are not especially social birds outside of family groups and pair bonds and generally do not have very dense populations (about 1 pair bond per 8 ha).

Nesting

Generally large Ponderosa pine snags consisting of hard outer wood with soft heartwood are preferred by nesting white-headed woodpeckers. In British Columbia 80% of reported nests have been in Ponderosa pine snags, while the remaining 20% have been recorded in douglas fir snags. Excavation activities have also been recorded in Trembling Aspen, live Ponderosa pine trees and fence posts (Cannings *et al.* 1987).

In general, nesting locations in the South Okanagan, British Columbia have ranged between 450 - 600m (Blood 1997), with large diameter snags being the preferred nesting tree. Their nesting cavities range from 2.4 to 9 m above ground, with the average being about 5m. New

nests are excavated each year and only rarely are previous cavities re-used (Garrett et al. 1996).

Migration

The white-headed woodpecker is a non-migratory bird.

Mortality

Habitat Requirements

Breeding

White-headed woodpeckers live in montane, coniferous forests from British Columbia to California and seem to prefer a forest with a relatively open canopy (50-70% cover) and an availability of snags (a partially collapsed, dead tree) and stumps for nesting. The birds prefer to build nests in trees with large diameters with preference increasing with diameter. The understory vegetation is usually very sparse within the preferred habitat and local populations are abundant in burned or cut forest where residual large diameter live and dead trees are present.

Highest abundances of white-headed woodpeckers occur in old-growth stands, particularly ones with a mix of two or more pine species. They are uncommon or absent in monospecific Ponderosa pine forests and stands dominated by small-coned or closed-cone conifers (e.g., lodgepole pine or knobcone pine).

Where food availability is at a maximum such as in the Sierra Nevadas, breeding territories may be as low as 10ha (Milne and Hejl 1989). Breeding territories in Oregon are 104 ha in continuous forest and 321 ha in fragmented forests (Dixon 1995b). In general, open Ponderosa pine stands with canopy closures between 30 - 50 % are preferred. The openness however, is not as important as the presence of mature or veteran cone producing pines within a stand (Milne and Hejl 1989). In the South Okanagan, British Columbia, Ponderosa pine stands in age classes 8 -9 are considered optimal for white-headed woodpeckers (Haney 1997). Milne and Hejl (1989) found 68% of nest trees to be on southern aspects, this may be true in the South Okanagan as well, especially, towards the upper elevational limits of Ponderosa pine (800 - 1000m).

White-headed Woodpecker Population and Distribution Population Historic

Current

Distribution Historic

Current

These woodpeckers live in montane, coniferous forests from southern British Columbia in Canada, to eastern Washington, southern California and Nevada and Northern Idaho in the United States. The exact population of the white-headed woodpecker is unknown but there are thought to be less than 100 of the birds in British Columbia. Woodpecker abundance appears to decrease north of California. They are uncommon in Washington and Idaho and rare in British Columbia. However, they are still common in most of their original range in the Sierra Nevada and mountains of southern California. The birds are non-migratory but do wander out of their range sometimes in search of food.

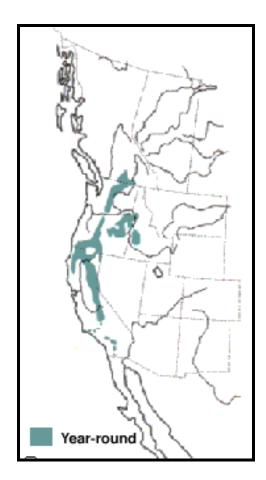


Figure 1. White-headed woodpecker year-round range (http://ww2.mcgill.ca/biology/undergra/c465a/biodiver/2000/whiteheaded-woodpecker.htm).

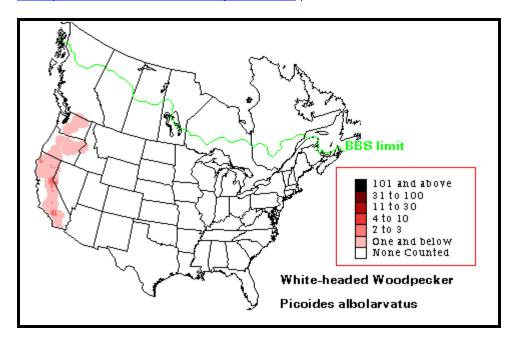


Figure 2. White-headed woodpecker breeding distribution (from BBS data) (Sauer et al. 2003).

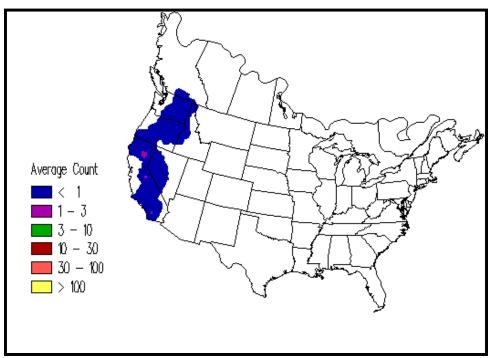


Figure 3. White-headed woodpecker winter distribution (from CBC data) (Sauer et al. 2003).

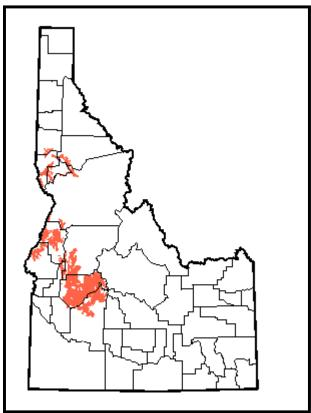


Figure 4. White-headed woodpecker Idaho distribution (http://imnh.isu.edu/digitalatlas/bio/birds/wdpkrs/whwo/whwo_map.htm).

White-headed Woodpecker Status and Abundance Trends Status

Although populations appear to be stable at present, this species is of moderate conservation importance because of its relatively small and patchy year-round range and its dependence on mature, montane coniferous forests in the West. Knowledge of this woodpecker's tolerance of forest fragmentation and silvicultural practices will be important in conserving future populations.

Trends

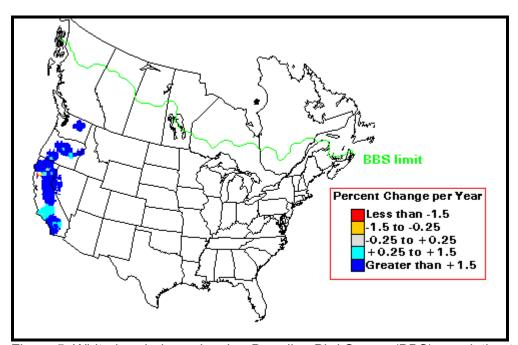


Figure 5. White-headed woodpecker Breeding Bird Survey (BBS) population trend: 1966-1996 (Sauer *et al.* 2003).

Factors Affecting White-headed Woodpecker Populations and Ecological Processes Logging

Logging has removed much of the old cone producing pines throughout the South Okanagan. Approximately 27, 500 ha of Ponderosa pine forest remain in the South Okanagan and 34.5 % of this is classed as old growth forest (Ministry of Environment Lands and Parks 1998). This is a significant reduction from the estimated 75% in the mid 1800s (Cannings 2000). The 34.5 % old growth estimate may in fact be even less since some of the forest cover information is incomplete and needs to be ground truthed to verify the age classes present. The impact from the decrease in old cone producing Ponderosa pines is even more exaggerated in the South Okanagan because there are no alternate pine species for the white-headed woodpecker to utilize. This is especially true over the winter when other major food sources such as insects are not available. Suitable snags (dbh>60cm) are in short supply in the South Okanagan.

Fire Suppression

Fire suppression has altered the stand structure in many of the forests in the South Okanagan. Lack of fire has allowed dense stands of immature Ponderosa pine as well as the more shade tolerant Douglas fir to establish. This has led to increased fuel loads resulting in more severe stand replacing fires where both the mature cone producing trees and the large suitable snags are destroyed. These dense stands of immature trees has also led to increased competition for nutrients as well as a slow change from a Ponderosa pine climax forest to a Douglas fir dominated climax forest.

Predation

There are a few threats to white-headed woodpeckers such as predation and the destruction of its habitat. Chipmunks are known to prey on the eggs and nestlings of white-headed woodpeckers. There is also predation by the great horned owl on adult white-headed woodpeckers. However, predation does not appreciably affect the woodpecker population.

- Blair G.S., and G. Servheen. 1993. Species Conservation Plan for the White-headed Woodpecker (Picoides albolarvatus). US Dept. Agric. For. Serv. (R-1) and Idaho Dept. of Fish and Game.
- Blood D.A. 1997. White-headed Woodpecker. Wildlife at Risk in British Columbia, Brochure. Province of British Columbia, Ministry of Environment, Lands and Parks.
- Campbell R.W., A.K. Dawe, I. McTaggart-Cowan, J. Cooper, G. Kaiser, M.C. Mcnall and G.E. John Smith. 1997a. Birds of British Columbia, Volume 2 of 4, Non-passerines, Diurnal Birds of Prey Through Woodpeckers. UBC Press with Environment Canada (Canadian Wildlife Service) and British Columbia Ministry of Environment, Lands and Parks. University of British Columbia, Vancouver, BC. 635pp.
- Cannings, R. J. 1992. Status Report on the White-headed Woodpecker Picoides Albolarvatus.
- Cannings R.J. 1995. Status of the White-headed Woodpecker in British Columbia. Wildlife Branch, Ministry of Environment, Lands and Parks, Victoria, BC. Wildlife Bulletin No. B-80. 8pp.
- Cannings R.J. 2000. Update COSEWIC Status Report on White-headed woodpecker (Picoides albolarvatus). 18pp.
- Curtis, J. D. 1948. Animals that Eat Ponderosa pine Seed. Journal of Wildlife Management (12) 327-328.
- Dixon. R.D. 1995a. Density, Nest-site and Roost-site Characteristics, Home-range, Habitat-use and Behaviour of White-headed Woodpeckers: Deschutes and Winema National Forests, Oregon. Oregon Dept. Fish and Wildl. Nongame Report. 93-3-01.
- Dixon R.D. 1995b. Ecology of White-headed Woodpeckers in the Central Oregon Cascade. Masters Thesis, Univ. of Idaho, Moscow, ID. In Garrett. K. L., M.G. Raphael and R.D. Dixon. 1996. White-headed Woodpecker (Picoides albolarvatus). In The Birds of North America No. 252 (A. Poole and F. Gills, eds.) The Birds of North America Inc., Philadelphia, PA.
- Frederick G. P. and T.L. Moore. 1991. Distribution and Habitat of White-headed Woodpecker (Picoides albolarvatus) in West Central Idaho. Cons. Data Centre, Idaho Dept. of Fish and Game, Boise, ID. In Ramsay L. 1997. White-headed Woodpecker Survey in the South Okanagan, BC (1996 and 1997). Report to Ministry of Environment Lands and Parks, Wildlife Branch, Penticton, BC. 23pp.
- Garrett. L. K., M. G. Raphael and R.D. Dixon. 1996. White-headed woodpecker (Picoides albolarvatus). In The Birds of North America No. 252 (A. Poole and F. Gill eds.). The Academy of Natural Sciences, Philadelphia, PA and the American Ornithologists Union, Washington D.C. 23pp.
- Grinell, J. 1902. The Southern White-headed Woodpecker. Condor (4) 89-90.
- Haney A. 1998. White Headed Woodpecker (Picoides albolarvatus) Habitat Capability and Suitability Values, Modeling Guide. Draft Habitat Model for White-headed woodpecker for Ministry of Environment, Lands and Parks.
- Jaeger, E.C. 1947. White-headed Woodpecker Spends Winter at Palm Springs, California.Condor (49) 244-245.
- Joy. J., R. Driessche and S. McConnell. 1995. 1995 White-headed Woodpecker Population and Habitat Inventory in the South Okanagan. Report For the BC Ministry of Environment, Lands and Parks. 21pp.

- Ligon J. D. 1973. Foraging Behaviour of the White-headed Woodpecker in Idaho. Auk 90: 862 869
- Mannan, R.W. and E.C. Meslow. 1984. Bird Populations and Vegetation Characteristics in Managed and Old-growth Forests, Northeastern Oregon. Journal of Wildlife Management (48) 1219-1238.
- Milne K. A. and S. J. Hejl. 1989. Nest Site Characteristics of White-headed Woodpeckers. J. Wildl. Manage. 53 (1) pp 50 55.
- Ramsay L. 1997. White-headed Woodpecker Survey in the South Okanagan, BC (1996 and 1997). Report to Ministry of Environment, Lands and Parks, Wildlife Branch, Penticton, BC. 23pp.
- Raphael M. G., M.L. Morrison and M.P. Yoder-Williams. 1987. Breeding Bird Populations During 25 Years of Postfire Succession in the Sierra Nevada. Condor (89) 614-626.
- Robinson G. 1957. Observations of Pair Relations of White-headed Woodpeckers in Winter. Condor (59) 339-340.
- Sauer, J. R., J. E. Hines, and J. Fallon. 2003. The North American Breeding Bird Survey, Results and Analysis 1966 - 2002. Version 2003.1, USGS Patuxent Wildlife Research Center, Laurel, MD
- Yom-Tov, Y. and A. Ar. 1993. Incubation and Fledgling Durations of Woodpeckers. Condor (95) 282-287.

Pygmy Nuthatch

The following information was taken entirely from Ghalambor, C. 2003. Conservation assessment of the pygmy nuthatch in the Black Hills National Forest, South Dakota and Wyoming. USDA Forest Service, Rocky Mountain Region, Black Hills National Forest. Custer, SD. 60 pp.

Introduction

The pygmy nuthatch (Sitta pygmaea) is a common resident of western yellow pine forests in the United States, principally Ponderosa Pine (Pinus ponderosa). The geographic distribution of the species ranges from southern interior British Columbia, northern Idaho, western Montana, central Wyoming, and southwestern South Dakota south to northern Baja California (Kingery and Ghalambor 2001). Several subspecies occur throughout this range. A sister species to the brown-headed nuthatch (Sitta pusilla) of pine forests in the southeastern United States, the pygmy nuthatch is a small (less than 10 grams), highly social, and gregarious species that during the non-breeding season forms noisy and conspicuous flocks (Kingery and Ghalambor 2001). The pygmy nuthatch breeds in nest cavities it usually excavates in snags and is peculiar among North America's songbirds in that it often breeds cooperatively (Norris 1958). Because they rely on cavities for roosting and for breeding, pygmy nuthatches typically reach their highest population densities in mature pine forests little affected by disturbance and with a large number of standing dead trees (Kingery and Ghalambor 2001). In fact the pygmy nuthatch often serves as an indicator of unmanaged mature ponderosa pine forests (Kingery and Ghalambor 2001).

Pygmy Nuthatch Life History, Key Environmental Correlates, and Habitat Requirements Life History

Diet

The pygmy nuthatch diet varies seasonally and by location. The winter diet is primarily seeds in some populations and mostly insects in others. During the breeding season the diet mainly consists of insects and spiders. Beal (1907) reported that 31 pygmy nuthatch stomachs contained 83% animal matter and 17% vegetable matter. These individuals were collected in Monterey County, CA during the summer and contained the following arthropods: Hymenoptera (mostly wasps with a few ants) 38%, Hemiptera (mainly Cercropidae) 23%, Coleoptera (mainly weevils, plus some coccinellids) 12%, also caterpillars 8% and spiders 1%. The vegetable matter consisted entirely of seeds, mainly from conifers.

In contrast, Norris (1958), using year-round samples from Marin County, CA, found a diet, by weight, of 65% vegetable matter. He examined 73 stomachs collected in 9 different months. Vegetable food (all seeds of Bishop pine) exceeded 85% of diet from October to January. In late spring the proportion dropped to 39% in April 2% in May, 65% in June and July, and 42% in September. Insect food, most important in spring and fall, consisted of beetles (in 51% of the stomachs), mainly snout weevils (Curculionidae), leaf beetles (Chrysomelidae), bark beetles (Scolytidae), and wood- or bark-infesting larvae, but no Hymenoptera as in Beal's (1907) sample. Nestlings received food from most of the above groups, plus coccinellids. The oldest nestlings also received pine seeds with the hard integument removed. The stomachs of six fledglings had 0-98% pine seeds (average 45%) in them. Eight stomach samples collected in December from Napa County, CA, showed a much lower proportion of ponderosa seeds (range 0-65%, mean 39%; Norris 1958).

During the breeding season, pygmy nuthatches appear to select only a few insect taxa among the many available. In Oregon, the pygmy nuthatch breeding diet (by volume) consists of 45% weevils, 37% leaf beetles, and varying amounts of ants and bark-dwelling insects. Weevils disappear from the post-breeding diet, which consists of 59% leaf beetles, 3% weevils, and 38% other insects. Winter diet switches to only 12% leaf beetles, 25% weevils, 12% Hemiptera, 50%

other insects, and only 4% vegetable matter (seeds). The winter diet also includes twice as many bark-dwelling insects (7% cf. 3%) as in the post-breeding diet (Anderson 1976). The amount of food in the stomach reaches its maximum in winter and spring: 0.18-0.20 g (wet weight) in November-May, compared with 0.13-0.15 g in June-September (Norris 1958).

Reproduction

Pygmy nuthatches produce one brood per year, and rarely produce a second replacement clutch (Kingery and Ghalambor 2001). It has the highest nest success, 86.8% (nests that successfully fledged at least one young), of 114 passerine species examined in North America (Martin 1995). The presence of helpers increases the production of offspring (Sydeman et al. 1988). Habitat quality also affects nest success; in good quality habitat, 64 breeding units fledged an average of 5.5 young, whereas in poorer habitat 77 units fledged an average of only 4.4 young (See also Limiting Factors below for more information on habitat features associated with breeding productivity). In central Arizona, nesting success is 80% (% of nests that successfully fledge > 1 young, n = 416 nests). This estimate of nest success breaks down by stages in the following way: 89% of nests survive through egg-laying, 85% survive through incubation period, and 80% survive through nestling period (T. Martin pers. comm.; see also Li and Martin 1991). In the Okanagan Valley, British Columbia, nest success of pygmy nuthatches is 81.9% for birds using nest boxes and using natural cavities. By stage, nest success breaks down as 89.7% of eggs hatching and 91.3% of nestlings fledging (n = 204 eggs, 183 young hatched, 167 fledglings; Cannings et al. 1987). In British Columbia, the number of young fledged per successful clutch ranges from 2-12 young in 66 (Campbell et al. 1997).

No information is available on lifetime breeding success. The number of broods normally reared per season is almost always only one (Norris 1958, Kingery and Ghalambor 2001). Second broods are likely to be rare because of the long period from egg-laying to full independence (72-78 d; Norris 1958). However, near Flagstaff, AZ two breeding units had two successful broods in one season (n = 147; Sydeman et al. 1988). Also, second broods are known to occasionally occur in the Okanagan Valley, British Columbia (Cannings et al. 1987). Second attempts at renesting after nest failure are also unusual. Two instances of re-nesting were reported by Norris (1958) and four instances (3 successful; n = 141) by Sydeman et al. (1988).

Only the female broods the young. Brooding is intermittent, with the greatest attentiveness during the first 2-3 hours after sunrise. Brooding bouts last about 60% as long as incubation bouts (Norris 1958). During the first 3 days of the nestling period, the female spends about 75% of daytime hours brooding young (mean bout length 12.7 minutes). Ambient temperature affects female attentiveness, in that colder morning temperatures result in greater brooding time. The amount of time the female spends brooding becomes progressively less as the young grow, but remains appreciable until the young reach 3 weeks old (Norris 1958). Both parents and any helpers also spend the night in cavity with the young (Norris 1958, Kingery and Ghalambor 2001). Males feed the brooding female on the nest and provision young when the female is off the nest.

No data on clutch initiation and size are available for the Black Hills region. S. p. pygmaea populations on the California coast appear to breed earlier than the interior populations of S. p. melanotis (Kingery and Ghalambor 2001). For S. p. pygmaea in Monterey County, CA, nests were occupied from 12 March and had young (n = 3) from 3 May-12 July (the latest dates come from pairs breeding at higher elevations; see Roberson 1993). The median egg date for S. p. pygmaea is 9 May (n = 38; Norris 1958). The median egg date for S. p. melanotis populations breeding at lower elevations is 28 May (ranges from 4 May-20 May; Kingery and Ghalambor 2001), and for populations breeding at high elevations in California and the Rocky Mountains the median egg date is 28 May (ranges from 4 May-20 June, n = 29; Norris 1958). Nests with young have been observed from 29 April-26 July (n = 84). In British Columbia nests with young

have been observed from 1 May-1 September (53% occur 27 May- 18 June; n = 156; Campbell et al. 1997). In Spokane County, WA, nests with young have been observed from 29 Apr-3 July (n = 5). In Missoula County, MT, nests with young were observed from 14 May-11 Jun (n = 4). In Colorado, nests with young have been observed from 3 June-22 July (n = 19; Jones 1998). In New Mexico, nests with young have been observed from 19 May- 13 July (n = 39; Travis 1992).

Nesting

Males appear to take the lead in selecting the nest site, but data supporting this observation are lacking (Norris 1958). Pygmy nuthatches most often use ponderosa pine and other yellow longneedled pines throughout their range, but do occasionally use other conifers and quaking aspen (see Nesting Habitat above). The pygmy nuthatch is both a primary and secondary cavity nester. It typically excavates its own cavity, but will use and modify old woodpecker holes and natural cavities (Bent 1948, Norris 1958). In central Arizona, 73% of all nests were new excavations, 23% were in old cavities excavated in the previous years, and 4% were in natural cavities (n = 237 nests; T. Martin pers. comm.). Both sexes, and sometimes helpers, excavate the cavity and later bring material to the build the nest with (Norris 1958). Both sexes share in excavation equally and the average excavation bouts last 9.2 and 9.9 min for males and females respectively (Storer 1977). The excavating individual can be readily observed swinging back and forth, delivering several blows at the hole, then pausing motionless for a few seconds, before resuming excavation. Birds working inside and outside the cavity make a noise similar to an excavating woodpecker, but typically not as loud. One bird excavating inside the hole exited 3 times in 10 minutes to flip chips and sawdust into wind with its bill (Grinnell et al. 1930). The adults more typically make 3-15 blows per session (but up to 25 at a time), and average 6-7. Norris (1958) describes this behavior in detail. Birds may spend up to 63% of their entire day excavating (Norris 1958).

Migration

Pygmy nuthatches are sedentary and resident throughout their range; they do not migrate. No broad scale movements have been observed in any population to date.

Mortality

The estimated average life span of pygmy nuthatches is 1.7 years (the maximum is 6 years, n = 122; Kingery and Ghalambor 2001). However, this estimate is based on a relatively small number of birds and is not corrected for variation in the probability of re-sighting an individual. A larger sample of birds may yield a significantly higher estimate for life span (see Survival And Reproduction below). The pygmy nuthatch has a lower life expectancy than the very closely related brown-headed nuthatch, presumably due to its having larger broods, denser populations, a more "vigorous" way of life (manifested by vocal tempo, rate of feeding female and nestlings, and foraging activity generally), and living in a cooler climate (Norris 1958). The maximum recorded life span, based on recaptures of banded birds is 8 years and 2 months (Klimkiewicz et al. 1983, Klimkiewicz 1997).

Males and females are capable of breeding in their first year, however, first year males commonly assist parents as helpers before breeding on their own in their second year. In contrast, most females are likely to breed in their first year (Norris 1958). At the population level, approximately one third of all nests have between 1 and 3 helpers (Norris 1958; Sydeman et al. 1988).

No information is available on the proportion of the population that are non-breeders, although non-breeders are more likely to be males (Norris 1958). Because young birds are more likely to disperse from their parent's home range, estimating non-breeders is difficult.

The estimated annual adult survival rate is 65.0%, a high rate for a passerine bird (Martin 1995), and in stark contrast to the short estimated life span of 1.7 years (see above). Over 3 years in Marin County, CA, an average of 38% of color-banded birds remained alive in 1 of the 2 following breeding seasons (Norris 1958). First year birds have a 27% annual survival rate (Norris 1958). Sydeman et al. (1988) reported a higher survival rate for first-year birds of 44% (21 of 48), but also found an unclear pattern of autumn dispersal. Because first-year birds move and establish breeding sites that are 4 times farther away from their birthplaces compared to the distance adults move between breeding sites, first-year birds are less likely to use a discrete study area making it difficult to separate dispersal from mortality (Norris 1958). Norris (1958) reported as many yearlings in relation to adults in spring and summer as in fall and winter; the ratio of adults to sub-adults in spring and summer (probably including some dependent fledglings) is 1:1.46, while in the fall and early winter it is 1:1.30. Norris (1958) suggested that this indicates similar mortalities for yearlings and adults, but more information is needed to verify this claim.

Habitat Requirements

Pygmy nuthatches show a strong and almost exclusive preference for yellow pine forests. Their geographic range is almost co-extensive with that of ponderosa pine (Pinus ponderosa), Jeffrey pine (Pinus jeffrey), and similar species (Kingery and Ghalambor 2001). Among all breeding birds within ponderosa pine forests, the density of pygmy nuthatches is most strongly correlated with the abundance of ponderosa pine trees (Balda 1969). In Colorado 93% of breeding bird atlas observations occurred in coniferous forests, 70% of those in ponderosa pines. Indeed the distribution of pygmy nuthatches in Colorado coincides with that of ponderosa pine woodlands in the state (Jones 1998).

Several studies identify the pygmy nuthatch as the most abundant or one of the most abundant species in ponderosa forests (e.g. Mt. Charleston, NV, Arizona's mountains and plateaus, New Mexico, Colorado statewide, and Baja California, see Reassumes 1941; Brandt 1951; Norris 1958; Stallcup 1968; Balda 1969; Farris 1985; Travis 1992; Kingery 1998) as well as in other yellow long-needled pines such as those of coastal California and Popocatépetl, Mexico (Norris 1958, Paynter 1962).

In California's mountains, it favors open park-like forests of ponderosa and Jeffrey pines in the Sierra Nevada Mountains (Gaines 1988) but also ranges to 3050 m in open stands of large lodgepole pine in the White Mountains of California (Shuford and Metropulos 1996). In the Mogollon Rim region of central Arizona, it breeds and feeds in vast expanses of ponderosa pine that extend throughout the Colorado plateau, and, is also common in shallow snow-melt ravines that course through the pine forests. These snow-melt drainages contain white fir (Abies concolor), Douglas-fir (Pseudotsuga menziesii), Arizona white pine (Pinus strobiformis), quaking aspen (Populus tremuloides), and an understory of maples (Acer sp.; Kingery and Ghalambor 2001).

In New Mexico, it is most common in ponderosa pine, including ponderosa/oak and ponderosa/Douglas-fir forests (Kingery and Ghalambor 2001). In Washington, it uses Douglas-fir zones rarely, and then only those in or near ponderosa pines (Smith et al. 1997). In Summit County, CO, a small group of pygmy nuthatches occupy a small section of lodgepole pine at the edge of an extensive lodgepole forest (Kingery and Ghalambor 2001).

In coastal California (Sonoma, Marin, Monterey, San Luis Obispo Counties) pygmy nuthatches occur in the "coastal fog belt" (Burridge 1995) in Bishop pine (Pinus muricata), Coulter pine (Pinus coulteri), natural and planted groves of Monterey pine (Pinus radiata; Roberson 1993, Shuford 1993), other pine plantations (Burridge 1995), and wherever ponderosa pines grow (e.g., Santa Lucia Mountains, Monterey County; Roberson 1993).

In Mexico, where it occurs in arid pine forests of the highlands, it follows pines to their upper limits at tree line on Mount Popocatépetl (3,800-4,050 m; Paynter 1962) and Pico Orizaba (4,250 m; Cox 1895). In Distrito Federal, it is primarily restricted to coniferous forests above 3,000 m (Wilson and Ceballos-Lascurain 1993). Almost no other contemporary information is available on the habitat preferences of pygmy nuthatches in Mexican mountain ranges (S. Howell, J. Nocedal, A. Sada pers. comm.). It is known to favor pine and pine-oak woodlands, these pine species include ponderosa-type pines: Pinus engelmanii, P. arizonica, P. montezumae and non-ponderosa-types Pinus teocote, P. hartwegii, P. leiophylla, and P. cooperi. Associated Mexican tree species in pygmy nuthatch habitat include oaks (Quercus rugosa, Q. castanea, Q. durifolia, and Q. hartwegii), madrones (Arbutus xalapensis and A. glandulosa), and alders (Alnus firmifolia; Nocedal 1984, 1994, A. Sada pers. comm.). It also occurs, in small numbers, in fir (Abies religiosa) forests (Nocedal 1984, 1994).

Foraging Habitat

The pygmy nuthatch feeds almost exclusively in pines. It explores the whole tree for food, in this respect it is a more generalized feeder than chickadees and other nuthatches. Pygmy nuthatches typically seek static insect food in needle clusters, cones, twigs, branches, and trunks. It climbs over and under branches, from and to the outermost twigs and needles, and both up and down tree trunks (Bent 1948; Stallcup 1968; Bock 1969; Manolis 1977; McEllin 1978, 1979b; Ewell and Cruz 1998). It spends more time in areas with the highest density and greatest cubic feet of foliage (Balda 1967, 1969). Pygmy nuthatches forage higher in trees and farther from the trunk than the white-breasted nuthatch (Sitta carolinensis) and mountain chickadee (Poecile gambeli), but use various zones of the tree in more equal proportions than those flock associates (McEllin 1979b).

Time spent by pygmy nuthatches foraging in different zones of the tree remains relatively similar within the breeding and non-breeding seasons, but differs between seasons. Four studies that quantify time spent in different foraging zones confirm this but differ on the proportionate time spent in the various zones (Stallcup 1968, Larimer County, CO.; Bock 1969, Boulder County, CO.; McEllin 1978, 1979a, Larimer County, CO; Ewell and Cruz 1998, Boulder County, CO.). These studies report that during the breeding season, the percentage of time foraging in different zones of a tree are: trunks 3-35%, large branches 12-15%, small branches, 10-25%, and needles, twigs, and cone clusters, 34-74%. Foraging during the non-breeding season then shifts primarily to the cone clusters: trunks 1-23%; large branches, 7-16%; small branches, 22-34%; needles, twigs, and cone clusters, 34-71%. This shift reflects the greater reliance on pine seeds during the non-breeding season.

In Larimer County, CO, the time spent in foraging zones does not differ with respect to foraging height, tree diameter, or location within the tree, and, more time is spent at each foraging location in the non-breeding season than in the breeding season (McEllin 1978). In addition, the pygmy nuthatch uses a greater amount of a tree's vertical height during the nonbreeding season (foraging height averages 9.51 m " .051 SE in the breeding season and 10.40 " .056 SE in the non-breeding season; McEllin 1979b).

In Boulder County, CO, non-breeding birds spent 92.0% of their foraging time in ponderosa pines, 5.3% in Douglas firs, 1.4% in dead brush, and 1.1% on the ground. When in the pines, they spent 34.6% of their feeding time on the trunk, 25.4% on branches, and 22.0% on needles and twigs (Bock 1969). Some foraging on fallen pinecones during the non-breeding and breeding season has also been reported (Stallcup 1968).

Nesting Habitat

Because the pygmy nuthatch nests primarily in dead pines and live trees with dead sections, it prefers mature and undisturbed forests that contain a number of large snags (Szaro and Balda 1982). Pygmy nuthatch abundance correlates directly with snag density and foliage volume of the forest, but inversely with trunk volume, implying that it needs heterogeneous stands with a mixture of well spaced, old pines and vigorous trees of intermediate age (Balda et al. 1983). Scott (1979) illustrated the importance of snags for pygmy nuthatch populations by comparing two plots that had been harvested for trees, but differed in that snags were removed in one plot and left in the other. Pygmy populations decreased by half on the plot where snags had been removed (16.3 pairs/ ha to 7.6 pairs/ ha), whereas populations slightly increased on the plot where snags were left (18.7 pairs/ ha to 22.6 pairs/ ha; Scott 1979). This reliance on ponderosa pine forests with high amounts of foliage volume and numerous snags has led some authors to regard the pygmy nuthatch as one of best indicator species for overall "health" of bird communities in mature ponderosa pine forests (e.g. Szaro and Balda 1982).

Tree Height

The mean height of nest trees for S. p. melanotis populations nesting in Colorado, Montana, and Arizona is 16.03 m (" 2.89 SE). See Table 1 for more information.

Diameter of Nest Tree

The mean diameter at breast height (dbh) of nest trees for S. p. melanotis populations nesting in Arizona is 47.83 cm " 10.35 SE. See Table 1 for more information.

Height of Nest Cavity in the Tree

The mean height of the nest cavity for S. p. melanotis populations nesting in Colorado, Montana, and Arizona is 10.57 m (" 2.83 SE). See Table 1 for more information. Cavity height also varies by tree species: ponderosa pine, 1-21.3 m, mean 7.6 m (n = 78); Jeffrey pine, 2.4-7.6 m, mean 5.6 m. (n = 7); Bishop pine 3.4-15 m, mean 10.1 (n = 22); Douglas-fir 9-23 m, mean 14.8 (n = 7); quaking aspen, 9-23 m, mean 5.7 (n = 8).

Habitat Surrounding Nest Tree

In a comparison of habitat characteristics surrounding the nest tree, Li and Martin (1991) compared an 11.3 radius circular plot around the nest to a random plot centered on a similar sized tree of the same tree species used for nesting. They found that the circular plots surrounding the nest trees had significantly more aspen and conifer snags, more conifers of greater than 15 cm (dbh), and fewer deciduous trees of greater than 15 cm (dbh) in comparison to the randomly selected plots (Li and Martin 1991).

Condition of Nest Tree:

In central Arizona, pygmy nuthatches placed 78% of their nests in completely dead snags, 11% in the dead portions of live trees, and 11% in completely live trees (n = 18 nests; Li and Martin 1991).

Pygmy Nuthatch Population and Distribution Historic

Little or no information exists on the historic range, but it is unlikely to differ significantly from the current distribution, which is closely tied to the distribution of ponderosa pines.

Current

The pygmy nuthatch is resident in ponderosa and similar pines from south central British Columbia and the mountains of the western United States to central Mexico. The patchy distribution of pines in western North America dictates the patchy distribution of the pygmy nuthatch throughout its range. The reliance on pines distinguishes pygmy nuthatches from other western nuthatches such as the red-breasted and white breasted, which are associated with

fir/spruce and deciduous forests respectively (Ghalambor and Martin 1999). The following is a review of the distribution of populations in the United States, Canada, and Mexico (based on Kingery and Ghalambor 2001).

The pygmy nuthatch occurs in southern interior British Columbia, particularly in Okanagan and Similkameen valleys and adjacent plateaus (Campbell et al. 1997) south into the Okanagan Highlands and the northeast Cascades of Washington. It is scattered along the eastern slope of the Cascades from central Washington (Jewett et al. 1953, Smith et al. 1997) into Oregon and in the Blue Mountains in southwest Washington (Garfield County only; Smith et al. 1997) but widespread in Oregon along the west slope of the Cascades (Gabrielson and Jewett 1940, Jewett et al. 1953, Gilligan et al. 1994). It ranges south from the Cascades in Oregon into northern California and south into the Sierra Nevadas and nearby mountains of Nevada (Brown 1978). In the southern Sierra Nevadas it is found on the east and west side of the range in the Mono Craters and Glass Mountain region (Gaines 1988, Shuford and Metropulos 1996) and in the White Mountains of Nevada and California (Norris 1958, Brown 1978, Shuford and Metropulos 1996). It is also found throughout the mountain ranges of southern California, including the Sierra Madres in Santa Barbara County, the Mt. Pinos area (Kern and Ventura Counties), the San Gabriel and San Bernardino Mountains in Los Angeles and San Bernardino Counties (Norris 1958, B. Carlson, K. Garrett pers. comm.), the San Jacinto and Santa Rosa Mountains in Riverside County (Norris 1958, B. Carlson pers. comm.), and in the Laguna and Cuyamaca Mountains, as well as Mt. Palomar, Volcan and Hot Springs Mountains of San Diego County (San Diego County Breeding Bird Atlas preliminary data, B. Carlson, P. Unitt pers. comm.). The range extends south into the Sierra Juarez and Sierra San Pedro Mártir Mountains in Baja California Norte, Mexico (Grinnell 1928, Norris 1958, A. Sada pers. comm.).

In eastern Washington, the pygmy nuthatch is common in the pine forests of Spokane County (Jewett et al. 1953, Smith et al. 1997) and adjacent Kootenai County, ID (Burleigh 10 1972). Only scattered records exist for the rest of Idaho's mountains (Burleigh 1972, Stephens and Sturts 1991) but pygmy nuthatches are well distributed in the Rocky Mountains of far western Montana (Montana Bird Distribution Committee 1996).

Pygmy Nuthatch Status and Abundance Trends Status

The pygmy nuthatch is not currently listed as a threatened or endangered species by the U.S. Fish and Wildlife Service. However, it is listed as a "sensitive" species in the Rocky Mountain Region (R2) of the U.S. Forest Service. Sensitive species are those for which population viability is a concern as evidenced by: a) significant current or predicted downward trends in population numbers or density; or b) significant current or predicted downward trends in habitat capability that would reduce a species' existing distribution. The justification for the sensitive status of the pygmy nuthatch is based on its close association with unmanaged mature ponderosa pine forests, a habitat type that has substantially declined in recent years (e.g. Hutto 1989; Wisdom et al. 2000). The pygmy nuthatch also serves as a Management Indicator Species (MIS) within the Rocky Mountain Region (R2) and on many National Forests within the Southwestern Region (R3) (e.g. Coconino and Prescott National Forests, AZ and Cibola National Forest, NM). The indicator species designation exists because numerous lines of evidence suggest that negative changes in the population status of pygmy nuthatches within managed ponderosa pine forests may reflect adverse changes to the community as a whole (see also Diem and Zeveloff 1980). Within the Pacific Northwest Region (R6), the pygmy nuthatch was selected along with 39 other bird species to be the "focus" of a broad scale analysis of source habitats in the interior Columbia basin (Wisdom et al. 2000). The criteria for selecting the pygmy nuthatch as a focal species was based on a petition filed by the Natural Resources Defense Council with the Regional Forester of the Pacific Northwest Region (Wisdom et al. 2000).

At the state level, Arizona, Colorado, Idaho, Oregon, and Wyoming list the pygmy nuthatch as a species of special concern based on its status as an indicator species (Clark et al. 1989, Luce et al. 1997, Webb 1985). However, within each state different organizations take different positions on the status of the species, for example the Colorado Natural Heritage Program classifies it as "very common, demonstrably secure" (Kingery and Ghalambor 2001) and it is only ranked as being a species of "moderate concern" in Arizona by Arizona Partners in Flight (Hall et al. 1997).

Trends

Survey-wide estimates of all BBS routes suggest pygmy nuthatch populations are stable (Sauer et al. 2000). However, these estimates are based on small samples that do not provide a reliable population trend nor reliable trends for any states or physiographic regions, due to too few routes, too few birds, or high variability (Sauer et al. 2000). The lack of reliable data is particularly the case in the Black Hills, where there are too few data to perform even the most basic trend analysis (Sauer et al. 2000). Where long-term data are available for particular populations, natural fluctuations in population numbers have been documented. For example, a constant-effort nest-finding study in Arizona recorded a major population crash. On this site between 1991-1996 the number of nests found each year varied from 23-65 (mean = 50.2), whereas in the same site from 1997-1999, only 2-5 nests were found each year (Kingery and Ghalambor 2001). Likewise, Scott's (1979) study also portrays a pygmy nuthatch population swing, but no clear factor has been identified as being responsible for rapid changes in population numbers (see also Population Trend above). No definitive explanation currently exists for why some pygmy nuthatch populations may be prone to large fluctuations, but it is suspected that an intolerance to cold winter temperatures (see Communal Roosting below), and or a poor cone crop may play a role.

Factors Affecting Pygmy Nuthatch Populations and Ecological Processes There is good evidence for at least two main limiting factors in pygmy nuthatch populations: 1) the availability of snags for nesting and roosting, and 2) sufficient numbers of large coneproducing trees for food.

Nest Site Availability

Pygmy nuthatches depend on snags for nesting and roosting. In all cases where timber harvesting has reduced the number of available snags, the number of breeding pairs declines (McEllin 1979a; Brawn 1987, Brawn and Balda 1988a, Bock and Fleck 1995.). Experimental evidence on the role of nest sites in limiting population numbers comes from nest box addition studies. The addition of nest boxes increases breeding pairs by 67-200% and this increase is greater in selectively cut and clear-cut forests with reduced snag availability (Brawn 1987, Brawn and Balda 1988a, Bock and Fleck 1995). These experiments do not address use of boxes during the non-breeding season and the effect upon winter survival, but boxes are seldom used for roosting during non-breeding season (R. Balda pers. comm.). Further evidence that snag availability plays a role in limiting population numbers comes from estimates of population density on logged sites with and without nest boxes added. Addition of nest boxes increases the density of pygmy nuthatches on "severely thinned" and "moderately thinned" plots respectively, from 3 pairs/40ha to 10 pairs/40 ha and from 15/40ha to 25 pairs/40 ha (Brawn and Balda 1988a). Similarly, a comparison of unlogged, moderately thinned, and severely thinned plots showed that pygmy nuthatches will use natural and self-excavated cavities in unlogged forest (15 of 16 nests), but switch to nest boxes in moderately thinned (15 of 16 nests) and heavily thinned (10 of 10 nests) forests where snag availability has been reduced (Brawn 1988). See also Risk Factors Below.

Roost Site Availability

Pygmy nuthatches choosing roost sites during the non-breeding use a different set of characteristics compared to nest sites (see Communal Roost Sites above). In a heavily harvested forest near Flagstaff, AZ, birds chose atypical cavities with poorer thermal properties compared to adjacent unlogged forests (Hay and Güntert 1983). This suggests that a considerable reduction in snag densities may affect overwinter survivorship and possibly reproduction by forcing pygmy nuthatches to use cavities in snags they would normally avoid (Hay and Güntert 1983, Matthysen 1998). More research on the differences among snags is clearly needed in order to distinguish those factors that make some snags more desirable than others.

Availability of Foraging Substrate

Pygmy nuthatches differ from other nuthatches in that they prefer to forage amongst the foliage of trees rather than simply on the bark (see Foraging Habitat above). A number of lines of evidence suggest that because pygmy nuthatches rely heavily on pine seeds during the nonbreeding season and preferentially feed in dense foliage, they are particularly sensitive to significant habitat alterations. For example, in a comparison of open forests that have been severely thinned of all snags and have a 75% reduction in pine foliage and forests that were only "moderately thinned", Brawn and Balda (1988a) found that even with the addition of nest boxes, pygmy nuthatch densities were significantly higher on the moderately thinned plot. These results suggest that foliage volume and food resources can influence pygmy nuthatch densities independent of cavity availability. In a comparison of "clear-cut", "heavy cut", "medium cut", "light cut", and "uncut" forests, Szaro and Balda (1986) similarly found that pygmy nuthatches and other species that select dense foliage became less abundant as the habitat became more "modified". Rosenstock (1996) concluded that pygmy nuthatches and other species that prefer to forage in more dense foliage decline in forests that have low canopy density, high canopy patchiness, and reduced vertical vegetation density, as commonly occur as a result of timber harvesting. Furthermore, there is also a general positive correlation between pygmy nuthatches and the diameter (dbh) of pine trees (Rosenstock 1996). Finally, Sydeman et al. (1988) report that pygmy nuthatches achieve higher breeding success in "undisturbed mature" forests compared to forests that were selectively cut in the past and were being continually cut for fuelwood. The "undisturbed forests" had not been disturbed for over 70 years and had a greater basal area of ponderosa pine (13.97 vs. 10.46 m2/hectare, fewer but larger ponderosa pines per hectare (50.65 vs. 40.37 cm dbh), and taller ponderosa pines (18.82 vs. 15.36 m) compared to the disturbed site (Sydeman et al. 1988). The undisturbed site also contained more junipers and oaks per hectare, and significantly more snags per hectare (112 vs. 24) than the disturbed site (Sydeman et al. 1988).

Risk Factors

The following is a prioritized list (beginning with the most important) of risk factors or threats faced by pygmy nuthatches. These risk factors are based on the most current knowledge available and are discussed in the context of the Black Hills.

Snag Availability

Pygmy nuthatches are dependent on snags for nesting and roosting, and reduced snag availability has been shown to have negative effects on populations (see Limiting Factors above). Because pygmy nuthatches nest and roost in excavated tree cavities, the importance of snags is manifested during both the breeding and non-breeding season. During the breeding season, numerous studies have documented a decline in the number of breeding pairs and a reduction in population density on sites where timber harvesting reduced the number of available snags (see Limiting Factors above). During the non-breeding season, studies show that timber harvests that remove the majority of snags, cause communally roosting groups to use atypical cavities with poorer thermal properties.

Foraging Habitat

Pygmy nuthatch populations rely heavily on the availability of pine seeds and arthropods that live on pines. In comparison to other nuthatches and woodpeckers, pygmy nuthatches forage more amongst the foliage of live trees rather than on the bark. The preferred foraging habitat for pygmy nuthatches appears to contain a high canopy density, low canopy patchiness, and increased vertical vegetation density, a common feature of mature undisturbed forests.

Loss of Continuous Habitat

Pygmy nuthatch populations are very sedentary. Young birds have been observed to only move 286.5 meters from their natal territories. Such limited dispersal reduces the number of individuals that emigrate and immigrate from local populations, which in turn reduces gene flow and demographic stability. Thus, in contrast to the majority of North America's songbirds, movement and dispersal patterns in pygmy nuthatch populations is limited to a relatively small geographic area. Therefore, pygmy nuthatches may need a greater amount of connectivity between suitable habitat potentially in comparison to other resident birds.

Response to Habitat Changes Management Activities Timber Harvest

The effects of timber harvesting on bird communities as a whole may have both beneficial and negative effects. Because timber harvesting changes the structure, density, age, and vegetative diversity within forests, the new habitats created following timber harvesting activities may be either suitable or unsuitable to different species of birds. Furthermore, the type of timber harvesting (e.g. clear-cut, partial-cut, strip-cut) may also have differential consequences on the local bird community. No study to date has quantified the effects of timber harvesting on pygmy nuthatches in the Black Hills (but see Dykstra et al. 1997 for other species). Nevertheless, various lines of research suggest that some timber harvesting treatments have negative impacts on pygmy nuthatches (reviewed in Hejl et al. 1995; Finch et al. 1997). Comparisons between uncut mature forests and forests that have been subject to various silvicultural treatments reveal that the density of pygmy nuthatches is significantly reduced on harvested forests (e.g. Franzreb and Ohmart 1978, Brawn 1988, Sydeman et al. 1988), and these reduced numbers are significantly correlated with reduced snag density and the volume of ponderosa pine foliage. For example, Szaro and Balda (1979) report that the average number of breeding pygmy nuthatches over a three year period in uncut mature forests (582.5 ponderosa pines/ha) was 14 pairs / 40 ha, in a strip cut forest (145 ponderosa pines/ha) it was 4.0 pairs /40 ha, in a severely thinned forest (59.7 ponderosa pines/ha) 1.3 pairs /40 ha, and in a selectively cut forest (216.1) ponderosa pines/ha) that only removed some old mature trees 13.5 pairs /40 ha. Pygmy nuthatches were always found to be absent from clear cut forests (Szaro and Balda 1979). Similarly, Balda (1975) reports the number of breeding pairs on three uncut mature ponderosa pine forests to be 26, 15, and 43 pairs per 100 acres, whereas on two plots where all snags were removed the number of pairs dropped to 2 and 3 pairs per 100 acres. Scott (1979, 1983) reports that the before-and-after density of pygmy nuthatches dropped from 16.3 pairs/ 100 ha to 7.6 pairs/ 100 ha on plots where timber harvesting reduced the basal area of live trees from 110 to 64 square feet per acre and also resulted in the removal of all snags. In contrast, on plots where timber harvesting reduced the basal area from 107 to 51 square feet per acre but no snags were removed, the number of breeding pairs increased from 18.7 pairs/ 100 ha to 22.6 pairs/ ha (Scott 1979). During the same time, pygmy nuthatch populations on control plots that had a standing basal area of 102 square feet per acre and were not cut, numbers increased from 13.6 pairs/ ha to 20.4 pairs/ ha (Scott 1979). The pygmy nuthatch was one of four species that showed a significant reduction in population density with a reduction in snags (Scott 1979. 1983). These results illustrate the importance of retaining snags during timber harvests. In addition, work by Balda (1969, 1975), Szaro and Balda (1986), O'Brien (1990) and Rosenstock (1996) all conclude that pygmy nuthatches prefer to forage in dense foliage and populations

decline in forests that have low canopy density, high canopy patchiness, and reduced vertical density, which are a common result of timber harvesting activities. For example, even using "coarse" forest survey plot data, O'Brien (1990) found that the number of pygmy nuthatches was significantly correlated with both foliage volume of ponderosa pine and the estimated availability of food in ponderosa pines (computed using average canopy height and canopy closure; see O'Brien 1990 for more details). Furthermore, O'Brien (1990) found that the average number of pygmy nuthatches observed was much higher (6.5 vs. 1.5) and more birds were observed at more locations in a more remote less intensively managed forest than a forest intensively managed for timber. Using a somewhat similar approach, Rosenstock (1996) found a general positive correlation between pygmy nuthatches and the diameter of pine trees. Dykstra et al. (1997) examined the effects of timber harvesting on birds in ponderosa pine forests in the Black Hills, but did not record the presence of pygmy nuthatches on either harvested or unharvested stands.

Recreation

Recreational activities can negatively impact bird populations through the accidental and purposeful taking of individuals, habitat modification, changes in predation regimes, and disturbance (Knight and Cole 1995; Marzluff 1997). In a recent review of the effects of recreation on songbirds within ponderosa pine forests, Marzluff (1997) hypothesized that "nuthatches" would experience moderate decreases in population abundance and productivity in response to impacts associated with established campsites (although pygmy nuthatch was not specifically identified). Impacts associated with camping that might negatively influence nuthatches include changes in vegetation, disturbance of breeding birds, and increases in the number of potential nest predators (Marzluff 1997). However, other recreational activities associated with resorts and recreational residences might moderately increase nuthatch population abundance and productivity (Marzluff 1997). This positive effect on nuthatch populations is likely to occur through food supplementation, such as bird feeders, that are frequently visited by pygmy nuthatches.

Livestock Grazing

No study to date has considered the effects of livestock grazing on the pygmy nuthatch or any other cavity-nesting bird. In the short-term it is unlikely that grazing would have any negative or positive impacts on the pygmy nuthatch because their foraging is largely confined to foliage in large trees. The long-term effects of grazing in ponderosa pine forests on pygmy nuthatches are difficult to predict. On one hand, grazing can reduce grass cover and plant litter that in turn can enhance survival of pine seedlings and reduce the frequency of low-intensity ground fires. On the other hand, heavy grazing can also change the recruitment dynamics of ponderosa pines and aspens that eventually would be used for breeding, roosting, and foraging and also alter the frequency of high-intensity crown fires. Studies that compare the vegetation characteristics and productivity of pygmy nuthatches in grazed and non-grazed forests could provide important information in this regard.

Mining

No study to date has considered the effects of mining on the pygmy nuthatch or other cavity nesting bird. However, mining or any related activity that resulted in a significant loss of snags or reduced the number of large mature trees could have negative consequences. Mining could also have negative consequences on pygmy nuthatches by disrupting breeding birds.

Prescribed Fire

Because fire is an important natural process in ponderosa pine forests and is an important factor in creating snags, the restoration of natural fire regimes has been proposed as a management tool (e.g. Covington and Moore 1994; Arno et al. 1995; Fule and Covington 1995). In particular, the use of prescribed fires to reduce fuel loads has been suggested as being

necessary in order to return fire regimes to more "natural" conditions (e.g. Covington and Moore 1994; Arno et al. 1995). Because frequent, low intensity ground fires play an important role in maintaining the character of natural ponderosa woodlands (Moir et al. 1997), prescribed low intensity ground fires are presumed to have beneficial effects on the pygmy nuthatch. However, little information exists on the short- and long-term benefits of fire on pygmy nuthatches. The short-term effects of large crown fires appears to have negative effects on pygmy nuthatch populations because of a reduction in the sources of food and shelter (Brawn and Balda 1988b). Lowe et al. (1978) examining more long term effects, report that pygmy nuthatches were more common in an unburned plot, rather than on plots that had undergone stand replacing fires at various times in the previous 20 years. However, many of these burned sites may have been salvage logged, making it difficult to distinguish fire effects from logging effects (Finch et al. 1997). Similar problems have plagued other studies (e.g. Overturf 1979; Blake 1982; Aulenbach and O'Shea- Stone 1983) attempting to quantify the effects of fire on pygmy nuthatches and other birds within ponderosa pine forests (see Finch et al. 1997). The importance of experimental design is illustrated by Horton and Mannan (1988) who examined the effects of a prescribed broadcast understory fire on breeding birds in a ponderosa pine forest. They found that pygmy nuthatch densities dropped from 24.4 individuals / 40 ha to 14.2 individuals/ 40 ha following the prescribed fire (Horton and Mannan 1988), however, on non-burned control plots they found a similar decrease of 26.2 individuals / 40 ha to 15.8 individuals / 40 ha (Horton and Mannan 1988). These results suggest that the decrease in pygmy nuthatch numbers on the burned plots may have been unrelated to the prescribed fire. However, although this study incorporated a control plot, there was only a single replicate for the experimental and control treatments. Clearly, more research on the effects of low intensity and high intensity fires on pygmy nuthatch 59 populations is needed.

Thus, the current level of information makes it difficult to accurately predict the effects of fire on pygmy nuthatches. However, it seems reasonable to conclude that low intensity ground fires would have little or no negative effects, whereas high intensity crown fires would have significant negative short-term effects because of the reduction in foraging habitat.

Fire Suppression

Long-term fire suppression can lead to changes in forest structure and composition, and result in the accumulation of fuel levels that can lead to severe crown fires that replace entire stands of trees. Little information is available on populations of pygmy nuthatches prior to fire suppression policies, although evidence from Arizona and New Mexico suggest they were abundant (Scurlock and Finch 1997). Attempts to restore ponderosa pine forests to their pre-European structure and function (i.e. conditions prior to forest suppression) should have positive impacts on pygmy nuthatch populations, but too little information is currently available. Current work by Paul Beier and colleagues at Northern Arizona University is looking at the abundance and diversity of birds in a ponderosa pine forest that is being restored by the Bureau of Land Management to its historic condition. This work should provide some insight into how pygmy nuthatch populations respond to a large-scale effort to restore old-growth ponderosa pine. Decades of fire suppression also increase the risk of large stand replacing fires. While the effects of fire on pygmy nuthatch populations remains unclear (see above), large crown fires are expected to have negative affects on pygmy nuthatches by reducing or eliminating sources of food and shelter (Brawn and Balda 1988b).

Non-Native Plant Establishment And Control

No study to date has investigated how the establishment or control of non-native plants influences pygmy nuthatches or any other cavity-nesting bird species in ponderosa pine forests. Some techniques employed to control non-native plants such as prescribed fires are expected to have little or no effect as long as these fires are low intensity ground fires. To the extent that

establishment of non-native plants alters the recruitment of trees used for foraging or nesting, such as ponderosa pine or quaking aspen, there could be long-term impacts.

Fuelwood Harvest

Fuelwood harvesting occurs at two levels. At a large-scale, forest managers often harvest dead or diseased trees from large areas, particularly after fires, windstorms, and other natural events. The justification for removing dead and diseased trees is to reduce the accumulation of fuelwood that could lead to high-intensity fires. At a smaller-scale, standing dead trees, fallen trees and other downed woody debris are collected for firewood at campsites or other personal uses. Any fuelwood harvesting that removes standing snags is expected to reduce the population density of pygmy nuthatches (see Timber Harvest above). The harvesting of fallen trees and downed woody debris is not expected to have any negative consequences.

Natural Disturbances

Insect Epidemics

Insect populations typically show large fluctuations over time. Within ponderosa pine forests, attention and concern over insect populations is primarily focused on the mountain pine beetle (Dendroctonus ponderosae) because of its potential to kill trees that would otherwise be desirable for harvesting. No study to date has investigated how pine beetle outbreaks influence pygmy nuthatch populations. The ultimate effects of insect epidemics may be related to the scale at which outbreaks occur. Small insect outbreaks that only kill small patches of trees may have beneficial effects on pygmy nuthatch populations, because the increase in tree mortality results in more snags for nesting and roosting. However, large-scale epidemics that result in large amounts of tree mortality could have negative consequences on pygmy nuthatches because of they rely heavily on the foliage of live pine trees for foraging. Thus, the ultimate net effect may be related to how extensive the outbreaks are. Clearly, further study in this area would be warranted.

Wildfire

See Prescribed Fire and/or Fire Suppression above.

Wind Events

Wind events have the potential to negatively influence pygmy nuthatch populations by blowing down snags used for nesting and roosting. During the non-breeding season, when large numbers of pygmy nuthatches communally roost in a single cavity (see Other Complex Interactions), severe wind events have the potential to harm large numbers of individuals by blowing down roost trees. During the breeding season, such risks are minimized because individuals are distributed among many snags used for breeding.

Other Weather Events

Cold temperatures, particularly during the winter months, have the potential to reduce pygmy nuthatch populations. Szaro and Balda (1986) report that breeding bird densities (including pygmy nuthatches) were highest following the mildest winter conditions and bird densities were lowest following a winter with the highest winter snowfall on record in their Arizona study sites. Given that pygmy nuthatches have a low tolerance to cold temperatures, as exemplified by their use of torpor and communal roosting, cold winter temperatures may have disproportionately greater effects on their populations.

References

- American Ornithologists' Union. 1957. Check-list of North American birds. 5th ed. Am. Ornithol. Union, Washington, D.C.
- American Ornithologists' Union. 1998. Check-list of North American birds. 7th ed. Am. Ornithol. Union, Washington, DC.
- Anderson, S. H. 1976. Comparative food habits of Oregon nuthatches. Northwest Science 50: 213-221.
- Andrews, R., and R. Righter. 1992. Colorado Birds. Denver Museum of Natural History, Denver.
- Arno, S. F., Scott, J. H, and M. G. Hartwell. 1995. Age-class structure of old growth ponderosa pine/Douglas fir stands and its relationship to fire history. USDA For. Serv. Res. Pap. INT-RP-481. Ogden, UT.
- Aulenbach, S. and M. O'Shea-Stone 1983. Bird utilization of a ponderosa pine forest after a fire. Journal Colorado Field Ornithology 17: 14-19.
- Balda, R. P. 1967. Ecological relationships of the breeding birds of the Chiricahua Mountains, Arizona. Ph.D. diss., Univ. of Illinois, Urbana.
- Balda, R. P. 1969. Foliage use by birds of the oak-juniper woodland and ponderosa pine forest in southeastern Arizona. Condor 71: 399-412.
- Balda, R. P. 1975. The relationship of secondary cavity-nesters to snag densities in western coniferous forests. USDA For. Serv., Southwest Reg. Wildlife. Habitat Tech. Bull. 1, Albuquerque, NM.
- Balda, R. P., W. S. Gaud, and J. D. Brawn. 1983. Predictive models for snag nesting birds. Pgs. 216-222. In Snag habitat management. USDA For. Serv. General Technical Report RM-99.
- Barker, R. J., and J. R. Sauer. 1995. Statistical aspects of point count sampling. Pgs. 125-130. In Monitoring bird populations by point counts. USDA For. Serv. General Technical Reports PSW-GTR-149.
- Baylor, L., Whitney N., Adolphson, D., Evans, K., Rosine, W., Serr, E., Hathaway, C., Buttery, B. and F. Wild. 1972. Black Hills National Forest Checklist of Birds. Fort Collins, CO: U.S. Department of Agriculture, Forest Service, Rocky Mountain Forest and Range Experiment Station.
- Beal, F. E. L. 1907. Birds of California in relation to the fruit industry (part I). U.S. Dept. Agric. Biol. Survey. Bull. 30.
- Blake, J. G. 1982. Influence of fire and logging on non-breeding bird communities of ponderosa pine forests. Journal of Wildlife Management 46: 404-415.
- Bleitz, D. 1951. Nest of Pygmy Nuthatch attended by four parents. Condor 53: 150-151.
- Bent, A. C. 1948. Life histories of North American nuthatches, wrens, thrashers, and their allies. U.S. Natl. Mus. Bull. 195. Washington, D.C.
- Bock, C. E. 1969. Intra- vs. Interspecific aggression in Pygmy Nuthatch flocks. Ecology 50: 903-905.
- Bock, C. E., and D. E. Fleck. 1995. Avian response to nest box addition in two forests of the Colorado Front Range. J. Field Ornithol. 66: 352-362.
- Brandt, H. 1951. Arizona and its birdlife. The Bird Research Foundation, Cleveland, OH.
- Brawn, J. D. 1987. Density effects on reproduction of cavity nesters in northern Arizona. Auk 104: 783-787.

- Brawn, J. D. 1988. Selectivity and ecological consequences of cavity nesters using natural vs. artificial nest sites. Auk 105: 789-791.
- Brawn, J. D., and R. P. Balda. 1988a. Population biology of cavity nesters in northern Arizona: do nest sites limit breeding densities? Condor 90: 61-71.
- Brawn, J. D., and R. P. Balda. 1988b. The influence of silvicultural activity on ponderosa pine forest bird communities in the southwestern United States. In Bird Conservation 3, J. A. Jackson, ed. International Council for Bird Preservation United States section. Univ. of Wisconsin Press, Madison
- Brown, J. H. 1978. The theory of insular biogeography and the distribution of boreal birds andmammals. Great Basin Naturalist Memoirs 2: 209-227.
- Bryan, J. E. 1998. Inspection of snakes by White-breasted, Sitta carolinensis, and Pygmy, Sitta pygmaea, nuthatches. Canadian Field-Naturalist 112:225-229
- Burleigh, T. D. 1972. Birds of Idaho. Caxton Printers, Ltd., Caldwell, ID.
- Burridge, B., Ed. 1995. Sonoma County breeding bird atlas. Madrone Audubon Soc., Santa Rosa, CA.
- Campbell, R. W., N. K. Dawe, I. McTaggart-Cowan, J. M. Cooper, G. W. Kaiser, M. C. E. McNall, and G. E. J. Smith. 1997. The birds of British Columbia. Vol. 3. Passerines: flycatchers through vireos. Univ. of British Columbia Press, Vancouver.
- Cannings, R. A., R. J. Cannings, and S. G. Cannings. 1987. Birds of the Okanagan Valley, British Columbia. Royal British Columbia Museum, Victoria.
- Carothers, S. W., and N. J. Sharber, and R. P. Balda. 1972. Steller's Jays prey on Gray-headed Juncos and a Pygmy Nuthatch during periods of heavy snow. Wilson Bull. 84: 204-205.
- Clark, T. W., A. H. Harvey, R. D. Dorn, D. L. Genter, and C. Groves, eds. 1989. Rare, sensitive, and threatened species of the Greater Yellowstone ecosystem. Northern Rockies Conservation Cooperative, Montana Natural Heritage Program., Nat. Conservancy, and Mountain West Environmental Services, Jackson, WY.
- Critchfield, W. B., and E. L. Little. 1966. Geographic distribution of the pines of the world. USDA For. Ser. Miscellaneous Pub. 991.
- Covington, W. W. and M. M. Moore. 1994. Southwestern ponderosa forest structure changes since Euro-American settlement. Journal of Forestry 92: 39-47.
- Cox, V. O. 1895. A collection of birds from Mount Orizaba, Mexico. Auk 12: 356-359.
- Davis, W. A., and S. M. Russell. 1979. Birds in southeastern Arizona. Tucson Audubon Soc., Tucson. AZ.
- Denson, R. M. 1981. The influences of selected environmental factors on the flocking behavior of Pygmy Nuthatches. Master's thesis, No. Arizona Univ., Flagstaff.
- DeGraaf, R. M., Scott, V. E., Hamre, R. H., Ernst, L., and S. H. Anderson. 1991. Forest and rangeland birds of the United States. USDA, Forest Service Agricultural Handbook 688.
- Diem, K. L., and S. I. Zeveloff. 1980. Ponderosa pine bird communities. In Workshop proceedings, Management of western forests and grasslands for nongame birds, R. M.
- DeGraaf, Intermountain Forest and Range Experiment Station, Rocky Mountain Forest and Range Experiment Station, and Intermountain Region U. S. Dept. of Agriculture, Forest Service. Ogden, UT.

- Dinsmore, J. J., T. H. Kent, D. Koenig, P. C. Petersen, and D. M. Roosa. 1984. lowa birds. lowa St. Univ. Press, Ames.
- Downing, H., Ed. 1990. Birds of north-central Wyoming and The Bighorn National Forest.
- Dykstra, B. L., Rumble, M. A., and L. D. Flake. 1997. Effects of timber harvesting on birds in the Black Hills of South Dakota and Wyoming, USA. in First Biennial North American Forest Ecology Workshop. J. E. Cook and B. P. Oswald eds. Society of American Foresters.
- Ely, C. A. 1962. The birds of southeastern Coahuila, Mexico. Condor 64: 34-39.
- Ewell, H., and A. Cruz. 1998. Foraging behavior of the Pygmy Nuthatch in Colorado ponderosa pine forests. Western Birds 29: 169-173.
- Farris, R. E. 1985. Seasonal variation in tree use by insectivorous birds in a mixed yellow pine forest. Master's thesis, California St. Polytechnic Univ., Pomona.
- Finch, D. M., Ganey, J. L., Yong, W., Kimball, R. T., and R. Sallabanks. 1997. Effects of interactions of fire, logging, and grazing. in Songbird ecology in southwestern ponderosa pine forests: A literature review. USDA Forest Service General Technical Report RMGTR-292.
- Ffolliott, P. F. 1983. Implications of snag policies on management of southwestern ponderosa pine forests. In Snag habitat management. USDA Forest Service General Technical Report RM-99.
- Ford, N. L. 1959. Notes on summer birds of western Nebraska. Nebraska Bird Review 27:6-12.
- Franzreb, K. E., and R. D. Ohmart. 1978., The effects of timber harvesting on breeding birds in a mixed-coniferous forest. Condor 80: 431-441.
- Fule, P. Z. and W. W. Covington. 1994. Fire-regime disruption and pine-oak forest structure in the Sierra Madre Occidental, Durango, Mexico. Restoration Ecology 2: 261-272.
- Fule, P. Z. and W. W. Covington. 1995. Fire history and stand structure of unharvested madrean pine oak forests. In Biodiversity and management of the Maderan Archipelago: The sky islands of the southwest United States and northwest Mexico. USDA Forest Service General Technical Report GTR-264.
- Gabrielson, I. N., and S. G. Jewett. 1940. Birds of Oregon. Oregon State Coll., Corvallis.
- Gabrielson, I. N., and S. G. Jewett. 1967. Birds of the pacific northwest with special reference to Oregon. Dover Press, New York.
- Gaines, D. 1988. Birds of Yosemite and the east slope. Artemisia Press, Lee Vining, CA.
- Ghalambor, C. K. 1998. Ecological and evolutionary determinants of incubation strategies in three coexisting nuthatches (Sittidae). Ph.D. Diss., Univ. of Montana.
- Ghalambor, C. K. and T. E. Martin. 1999. Red-breasted Nuthatch (Sitta canadensis) in The Birds of North America, No. 459 (A. Poole and F. Gill, eds). The Birds of North America, Inc., Philadelphia, PA.
- Ghalambor, C. K. and T. E. Martin. 2001. Comparative manipulation of nest predation risk during incubation reveals variability in the plasticity of parental responses. Behavioral Ecology. in press.
- Gignoux, C. 1924. Nesting of Pygmy Nuthatch at Lake Tahoe. Condor 26: 31-32.
- Gilligan, J., M. Smith, D. Rogers, and A. Contreras. 1994. Birds of Oregon. Cinclus Publ., McMinville, OR.
- Grinnell, J. A distributional summary of the ornithology of Lower California. 1928. Univ. of California Publ. in Zoology 32:1-300. Berkeley.

- Grinnell, J., and J. M. Linsdale. 1936. Vertebrate animals of Point Lobos Preserve, 1934-35. Carnegie Inst. publ. no. 481. Washington.
- Grinnell, J., and T. Storer. 1924. Animal life in the Yosemite. Univ. of California Press. Berkeley.
- Grinnell, J., J. Dixon, and J. M. Linsdale. 1930. Vertebrate natural history of a section of northern California through the Lassen Peak region. Univ. California Publ. Zool. 35: v+594 pp.
- Güntert, M., D. B. Hay, and R. P. Balda. 1989. Communal roosting in Pygmy Nuthatches; a winter survival strategy. Proc. International Ornithol. Congers 19: 1964-1972.
- Hall, L. S., Morrison, M. L., and W. M. Block. 1997. Songbird status and roles. in Songbird ecology in southwestern ponderosa pine forests: A literature review. USDA Forest Service General Technical Report RM-GTR-292.
- Hanna, W. C. 1924. 1924. Weights of about three thousand eggs. Condor 26: 146-153.
- Harrison, H. H. 1979. A field guide to western birds' nests. Houghton Mifflin, Boston.
- Harrap, S. and Quinn. 1996. Tits, nuthatches & treecreepers. Christopher Helm. London.
- Hay, D. B. 1977. Seasonal fluctuations in the foraging and flocking behavior of nuthatches and chickadees. Master's thesis, California St. University, Long Beach.
- Hay, D. B. 1983. Physiological and behavioral ecology of communally roosting Pygmy Nuthatch (Sitta pygmaea). Ph. D. diss. No. Arizona Univ., Flagstaff.
- Hay, D. B., and M. Güntert. 1983. Seasonal selection of tree cavities by Pygmy Nuthatches based on cavity characteristics. U.S. Dep. Agric. For. Serv. Gen. Tech. Rep. RM 99: 117-120.
- Hejl, S. J., Hutto, R. L., Preston, C. R., and D. M. Finch. 1995. Effects of silvicultural treatments in the Rocky Mountains. Pages 220-244. in Ecology and management of neotropical migratory birds: a synthesis and review of critical issues. T. E. Martin and D. M. Finch (eds.) Oxford University Press.
- Horton, S. P., and R. W. Mannan. 1988. Effects of prescribed fire on snags and cavity-nesting birds in southeastern Arizona pine forests. Wildlife Society Bulletin 16: 37-44.
- Hutto, R. L. 1989. Pygmy Nuthatch in Rare, sensitive, and threatened species of the Greater Yellowstone ecosystem (T. W. Clark, A. H. Harvey, R. D. Dorn, D. L. Genter, and C. Groves eds.). No. Rockies Conservation Cooperative, Montana Natural Heritage Program, The Nature Conservancy, and Mountain West Environmental Services. Jackson, WY.
- Jewett, S. G., W. P. Taylor, W. T. Shaw, and J. W. Aldrich. 1953. Birds of Washington state. U.S. Dept. of the Interior, Fish and Wildlife Serv., Washington, DC.
- Jones, A. H. 1930. Pigmy Nuthatches and wrens. Bird-Lore 32: 426-427.
- Jones, S. L. 1998. Pygmy Nuthatch in Colorado Breeding Bird Atlas (H. E. Kingery ed.). Colo. Bird Atlas Partnership and Colo. Div. Wildlife., Denver.
- Keller, R. 1992. Effect of ponderosa pine overstory and snags on the songbird community, Northern Arizona. Arizona Game and Fish Department. Nongame Wildlife Branch, Phoenix, AZ.
- Kilham, L. 1968. Reproductive behavior of White-breasted Nuthatches. I. Distraction display, bill-sweeping, and nest hole defense. Auk 85: 477-492.
- Kilham, L. 1975. Breeding of Red-breasted Nuthatches in captivity. Avic. Mag. 81: 144-147.

- Kingery, H. E. 1998. Colorado breeding bird atlas. Colo. Bird Atlas Partnership and Colo. Div. Wildlife. Denver.
- Klimkiewicz, M. K. 1997. Longevity records of North American birds. Version 97.1. Bird Banding Laboratory, Patuxent Wildlife Res. Ctr. Laurel, MD.
- Klimkiewicz, M. K., R. B. Clapp, and A. G. Futcher. 1983. Longevity records of North American birds: Remizidae through Parulinae. J. Field Ornithol. 54: 287-294.
- Knight, R. L., and D. N. Cole. 1995. Wildlife response to recreationists. Pgs. 51-69 in Knight and Gurtzwiller, eds. Wildlife and recreationists: coexistence through management and research. Island Press, Washington D. C.
- Knorr, O. A. 1957. Communal roosting of the Pygmy Nuthatch. Condor 59: 398.
- Kingery, H. and Ghalambor, C. K. 2001. Pygmy Nuthatch (Sitta pygmaea) in The Birds of North America, (A. Poole and F. Gill, eds). The Birds of North America, Inc., Philadelphia, PA (in press).
- Law, J. E. 1929. Down-tree progress of Sitta pygmaea. Condor 31: 45-51.
- Lehman, P. E. 1994. The birds of Santa Barbara County, California. Univ. of California Santa Barbara. Santa Barbara.
- Li, P. and T. E. Martin. 1991. Nest-site selection and nesting success of cavity-nesting birds in high elevation forest drainages. Auk 108: 405-418.
- Löhrl, H. 1988. Etho-ökologische untersuchungen an verschiedenen kleiberarten (Sittidae), eine vergleichende Zusammenstellung. Bonner Zoologische Monographien, Nr. 26. Zoologisches Forschungsinstitut und Museum Alexander Koenig. Bonn.
- Lowe, P. O., Ffolliot, P. F., Dieterick, J. H., and D. R. Patton. 1978. Determining potential wildlife benefits from wildfire in Arizona ponderosa pine forests. USDA For. Serv. General Technical Report RM-52.
- Luce, B., B. Oakleaf, A. Cerovski, L. Hunter, and J. Priday. 1997. Atlas of Birds, mammals, reptiles, and amphibians in Wyoming. Wyoming Game and Fish Dept., Lander.
- Manolis, T. 1977. Foraging relationships of Mountain Chickadees and Pygmy Nuthatches. West. Birds 8: 13-20.
- Martin, T. E. 1995. Avian life history evolution in relation to nest sites, nest predation, and food. Ecol. Monogr. 65:101-127.
- Martin, T. E., and C. K. Ghalambor. 1999. Males feeding females during incubation. I. Required by microclimate or constrained by nest predation. American Naturalist 153: 131-139.
- Marzluff, J. M. 1997. Effects of urbanization and recreation on songbirds. in Songbird ecology in southwestern ponderosa pine forests: A literature review. USDA Forest Service General Technical Report RM-GTR-292.
- Matthysen, E. 1998. The Nuthatches. T & A D Poyser. London.
- McEllin, S. M. 1978. Adaptive accommodations of nuthatches in ponderosa pine forests. Ph. D. diss. Colorado St. Univ., Fort Collins.
- McEllin, S. M. 1979a. Nest sites and population demographics of White-breasted and Pigmy Nuthatches in Colorado. Condor 81: 348-352.
- McEllin, S. M. 1979b. Population demographics, spacing, and foraging behaviors of Whitebreasted and Pigmy Nuthatches in ponderosa pine habitat. pp. 301-329 The role of insectivorous birds in forest ecosystems in (Dickson, J. G., R. N. Conner, R. R. Fleet, J. C. Kroll, and J. A. Jackson, eds.). Academic Press, NY.

- Miller, A. H., H. H. Friedmann, L. Griscom, and R. T. Moore. 1957. Distributional Check-list of the bird of Mexico, Pt. 2. Pac. Coast Avifauna no. 33.
- Miller, E. S., Demaree Jr., R. S., and S. P. Tinling. 1978. Hematozoa of Passeriform birds from Eagle Lake, California. Proceedings of the Helminthological Society 45: 266- 268.
- Mills, T. R., Rumble, L. D., and L. D. Flake. 1996. Evaluation of a habitat capability model for nongame birds in the Black Hills, South Dakota. Res. Pap. RM-RP-323, Fort Collins, CO.
- Mills, T. R., Rumble, L. D., and L. D. Flake. 2000. Habitat of birds in ponderosa pine and aspen/birch forest in the Black Hills, South Dakota. Journal of Field Ornithology 71: 187-206.
- Moir, W. H., Gelis, B. W., Benoit, M A., and D. Scurlock. 1997. Ecology of southwestern ponderosa pine forests. in Songbird ecology in southwestern ponderosa pine forests: A literature review. USDA Forest Service General Technical Report RM-GTR-292.
- Monroe, B. L., Jr., and C. G. Sibley. 1993. A world checklist of birds. Yale Univ. Press. New Haven, CT.
- Montana Bird Distribution Committee. 1996. P. D. Skaar's Montana Bird Distribution fifth edition. Montana Natural Heritage Program Spec. Publ. no. 3. Helena.
- Nichols, J. D., and M. J. Conroy. 1996. Estimation of species richness. Pages 226-234 in D. E Wilson, F. R. Cole, J. D. Nichols, R. Rudran, and M. S. Foster. Measuring and monitoring biological diversity: Standard methods for mammals. Smithsonian Institution Press, Washington.
- Nocedal, J. 1984. Estructura y utilizacion del follaje de las comunidades de pájaros en bosquest emplados del Valle de México. Acta Zool. Mex. (ns). 6: 1-45.
- Nocedal, J. 1994. Local migrations of insectivorous birds in western Mexico: implications for the protection and conservation of their habitats. Bird Conservation International 4: 129-142.
- Norris, R. A. 1958. Comparative biosystematics and life history of the nuthatches Sitta pygmaea and Sitta pusilla. Univ. Calif. Publ. in Zoology 56: 119-300.
- O'Brien, R. A. 1990. Assessment of nongame bird habitat using forest survey data. Intermountain Res. Sta., USDA For. Serv. Res. paper INT 431.
- Overturf, J. H. 1979. The effects of forest fire on breeding bird populations of ponderosa pine forests of northern Arizona. M. S. Thesis. Northern Arizona Univ., Flagstaff, AZ.
- Paynter, R. A. Jr. 1962. Birds from Popocatépetl and Ixtaccíhuatl, Mexico. Auk 69: 293-301.
- Peterson, R. A. 1995. The South Dakota breeding bird atlas. South Dakota Ornithol. Union. Aberdeen.
- Phillips, A. R., J. Marshall, and G. Monson. 1964. The birds of Arizona. Univ. of Arizona Press, Tucson.
- Phillips, A. R. 1986. The known birds of North and Middle America. A. R. Phillips, Denver.
- Pinkowski, B. C. 1980. Pygmy nuthatch feeds mountain bluebird nestlings. West. Birds 11: 155-156.
- Price, J. S. Droege, and A. Price. 1995. The summer atlas of North American birds. Academic Press, San Diego.
- Ralph, C. John; Geupel, Geoffrey R.; Pyle, Peter; Martin, Thomas E.; DeSante, David F. 1993. Handbook of field methods for monitoring landbirds. Gen. Tech. Rep. PSW-GTR-144.

- Albany, CA: Pacific Southwest Research Station, Forest Service, U.S. Department of Agriculture; 41 p.
- Ralph, C. J., Sauer, J. R., and S. Droege. 1995. Monitoring Bird Populations by Point Counts, USDA Forest Service, Pacific Southwest Research Station, General Technical Report PSW-GTR-149.
- Raphael, M. G. 1980. Utilization of standing dead trees by breeding birds at Sagehen Creek, California. Ph. D. Thesis. University of California, Berkeley.
- Rashid, S. 1999. Northern Pygmy-Owls (Glaucidium gnoma) in Rocky Mountain National park. J. Colo. Field Ornithol. 33: 95-101.
- Reassumes, D. I. 1941. Bird communities of the Kaibab Plateau. Arizona Ecol. Monog. 11:229-275.
- Roberson, D. and C. Tenney, Eds. 1993. Atlas of the breeding birds of Monterey County California. Monterey Peninsula Audubon Soc. Carmel, CA.
- Roberson, D., 1993. Pygmy Nuthatch in Atlas of the breeding birds of Monterey County, California (D. Roberson and C. Tenney, eds.). Monterey Peninsula Audubon Soc., Monterey, CA.
- Rosche, R. C. 1972. Notes on the distribution of some summer birds in Nebraska. Nebraska bird review 40: 70-71.
- Rosenstock, S. 1996. Habitat relationships of breeding birds in northern Arizona ponderosa pine and pine-oak forests. Arizona Game and Fish Research Technical Report No. 23.
- Rumble, M. A., Mills, T. R., and L. D. Flake. 1999. Habitat capability model for birds wintering in the Black Hills, South Dakota. Res. Pap. RMRS-RP-19.
- Russell, S. M. and G. Monson. 1998. The birds of Sonora. Univ. of Arizona Press. Tucson
- Sauer, J. R. 1998. Inventory Methods for Birds (http://www.mp1-pwrc.usgs.gov/fgim/bird.htm)
- Sauer, J. R., and Pendleton, G. W., and S. Orsillo. 1995. Mapping of bird distributions from point count surveys. Pgs. 151-160. In Monitoring bird populations by point counts. USDA For. Serv. General Technical Report PSW-GTR-149.
- Sauer, J. R., J. E. Hines, I. Thomas, J. Fallon, and G. Gough. 2000. The North American Breeding Bird Survey, Results and Analysis 1966 1999. Version 98.1, USGS Patuxent Wildlife Research Center, Laurel, MD
- Scott, V. E. 1979. Bird response to snag removal in ponderosa pine. J. Forestry 77: 26-28.
- Scott, V. E., Whelan, J. A., and P. L. Svoboda. 1980. Cavity-nesting birds and forest managment. Pgs. 311-319 in Workshop Proceedings on Management of Western Forests and Grasslands for Non-game birds. USDA GTR-INT-86.
- Scurlock, D. and Finch, D. 1997. A historical overview. in Songbird ecology in southwestern ponderosa pine forests: A literature review. USDA Forest Service General Technical Report RM-GTR-292.
- Shuford, W. D. 1993. The Marin County breeding Bird atlas. Bushtit Books. Bolinas, CA.
- Shuford, W. D. and P. J. Metropulos. 1996. The Glass Mountain breeding bird atlas project preliminary results, 1991 to 1995. Point Reyes Bird Observatory, Stinson Beach, CA.
- Sibley, C. G. and B. L. Monroe, Jr. 1990. Distribution and taxonomy of birds of the world. Yale Univ. Press, New Haven, CT.
- Siegal, J. J. 1989. An evaluation of the minimum habitat quality standards for birds in oldgrowth ponderosa pine forests. MS Thesis, Univ. of Arizona, Tucson.

- Smith, M. R., P. W. Mattocks, Jr., and K. M. Cassidy. 1997. Breeding birds of Washington state.
- Seattle Audubon Soc. Publ. in Zool. 1. Seattle.
- Smith, M. R., P. W. Mattocks, Jr., and K. M. Cassidy. 1997. Breeding birds of Washington state, location data and predicted distributions. Seattle Audubon Soc. publ. in zoology no. 1. Seattle.
- Stabler, R. M., and N. J. Kitzmiller. 1970. Hematozoa from Colorado birds. III. Passeriformes. J. Parasitology 56: 12-16.
- Stabler, R. M., P. A. Holt, and N. J. Kitzmiller. 1966. Trypanosoma avium in the blood and bonemarrow from 677 Colorado birds. J. Parasitology. 52: 1141-1144.
- Stallcup, P. L. 1968. Spatio-temporal relationships of nuthatches and woodpeckers in ponderosa pine forests of Colorado. Ecology 49: 831-843.
- Stephens, D. A., and S. H. Sturts. 1991. Idaho bird distribution. Idaho Mus. of Natural Hist. Special publ. no. 11, Pocatello, and Nongame and Endangered Wildlife Program, Idaho Dept. of Fish and Game, Boise.
- Storer, B. E. 1977. Aspects of the breeding ecology of the Pygmy Nuthatch (Sitta pygmaea) and the foraging ecology of wintering mixed-species flocks in western Montana. Master's thesis, Univ. Montana, Missoula.
- Sutton, G. M. 1974. Oklahoma birds. 1967. Univ. of Oklahoma Press. Norman.
- Sydeman,, W. J. 1989. The effects of helpers on nestling care and breeder survival in Pygmy Nuthatches. Condor 91: 147-155.
- Sydeman,, W. J. 1991. Facultative helping by Pygmy Nuthatches. Auk 108: 173-176.
- Sydeman, W. J., and M. Güntert. 1983. Winter communal roosting in the pygmy nuthatch. Pgs. 121-124. In USDA Forest Service General Technical Report RM-99.
- Sydeman,, W. J., M. Güntert, and R. P. Balda. 1988. Annual reproductive yield in the cooperative Pygmy Nuthatch (Sitta pygmaea). Auk 105: 70-77.
- Szaro, R. C., and R. P. Balda. 1979. Bird community dynamics in a ponderosa pine forest. Studies in avian biology no. 3. Cooper Ornithol. Soc. Lawrence, KS.
- Szaro, R. C., and R. P. Balda. 1982. Selection and monitoring of avian indicator species: an example from a ponderosa pine forest in the southwest. U.S. D. A. Forest Service General Tech. Report RM-89. Fort Collins, CO.
- Szaro, R. C., and R. P. Balda. 1986. Relationships among weather, habitat, structure, and ponderosa pine forest birds. J. Wildlife. Mgt. 50: 253-260.
- Thatcher, D. M. 1953. [Breeding bird censuses in] Upper foothills, ponderosa pine forest. Audubon Field Notes 7: 349-250.
- Thompson, M. C., and C. Ely. 1992. Birds in Kansas. Vol. 2. Univ. of Kansas, Lawrence.
- Travis, J. R. 1992. Atlas of the breeding birds of Los Alamos County, New Mexico. Los Alamos Natl Lab., Los Alamos.
- Unitt, P. 1984. The birds of San Diego County. Memoir 13, San Diego Soc. of Natural Hist., San Diego, CA.
- Van Horne, B. 1983. Density as a misleading indicator of habitat quality. Journal of Wildlife Management 47: 893-901.
- Van Rossem, A. J. 1929. The races of Sitta pygmaea Vigors. Proc. of Biol. Soc. of Washington 42: 175-178.

- Van Rossem, A. J. 1931. Descriptions of new birds from the mountains of southern Nevada. Transactions San Diego Soc. of Nat. History 6: 325-332.
- Van Rossem, A. J. 1939. Four new races of Sittidae and Certhidae from Mexico. Proc. of Biol. Soc. of Washington 52: 3-6, 5.
- Webb, B. 1985. Birds subgroup report. Pp. 33-39 in B. L. Winternitz and D. W. Crumpacker, eds., Colorado wildlife workshop—species of special concern. Colo. Div. Wildlife, Denver.
- Wheelock, I. G. 1905. Regurgitative feeding of nestlings. Auk 22: 54-71, 62.
- Williams, J. 1997. Pygmy Nuthatch record accepted*. Minnesota birding. Minnesota Ornithologist's Union, Minneapolis.
- Wilson, R. G. and H. Ceballos-Lascurain. 1993. The birds of Mexico City second edition. BBC Printing and Graphics, Ltd. Burlington, Ontario, Canada.
- Wisdom, M., Holthausen, R., Wales, B., Lee, D., Hargis, C., Saab, V., Hann, W., Rich, T., Rowland, M., Murphy, W., and M. Eames. 2000. Source habitats for terrestrial vertebrates of focus in the interior Columbia basin: broad scale trends and management implications. PNW Research Station General Technical Report, PNW-GTR-485.

Gray flycatcher Introduction Gray Flycatcher Life History, Key Environmental Correlates, and Habitat Requirements Life History Diet Reproduction Nesting Migration Mortality **Habitat Requirements** Breeding Gray Flycatcher Population and Distribution Population Historic Current Distribution Historic Current Gray Flycatcher Status and Abundance Trends Status

Factors Affecting Gray Flycatcher Populations and Ecological Processes

Trends

References

Flammulated owl (Otus Flammeolus)

Introduction

The flammulated owl is a Washington State Candidate species. Limited research on the flammulated owl indicates that its demography and life history, coupled with narrow habitat requirements, make it vulnerable to habitat changes. The flammulated owl is a species dependent on large diameter Ponderosa pine forests (Hillis *et al.* 2001). The mature and older forest stands that are used as breeding habitat by the flammulated owl have changed during the past century due to fire management and timber harvest.

Flammulated Owl Life History, Key Environmental Correlates, and Habitat Requirements Life History

Diet

Flammulated owls are entirely insectivores; nocturnal moths are especially important during spring and early summer (Reynolds and Linkhart 1987). As summer progresses and other prey become available, lepidopteran larvae, grasshoppers, spiders, crickets, and beetles are added to the diet (Johnson 1963, Goggans 1986). The flammulated owl is distinctively nocturnal although it is thought that the majority of foraging is done at dawn and dusk.

Reproduction

Males arrive on the breeding grounds before females. In Oregon, they arrive at the breeding sites in early May and begin nesting in early June (Goggans 1986; E. Bull, personal communication). They call to establish territories and to attract arriving females. Birds pair with their mates of the previous year, but if one does not return, they often pair with a bird from a neighboring territory. The male shows the female potential sites from which she selects the one that will be used, usually an old pileated woodpecker or northern flicker hole.

Nesting

The laying of eggs happens from about mid-April through the beginning of July. Generally 2 - 4 eggs are laid and incubation requires 21 to 24 days, by female and fed by male. The young fledge at 21 -25 days, staying within about 100 yards of the nest and being fed by the adults for the first week. In Oregon, young fledge in July and August (Goggans 1986; E. Bull, personal communication). The young leave the nest around after about 25 days but stay nearby. In Colorado, owlets dispersed in late August and the adults in early October (Reynolds and Linkhart 1987). Sometimes the brood divides, with each parent taking one or two of the young. Adults and young stay together for another month before the young disperse.

Migration

The flammulated owl is one of the most migratory owls in North America. Flammulated owls are presumed to be migratory in the northern part of their range (Balda *et al.* 1975), and winter migrants may extend to neotropical areas in Central America. Flammulated owls can be found in Washington only during their relatively short breeding period. They migrate at night, moving through the mountains on their way south but through the lowlands in early spring.

Mortality

Although the maximum recorded age for a wild owl is only 8 years, 1 month, their life span is probably longer than this.

Habitat Requirements

General

The flammulated owl occurs mostly in mid-level conifer forests that have a significant Ponderosa pine component (McCallum 1994b) between elevations of 1,200 ft. to 5,500 ft. in the north, and up to 9,000 ft. in the southern part of its range in California (Winter 1974).

Flammulated owls are typically found in mature to old, open canopy yellow pine (Ponderosa pine [*Pinus ponderosa*] and Jeffrey pine [*Pinus jeffreyi*]), Douglas-fir (*Pseudotsuga menziesii*), and grand fir (*Abies grandis*) (Bull and Anderson 1978; Goggans 1986; Howie and Ritchie 1987; Reynolds and Linkhart 1992; Powers *et al.* 1996). In central Colorado, Linkhart and Reynolds (1997) reported that 60% of the habitat within the area defended by territorial males consisted of old (200-400 year) Ponderosa pine/Douglas-fir forest.

Flammulated owls are obligate secondary cavity nesters (McCallum 1994b), requiring large snags in which to roost and nest.

Nesting

Flammulated owls nest in habitat types with low to intermediate canopy closure (Zeiner *et al.* 1990). The owls selectively nest in dead Ponderosa pine snags, and prefer nest sites with fewer shrubs in front than behind the cavity entrance, possibly to avoid predation and obstacles to flight. Flammulated owls will nest only in snags with cavities that are deep enough to hold the birds, and far enough off the ground to be safe from terrestrial predators. The cavity is typically unlined, 11 to 12 in. deep with the average depth being 8.4 in. (McCallum and Gehlbach 1988). California black oak may also provide nesting cavities, particularly in association with ridge tops and xeric mid-slopes, with two layered canopies, tree density of 1270 trees/2.5 acres, and basal area of 624 ft.²/2.5acres (McCallum 1994b). The nest is usually 3-39 ft. above the ground (Zeiner *et al.* 1990) with 16 ft. being the average height of the cavity entrance (McCallum and Gehlbach 1988).

Territories most consistently occupied by breeding pairs (>12 years) contained the greatest (>75%) amount of old Ponderosa pine/Douglas-fir forest. Marcot and Hill (1980) reported that California black oak (*Quercus kellogii*) and Ponderosa pine occurred in 67% and 50%, respectively, of the flammulated owl nesting territories they studied in northern California. In northeastern Oregon, Bull and Anderson (1978) noted that Ponderosa pine was an overstory species in 73% of flammulated owl nest sites. Powers *et al.* (1996) reported that Ponderosa pine was absent from their flammulated owl study site in Idaho and that Douglas-fir and quaking aspen (*Populus tremuloides*) accounted for all nest trees.

The owls nest primarily in cavities excavated by flickers (*Colates spp.*), hairy woodpeckers (*Picoides villosus*), pileated woodpeckers (*Dryocopus pileatus*), and sapsuckers (*Sphyrapicus spp.*) (Bull *et al.* 1990; Goggans 1986; McCallum 1994b). Bull *et al.* (1990) found that flammulated owls used pileated woodpecker cavities with a greater frequency than would be expected based upon available woodpecker cavities. There are only a few reports of this owl using nest boxes (Bloom 1983). Reynolds and Linkhart (1987) reported occupancy in 2 of 17 nest boxes put out for flammulated owls.

In studies from northeastern Oregon and south central Idaho, nest sites were located 16-52 ft. high in dead wood of live trees, or in snags with an average diameter at breast height (dbh) of >20 in. (Goggans 1986; Bull *et al.* 1990; Powers *et al.* 1996). Most nests were located in snags. Bull *et al.* (1990) found that stands containing trees greater than 20 in. dbh were used more often than randomly selected stands. Reynolds and Linkhart (1987) suggested that stands with trees >20 in. were preferred because they provided better habitat for foraging due to the open nature of the stands, allowing the birds access to the ground and tree crowns. Some stands containing larger trees also allow more light to the ground that produces ground vegetation, serving as food for insects preyed upon by owls (Bull *et al.* 1990).

Both slope position and slope aspect have been found to be important indicators of flammulated owl nest sites (Goggans 1986, Bull *et al.* 1990). In general, ridges and the upper third of slopes were used more than lower slopes and draws (Bull *et al.* 1990). It has been speculated that

ridges and upper slopes may be preferred because they provide gentle slopes, minimizing energy expenditure for carrying prey to nests. Prey may also be more abundant or at least more active on higher slopes because these areas are warmer than lower ones (Bull *et al.* 1990). 2.2.3 Breeding

Breeding occurs in mature to old coniferous forests from late April through early October. Nests typically are not found until June (Bull *et al.* 1990). The peak nesting period is from mid-June to mid-July (Bent 1961). Mean hatching and fledging dates in Idaho were 26 June and 18 July, respectively (Powers *et al.* 1996).

In Oregon, individual home ranges averaged about 25 acres (Goggans 1986). Territories are typically found in core areas of mature timber with two canopy layers present (Marcot and Hill 1980). The uppermost canopy layer is formed by trees at least 200 years old. Core areas are near, or adjacent to clearings of 10-80% brush cover (Bull and Anderson 1978, Marcot and Hill 1980). Linkhart and Reynolds (1997) found that flammulated owls occupying stands of dense forest were less successful that owls whose territories contain open, old pine/fir forests.

Foraging

Flammulated owls prefer to forage in older stands that support understories, and need slightly open canopies and space between trees to facilitate easy foraging. The open crowns and parklike spacing of the trees in old growth stands permit the maneuverability required for hawk and glean feeding tactics (USDA 1994a).

In Colorado, foraging occurred primarily in old Ponderosa pine and Douglas-fir with an average tree age of approximately 200 years (Reynolds and Linkhart 1992). Old growth Ponderosa pine was selected for foraging, and young Douglas-firs were avoided. Flammulated owls principally forage for prey on the needles and bark of large trees. They also forage in the air, on the ground, and along the edges of clearings (Goggans 1986; E. Bull, personal communication; R. Reynolds, personal communication). Grasslands in and adjacent to forest stands are thought to be important foraging sites (Goggans 1986). However, Reynolds (personal communication) suggests that ground foraging is only important from the middle to late part of the breeding season, and its importance may vary annually depending upon the abundance of ground prey. Ponderosa pine and Douglas-fir were the only trees selected for territorial singing in male defended territories in Colorado (Reynolds and Linkhart 1992).

A pair of owls appear to require about 2-10 acres during the breeding season, and substantial patches of brush and understory to help maintain prey bases (Marcot and Hill 1980). Areas with edge habitat and grassy openings up to 5 acres in size are beneficial to the owls (Howle and Ritcey, 1987) for foraging.

Flammulated Owl Population and Distribution Population Historic

Current

There is only one recognized race of flammulated owl. There are several races described although they have not been verified. Some of these that may come about are: the longer winged population in the north part of the range, separated as *idahoensis*, darker birds from Guatemala as rarus, (winter specimen thus invalid), *meridionalis* from S. Mexico and Guatemala, *frontalis* from Colorado and borealis from central British Columbia to northeastern California.

Distribution

Current

Flammulated owl distribution is illustrated in Figure 1. Flammulated owls are uncommon breeders east of the Cascade in the Ponderosa pine belt from late May to August. There have been occasional records from western Washington, but they are essentially an east side species. Locations where they may sometimes be found include Blewett Pass (straddling Chelan and Kittitas Counties), Colockum Pass area (Kittitas County), and Satus Pass (Klickitat County) (Figure 2).



Figure 1. Flammulated owl distribution (Kaufman 1996).

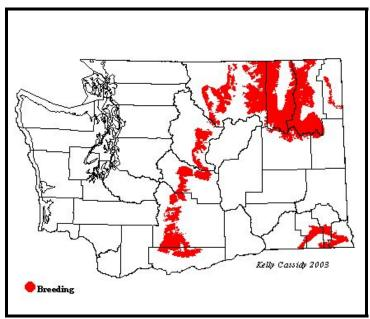


Figure 2. Flammulated owl distribution, Washington (Kaufman 1996).

Except for migration, this species is restricted to montane elevations with seasonally temperate climates. Climate may influence the distribution of the species indirectly through the prey base, (primarily nocturid moths) rather than directly through thermoregulatory abilities as this species tends to forage at night when the temperatures are lowest for the day (McCallum 1994b).

Flammulated Owl Status and Abundance Trends Status

Flammulated owls are candidates for inclusion on the Washington Department of Fish and Wildlife endangered species list and are considered a species-at-risk by the Washington Gap Analysis and Audubon-Washington.

Because old-growth ponderosa pine is rarer in the northern Rocky Mountains than it was historically, and little is known about the local flammulated owl distribution and habitat use, the USFS has listed the flammulated owl as a sensitive species in the Northern Region (USDA 1994b). It is also listed as a sensitive species by the USFS in the Rocky Mountain, Southwestern, and Intermountain Regions, and receives special management consideration in the States of Montana, Idaho, Oregon, and Washington (Verner 1994).

Trends

So little is known about flammulated owl populations that even large scale changes in their abundance would probably go unnoticed (Winter 1974). Several studies have noted a decline in flammulated owl populations following timber harvesting (Marshall 1939; Howle and Ritcey 1987). However, more and more nest sightings occur each year, but this is most likely due to the increase in observation efforts.

Factors Affecting Flammulated Owl Populations and Ecological Processes Disturbance (Natural or Managed)

The owls have been shown to prefer late seral forests, and logging disturbance and the loss of breeding habitat associated with it has a detrimental effect on the birds (USDA 1994a). Timber harvesting is often done in preferred flammulated owl habitat, and some of the species' habitat and range may be declining as a result (Reynolds and Linkart 1987b, Bull *et al.* 1990). Several studies have shown a decline in flammulated owl numbers following timber harvesting (Marshall 1957; Howle and Ritcey 1987).

A main threat to the species is the loss of nesting cavities as this species cannot create its own nest and relies on existing cavities. Management practices such as intensive forest management, forest stand improvement, and the felling of snags and injured or diseased trees (potential nest sites) for fire wood effectively remove most of the cavities suitable for nesting (Reynolds *et al.* 1989). However, the owls will nest in stands that have been selectively logged, as long as they contain residual trees (Reynolds *et al.* 1989).

The suppression of wildfires has allowed many ponderosa pines to proceed to the more shade resistant fir forest types, which is less suitable habitat for these species (Marshall 1957; Reynolds *et al.* 1989). Encroachment of conifers along ridgetops can also negatively impact the black oak component in the stand through competition of resources and shading resulting in loss of potential nest cavities for flammulated owls in live hardwood trees. Roads and fuelbreaks are often placed on ridgetops and the resultant removal of snags and oaks for hazard tree removal can result in the loss of existing and recruitment nest trees.

Flammulated owls are most susceptible to disturbance during the peak of their breeding season (June and July), which corresponds to the time when they are the most vocal. Clark (1988) cautions against the extensive use of taped calls, stating that they can disrupt coutship behavior. McCallum (1994b) mentions that owls are tolerant of humans, nesting close to

occupied areas and tolerating observation by flashlight at night while feeding young. Wildlife viewing, primarily bird watching and nature photography has the potential to disrupt species activity and increase their risk of exposure to predation especially during the nesting season (Knight and Gutzwiller 1995) when birds are most vocal and therefore easier to locate.

The effects of mechanical disturbance have not been assessed, but moderate disturbance may not have an adverse impact on the species. Whether a nesting pair would tolerate selective harvesting during the breeding season is not known, however, mechanical disturbance that flushes roosting birds may be a threat to adult survival in October when migrating accipiters may be more common than in June, when the possibility of lost reproduction is greater (McCallum 1994b).

Pesticides

Aerial spraying of carbaryl insecticides to reduce populations of forest insect pests may affect the abundance of non-target insects important in the early spring diets of flammulated owls (Reynolds *et al.* 1989). Although flamulated owls rarely take rodents as prey, they could be at risk, like other raptors, of secondary poisoning by anticoagulant rodenticides. Possible harmful doses could cause hemmorhaging upon the ingestion of anticoagulants such as Difenacoum, Bromadiolone, or Brodifacoum (Mendenhall and Pank 1980).

Predators/Competitors

Predators include spotted and other larger owls, accipiters, long-tailed weasels (Zeiner *et al.* 1990), felids and bears (McCallum 1994b). Nest predation has also been documented by northern flying squirrel in the Pacific Northwest (McCallum 1994a).

As flammulated owls come late to breeding grounds, competitors may limit nest site availability (McCallum 1994b). Saw-whet owls, screech owls, and American kestrels compete for nesting sites, but flammulated owls probably have more severe competition with non-raptors, such as woodpeckers, other passerines, and squirrels for nest cavities (Zeiner *et al.* 1990, McCallum 1994b). Birds from the size of bluebirds upward are potential competitors. Owl nests containing bluebird eggs and flicker eggs suggest that flammulated owls evict some potential nest competitors (McCallum 1994b). Any management plan that supports pileated woodpecker and northern flicker populations will help maintain high numbers of cavities, thereby minimizing this competition (Zeiner *et al.* 1990).

Flammulated owls may compete with western screech-owls and American kestrels for prey (Zeiner *et al.* 1990) as both species have a high insect component in their diets. Common poorwills, nighthawks, and bats may also compete for nocturnal insect prey especially in the early breeding season (April and May) when the diet of the owls is dominated by moths. (McCallum 1994b).

Exotic Species Invasion/Encroachment

Flicker cavities are often co-opted by European starlings, reducing the availability of nest cavities for both flickers and owls (McCallum 1994a). Africanized honey bees will nest in in tree cavities (Merrill and Visscher 1995) and may be a competitor where natural cavities are limiting, particularly in southern California where the bee has expanded its range north of Mexico.

- American Ornithologists' Union. 1983. Checklist of North American birds. Sixth edition. American Ornithologists' Union, Baltimore, Maryland, USA.
- Balda, R. P., B. C. McKnight, and C. D. Johnson. 1975. Flammulated owl migration in the southwestern United States. Wilson Bulletin 87:520-530.
- Bent, A. C. 1961. Life histories of North American birds of prey. Dover Publishing, Incorporated, New York, New York, USA.
- Bloom, P. H. 1983. Notes on the distribution and biology of the flammulated owl in California. Western Birds 14:49-52.
- Bull, E. L., and R. G. Anderson. 1978. Notes on flammulated owls in northeastern Oregon. Murrelet 59:26-28.
- Bull, E. L., A. L. Wright, and M.G. Henjum. 1990. Nesting Habitat of Flammulated Owls in Oregon. J. Raptor Res. 24:52-55.
- _____, Wright, A. L., and M.G. Henjum. 1990. Nesting habitat of flammulated owls in Oregon. Journal of Raptor Research 24:52-55.
- Clark, R. J. 1988. Survey Techniques for Owl Species in the Northeast. Pages 318-327. In National Wildlife Federation. Proc. of the Northeast Raptor Management Symposium and Workshop. Natl. Wildl. Fed. Tech. Ser. No. 13. 353pp.
- Goggans, R. 1986. Habitat use by flammulated owls in northeastern Oregon. Thesis, Oregon State University, Corvallis, Oregon, USA.
- Hillis, M., V. Wright, and A. Jacobs. 2001. U.S. Forest Service region one flammulated owl assessment.
- Howle, R. R., and R. Ritcey. 1987. Distribution, habitat selection, and densities of flammulated owls in British Columbia. Pages 249-254 in R. W. Nero, R. J. Clark, R. J. Knapton, and R. H. Hamre, editors. Biology and conservation of northern forest owls. USDA Forest Service General Technical Report RM-142.
- Johnson, N. K. 1963. The supposed migratory status of the flammulated owl. Wilson Bulletin 75:174-178.
- Kaufman, K. 1996. Lives of North American Birds. Houghton Mifflin Company, Boston, 675pp.
- Knight, R. L. and K. J. Gutzwiller. 1995. Wildlife and Recreationists Coexistence Through Management and Research. Island Press. Washington D.C. 372pp.
- Linkhart, B. D., and R. T. Reynolds. 1997. Territories of flammulated owls: is occupancy a measure of habitat quality? Pages 250-254 in J. R. Duncan, D. H. Johnson, and T. H. Nicholls, editors. Biology and conservation of owls of the northern hemisphere: second international symposium. USDA Forest Service General Technical Report NC-190.
- Marcot B. G., and R. Hill. 1980. Flammulated owls in northwestern California. Western Birds 11:141-149.
- Marshall, J. T. 1939. Territorial Behavior of the Flammulated Owl. Condor 41:71-77.
- Marshall, J. T., Jr. 1957. Birds of Pine-Oak Woodland in Southern Arizona and Adjacent Mexico. Pac. Coast Avifauna, No. 32. 125pp.
- Marti, C. D. 1997. Flammulated Owls (Otus flammeolus) Breeding in Deciduous Forests. Pages 262-266. In Duncan, J. R., Johnson, D. H. and Thomas H., eds. 1997. Biology and Conservation of Owls of the Northern Hemisphere: 2d International Symposium; 1997

- February 5-9; Winnipeg, MB. Gen. Tech. Rep. NC-190. St. Paul, MN: U.S. Dept. Agr. For. Serv., North Central Research Station. 635pp.
- McCallum, D.A. 1994a. Flammulated Owl (Otus flammeolus). In A. Poole and F. Gill, eds. The Birds of North America, No. 93. Academy of Natural Sciences, Philadelphia, and America Ornithologists' Union, Washington, D.C. 24pp.
- McCallum, D. A. 1994b. Review of Technical Knowledge: Flammulated Owls. Pages 14-46 In G.D. Hayward and J. Verner, ed. Flammulated, Boreal and Great Gray Owls in the United States: a Technical Conservation Assessment. For. Ser. Gen. Tech. Rep. GTR-RM-253, Fort Collins, CO.
- Mendenhall, V. M., and L. F. Pank. 1980. Secondary Poisoning of Owls. J. Wildl. Manage. 8:311-315.
- Merrill, L. D., and P. K. Visscher. 1995. Africanized Honey Bees: a New Challenge for Fire Managers. Fire Mgmt. Notes 55(4):25-30.
- Powers, L. R., A. Dale, P. A. Gaede, C. Rodes, L. Nelson, J. J. Dean, and J. D. May. 1996.

 Nesting and food habits of the flammulated owl (Otus flammeolus) in southcentral Idaho.

 Journal of Raptor Research 30:15-20.
- Reynolds, R. T., and B. D. Linkart. 1987a. Fidelity to Territory and Mate in Flammulated Owls. Pages 234-238. In R. W. Nero, R. J. Clark, R. J. Knapton, and R. H. Hamre, eds. Biology and Conservation of Northern Forest Owls. USDA For, Serv. Gen. Tech. Rep. RM-142.
- Reynolds, R. T. and B. D. Linkart. 1987b. The Nesting Biology of Flammulated Owls in Colorado. Pages 239-248. In R. W. Nero, R. J. Clark, R. J. Knapton, and R. H. Hamre, eds. Symp. On the Biology and Conservation of Northern Forest Owls. U.S. Dep. Ag., For. Serv., Rocky Mtn For. and Range Exp. Stn., Gen. Tech. Rep. RM-142. 248pp.
- Reynolds, R. T., R. A. Ryder, and B. D. Linkart. 1989. Small Forest Owls. Pages 131-143. In National Wildlife Federation. Proc. Western Raptor Management Symposium and Workshop. Natl. Widl. Fed. Tech. Ser. No. 12. 317pp.
- _____, and _____. 1992. Flammulated owl in Ponderosa pine: evidence of preference for old growth. Pages 166-169 in M.R. Kaufman, W.H. Moir, and R.L. Bassett, technical coordinators. Proceedings of the workshop on old-growth in the Southwest and Rocky Mountain Region. Portal, Arizona, USA.
- Reynolds, R.T. 1998. Raptors of Arizona. University of Tucson Press, Tucson, AZ.
- Sauer, J. R., J. E. Hines, and J. Fallon. 2003. The North American Breeding Bird Survey, Results and Analysis 1966 2002. Version 2003.1, USGS Patuxent Wildlife Research Center, Laurel, MD.
- Smith, M. R., P. W. Mattocks, Jr., and K. M. Cassidy. 1997. Breeding birds of Washington state. Volume 4 in K. M. Cassidy, C. E. Grue, M. R. Smith, and K. M. Dvornich, editors. Washington GAP Analysis Final Report Seattle Audubon Society Publication in Zoology Number 1, Seattle, Washington, USA.
- USDA Forest Service. 1994a. Neotropical Migratory Bird Reference Book. Neotropical Migratory Bird Reference Book. USDA Depart. Ag. For. Serv. Pacific Southwest Region, San Francisco, CA.
- USDA, Forest Service, Northern Region. June 10, 1994b. Sensitive species list. Missoula, MT.
- Verner, J. and A. Boss, Tech. Coord. 1980. California Wildlife and their Habitats: Western Sierra Nevada. USDA For. Serv. Gen. Tech. Rep. GTR-PSW-37.

- Verner, J. 1994. Review of technical knowledge: Flammulated Owls. In: Hayward, G.D.; Verner, J., tech. eds. Flammulated, Boreal, and Great Gray Owls in the United States: a technical conservation assessment. Gen. Tech. Rep. RM-253. Fort Collins, CO: U.S. Department of Agriculture, Forest Service, Rocky Mountain Forest and Range Experiment Station: 10-13.
- Winter, J. 1974. The Distribution of Flammulated Owl in California. West. Birds. 5:25-44.
- Yasuda, S. 2001. California Partners in Flight coniferous bird conservation plan for the flammulated owl. USDA Forest Service, Eldorado National Forest, Placerville Ranger District, 4260 Eight Mile Road, Camino, CA 95709.
- Zeiner, D. C., W. Laudenslayer Jr., K. Mayer, and M. White., eds. 1990. California's Wildlife, Vol. 2, Birds. Calif. Dep. Fish and Game, Sacramento. 732pp.

Personal Communications

- Evelyn L. Bull, Biologist USDA Forest Service Forestry and Range Science Lab, La Grande, Oregon.
- Richards T. Reynolds, Research Wildlife Biologist USDA Forest Service Rocky Mountain Forest and Range Experiment Station Fort Collins, Colorado

Appendix G: Changes in Key Ecological Functions

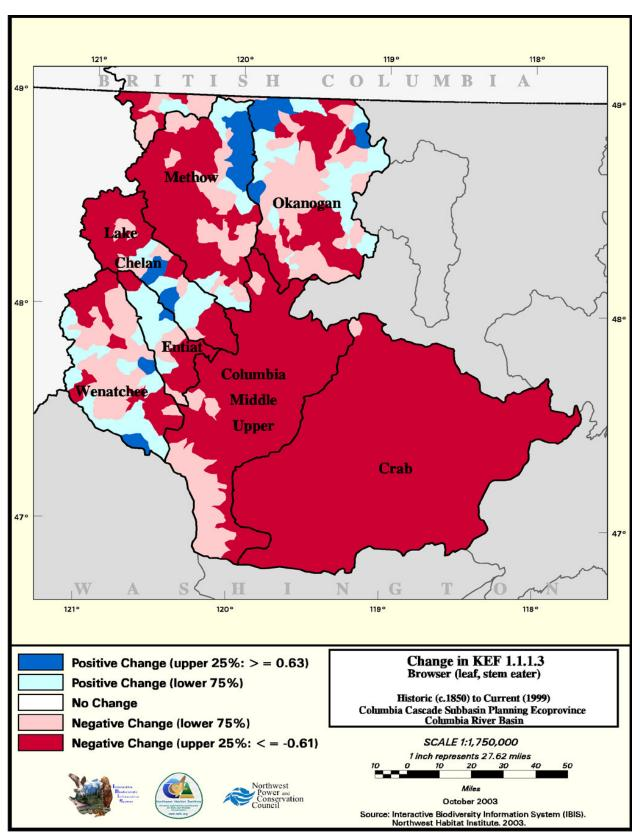


Figure 44. Change in KEF 1.1.1.3 in the Columbia Cascade Ecoprovince, Washington (IBIS 2003).

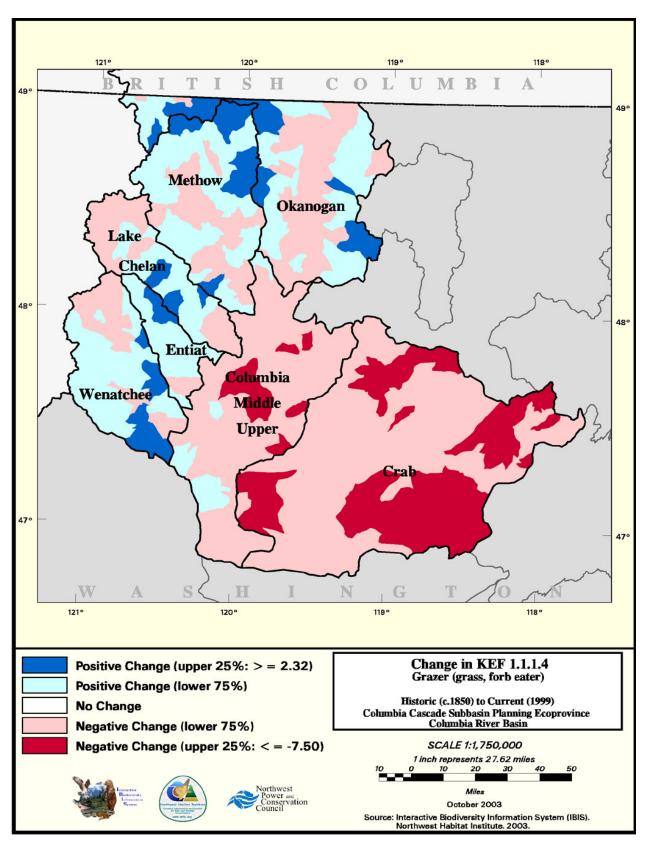


Figure 45. Change in KEF 1.1.1.4 in the Columbia Cascade Ecoprovince, Washington (IBIS 2003).

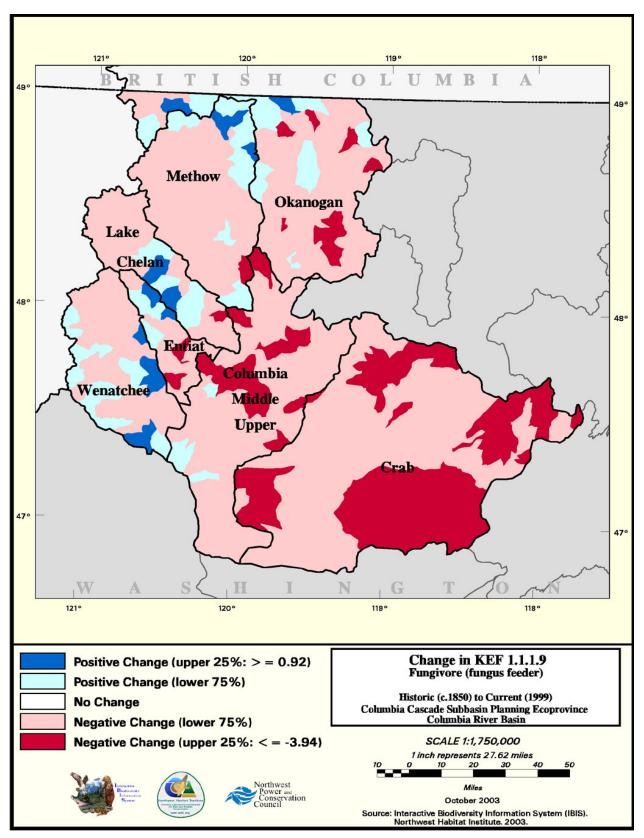


Figure 46. Change in KEF 1.1.1.9 in the Columbia Cascade Ecoprovince, Washington (IBIS 2003).

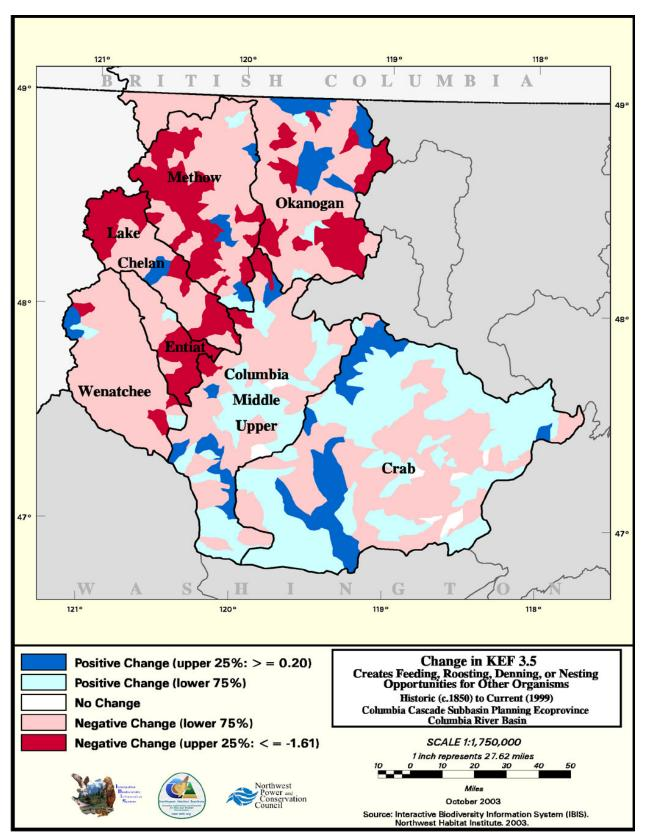


Figure 47. Change in KEF 3.5 in the Columbia Cascade Ecoprovince, Washington (IBIS 2003).

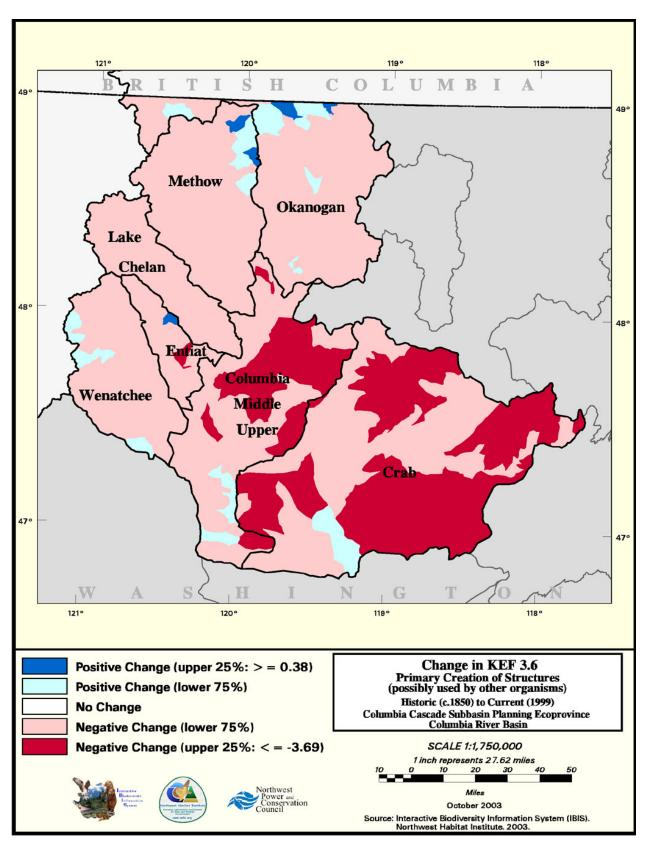


Figure 48. Change in KEF 3.6 in the Columbia Cascade Ecoprovince, Washington (IBIS 2003).

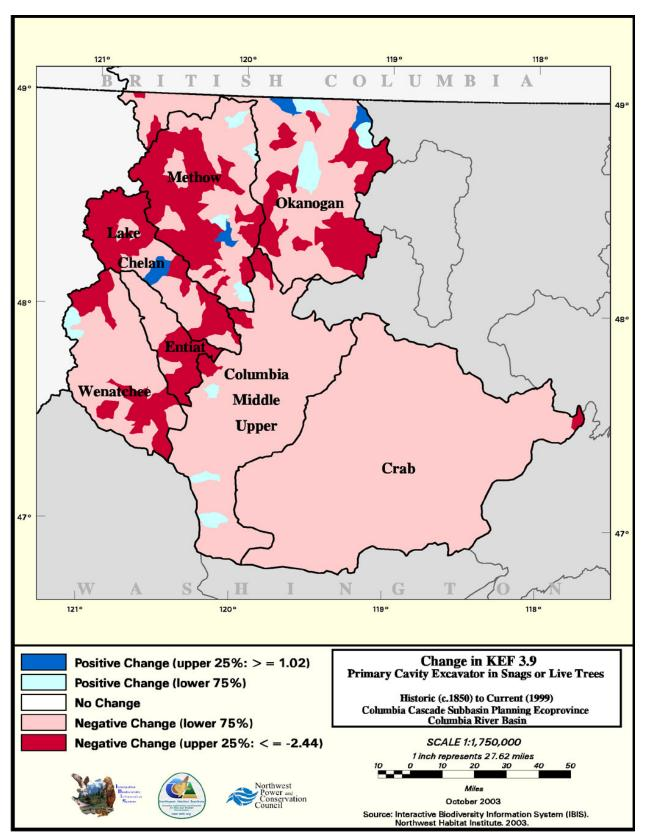


Figure 49. Change in KEF 3.9 in the Columbia Cascade Ecoprovince, Washington (IBIS 2003).

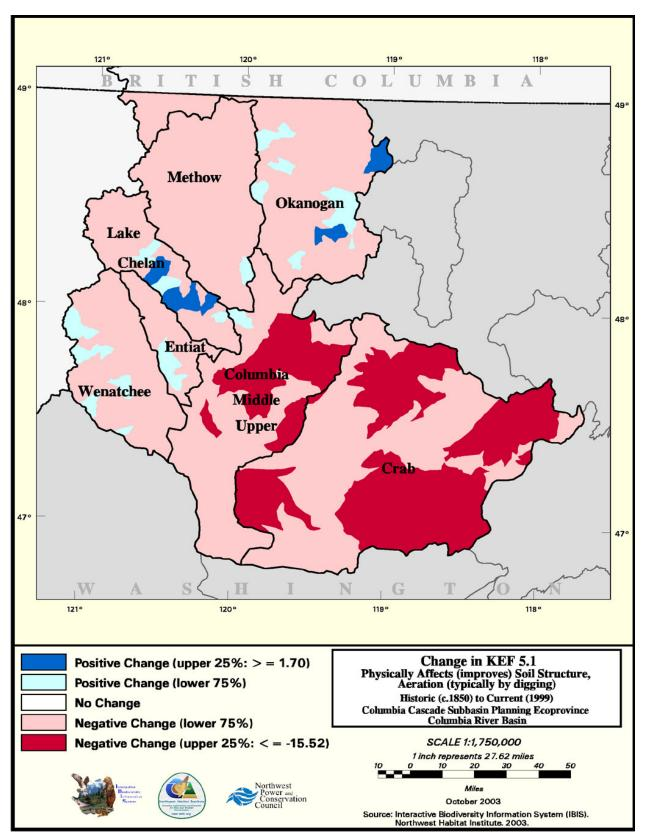


Figure 50. Change in KEF 5.1 in the Columbia Cascade Ecoprovince, Washington (IBIS 2003).