StreamNet FISH DATA FOR THE NORTHWEST

Project Summary For

The second

Project Evaluation and Review Committee

Portland, OR September 13, 2012

Bruce Schmidt Pacific States Marine Fisheries Commission

Cooperative project under the Fish and Wildlife Program

- Data sharing project, not a 'database project'
 - Majority of project is working with the data
 - Develop databases and tools just to support data sharing
 - Specific types of data, usually summarized annually
- Cooperative:
 - We work among the agencies to locate, assemble and share data
 - Agencies have not had a need or mandate to share data regionally
 - We bridge the gap between agencies' local data and regional needs
 - No single agency has a mission to support a regional scale program

So Cooperative project under the Fish and Wildlife Program

Services to provide fish data at regional scale

- Disseminate data across agencies and tribes
- Standardize data
- Source references in StreamNet Library (CRITFC)
- Georeference data to the stream network (hydrography)
- Customized response to requests
 - Frequent requests for help, specific data, etc.
 - Larger requests from partner agencies, regional entities:
 - Less frequent, but can take time, \$

So Cooperative project under the Fish and Wildlife Program

Services to provide fish data at regional scale

- Disseminate data across agencies and tribes
- Standardize data
- Source references in StreamNet Library (CRITFC)
- Georeference data to the stream network (hydrography)
- Customized response to requests
- Save and provide access to historic data sets
 - Protected Areas
 - HSRG data
 - Subbasin planning data
 - Archive data (StreamNet 'Data Store')

- So Cooperative project under the Fish and Wildlife Program
- so Services to provide fish data at regional scale

Services to data source agencies

- Shoulder workload for data requests
- Provide data support
- Provide system development support
 - Idaho Fish & Wildlife Information System
 - Data flow to Salmon Recovery Tracker
 - Support development of JMX, other databases
 - Needs assessment for Shoshone-Bannock Tribes
 - Promote means to improve data efficiency
- Disseminate only approved data

Steering Committee:

- CRITFC Phil Roger
- IDFG Bart Butterfield
- MFWP Dawn Anderson
- ODFW Cedric Cooney
- USFWS Steve Pastor
- WDFW Brodie Cox
- ➢ Program Manager (leads SC)
 - Bruce Schmidt
- So BPA COTR (not a voting SC member)
 - Anne Creason

Steering Committee Roles

50 Technical steering group

- Data standardization
- Data availability
- Formatting
- Timing
- Manage respective projects
- Decision making on technical issues
- Interact with Technical Committee
- so Members do not represent policy level in their agencies
- Members tasked with coordinating with their agency
- so Represent their agency as directed from policy level

PSMFC Staff

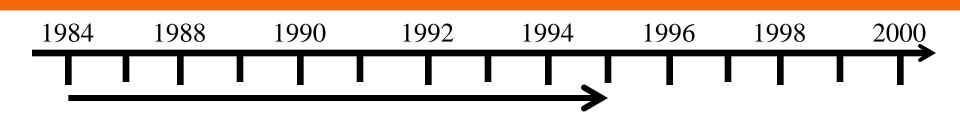
- Bruce Schmidt, Program Manager
 - Project management, administration, coordination
- 50 Bill Kinney, Database Manager
 - Receives & loads data, QA/QC, database design, data management
 - Manages Technical Committee

Mike Banach, Project Biologist

- Customer service, integrates biology and IT, assures data display makes biological sense, Data Exchange Format, Data Store
- ∞ Van Hare, GIS Specialist
 - All location related issues, mapping, hydrography
- 50 Greg Wilke, Web Programmer
 - Built and maintains data query system, manages website

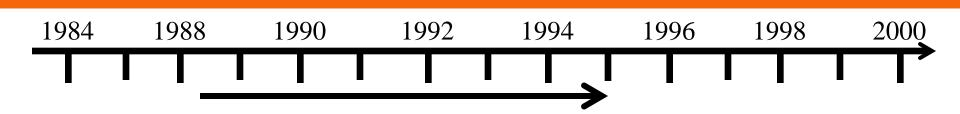
Project Scope

- ௺ Four States
 - Washington
 - o Oregon
 - o Idaho
 - o Montana
- 🔊 Columbia Basin
- Data from outside the Columbia Basin
 - Oregon coast: ODFW contract with NOAA Fisheries
 - Puget Sound, coast: data from corporate WDFW databases
 - Barriers and Spawning Ground Surveys
 - 'Snapshot' gets all. Easier to keep it all than take time to cull data
 - No StreamNet funding to support internal WDFW databases
 - Approved by BPA years ago



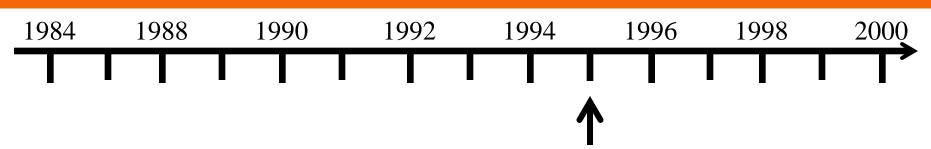
Hydro Assessment Study /Pacific Northwest Rivers Study (PNRS)

- Produced a consistent and verifiable river resource database
 - Resident fish, wildlife, cultural & natural features, recreation, stream protection, hydropower development and potential, etc.
- Protected Areas
 - Protected >40,000 miles of stream from hydropower development
 - PNRS was renamed the Northwest Environmental Database (NED)
- Funding outside FWP, each agency direct contract w/ BPA, 1084 1005



Coordinated Information System (CIS)

- 50 From first Subbasin Planning effort
- so Created a regional data system
- Scope: anadromous fish range in Columbia Basin
- Described in Section 3.3 of CRB Fish & Wildlife Program



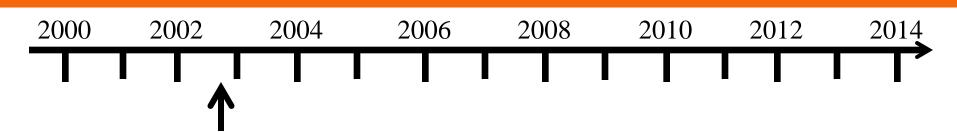
StreamNet formed

- Merged Coordinated Information System (CIS) and Northwest Environmental Database (NED)
- Administration by PSMFC
- Subcontracts with participating agencies/tribes
- 50 Funding from Anadromous Fish Group under FWP

StreamNet History 1984 1988 1990 1992 1994 1998 2000

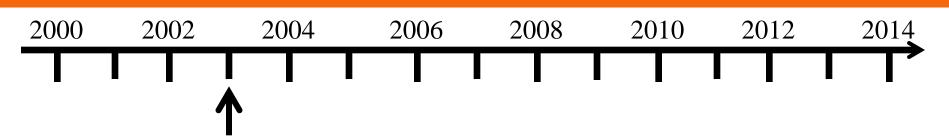
Data dissemination by Internet initiated

- So Custom built online data query
- powerful, advanced for its time
- so Consolidated data assembled by a contractor
- Subsequent data management by StreamNet partners

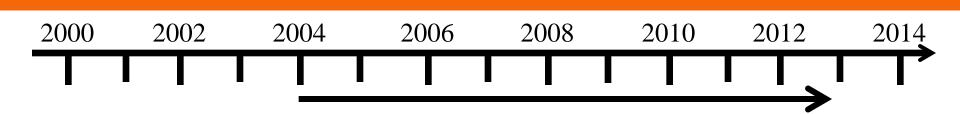


50 Interactive Mapper

- View data on map
- Query data by map
- Locate and download data

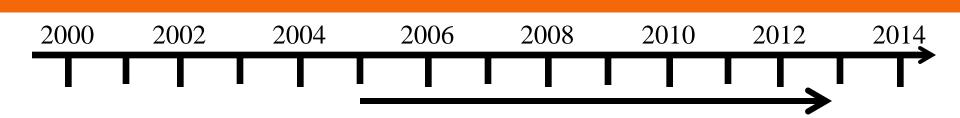


- So Upgraded tabular data query to 'off the shelf' software
 - Easier maintenance, upgrade
 - Simple to add new features
 - Less dependent on a single programmer



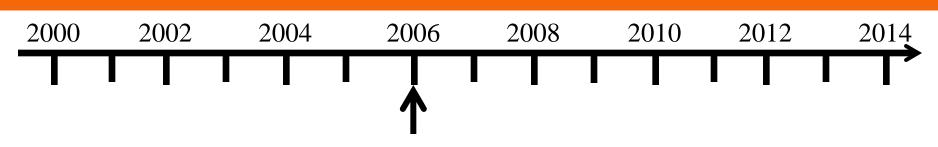
So Opened the "Data Store"

- Online archive for data sets
- Accepts data in any format
- Means for projects to share data
- A location to look for and obtain data sets



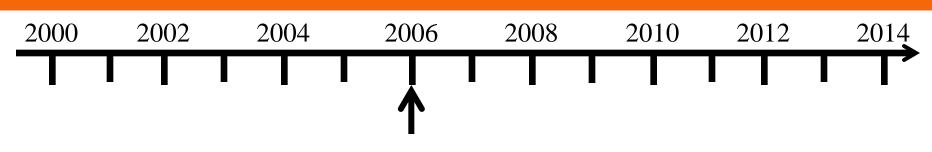
So Critical Habitat mapper

- Developed under contract with NOAA Fisheries
- Displays areas of designated Critical Habitat, by species



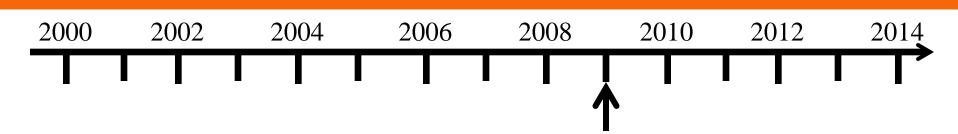
Posted data from Subbasin Planning

- CRITFC consolidated the data
- StreamNet archived the data



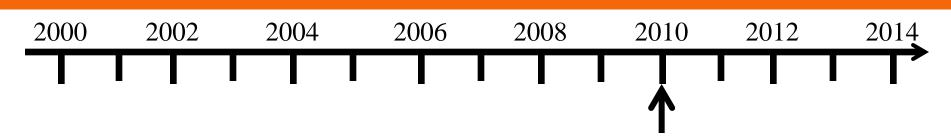
StreamNet Strategic Plan

- First edition
- States goals of:
 - Increased efficiency
 - Need for data priorities
 - Strategy to automate data translation



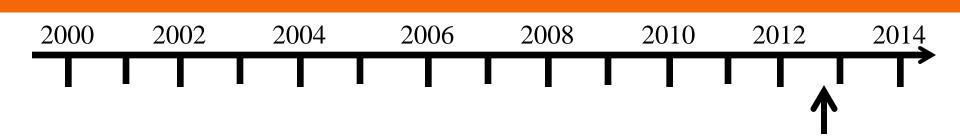
StreamNet Strategic Plan

- First edition
- States goals of:
 - Increased efficiency
 - Need for data priorities
 - Strategy to automate data translation
- Second edition



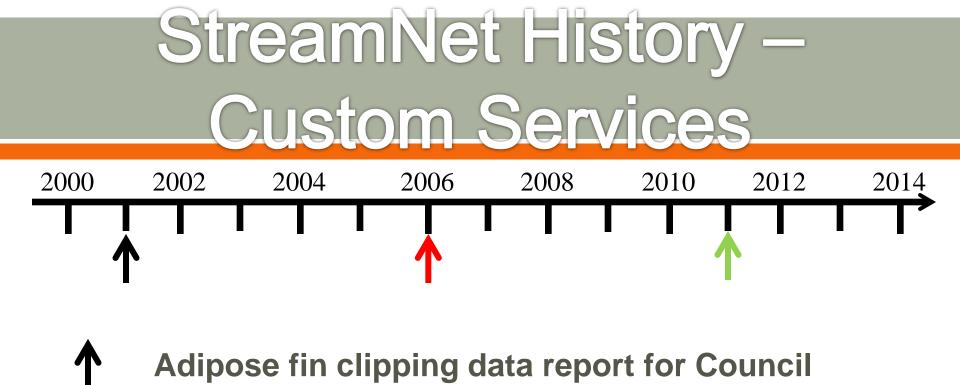
So Enhanced data query capability

Added means to locate streams by typing name



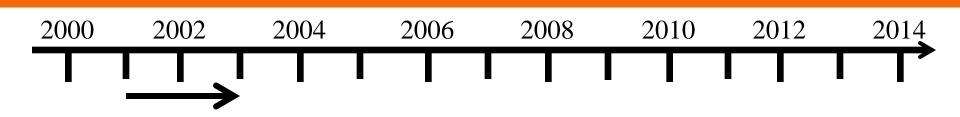
50 Integrated Query System

- Integrates tabular and map based query approaches
- Instantly view data set location
- Instantly view data on chart
- Multiple criteria at once
- Create your own groupings of data (label)
- Flexible layout
- Adding types of data
 - Coordinated Assessments indicators and metrics
 - Data Store



Test 'Monitoring Inventory' for PNAMP

1 Data Availability Survey for Coordinated Assessments

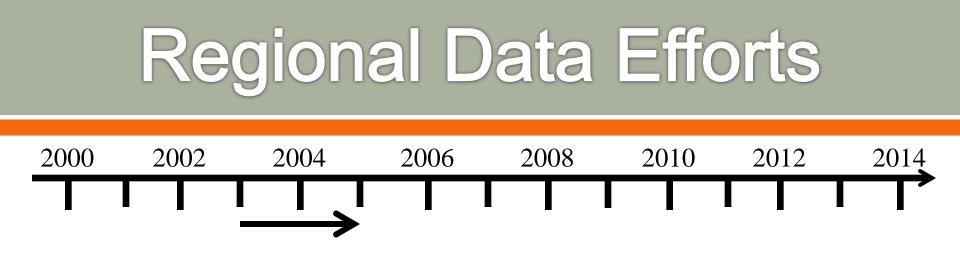


Science Application International Corp. data study

- 50 Funded by Council
- StreamNet a strong participant
- so Surveyed data needs/desires in agencies
- Participation was voluntary
- Produced a 'needs assessment', proposed regional system
- so Not endorsed by data source agencies
- Did not address availability of data to a regional system

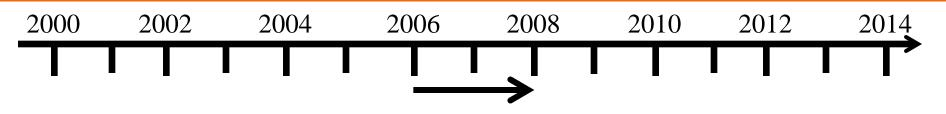
Northwest Environmental Data-network (NED)

- So Grew out of SAIC group
- StreamNet a significant component
- so Made up of data specialists, voluntary participation
- Produced several 'best practices' documents
- Promoted the CBCIS
- Developed the prototype 'NED Portal'
- StreamNet continued to disseminate data



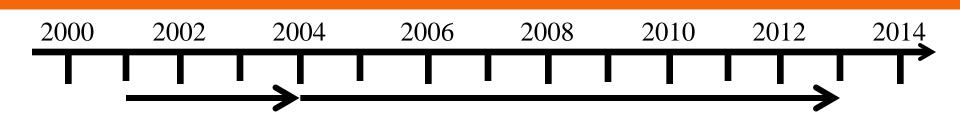
Columbia Basin Collaborative Information System (CBCIS)

- so Regional scale data delivery system, promoted by NED
- StreamNet a strong participant
- So Low priority for data source agencies
- So Focused on the output application So Focused on the output application
- ⁵⁰ Hidden assumption: Data are available to the system
- StreamNet continued to disseminate data



NED Portal

- So GIS technology, promoted by NED, funded by BPA
- Access to published GIS layers, metadata as web services
- StreamNet GIS layers and tabular metadata made available
- ⁵⁰ Hidden assumption: Data are available on the web
- StreamNet continued to disseminate data

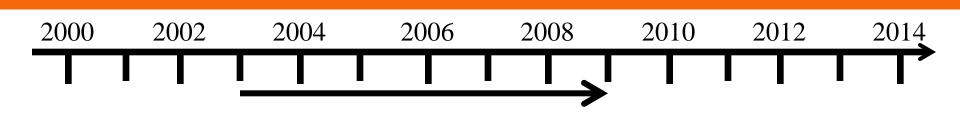


Pacific Northwest Aquatic Monitoring Partnership

Started as State/Federal Partnership

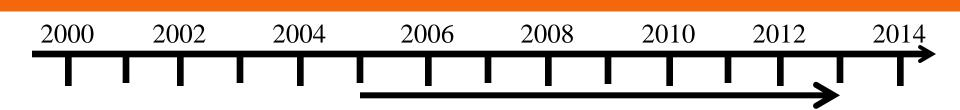
∞ Became PNAMP

- Initially left data management to NED
- Data Management Leadership Team
- Metadata Work Group
- StreamNet a regular participant from beginning
- Membership voluntary
- so StreamNet continued to disseminate data



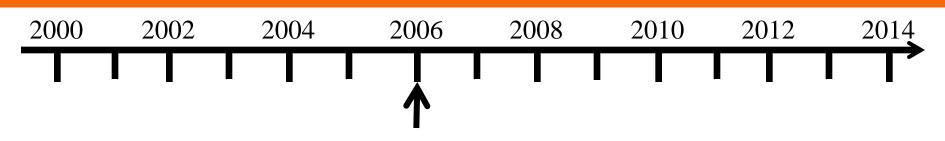
Collaborative Systemwide Monitoring and Evaluation Project (CSMEP)

- Managers, facilitated by CBFWA
- So Goal: establish basin-wide monitoring approach
- StreamNet participated to support data management once monitoring needs established
- StreamNet goal: obtain consensus on data priorities
- StreamNet continued to disseminate data



Status of the Resource report (SOTR)

- Developed, managed by CBFWA
- Ongoing tracking of population status
 - Population level indicators
 - 2 formats reports and website
- StreamNet a significant source of data to SOTR
- StreamNet made SOTR data a priority
- so Ready to provide automated data flow



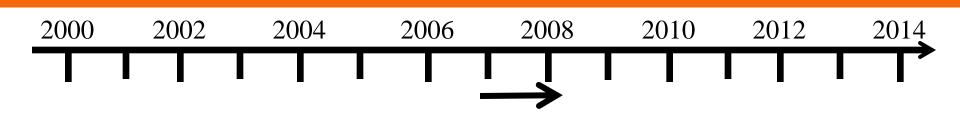
Data Needs Workshop

- Requested by StreamNet
- So Organized by CBFWA
- Purpose: Prioritize data needs for StreamNet, NHI
- Laundry list of data needs
- Did not develop regional priorities
- Strongest recommendation: Data to SOTR

Regional Data Efforts 2000 2002 2004 2006 2008 2010 2012 2014

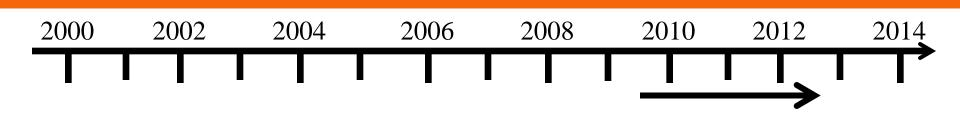
Data Management Framework Subcommittee

- ∞ CBFWS subcommittee
- Developed state/tribal input to data framework efforts
- StreamNet a regular participant



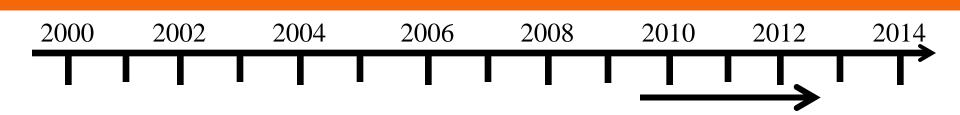
Executive Data Summit (NWEIS)

- ∞ Requested by NED, PNAMP
- 50 Goal: establish goals and priorities for data sharing
- Addressed monitoring needs
- So Left data management to last



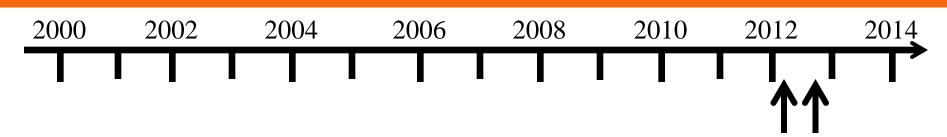
Coordinated Assessments

- so Skamania workshops managers, led by CBFWA
- Produced Anadromous Salmonid Monitoring Strategy
- 50 Finally, agreement on data needs
- Coordinated Assessments project
 - Co-leads CBFWA and PNAMP
 - Focused on manageable number of indicators
 - Determined how available the data are (2011)
 - Approach: Build means to share initial indicators,
 - Use that platform to expand to additional data



Coordinated Assessments

- ∞ Elements for Success:
 - Everyone 'at the table'. Integrated biologists, IT, & policy
 - Biologists led in defining data needs
 - Recognized common need
 - Careful assessment of capabilities, needs
- StreamNet actively involved
 - Supervised data specialists to evaluate data in agencies
 - Led development of Data Exchange Template
 - Needs assessment, support sharing of data



Categorical Review

PERC

Organization

Pacific States Marine Fisheries Commission Partner sub-projects **CRITFC** – separate contract **IDFG** MFWP **ODFW USFWS** WDFW Proposed to add: **Colville Tribes Shoshone-Bannock Tribes** Would like to add resident-fish tribes

Staffing

PSMFC - 5 staff, 4.5 FTE **Partner sub-projects** CRITFC - 2 Library staff IDFG – 4 staff, 3.0 FTE MFWP - 2 staff, 2 FTE (not project leader) ODFW – 8 staff, 4.5 FTE USFWS - 1 staff, 0.18 FTE WDFW – 4 staff, 3.8 FTE (not project leader) Proposed to add: Colville Tribes – 1 person, 0.5 FTE Shoshone-Bannock Tribes – 1 person, 0.5 FTE

Funding Breakdown PSMFC 35.4%

Partner sub-projects

64.6%

Distribution of spending by line item

Line Item	PSMFC	Sub- contracts
		COntracts
Personnel	89.34%	94.36%
Travel	1.20%	1.25%
Prof. meetings &	0.40%	
training		0.00%
Supplies/equipment	2.77%	1.77%
Rent/Utilities	6.29%	1.67%
Subcontract w/in state		0.94%
Total	100.00%	99.99%

Functions, PSMFC

Distribution of PSMFC effort across basic functions

Work Elements	Function	Percentage
159	Direct data creation	3.4%
160	System development &	
160	maintenance Direct data content	15.8%
	management	23.6%
161	Data dissemination (Internet & direct)	13.8%
189	Coordination	17.5%
119, 185, 132	Administration	25.9%
Total		100.0%

PSMFC = 35% of project budget

Functions, Subprojects

Distribution of Sub-project effort across basic functions

Work Elements	Function	Percentag e
159	Direct data acquisition	38.2%
160	System development & maintenance	15.9%
160	Direct data content management	11.1%
161	Data dissemination (Internet & direct)	10.1%
189	Coordination	17.8%
119, 185, 132	Administration	6.8%
Total		99.9%

Sub-projects = 65 % of project budget

Top StreamNet Users

Organization or source	
Internet service provider (comcast, charter, etc.)	12,842
State of Oregon	2,099
US Forest Service	928
National Oceanic and Atmospheric Administration (NOAA)	719
Headquarters USAISC	727
Bonneville Power Administration	648
US DOI Bureau of Land Management	411
US Fish and Wildlife Service IRM/BFO.hq	
Washington School Information Processing	
Cooperative	182
Oregon State University	145
USDA Office of Operations	123
Outsource Technologies Inc.	111
Department of Homeland Security	89
Parametrix Inc	89
HDR Inc.	62
State of Idaho	51

StreamNet's Future?

- so Adjusting priorities to BPA funded data
 - Obtain and preserve data
 - Steer data to appropriate repositories
 - Data Store archive
 - Work toward standardization
- Coordinated Assessments
 - Support agencies/tribes in posting data
 - Manage regional data standards
 - Assist development of DETs for additional data types
 - Work toward decentralized approach
- Support efficiency gains
- Description of the second seco
- So Will be restructuring the project

Would Like to See from PERC

- Broad scale input on project priorities
- Input regarding future directions as we restructure
- Ongoing forum to integrate regional scale direction with agency data capabilities
 - BiOp listed various database needs, but no mechanism to integrate regional needs with state/tribal agency mandates and capacities
- StreamNet is a toolkit. Feel free to use us!

Questions?



Unsolicited Feedback

"StreamNet has a great web page and you seem to be providing a crucial service... You have developed some user friendly query tools and a nicely interactive search environment... What you are doing is exactly what the Great Lakes states need."

> James Johnson Manager, Alpena Fishery Research Station Alpena, MI July 25, 2012



⁵⁰ Complete

✤ Fast

so Cheap

Choose two!





Organization

Pacific States Marine Fisheries Commission Partner sub-projects CRITFC – separate contract IDFG MFWP ODFW USFWS WDFW